









Route Information

For an electronic PDF version of the map and up-to-date information on walking school buses, go to solanosr2s.ca.gov


Walking

-  Suggested Walking Routes to School
-  Other Good Walking Routes
-  Suggested Park & Walk Locations
-  No Sidewalk (Avoid or Use Caution)

Bicycling


-  Off-Street Trail or Pathway
-  On-Street Dedicated Bike Lane

Are You in the Zone?








10-Minute Walk Zone *

20-Minute Walk Zone *

 Pedestrian/Bicycle Access to School
* Estimated. Actual times may vary.

Safety Features

-  Crossing Guards
-  Marked Crosswalk
-  Traffic Signal
-  Four-Way Stop



N

0 500 Feet

