



ILLINOIS

-  State Outline
-  Counties



Author: Jacob Nunez
Date: January. 28. 2020
Projection: Transverse Mercator 1983 NAD
Credits: ESRI

0 25 50 100 Miles




NORWAY



 **NORWAY**

 **COUNTRY BORDERS**

0 1,500 3,000 6,000 Kilometers



Author: Jacob Nunez
Date: 1. 30. 2020
Source: Natural Earth Data
Projection: GCS WGS 1984

