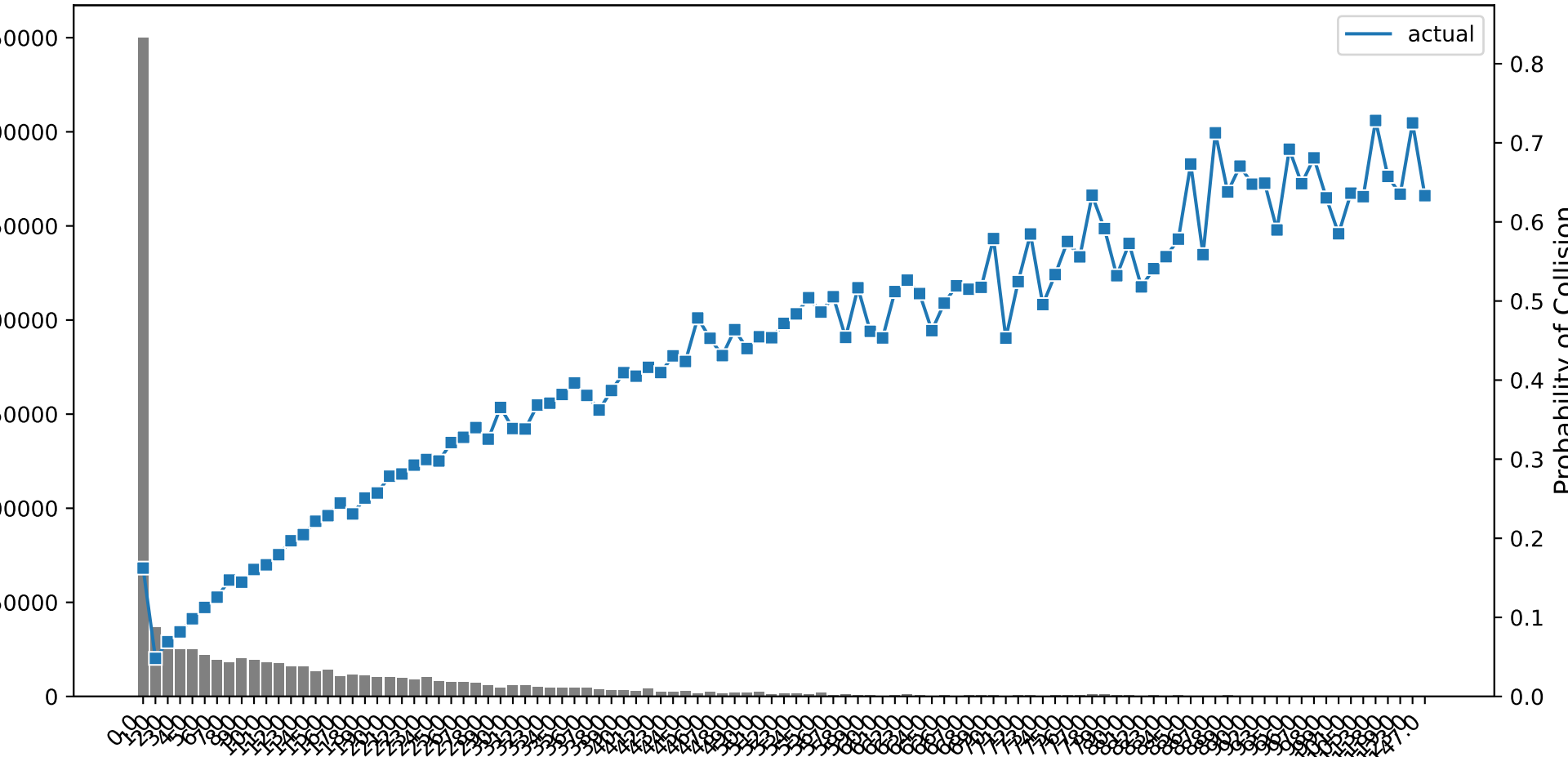
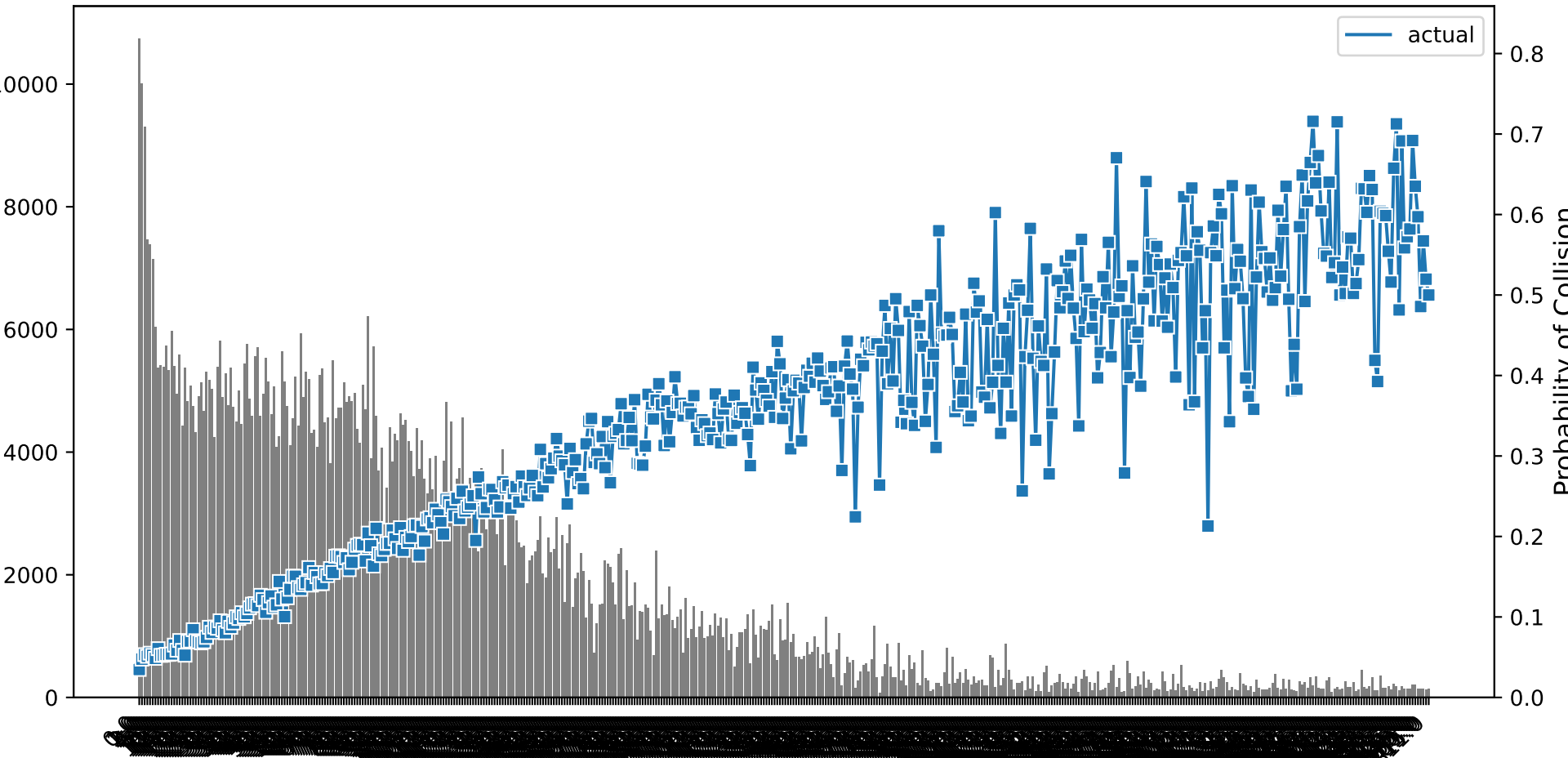


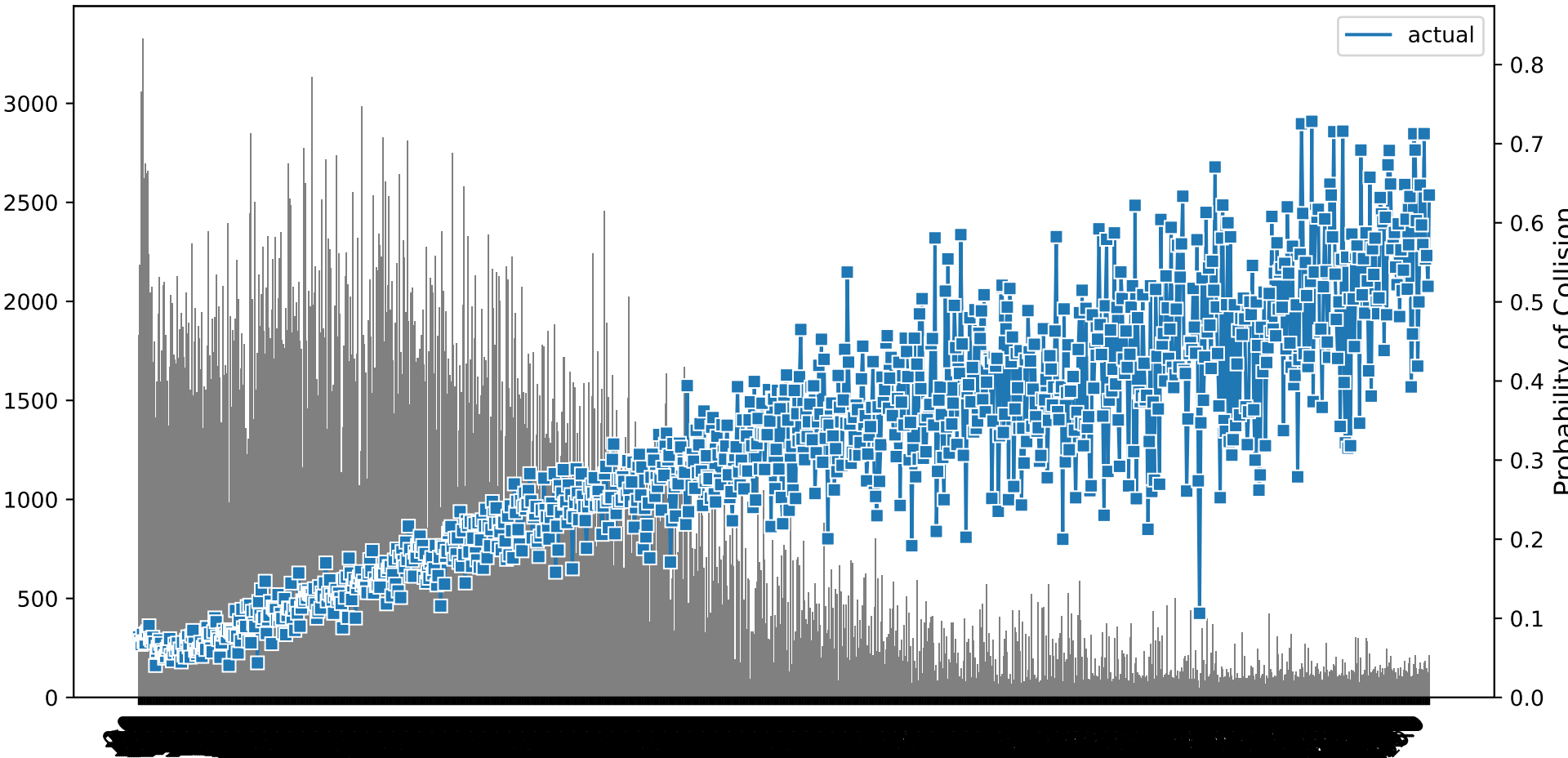
prev2_yr_coll_cnt



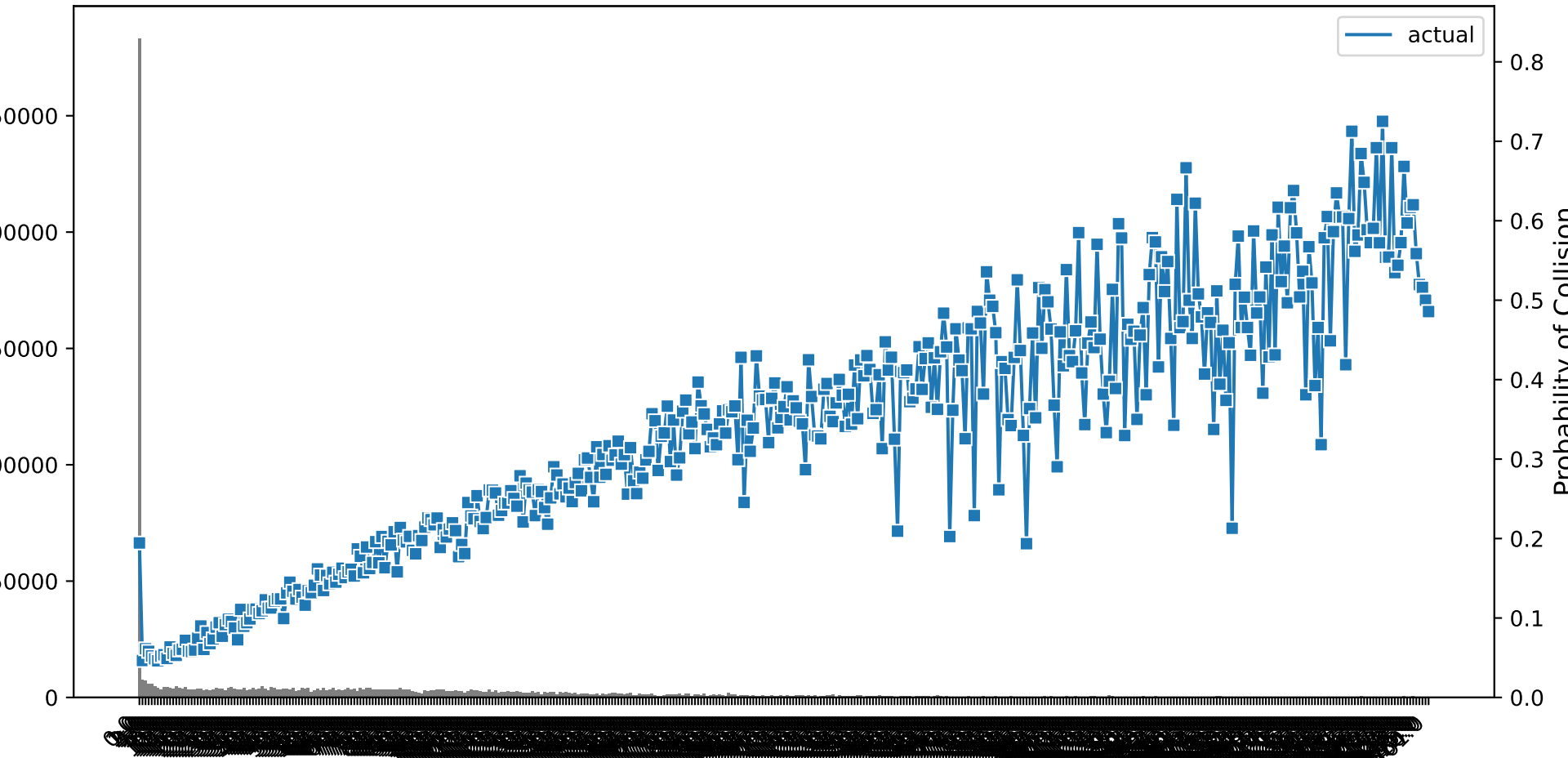
prev1_yr_coll_neighbor1



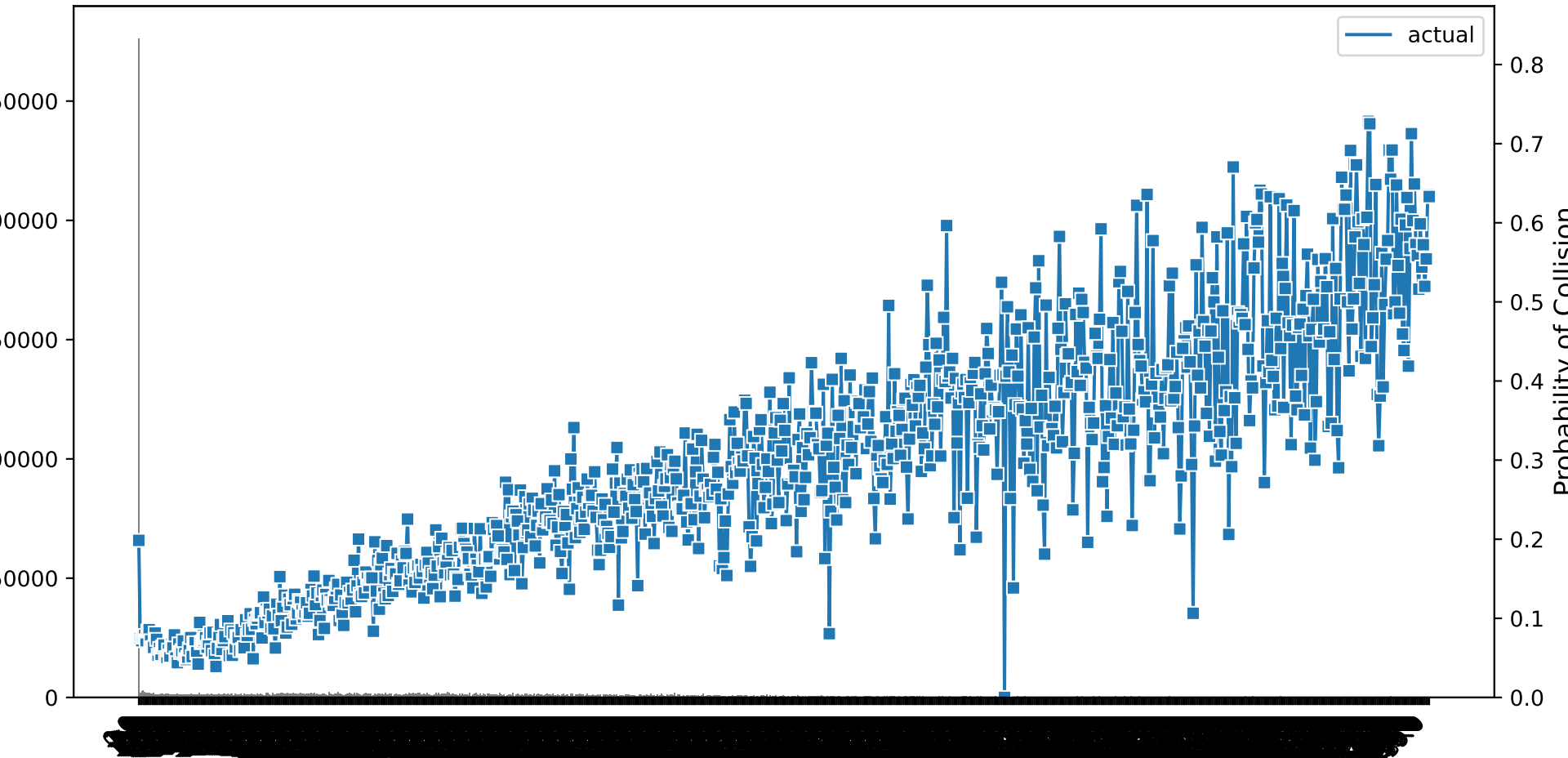
prev1_yr_coll_neighbor2



prev2_yr_coll_neighbor1



prev2_yr_coll_neighbor2



noaa_wind_speed

