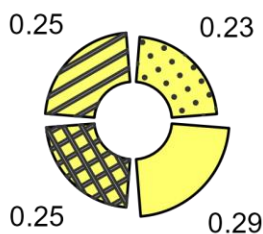
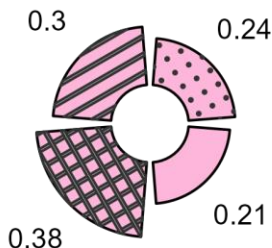


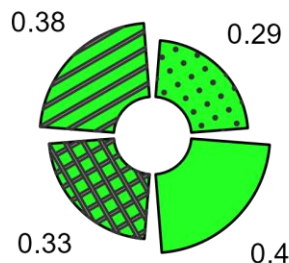
**Cluster 1 (n = 435,
Mean NEVI = 0.26)**



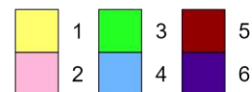
**Cluster 2 (n = 331,
Mean NEVI = 0.28)**



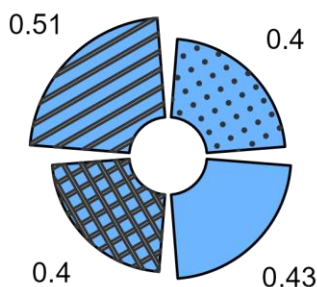
**Cluster 3 (n = 903,
Mean NEVI = 0.35)**



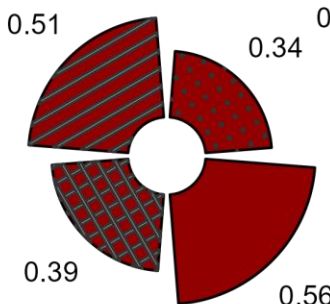
**Neighborhood
Environmental
Vulnerability Index
Cluster**



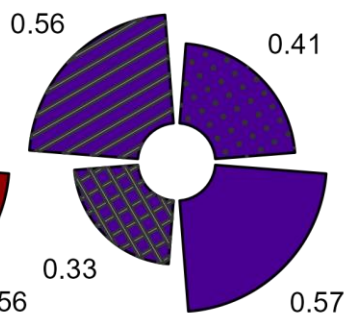
**Cluster 4 (n = 5,
Mean NEVI = 0.44)**



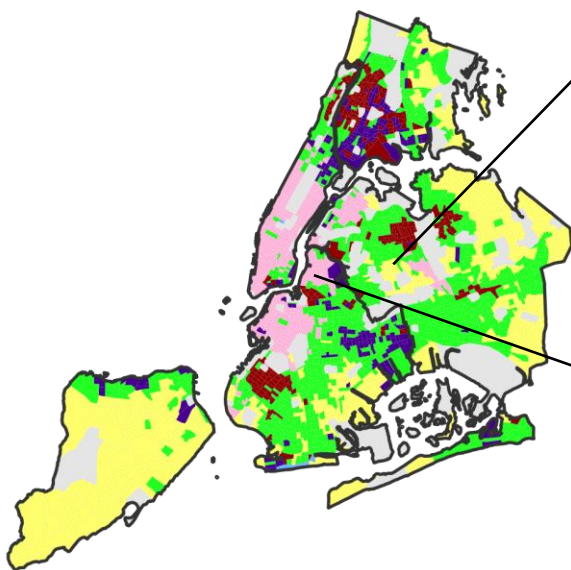

**Cluster 5 (n = 241,
Mean NEVI = 0.45)**



**Cluster 6 (n = 171,
Mean NEVI = 0.47)**



Domain Score



Census Tract 671

Queens
(NEVI = 0.239,
in Cluster 1)



Vulnerability Domain

Demographics
Economic Indicators
Residential characteristics
Health status

Census Tract 519

Brooklyn
(NEVI = 0.239,
in Cluster 2)

