

Cadastral Records Enquiry Report

Ref : GlobalX Information Pty Ltd

Requested Parcel : Lot 42 DP 1096879
















Identified Parcel : Lot 42 DP 1096879

Locality : WOODFORD ISLAND

LGA : CLARENCE VALLEY

Parish : WOODFORD

County : CLARENCE

	Status	Surv/Comp	Purpose
DP568779 Lot(s): 2			
 DP1167490	REGISTERED	SURVEY	RESUMPTION OR ACQUISITION
DP592644 Lot(s): 1			
 DP1167490	REGISTERED	SURVEY	RESUMPTION OR ACQUISITION
DP701190 Lot(s): 1182			
 DP1154461	REGISTERED	SURVEY	SUBDIVISION
DP814134 Lot(s): 11			
 DP1167490	REGISTERED	SURVEY	RESUMPTION OR ACQUISITION
DP863427 Lot(s): 11			
 DP1004944	REGISTERED	SURVEY	SUBDIVISION
 DP1047185	REGISTERED	SURVEY	SUBDIVISION
DP873840 Lot(s): 41			
 DP1056287	REGISTERED	COMPILATION	EASEMENT
DP884319 Lot(s): 21			
 DP418693	HISTORICAL	SURVEY	UNRESEARCHED
 DP840115	HISTORICAL	SURVEY	SUBDIVISION
DP1004944 Lot(s): 1, 2, 3			
 DP863427	HISTORICAL	SURVEY	SUBDIVISION
DP1014491 Lot(s): 21, 22			
 DP508851	HISTORICAL	SURVEY	SUBDIVISION
DP1015464 Lot(s): 1, 2, 3, 4, 5, 6			
 DP868431	HISTORICAL	SURVEY	SUBDIVISION
DP1031456 Lot(s): 10			
 DP551785	HISTORICAL	SURVEY	SUBDIVISION
 DP577470	HISTORICAL	SURVEY	SUBDIVISION
 DP1015037	REGISTERED	SURVEY	SUBDIVISION
DP1035020 Lot(s): 10			
 DP1047185	REGISTERED	SURVEY	SUBDIVISION
Lot(s): 8, 9, 10			
 DP863427	HISTORICAL	SURVEY	SUBDIVISION
 DP1004944	REGISTERED	SURVEY	SUBDIVISION
DP1045370 Lot(s): 13, 14			
 DP862896	HISTORICAL	SURVEY	SUBDIVISION
DP1047039 Lot(s): 271			
 DP177967	HISTORICAL	SURVEY	UNRESEARCHED
DP1047185 Lot(s): 105			
 DP863427	HISTORICAL	SURVEY	SUBDIVISION
 DP1004944	REGISTERED	SURVEY	SUBDIVISION
 DP1035020	REGISTERED	SURVEY	SUBDIVISION
DP1056728 Lot(s): 12, 13, 14, 15, 16, 20			
 DP1035020	REGISTERED	SURVEY	SUBDIVISION
 DP1047185	REGISTERED	SURVEY	SUBDIVISION
Lot(s): 12, 13, 14, 15, 16, 17, 20			
 DP863427	HISTORICAL	SURVEY	SUBDIVISION
 DP1004944	REGISTERED	SURVEY	SUBDIVISION

Caution: For all **ACTIVITY PRIOR to SEPT 2002** you must refer to the RGs Charting and Reference Maps.

Cadastral Records Enquiry Report

Ref : GlobalX Information Pty Ltd

Requested Parcel : Lot 42 DP 1096879





























Identified Parcel : Lot 42 DP 1096879

Locality : WOODFORD ISLAND

LGA : CLARENCE VALLEY

Parish : WOODFORD

County : CLARENCE

	Status	Surv/Comp	Purpose
DP1064708			
Lot(s): 1			
 DP501796	HISTORICAL	SURVEY	SUBDIVISION
 DP751392	HISTORICAL	COMPILATION	CROWN ADMIN NO.
DP1088261			
Lot(s): 90, 91, 92			
 DP259883	HISTORICAL	SURVEY	SUBDIVISION
DP1092861			
Lot(s): 141, 142, 143, 144, 145			
 DP873840	HISTORICAL	SURVEY	SUBDIVISION
DP1096879			
Lot(s): 42			
 DP817664	HISTORICAL	SURVEY	SUBDIVISION
Lot(s): 41, 42			
 DP582523	HISTORICAL	SURVEY	SUBDIVISION
DP1114207			
Lot(s): 7019			
 NSW GAZ. 19-12-2003 Folio : 11580 EASEMENT FOR POWER SUPPLY LINE 1 WIDE SHOWN IN DP267968 ACQUIRED UNDER THE ELECTRICITY SUPPLY ACT, 1995			
DP1118828			
Lot(s): 41, 42			
 DP259883	HISTORICAL	SURVEY	SUBDIVISION
DP1121083			
Lot(s): 81, 82			
 DP259883	HISTORICAL	SURVEY	SUBDIVISION
 DP1088261	REGISTERED	SURVEY	SUBDIVISION
DP1140328			
Lot(s): 2			
 NSW GAZ. 17-07-2009 Folio : 4093 CLOSED ROAD LOTS 1-3 DP1140328			
DP1154461			
Lot(s): 21			
 DP951001	HISTORICAL	SURVEY	UNRESEARCHED
Lot(s): 20, 21			
 DP804517	HISTORICAL	SURVEY	SUBDIVISION
DP1167947			
Lot(s): 21			
 DP177967	HISTORICAL	SURVEY	UNRESEARCHED
 DP751377	HISTORICAL	COMPILATION	CROWN ADMIN NO.
 DP1047039	REGISTERED	SURVEY	SUBDIVISION
DP1181678			
Lot(s): 18			
 DP418693	HISTORICAL	SURVEY	UNRESEARCHED
 DP840115	HISTORICAL	SURVEY	SUBDIVISION
 DP846391	HISTORICAL	COMPILATION	ROADS ACT, 1993
 DP884319	REGISTERED	SURVEY	SUBDIVISION
DP1185417			
Lot(s): 221			
 DP177967	HISTORICAL	SURVEY	UNRESEARCHED
 DP551785	HISTORICAL	SURVEY	SUBDIVISION
 DP577470	HISTORICAL	SURVEY	SUBDIVISION
 DP1015037	REGISTERED	SURVEY	SUBDIVISION
 DP1031456	REGISTERED	SURVEY	SUBDIVISION
 DP1047039	REGISTERED	SURVEY	SUBDIVISION
 DP1115479	REGISTERED	SURVEY	SUBDIVISION
 DP1167947	REGISTERED	SURVEY	SUBDIVISION

Caution: For all **ACTIVITY PRIOR to SEPT 2002** you must refer to the RGs Charting and Reference Maps.

Cadastral Records Enquiry Report

Ref : GlobalX Information Pty Ltd

Requested Parcel : Lot 42 DP 1096879























Identified Parcel : Lot 42 DP 1096879

Locality : WOODFORD ISLAND

LGA : CLARENCE VALLEY

Parish : WOODFORD

County : CLARENCE

	Status	Surv/Comp	Purpose
DP1199636			
Lot(s): 130			
 DP177967	HISTORICAL	SURVEY	UNRESEARCHED
 DP1047039	REGISTERED	SURVEY	SUBDIVISION
 DP1115944	HISTORICAL	COMPILATION	DEPARTMENTAL
 DP1167947	REGISTERED	SURVEY	SUBDIVISION
 DP1185417	REGISTERED	COMPILATION	SUBDIVISION
Lot(s): 130, 131, 132			
 DP551785	HISTORICAL	SURVEY	SUBDIVISION
 DP577470	HISTORICAL	SURVEY	SUBDIVISION
 DP1015037	REGISTERED	SURVEY	SUBDIVISION
 DP1031456	REGISTERED	SURVEY	SUBDIVISION
 DP1115479	REGISTERED	SURVEY	SUBDIVISION
Lot(s): 132			
 DP552875	HISTORICAL	SURVEY	SUBDIVISION
Road			
Polygon Id(s): 171799813			
	NSW GAZ.	22-02-2013	Folio : 482
ACQUIRED FOR THE PURPOSES OF THE ELECTRICITY SUPPLY ACT, 1995			
EASEMENT FOR MULTI-PURPOSE ELECTRICAL INSTALLATION 13 WIDE DESIGNATED (B) SHOWN ON DP1171123			
	NSW GAZ.	05-03-1999	Folio : 1832
RESERVED AS PART OF MUNRO ISLAND NATURE RESERVE AFFECTING THE AREA KNOWN AS MUNRO ISLAND ON THE CLARENCE RIVER DOWN TO MEAN LOW WATER MARK			
Polygon Id(s): 171799814			
	NSW GAZ.	26-06-2015	Folio : 1899
CLOSED ROAD			
LOT 1 DP1203120			
Polygon Id(s): 171799813, 171799814			
	DP1203120	REGISTERED	SURVEY
ROADS ACT, 1993			
Unidentified			
Polygon Id(s): 103704152			
	FEE IS CROWN LAND		
Polygon Id(s): 104360483			
	DP1056287	REGISTERED	COMPILATION
EASEMENT			
Water Feature			
Polygon Id(s): 106757380			
	DP1158314	REGISTERED	COMPILATION
EASEMENT			
	DP1167490	REGISTERED	SURVEY
RESUMPTION OR ACQUISITION			
	NSW GAZ.	22-02-2013	Folio : 482
ACQUIRED FOR THE PURPOSES OF THE ELECTRICITY SUPPLY ACT, 1995			
EASEMENT FOR OVERHEAD POWERLINES 30 WIDE DESIGNATED (2) SHOWN ON DP1158314			
Polygon Id(s): 108018133			
	DP1167059	REGISTERED	SURVEY
EASEMENT			
	NSW GAZ.	22-02-2013	Folio : 482
ACQUIRED FOR THE PURPOSES OF THE ELECTRICITY SUPPLY ACT, 1995			
EASEMENT FOR MULTI-PURPOSE ELECTRICAL INSTALLATION 13 WIDE DESIGNATED (B) SHOWN ON DP1171123			

Caution: For all **ACTIVITY PRIOR to SEPT 2002** you must refer to the RGs Charting and Reference Maps.