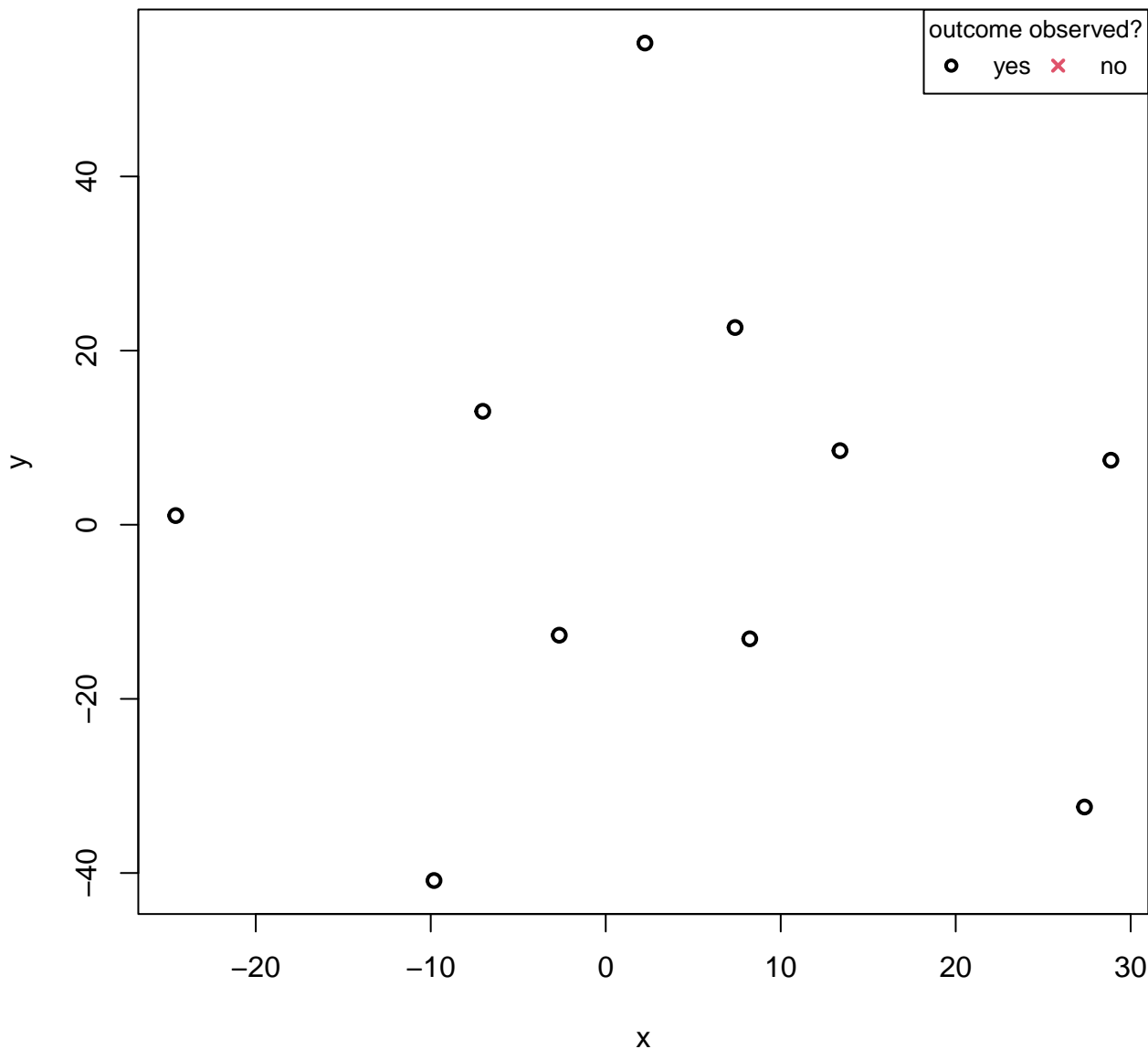
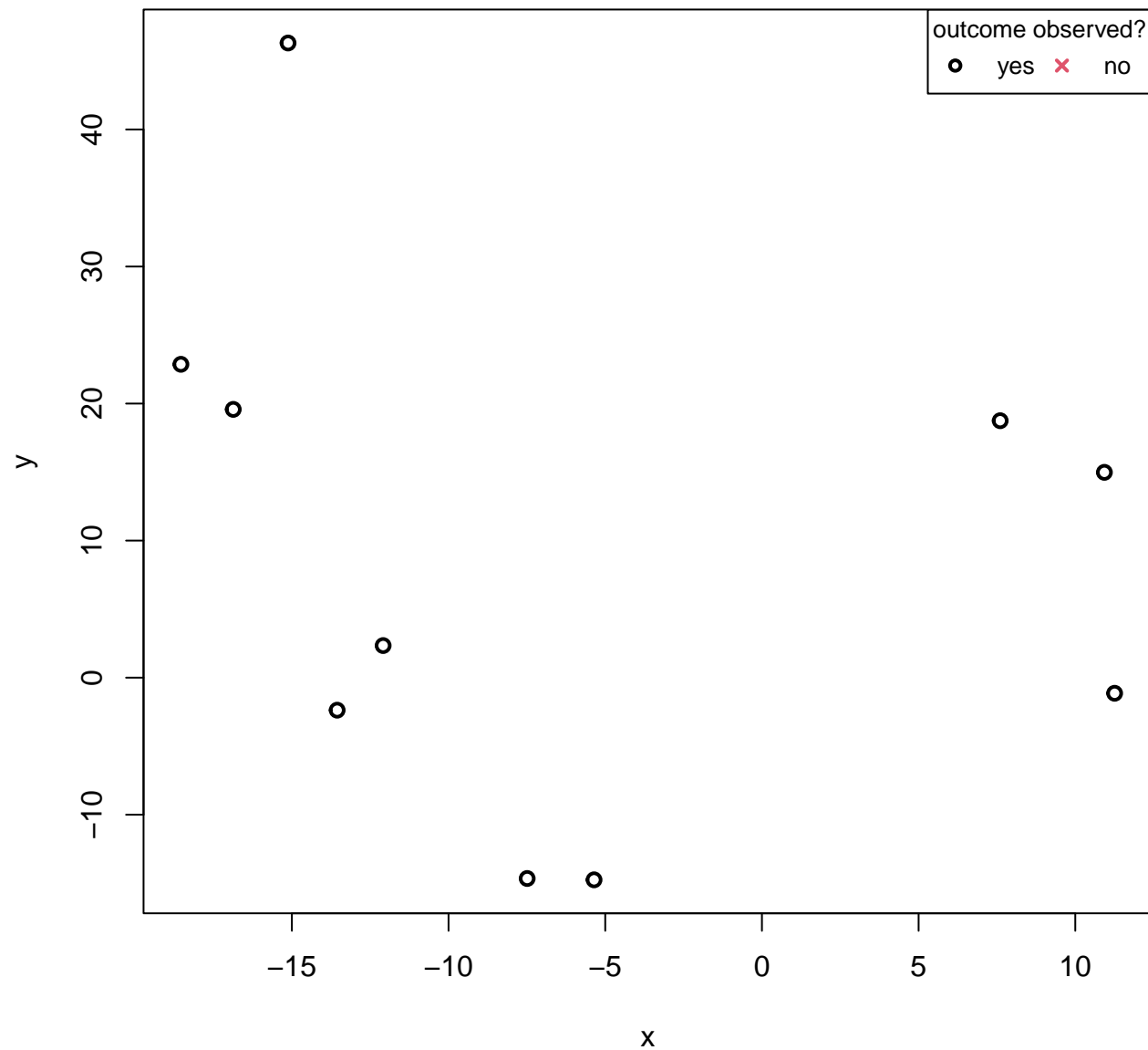


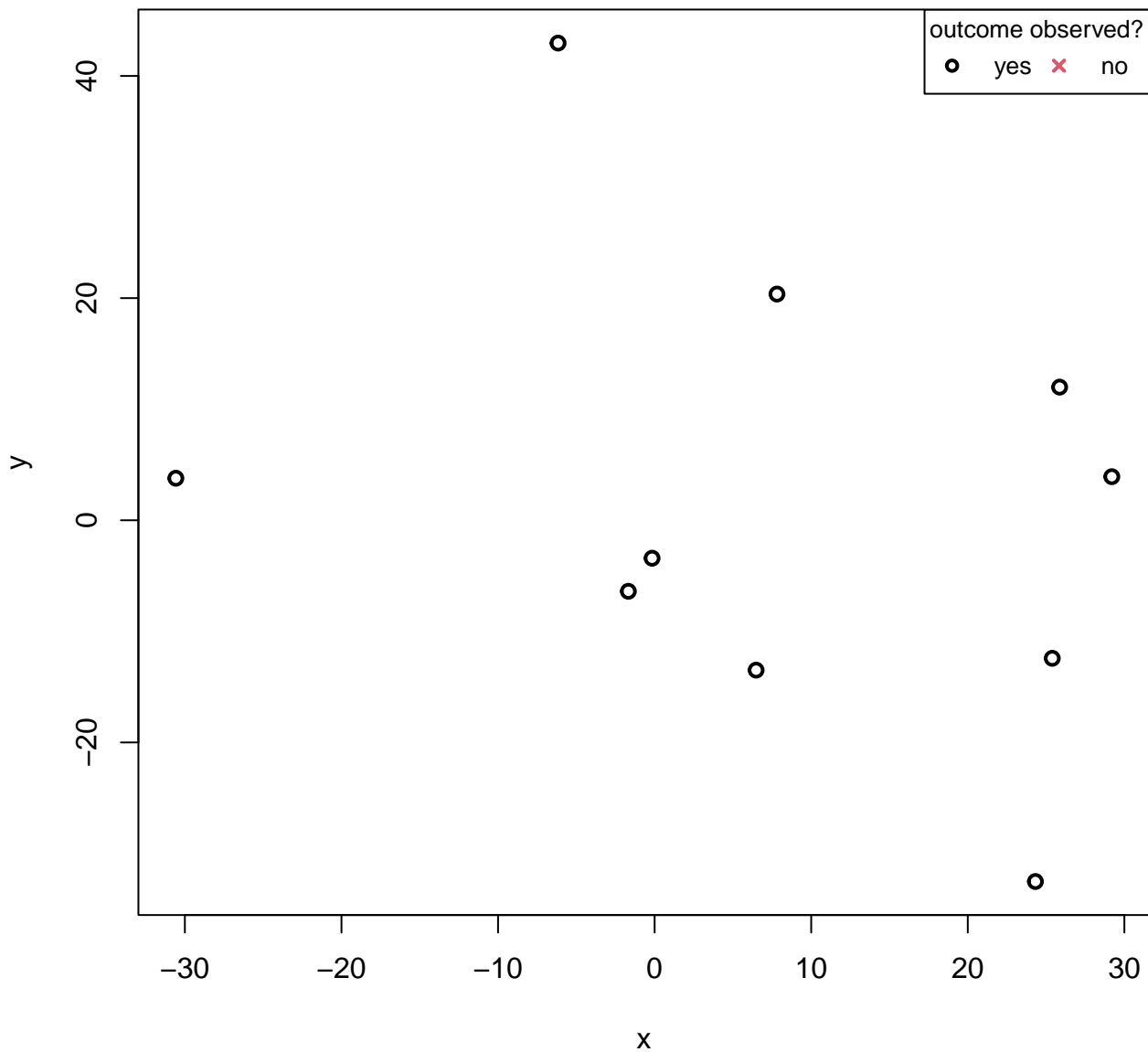
Coordinate plot



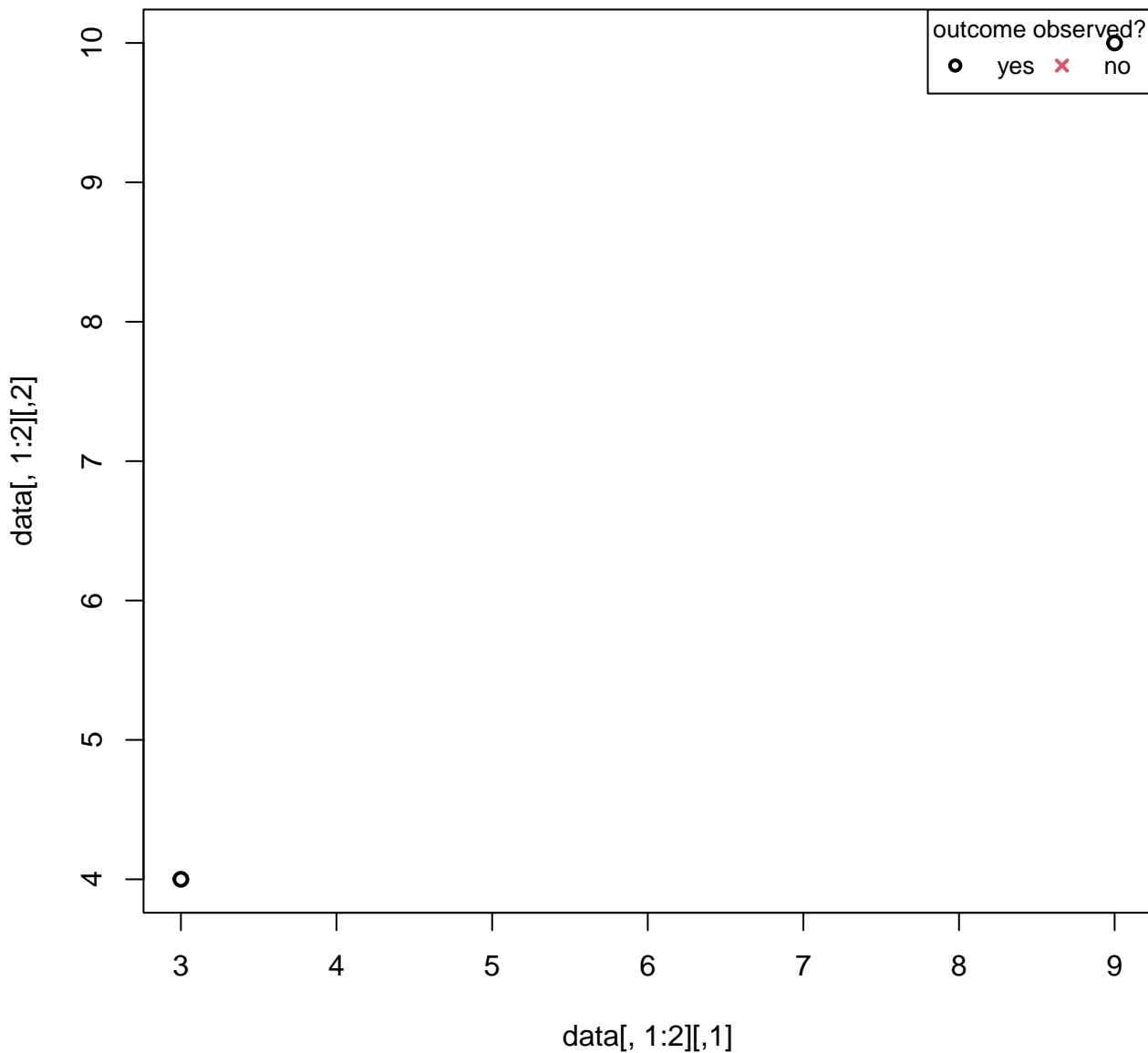
Coordinate plot



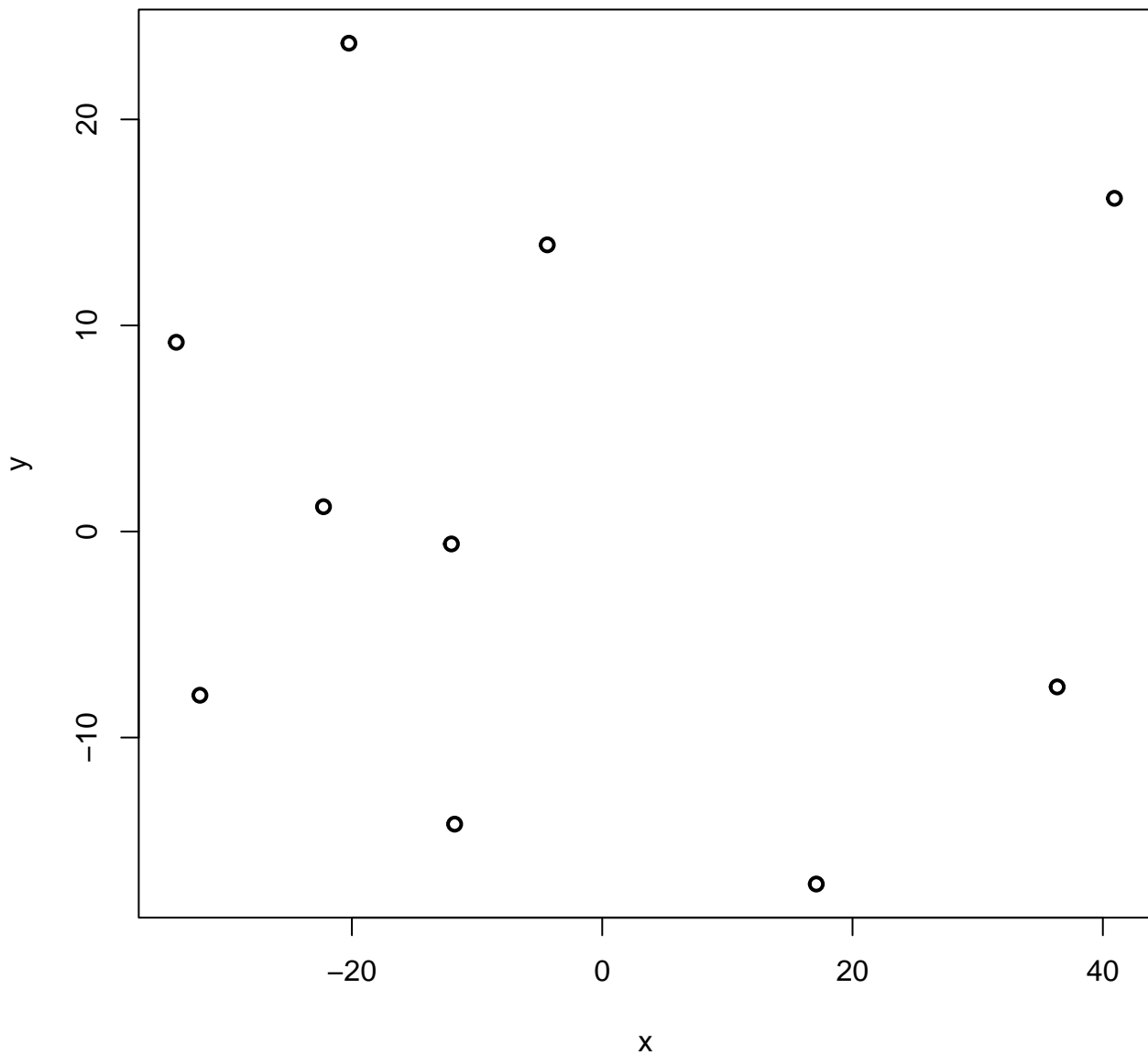
Coordinate plot



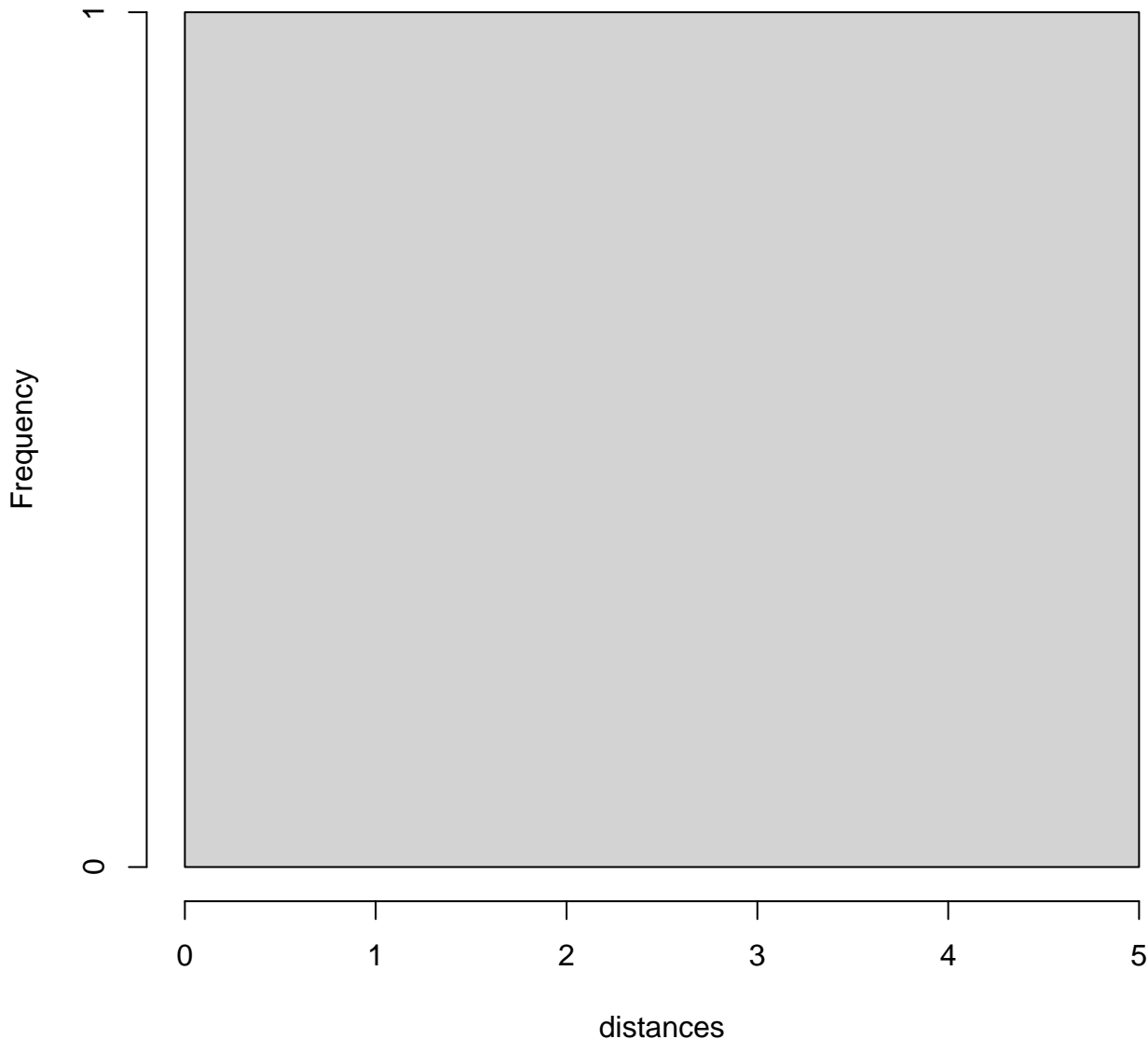
# Coordinate plot



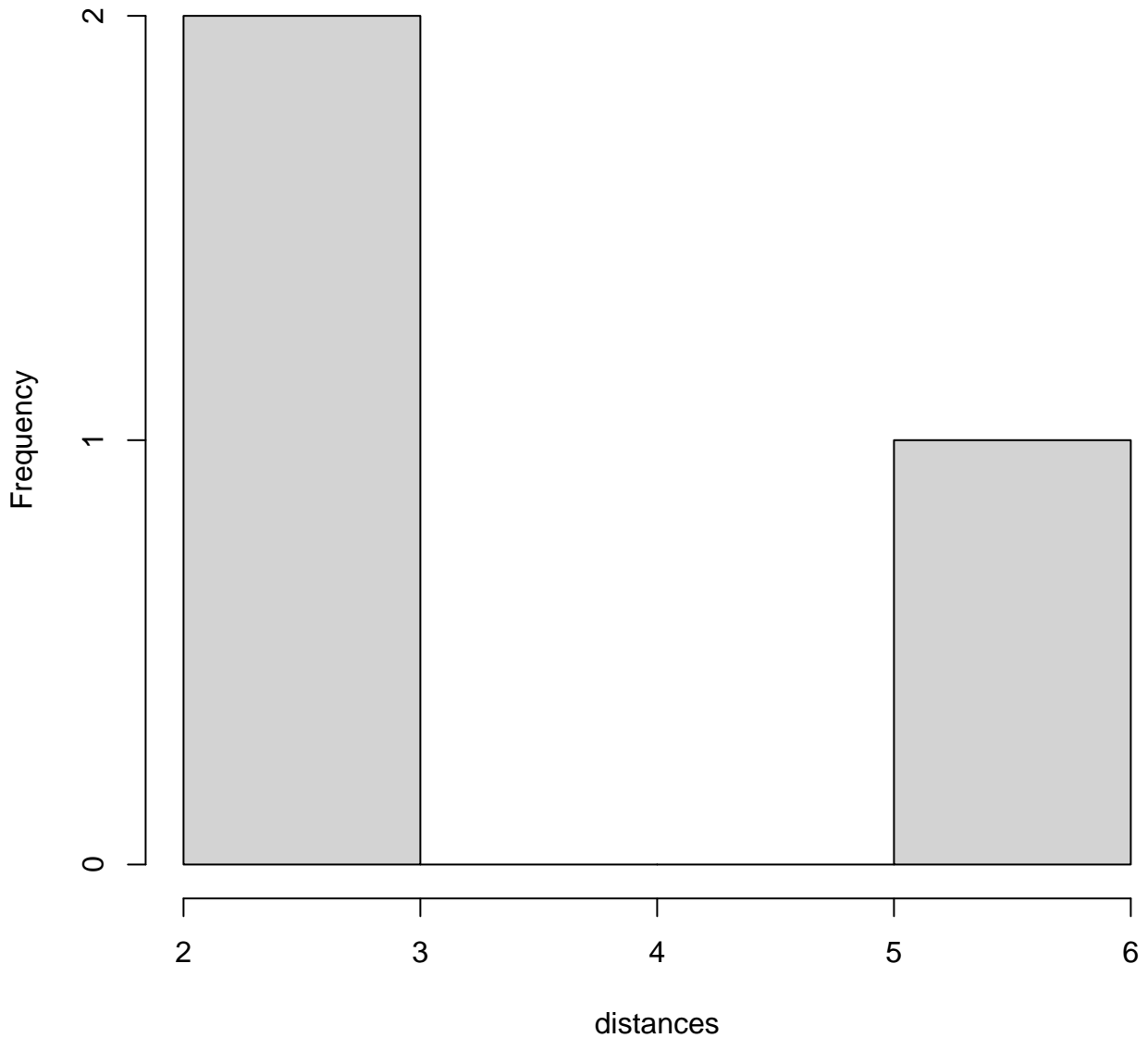
**Coordinate plot**



Histogram of distances



**Histogram of distances**



**Histogram of distances**

