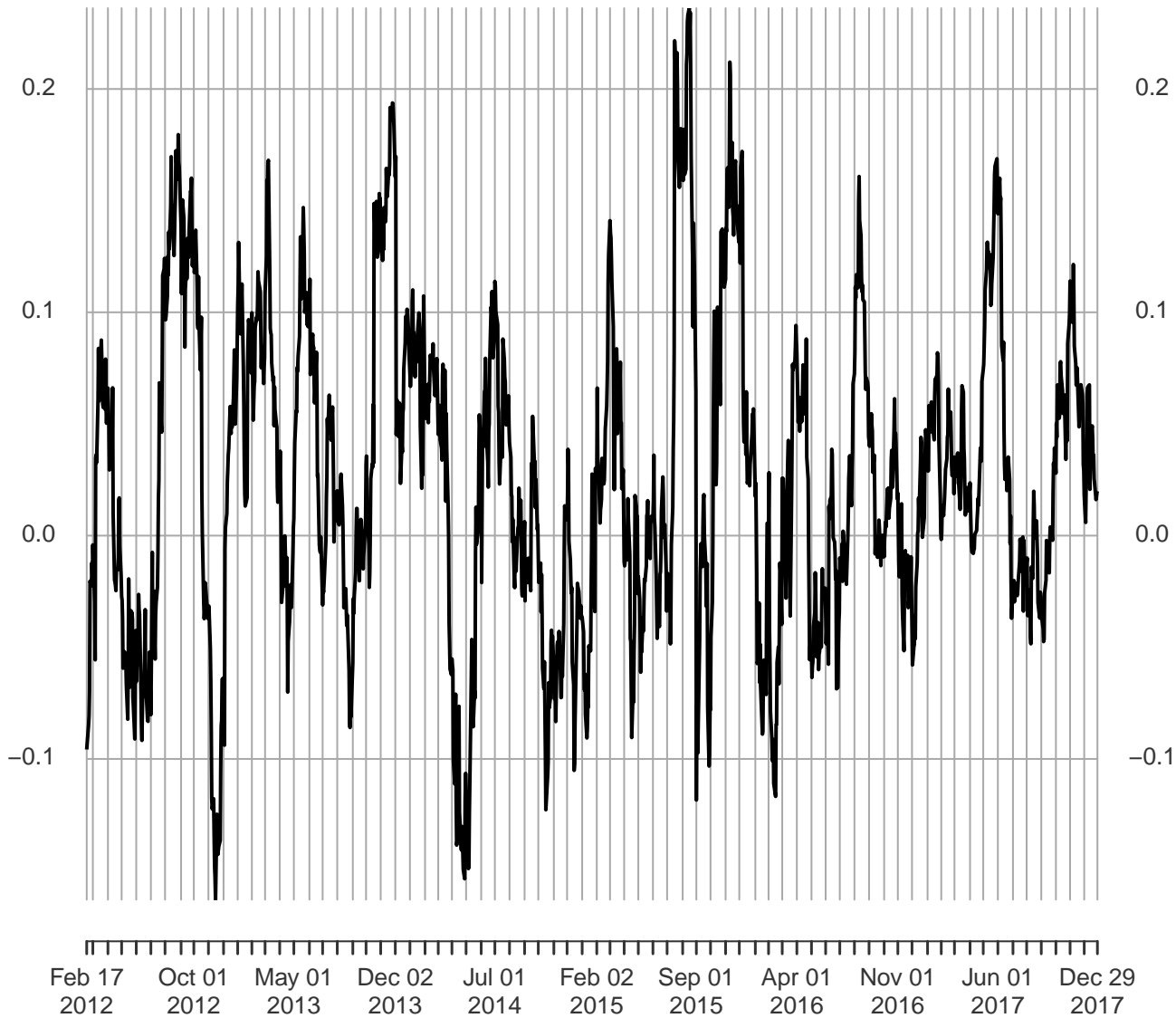
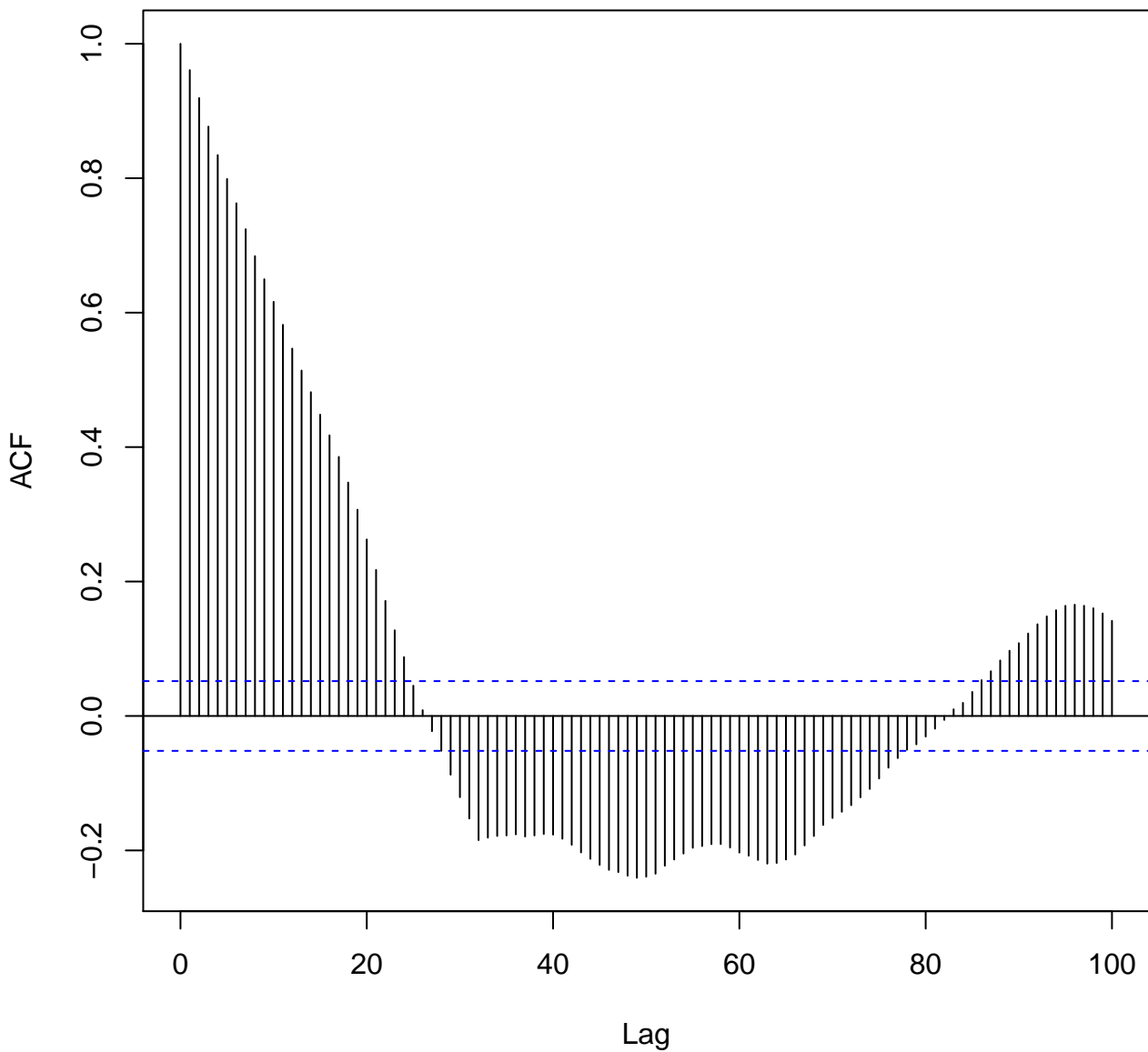


log returns plot

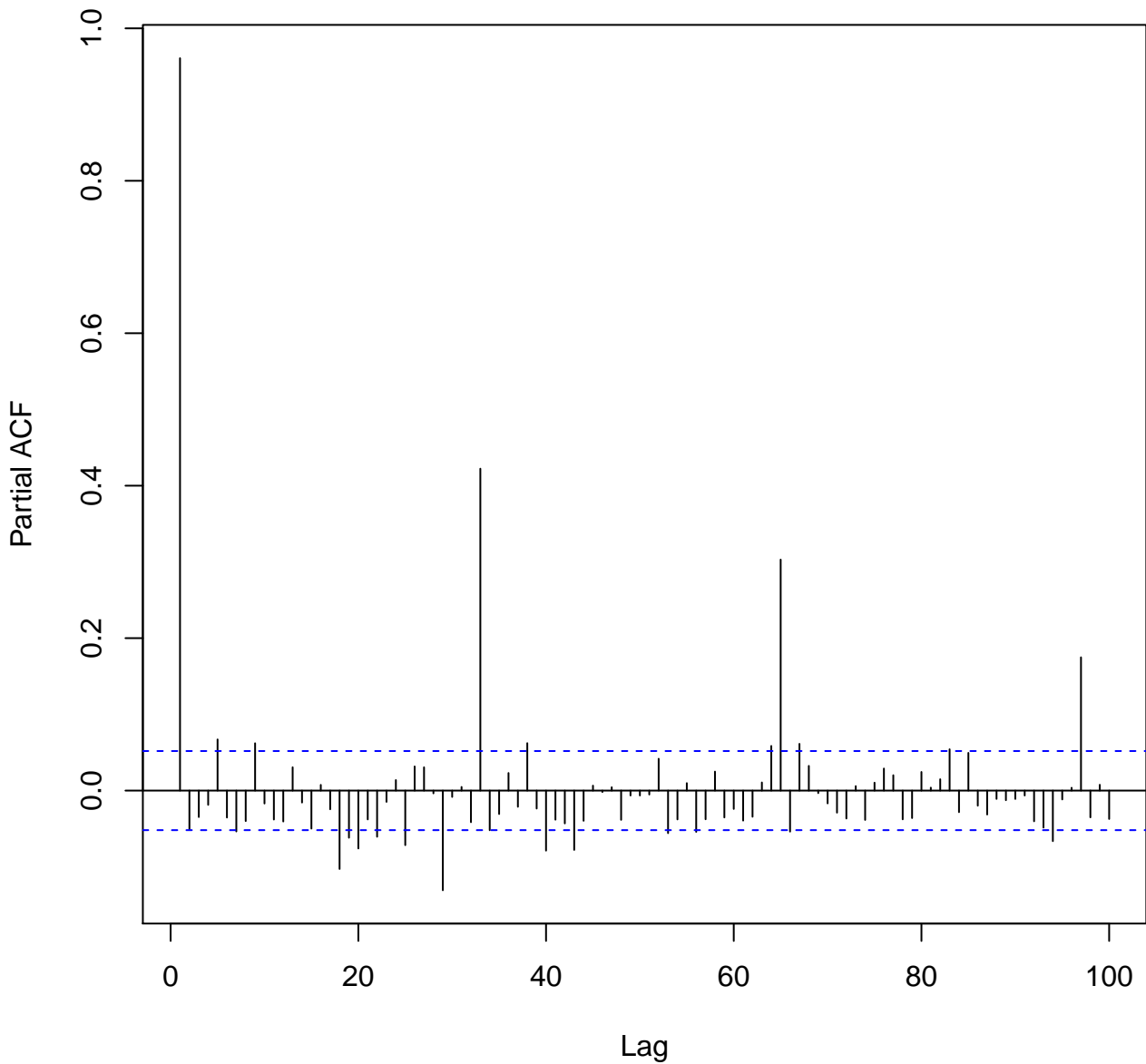
2012-02-17 / 2017-12-29



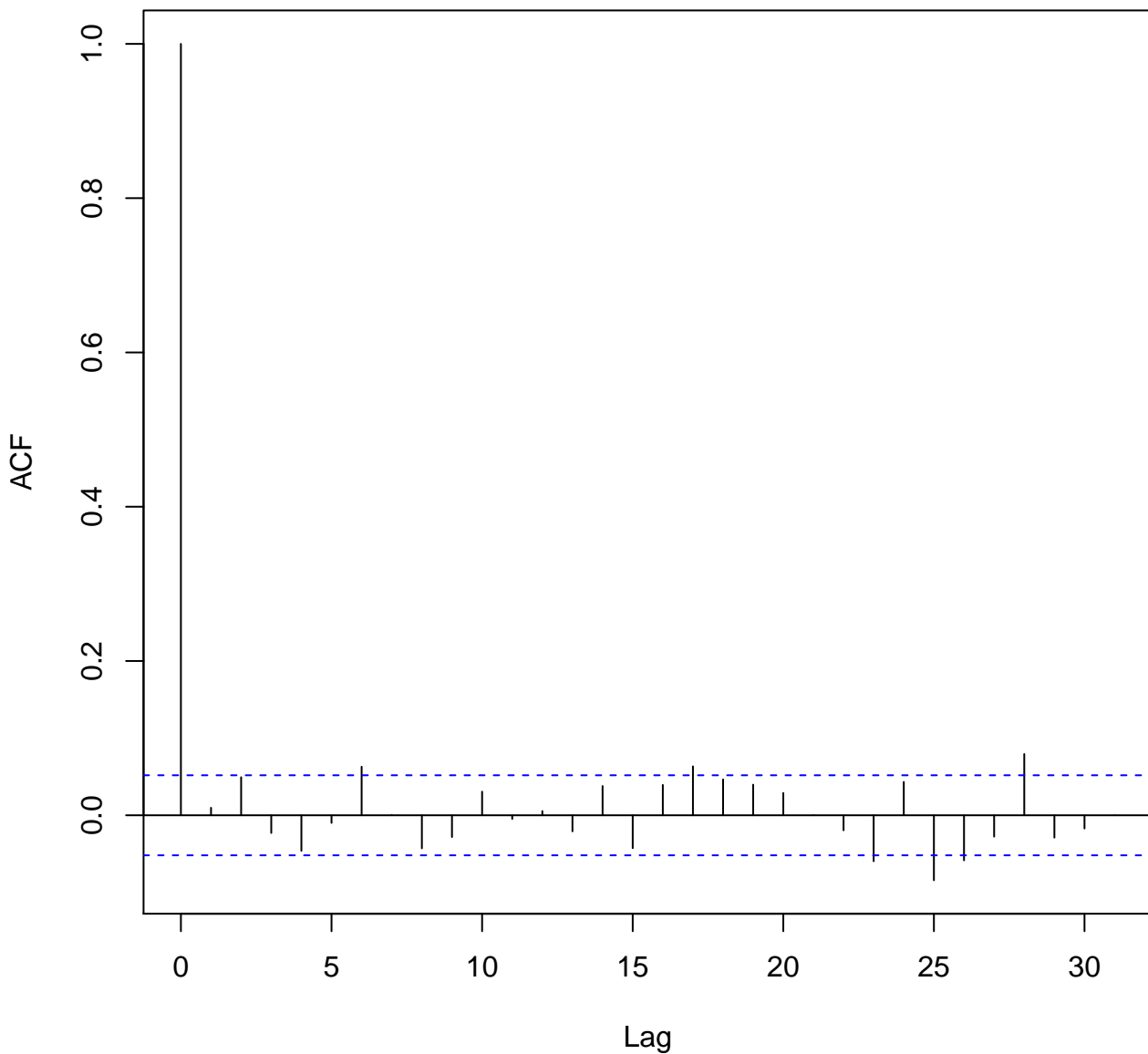
ACF Plot



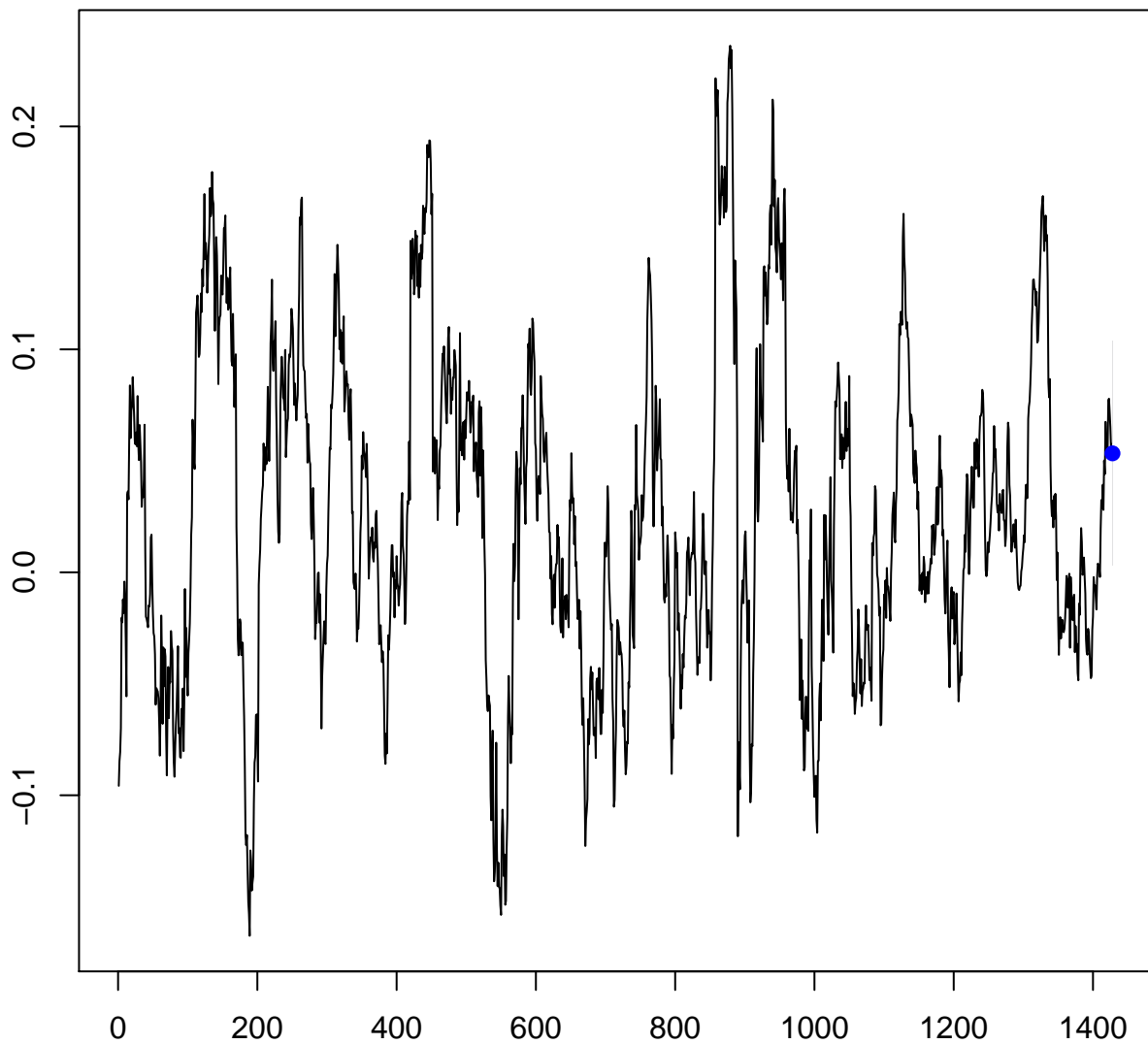
PACF Plot



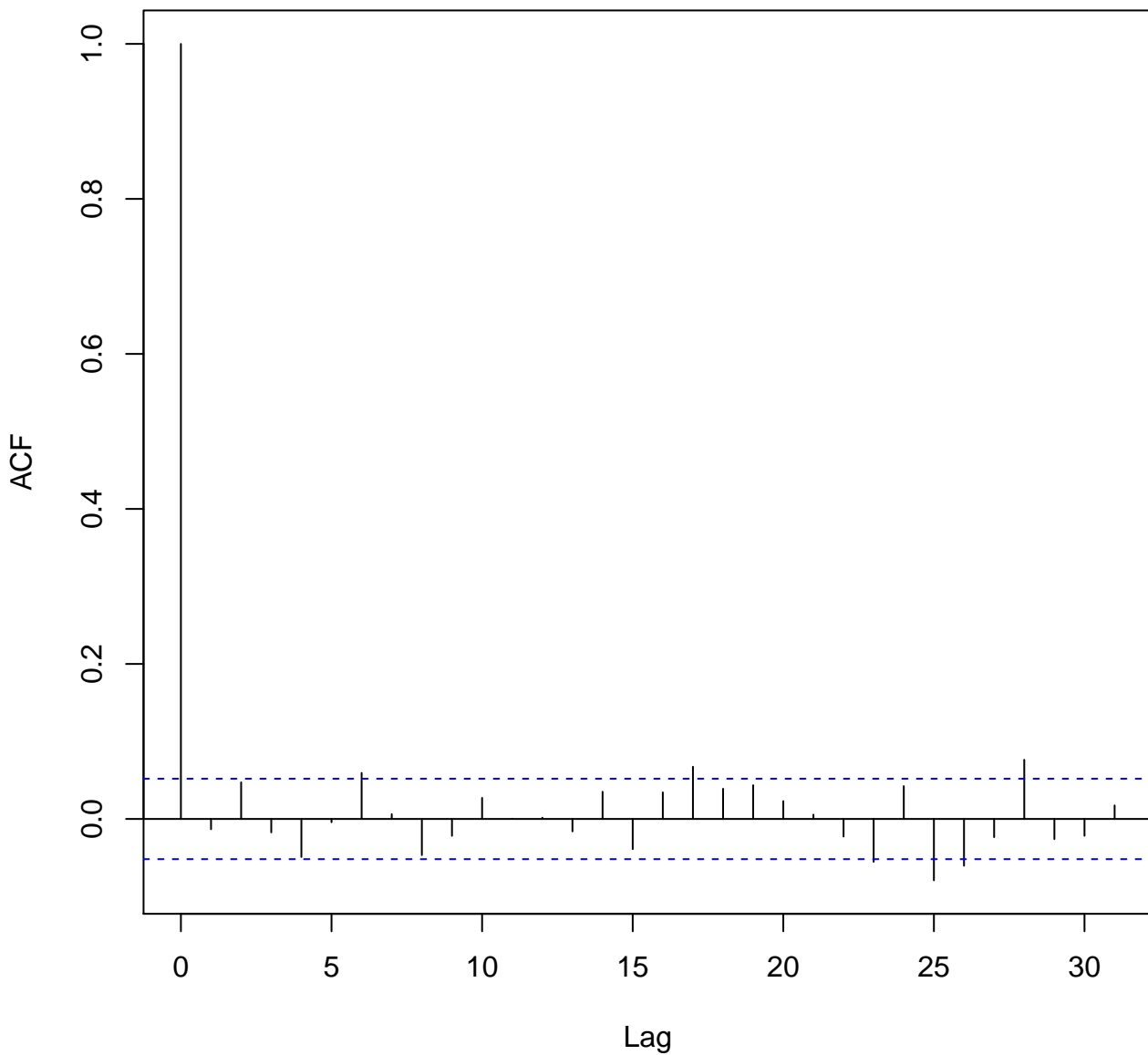
Residuals plot



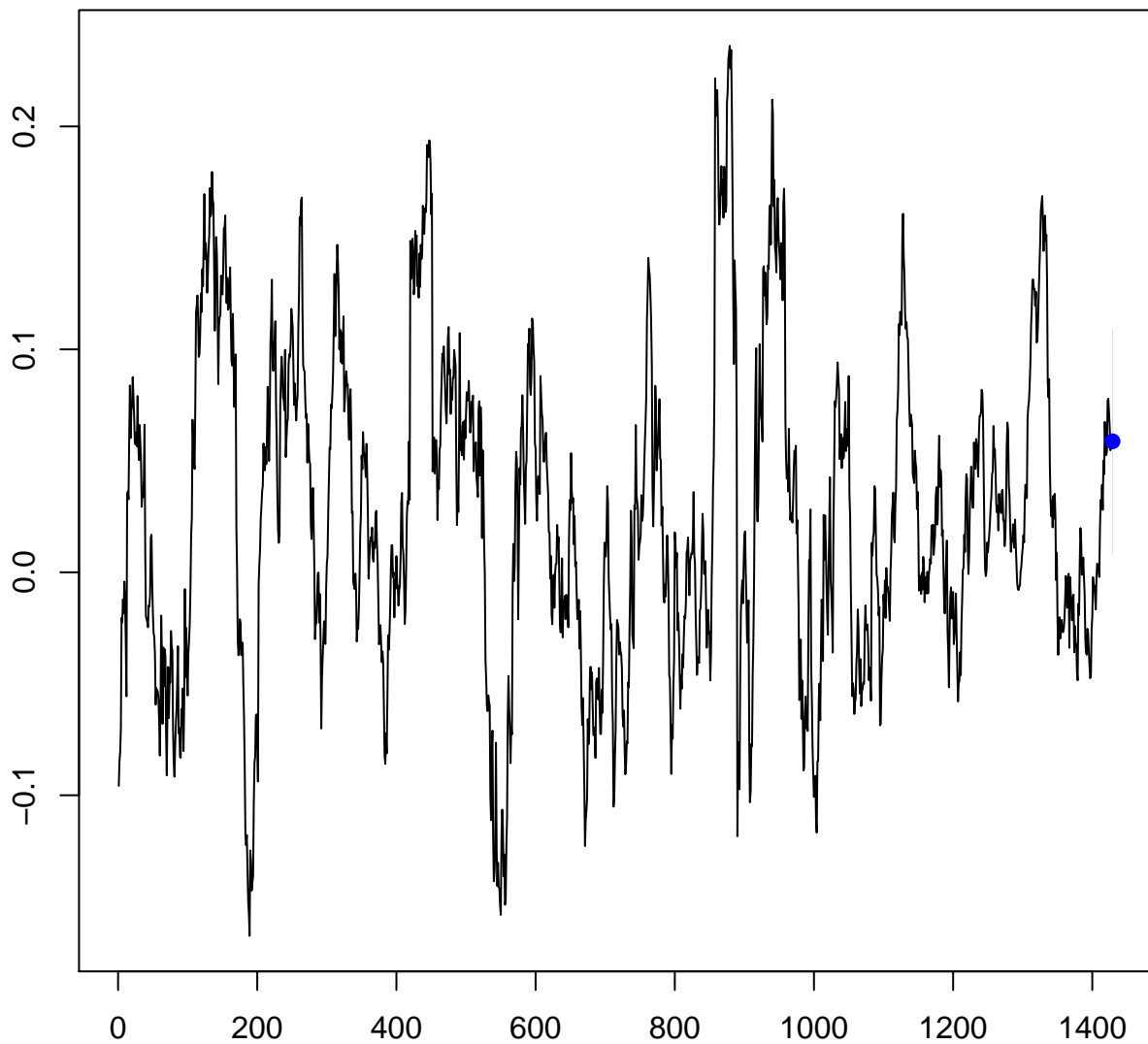
ARIMA Forecast



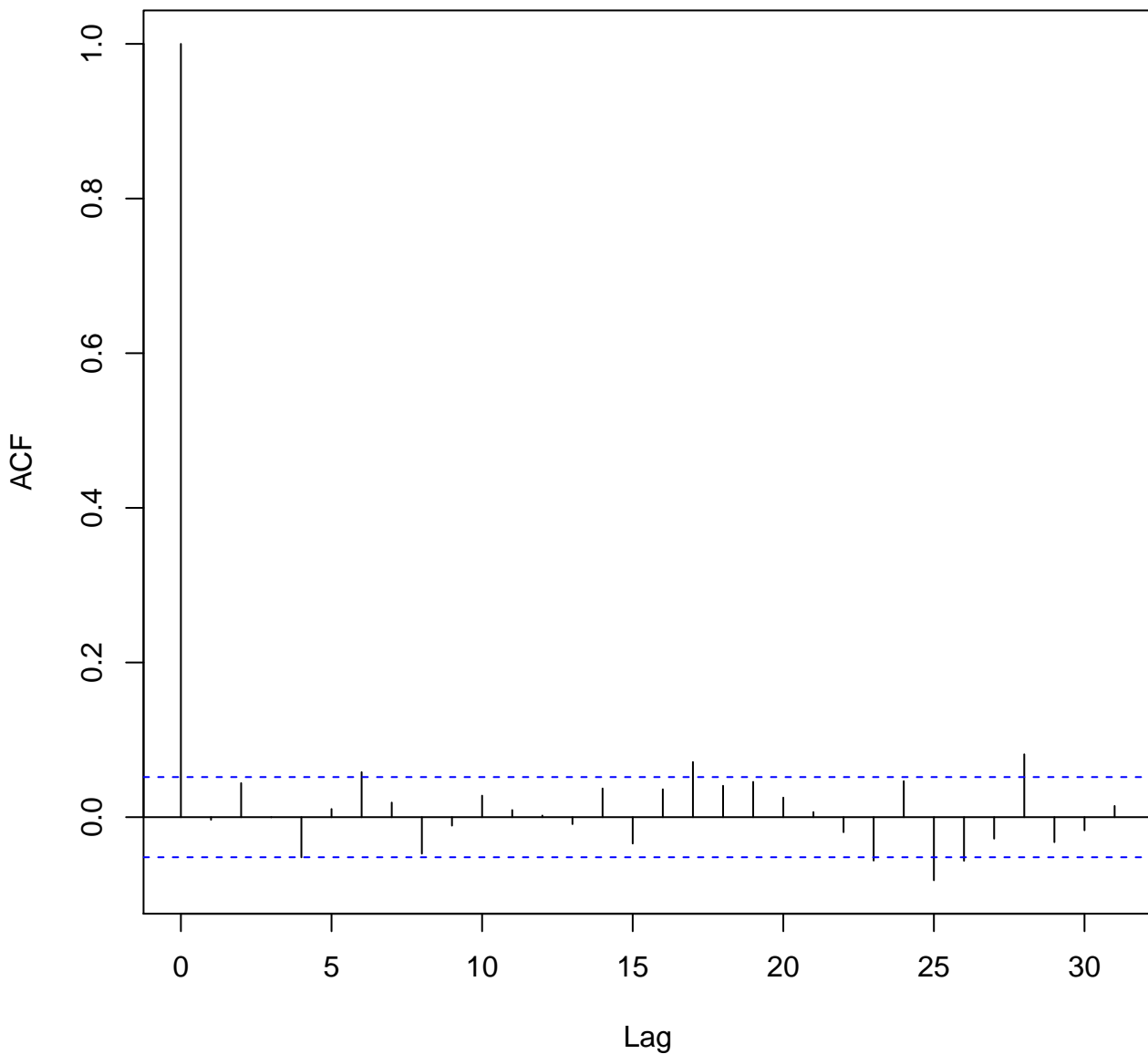
Residuals plot



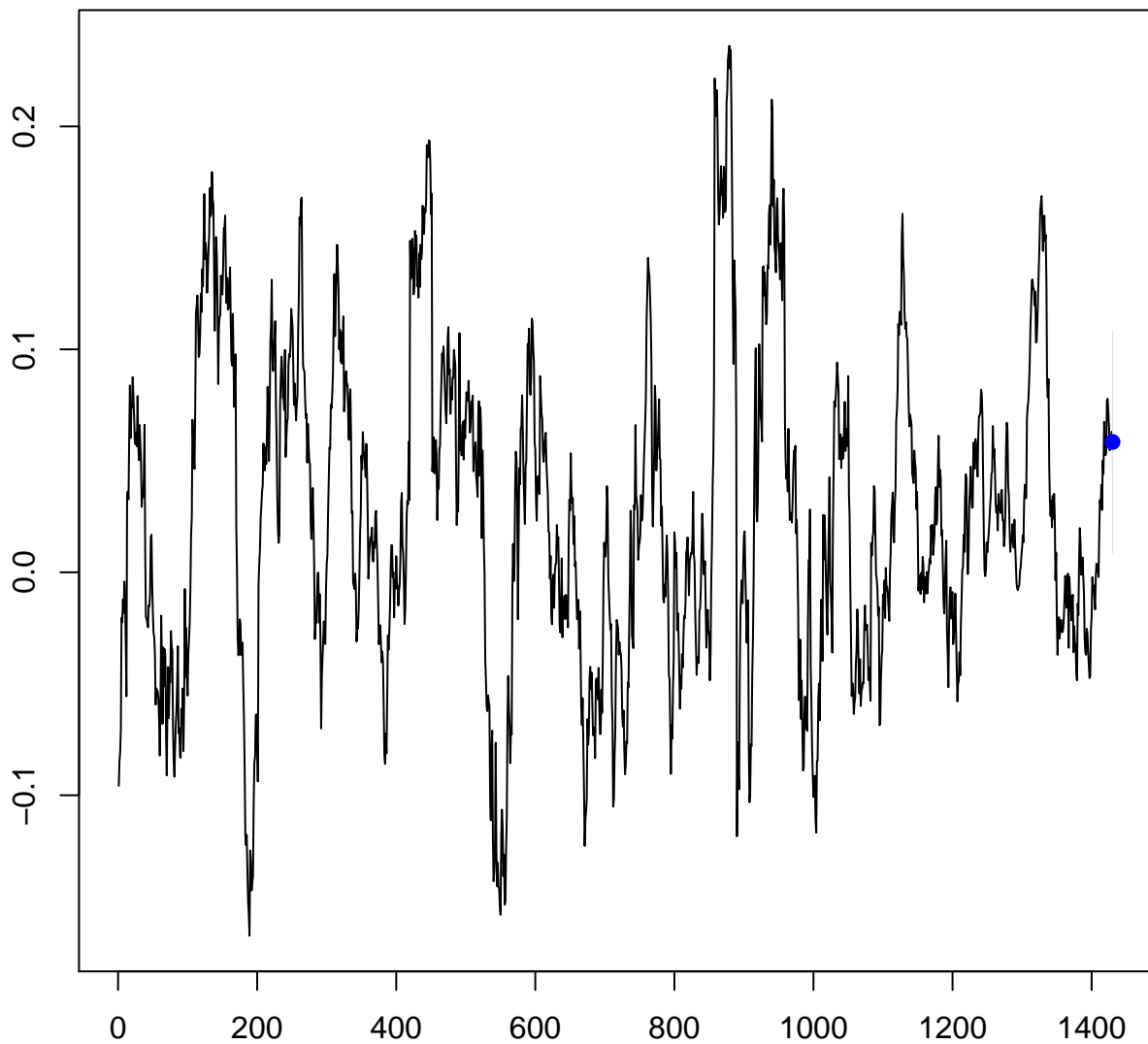
ARIMA Forecast



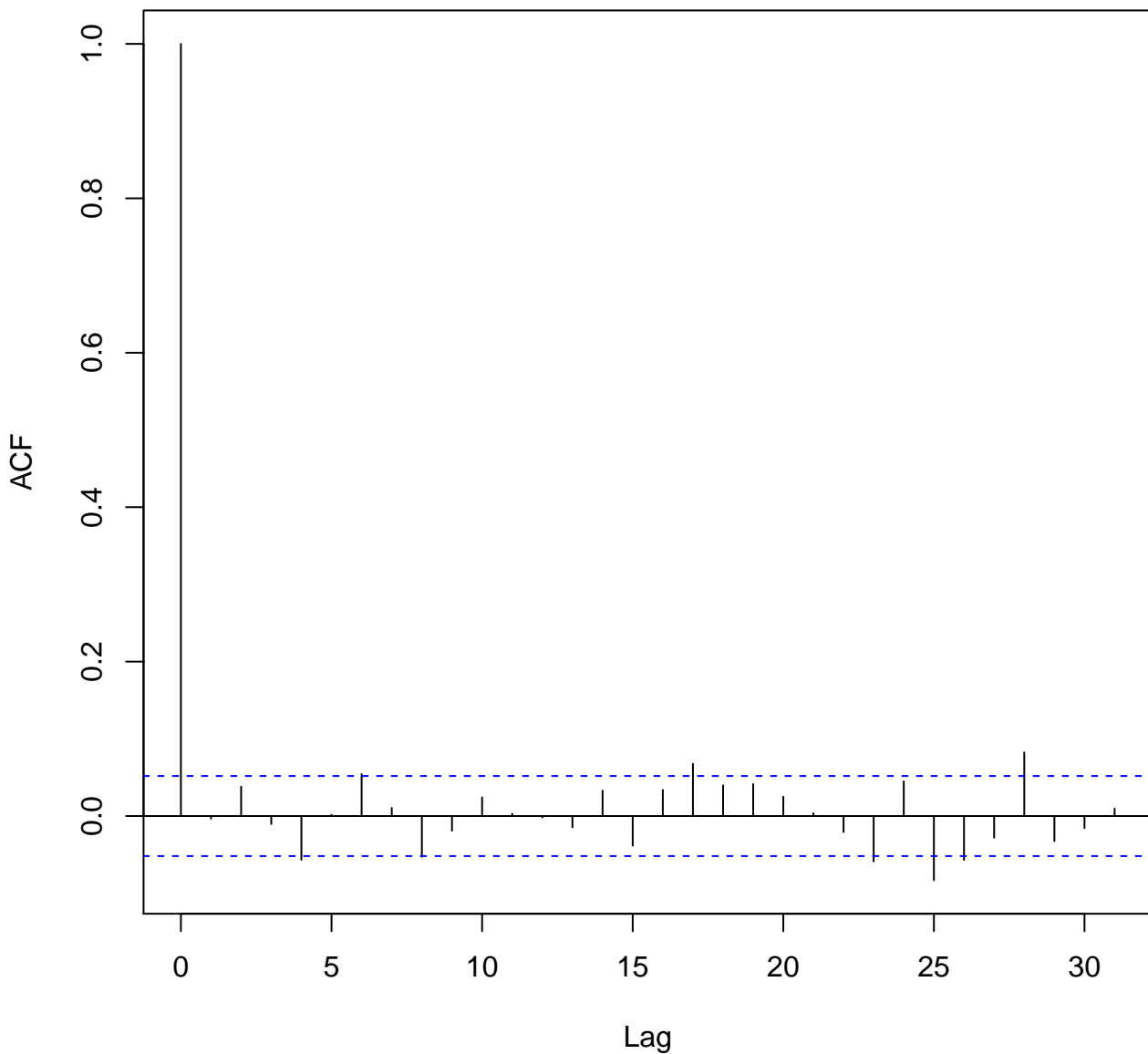
Residuals plot



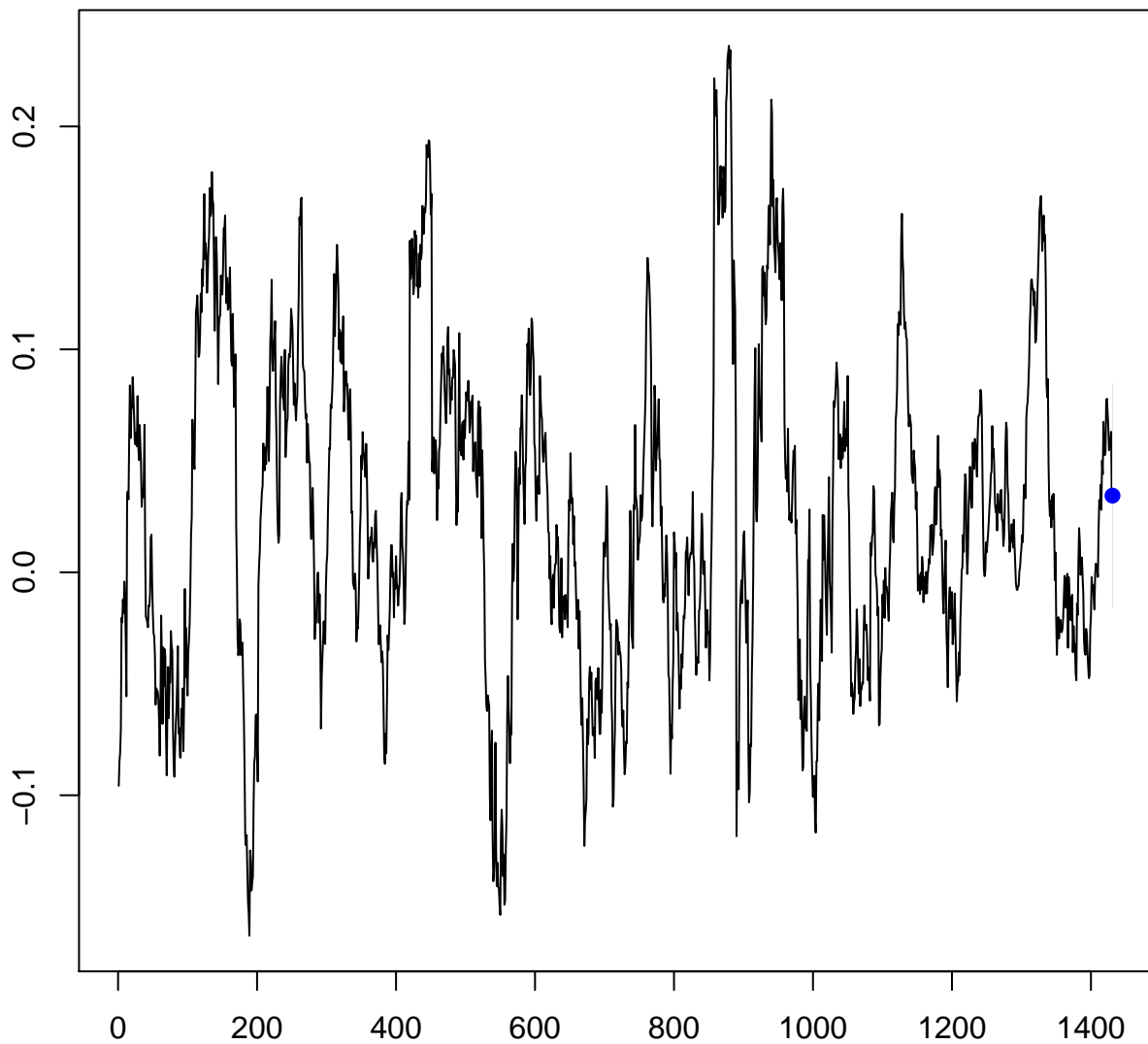
ARIMA Forecast



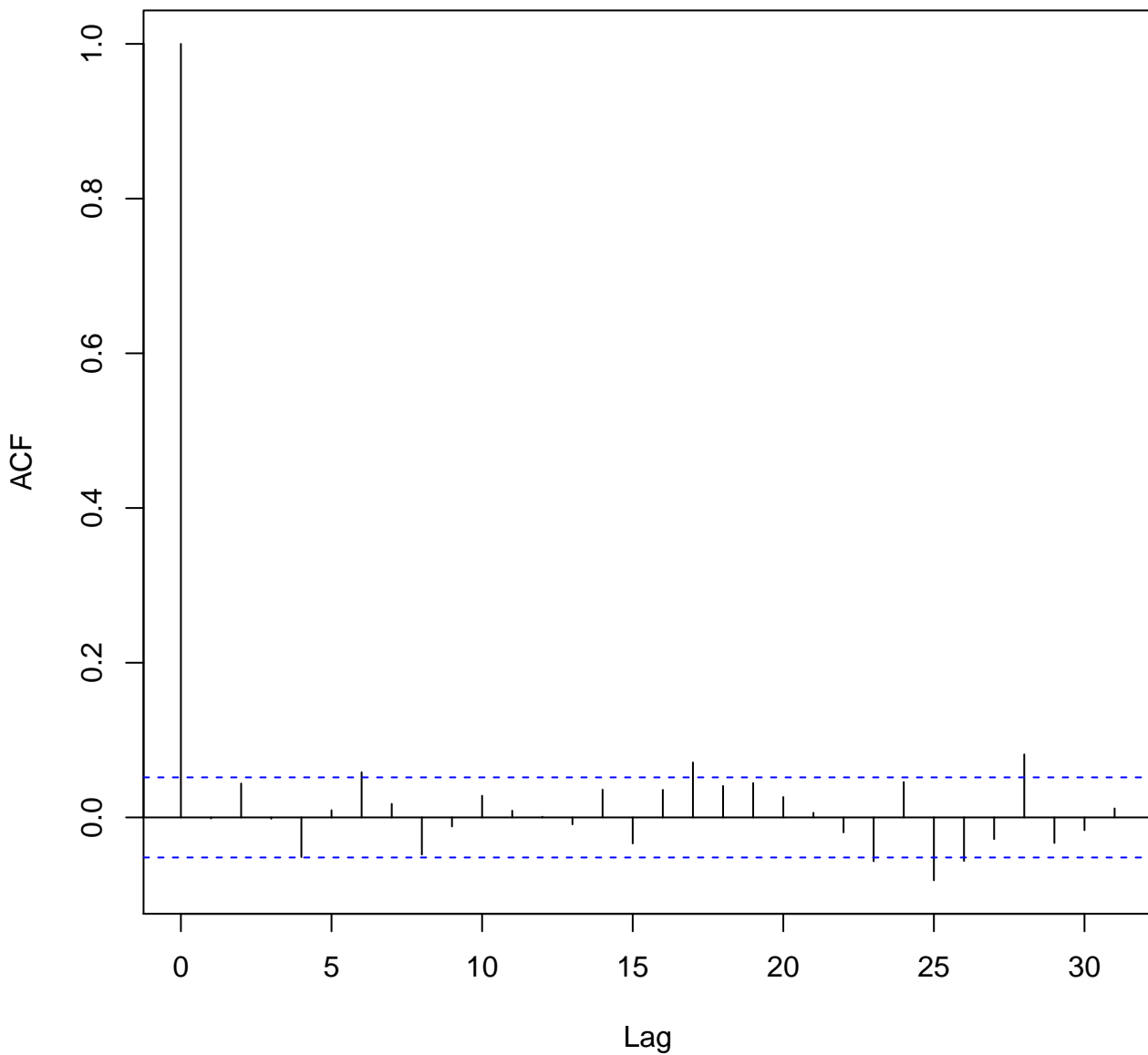
Residuals plot



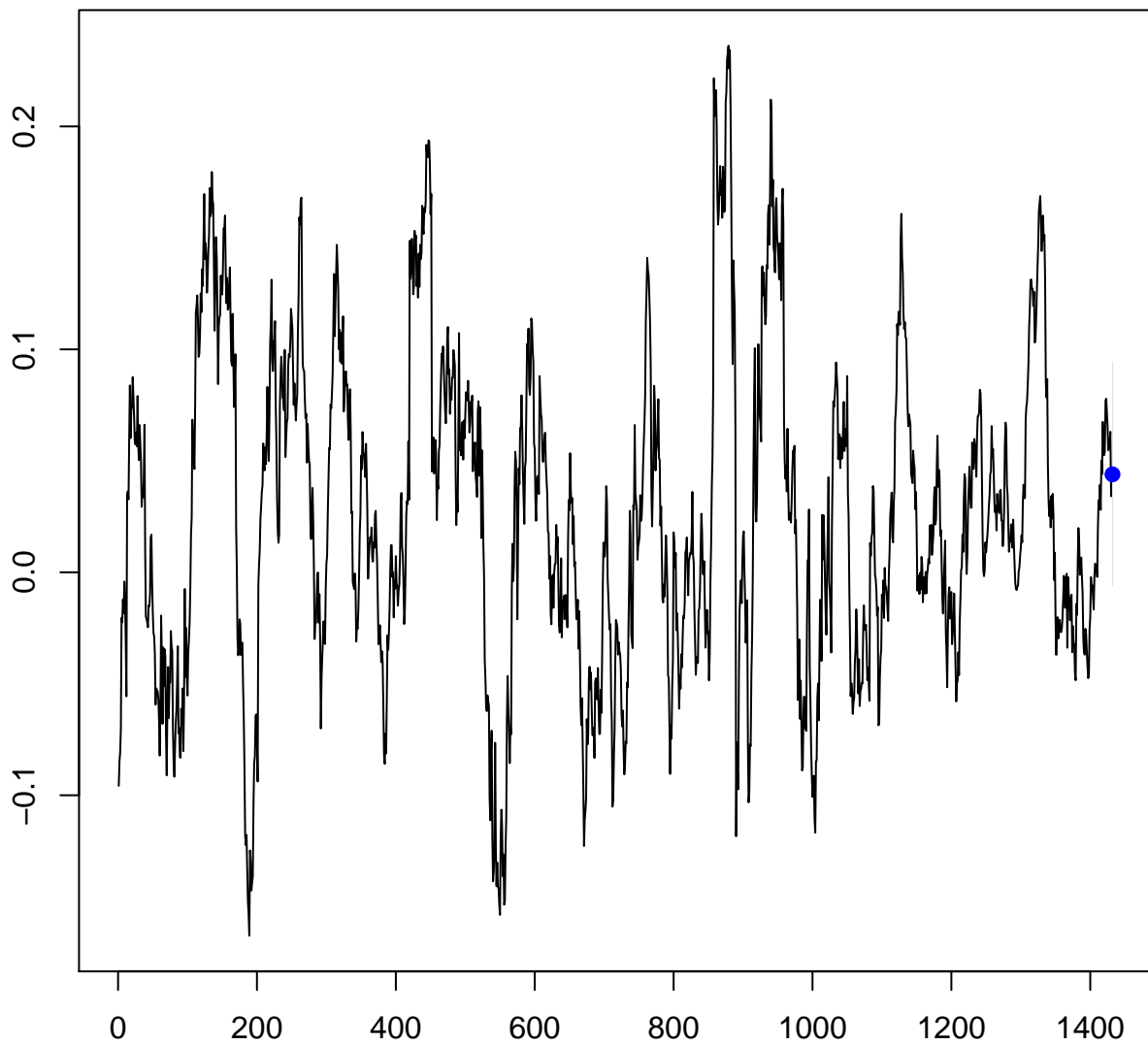
ARIMA Forecast



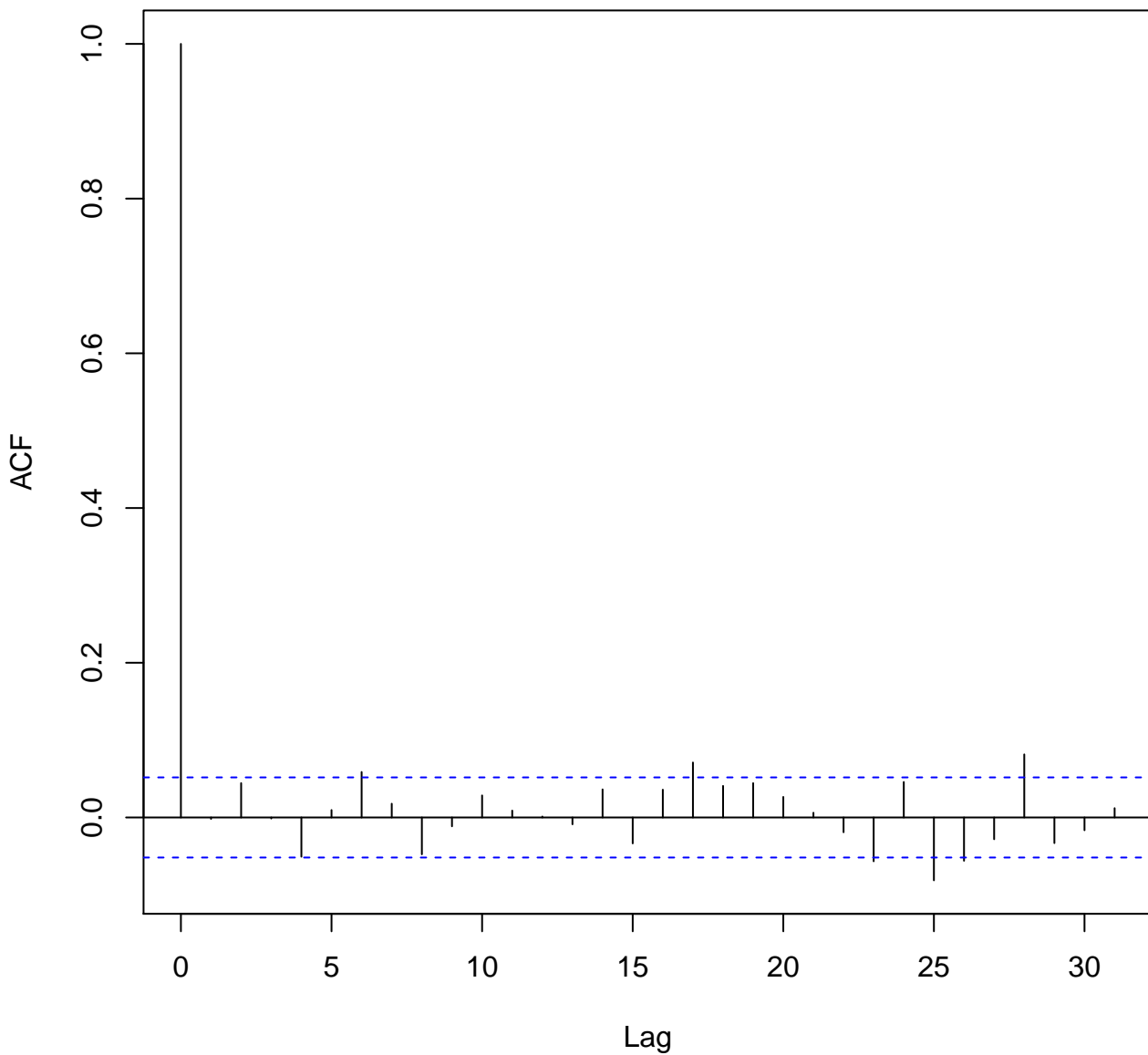
Residuals plot



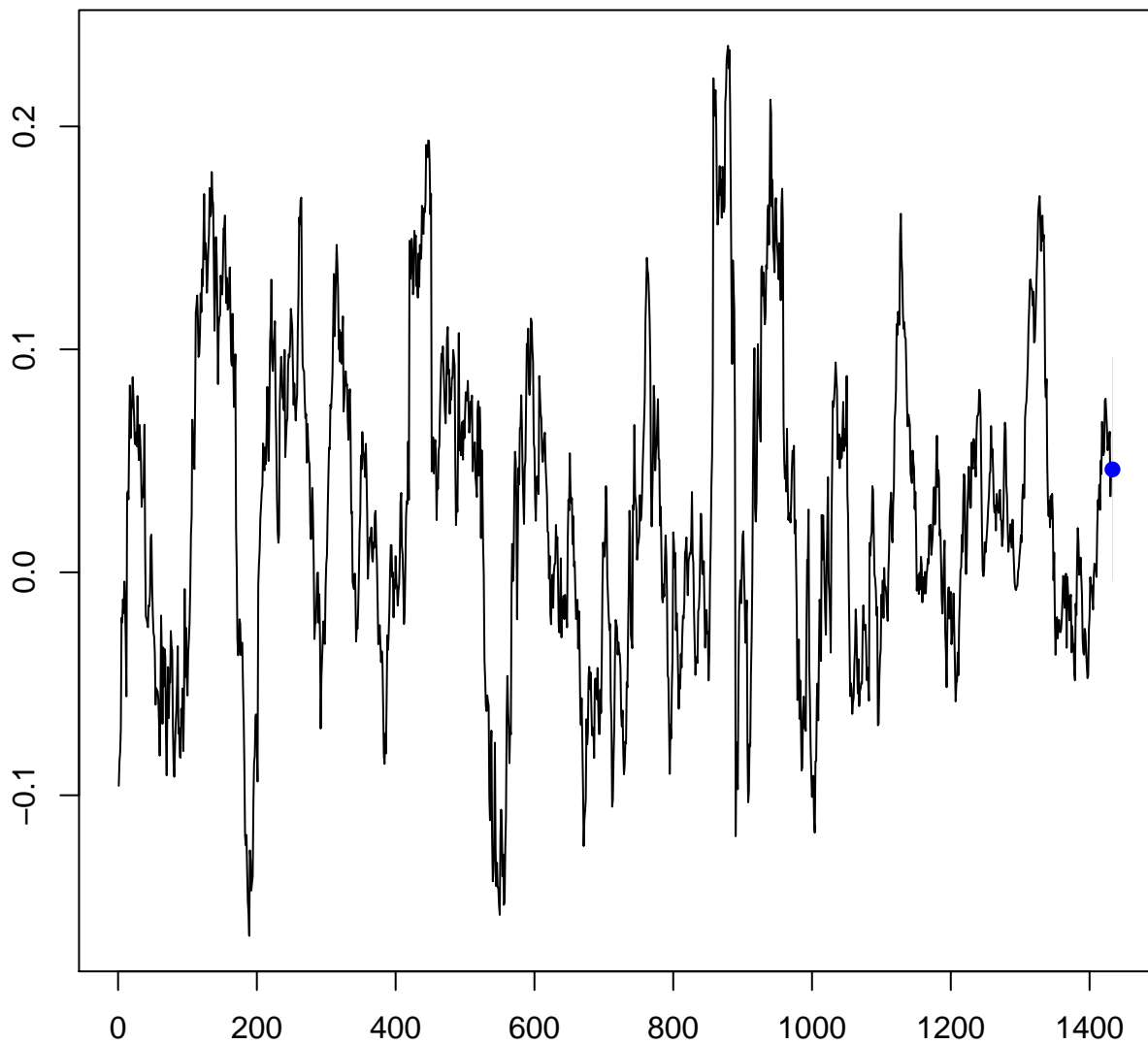
ARIMA Forecast



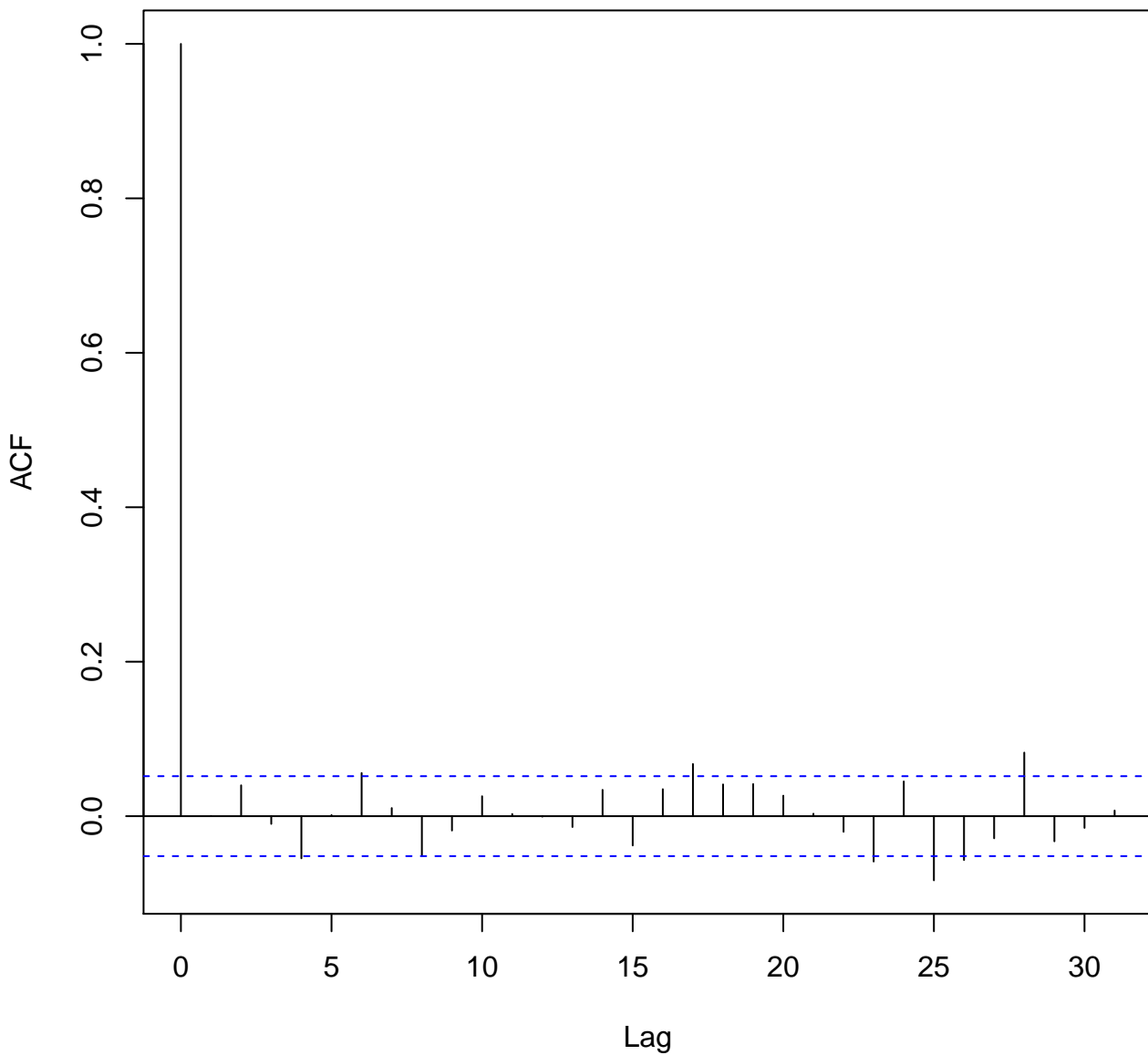
Residuals plot



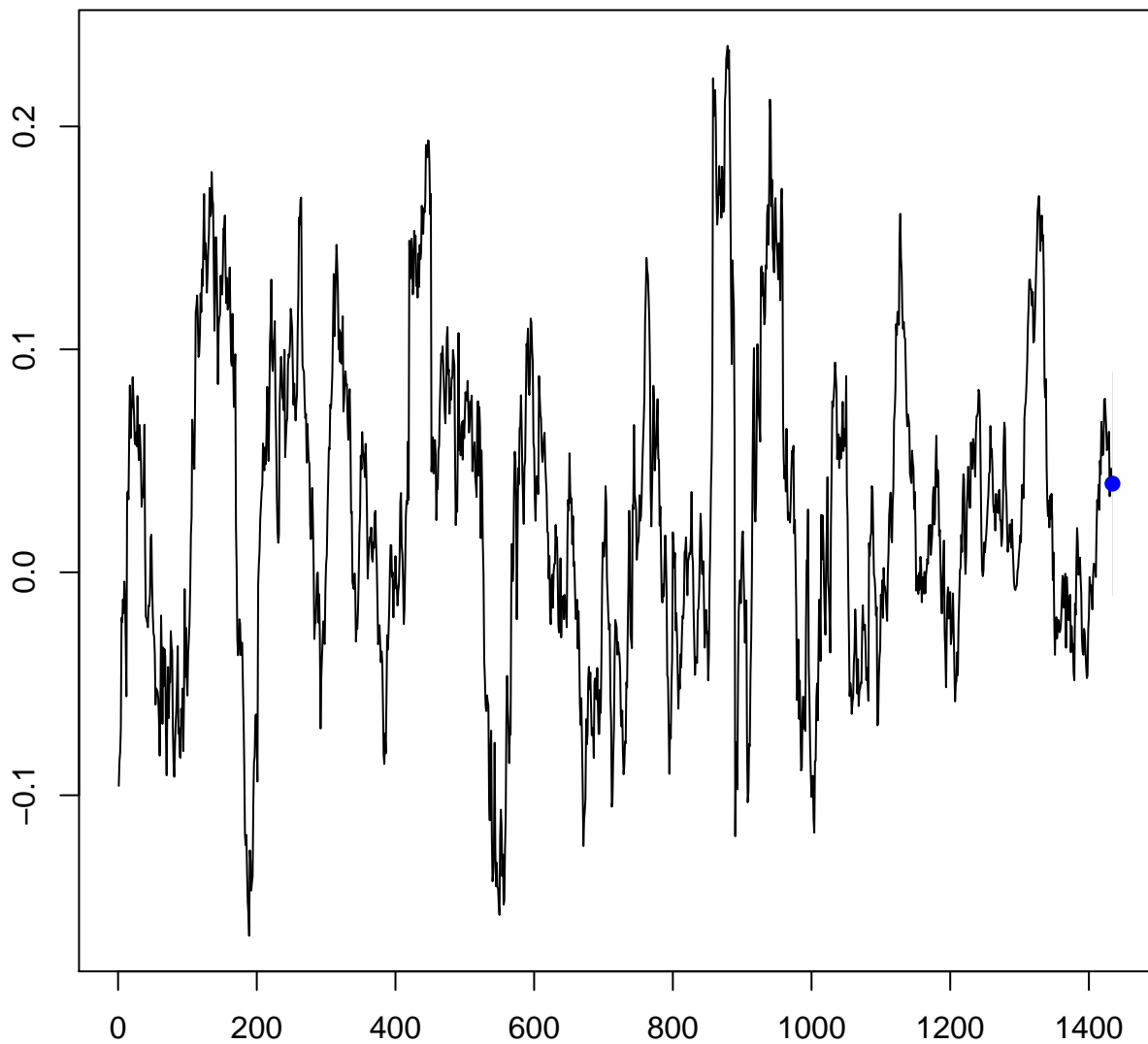
ARIMA Forecast



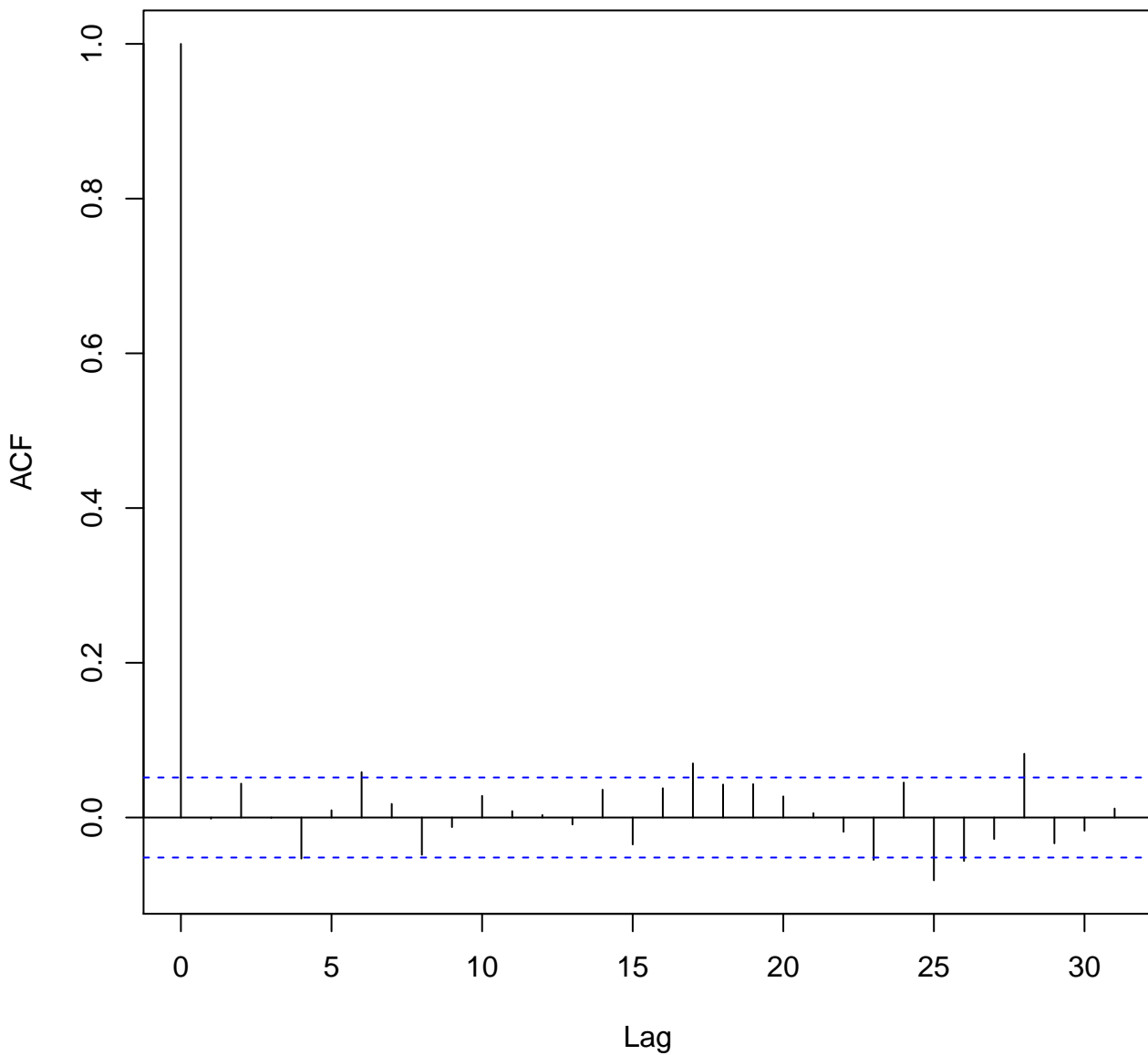
Residuals plot



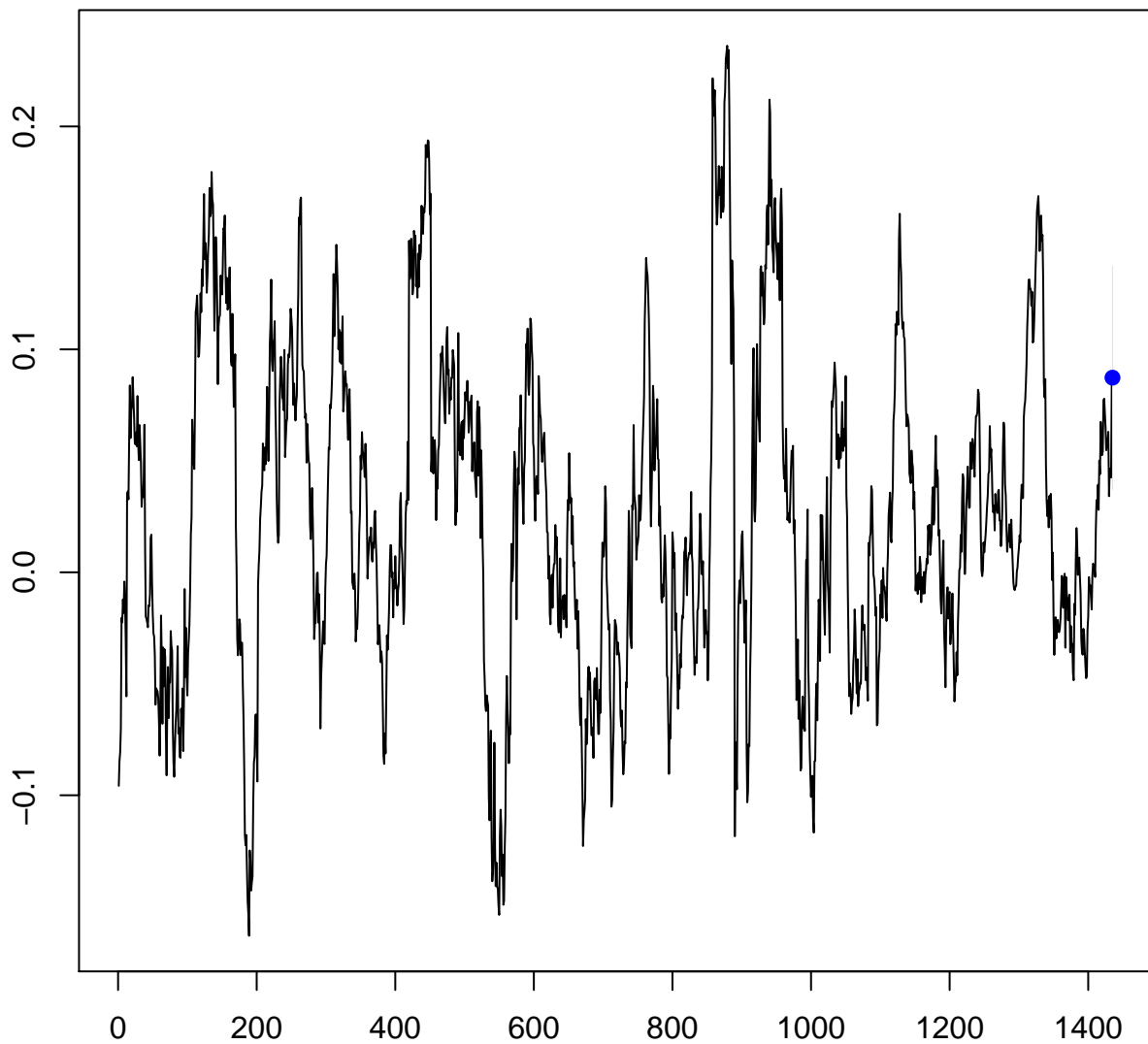
ARIMA Forecast



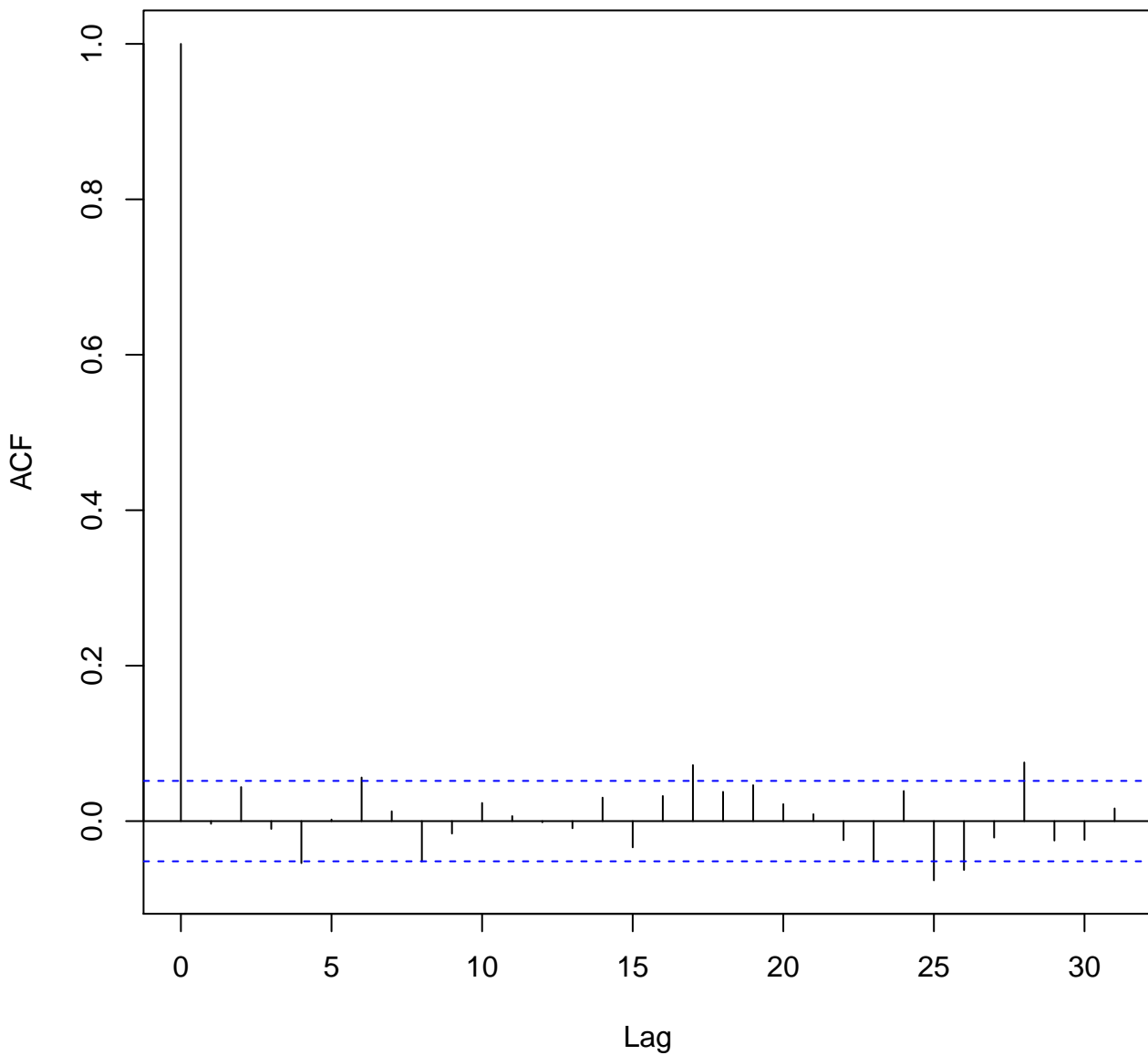
Residuals plot



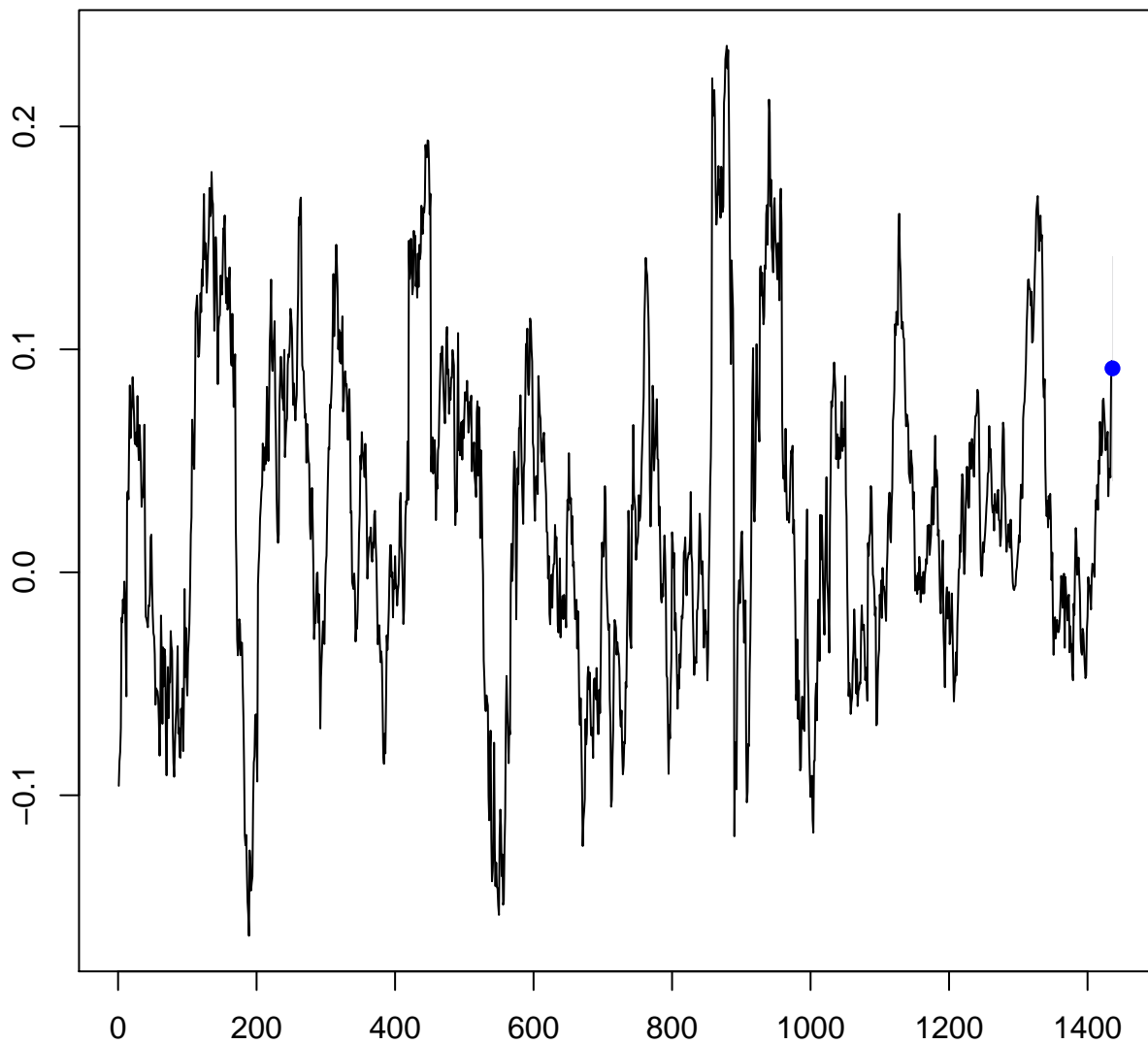
ARIMA Forecast



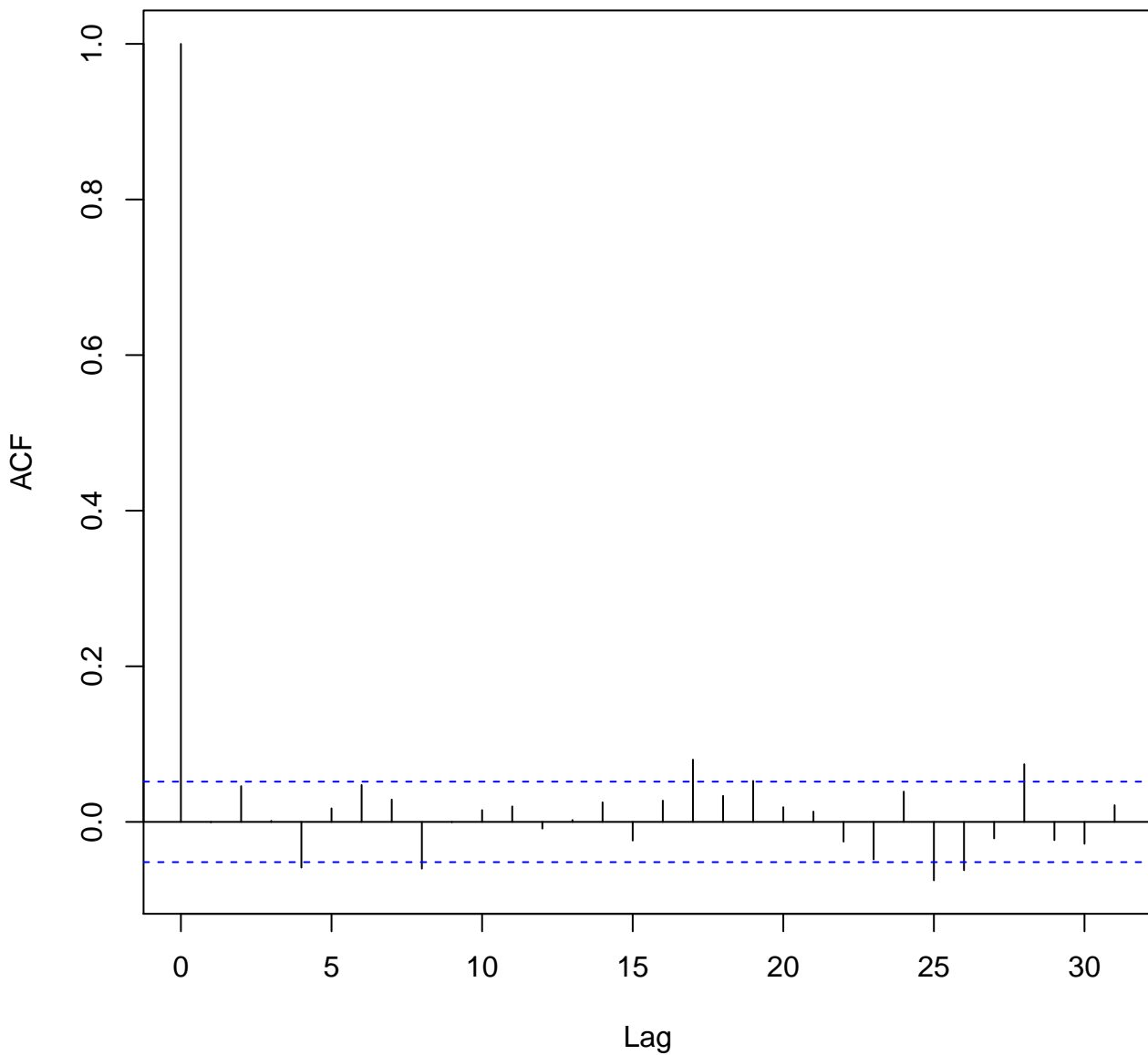
Residuals plot



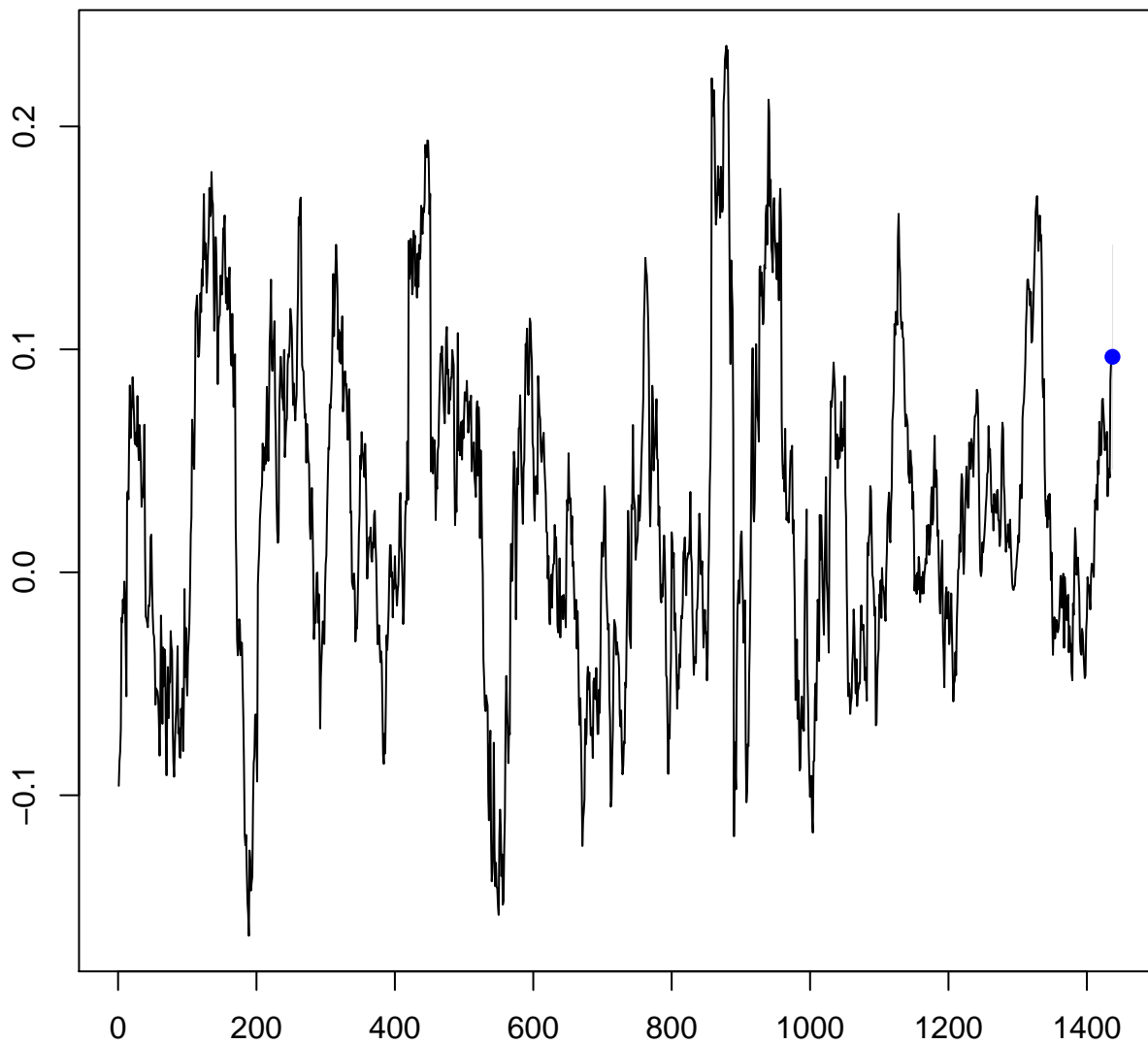
ARIMA Forecast



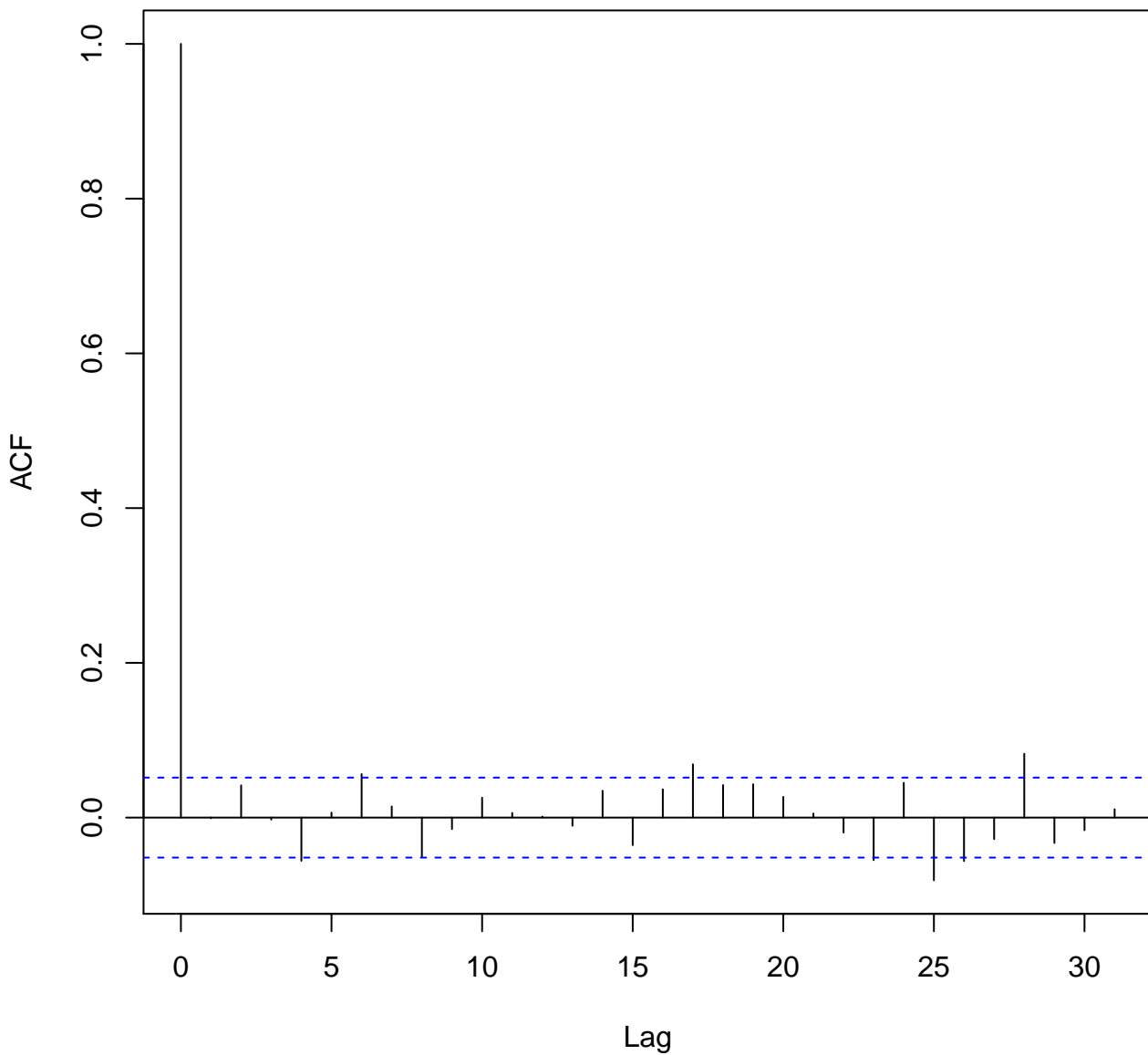
Residuals plot



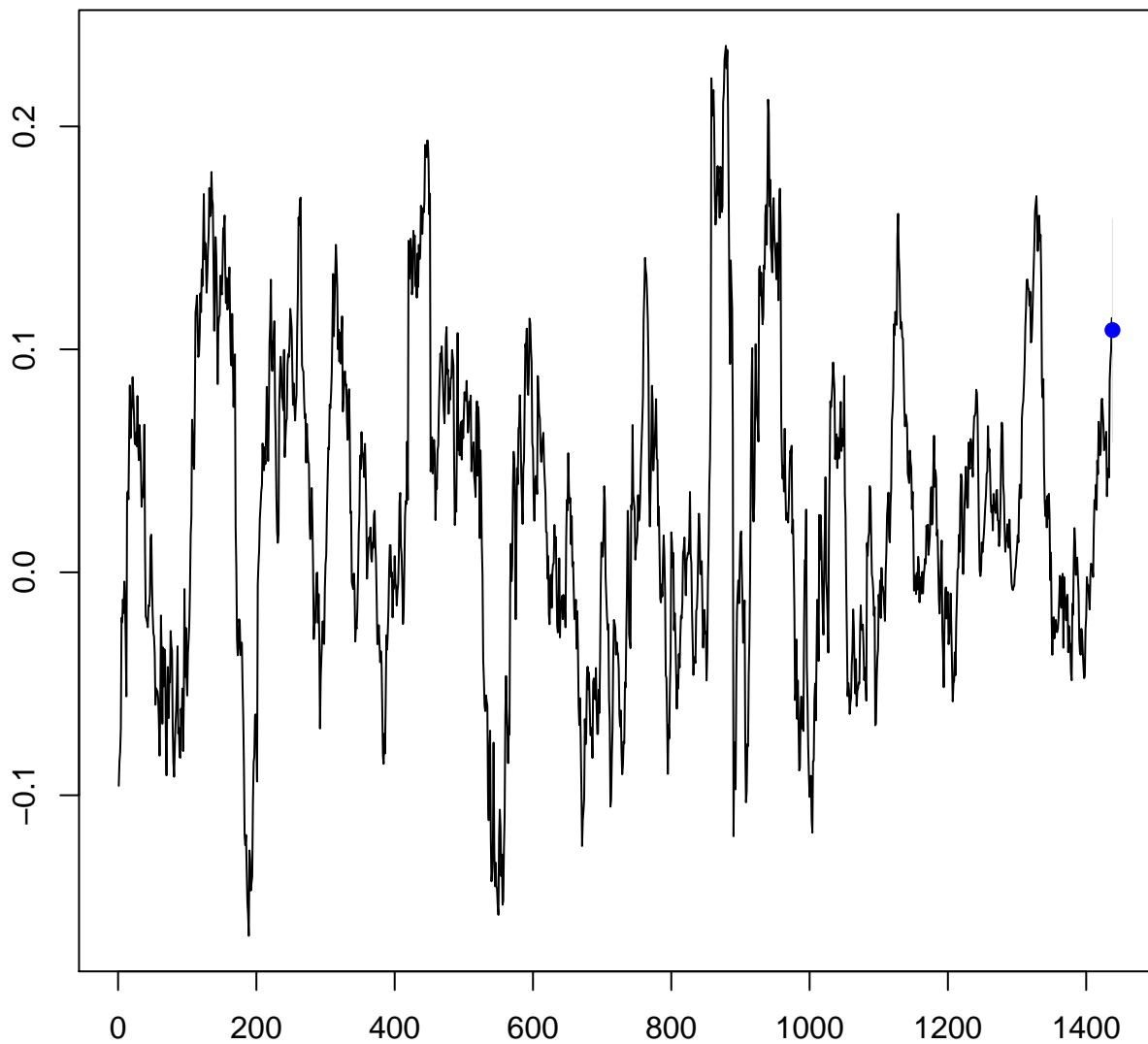
ARIMA Forecast



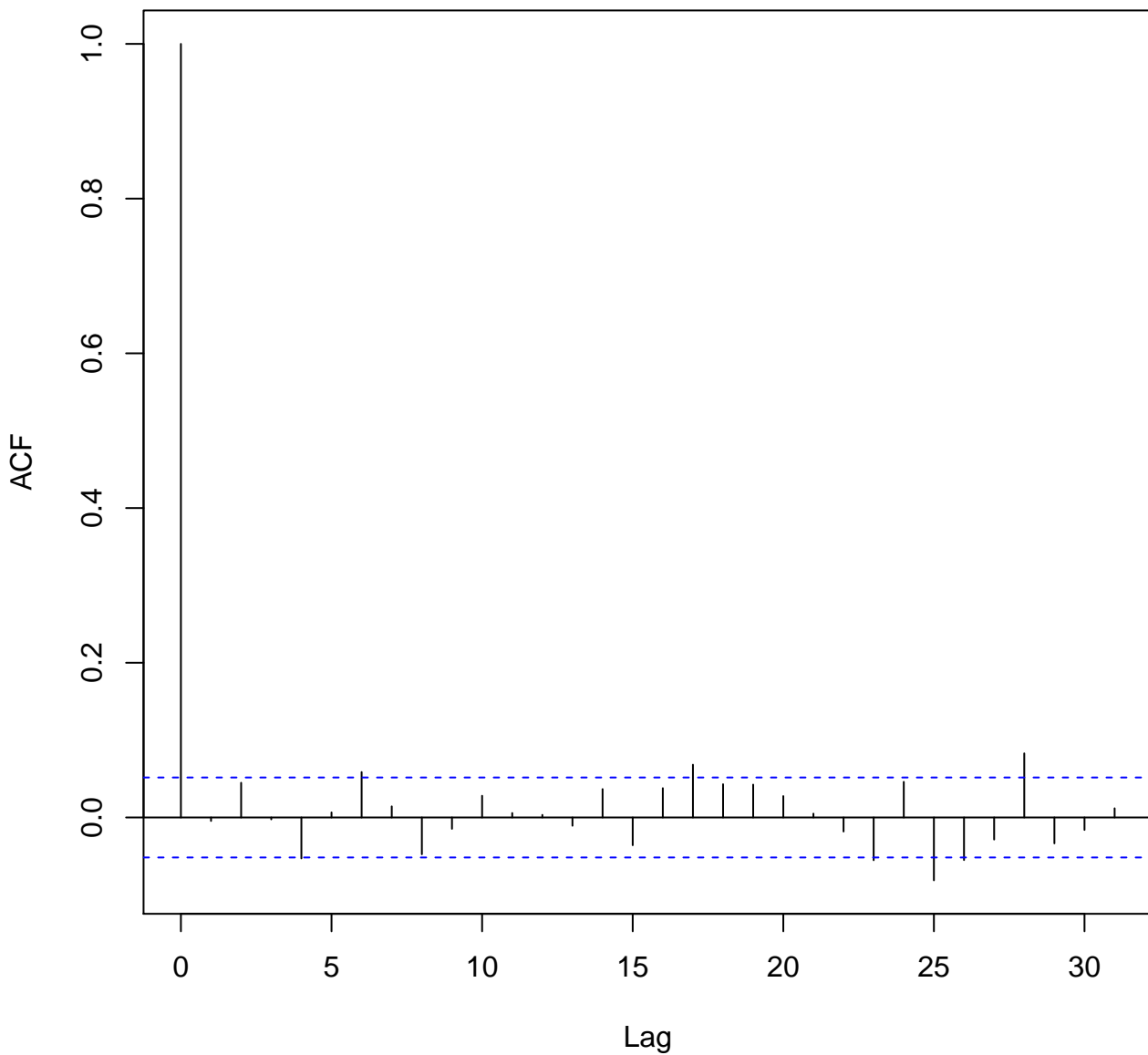
Residuals plot



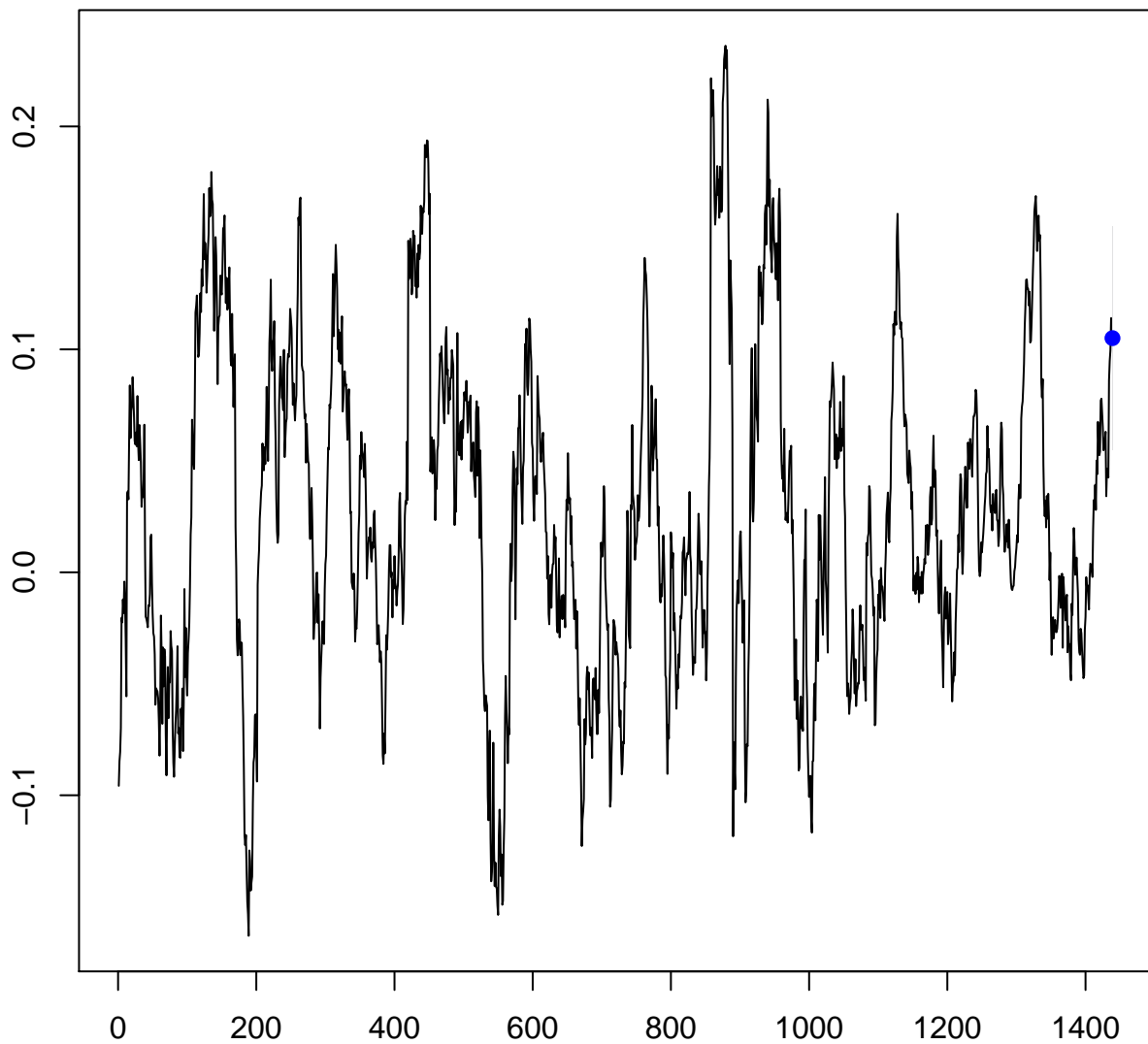
ARIMA Forecast



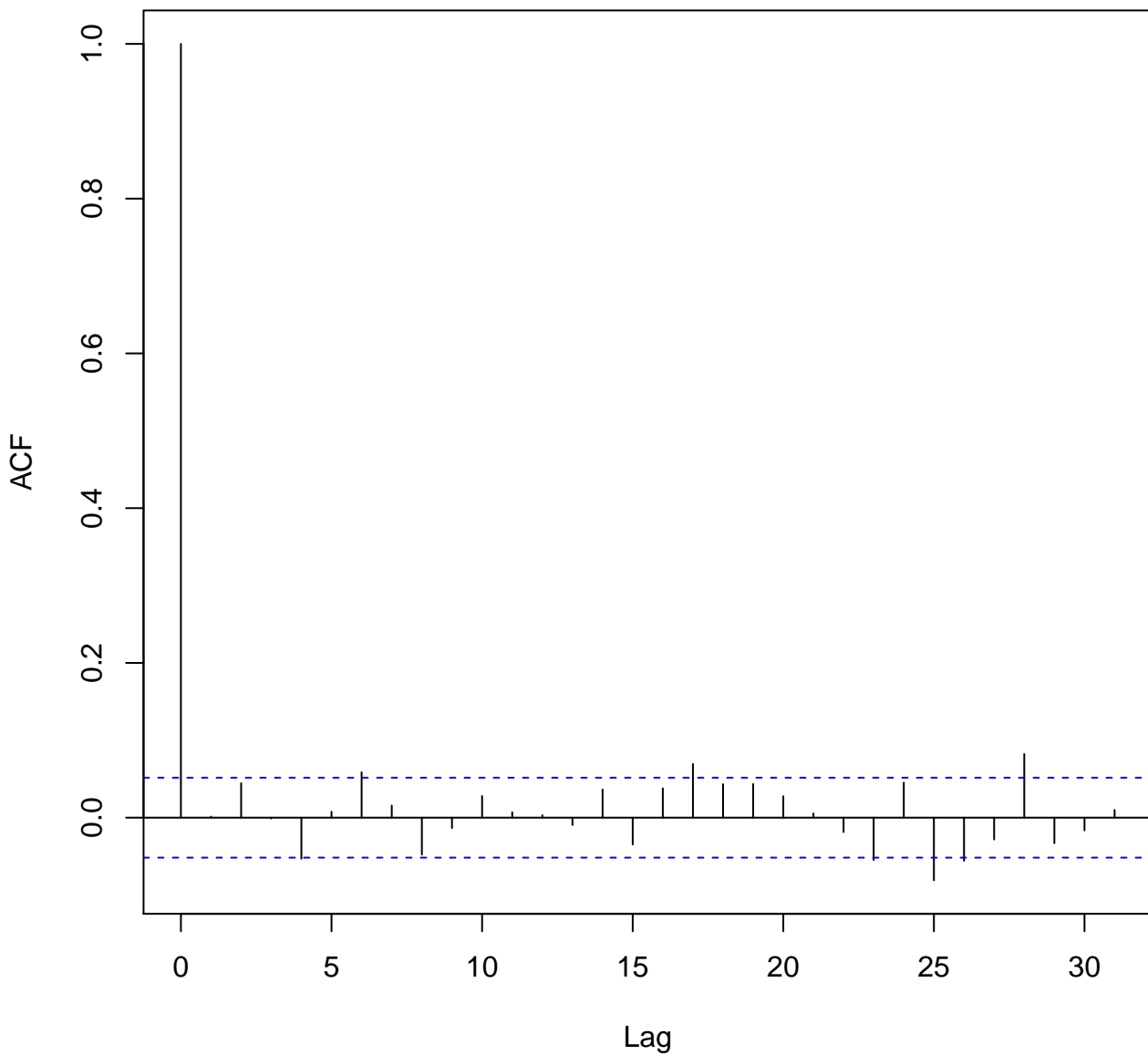
Residuals plot



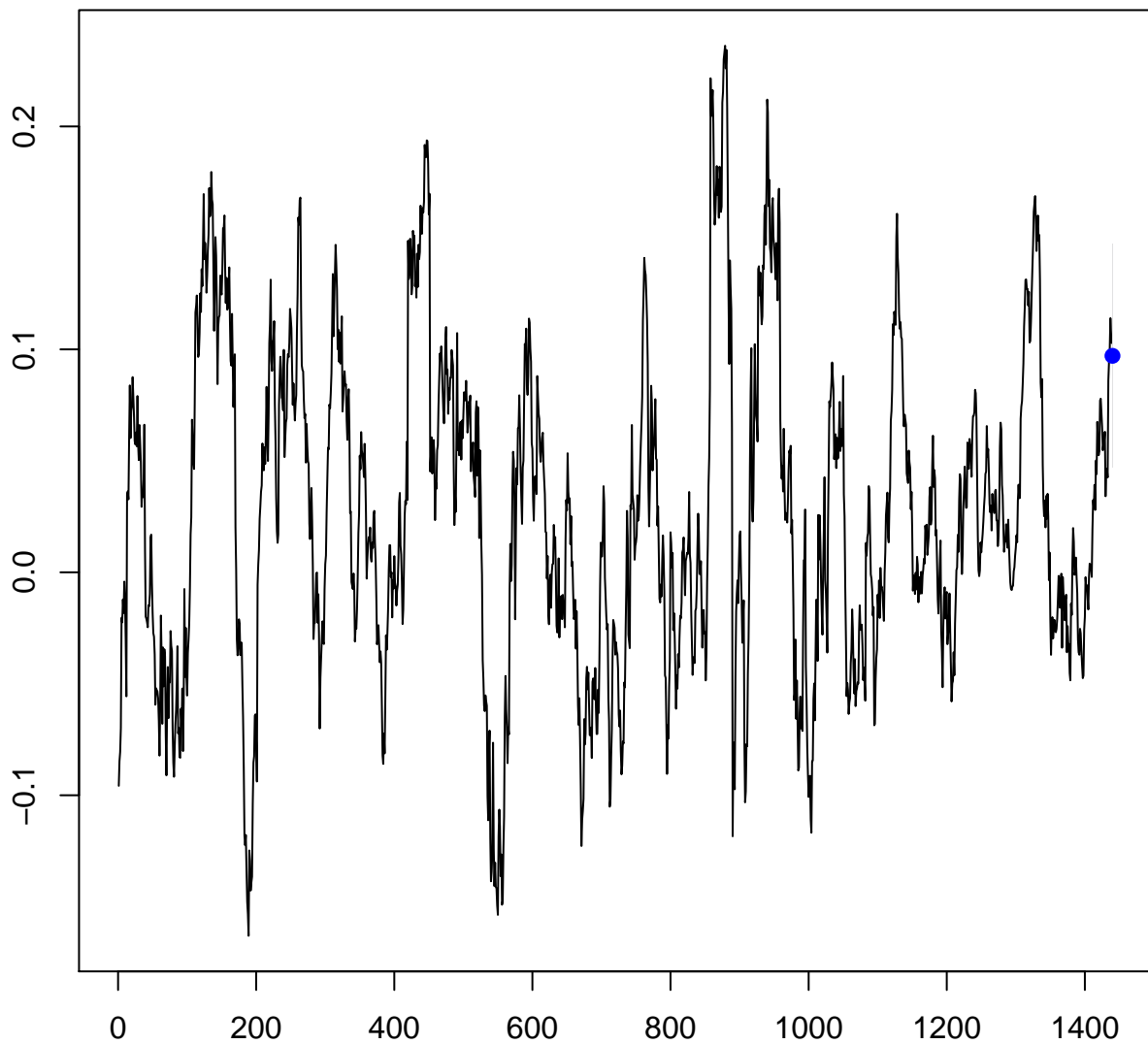
ARIMA Forecast



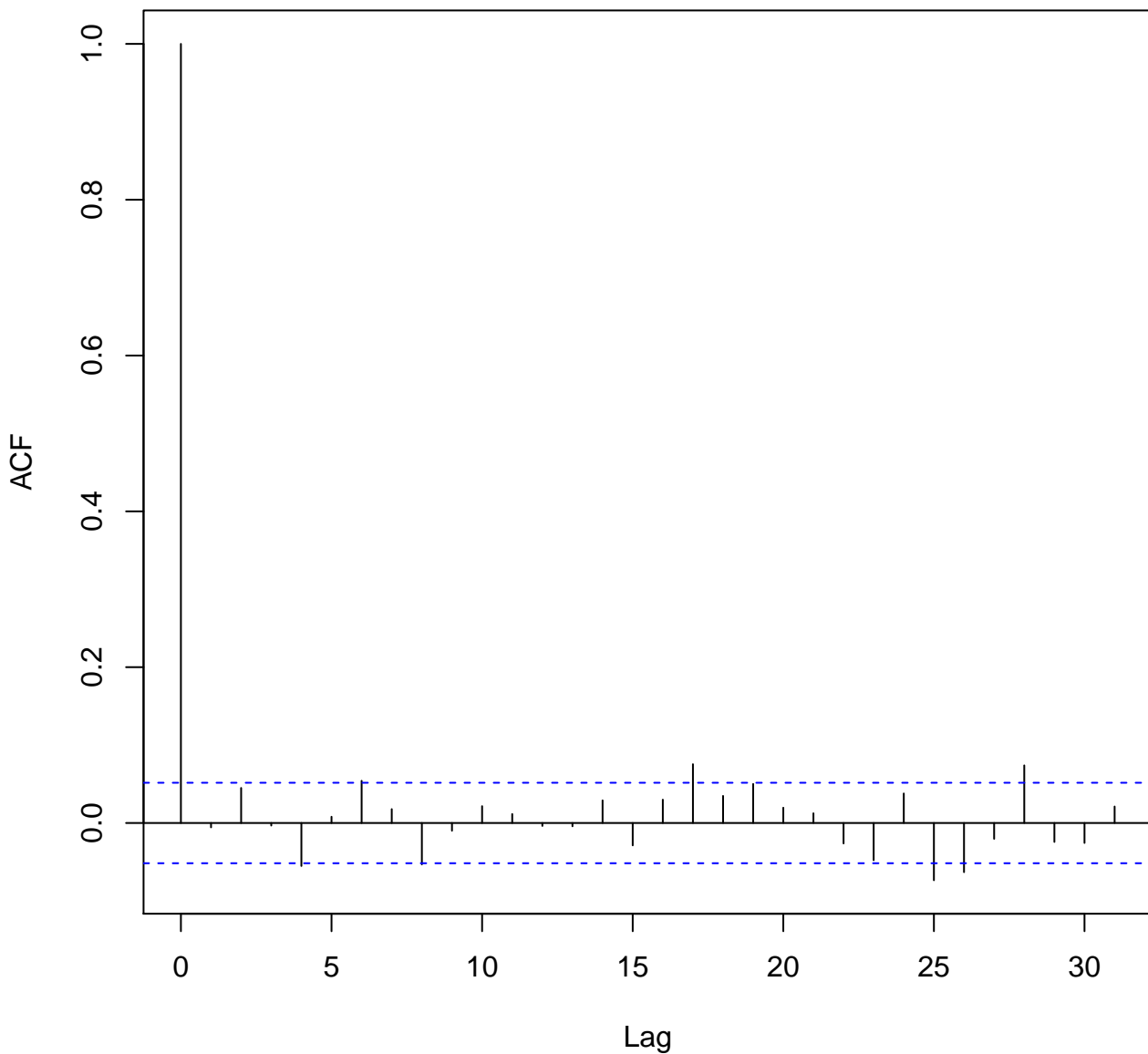
Residuals plot



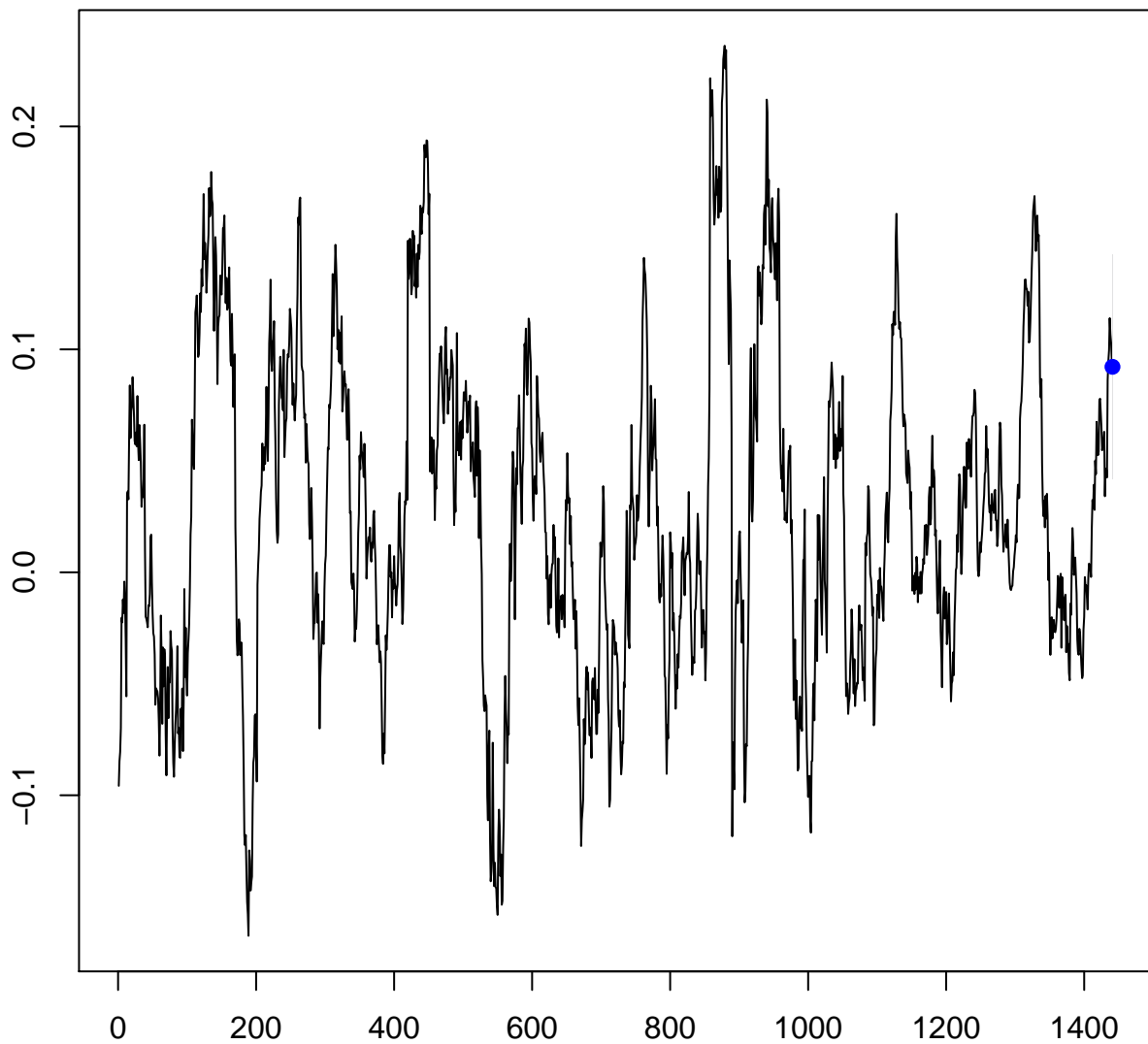
ARIMA Forecast



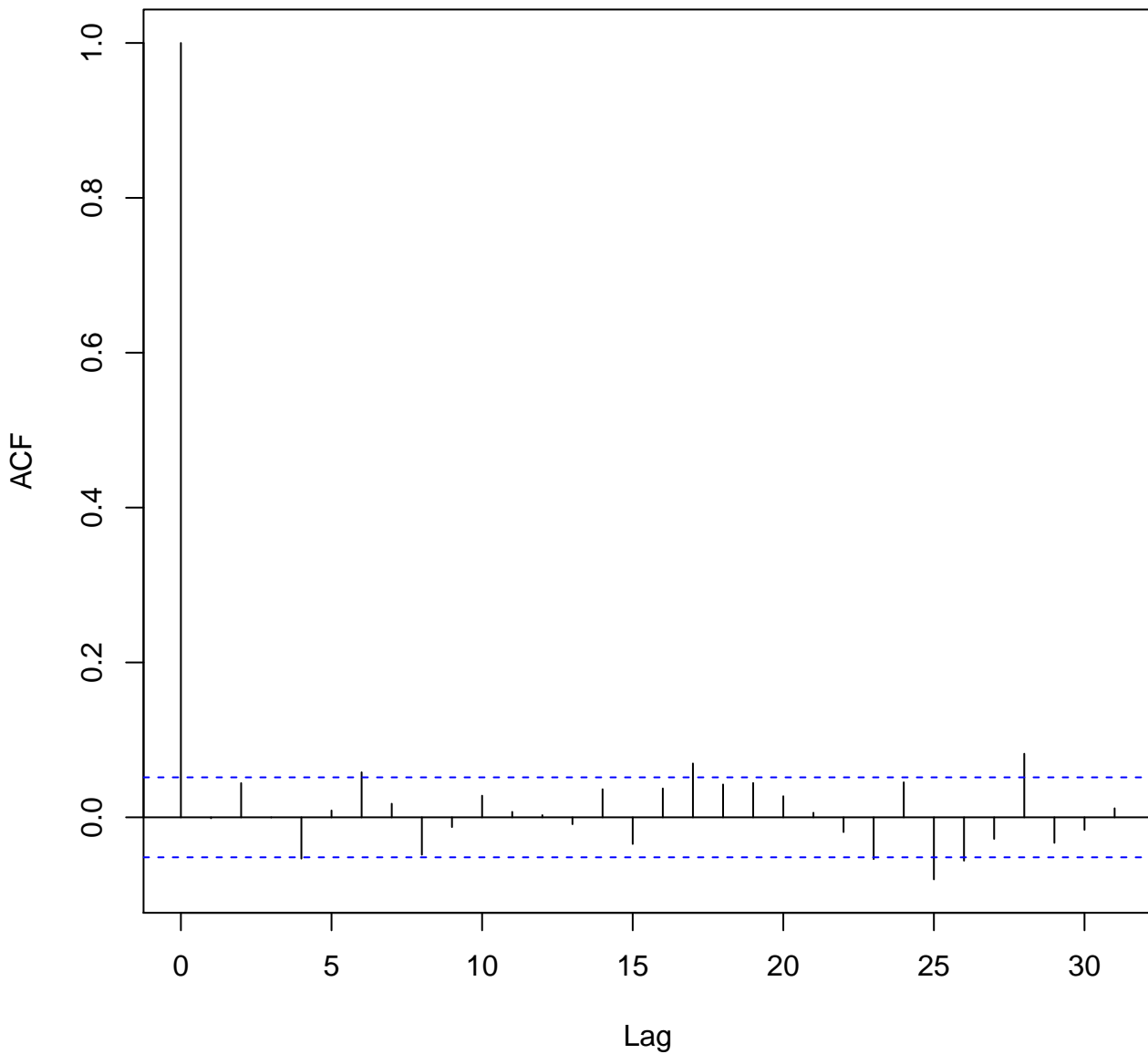
Residuals plot



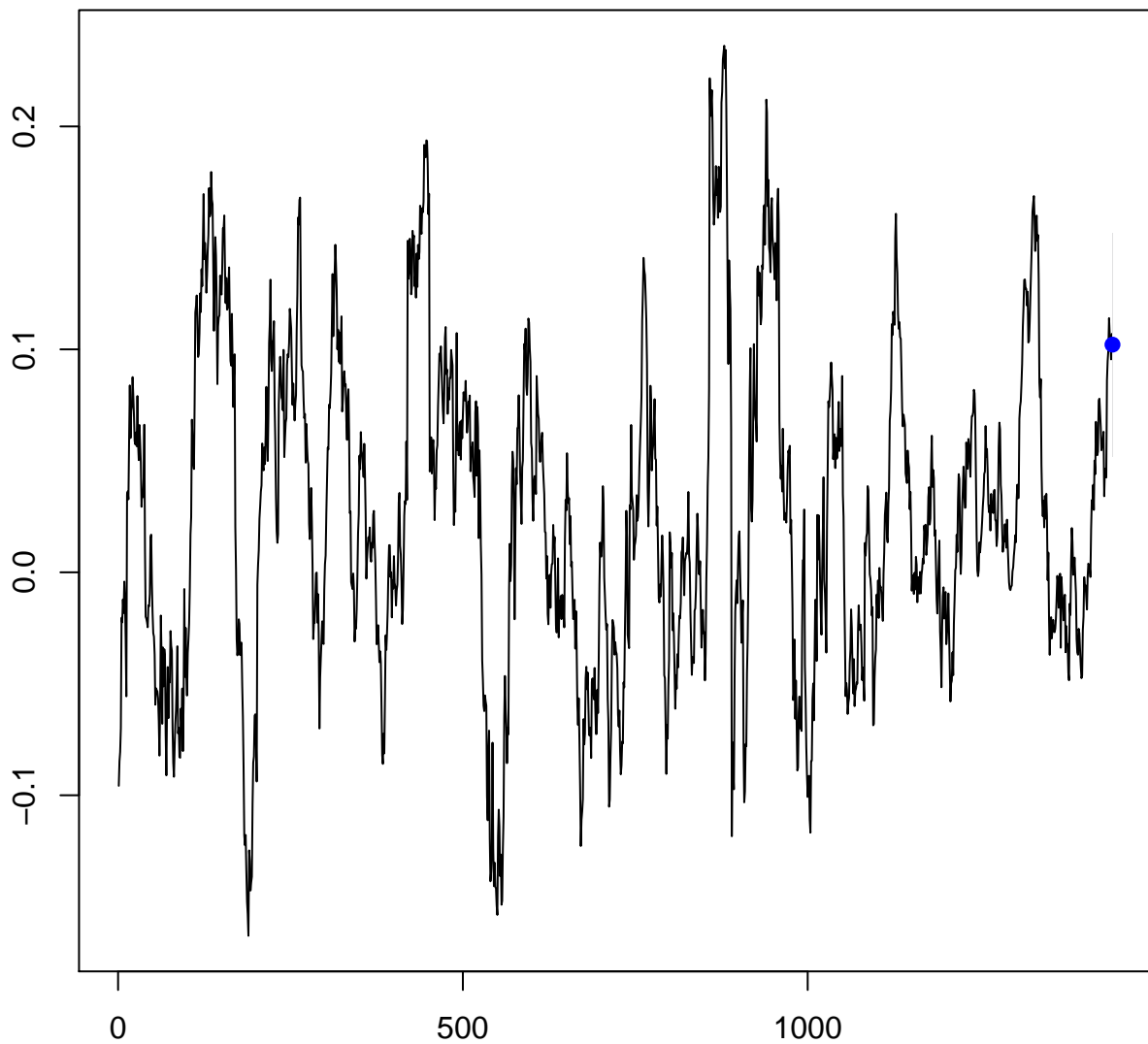
ARIMA Forecast



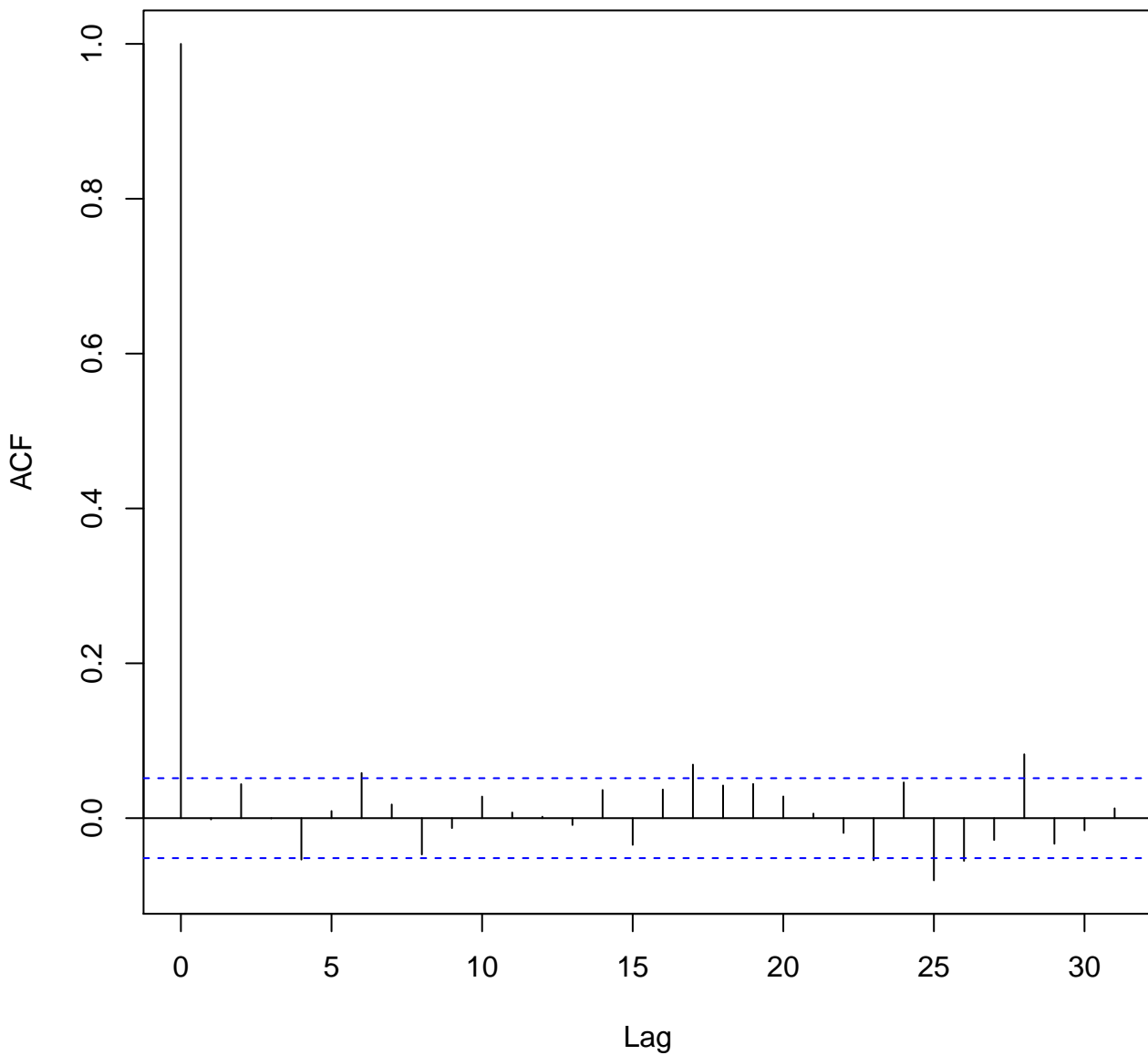
Residuals plot



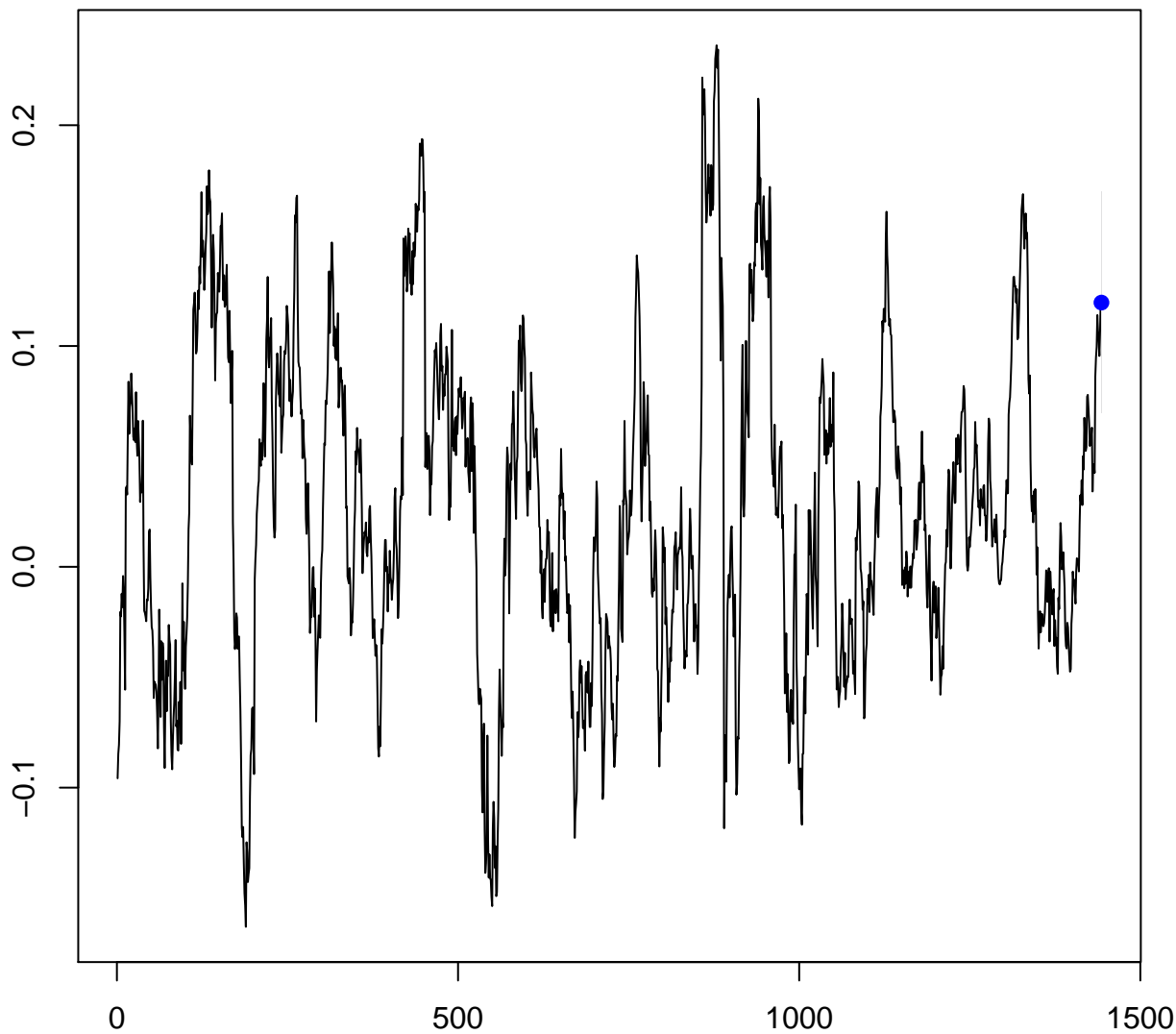
ARIMA Forecast



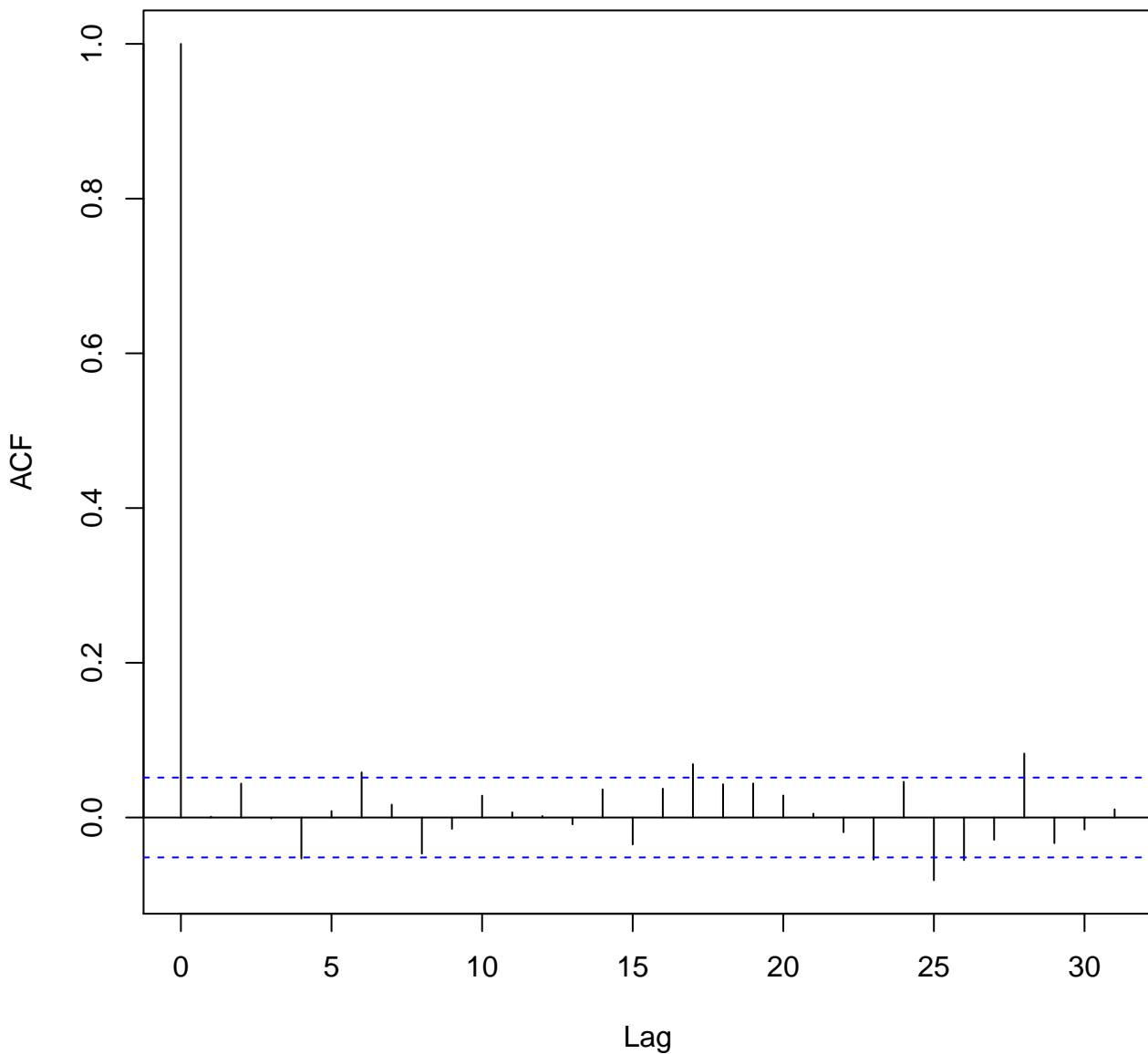
Residuals plot



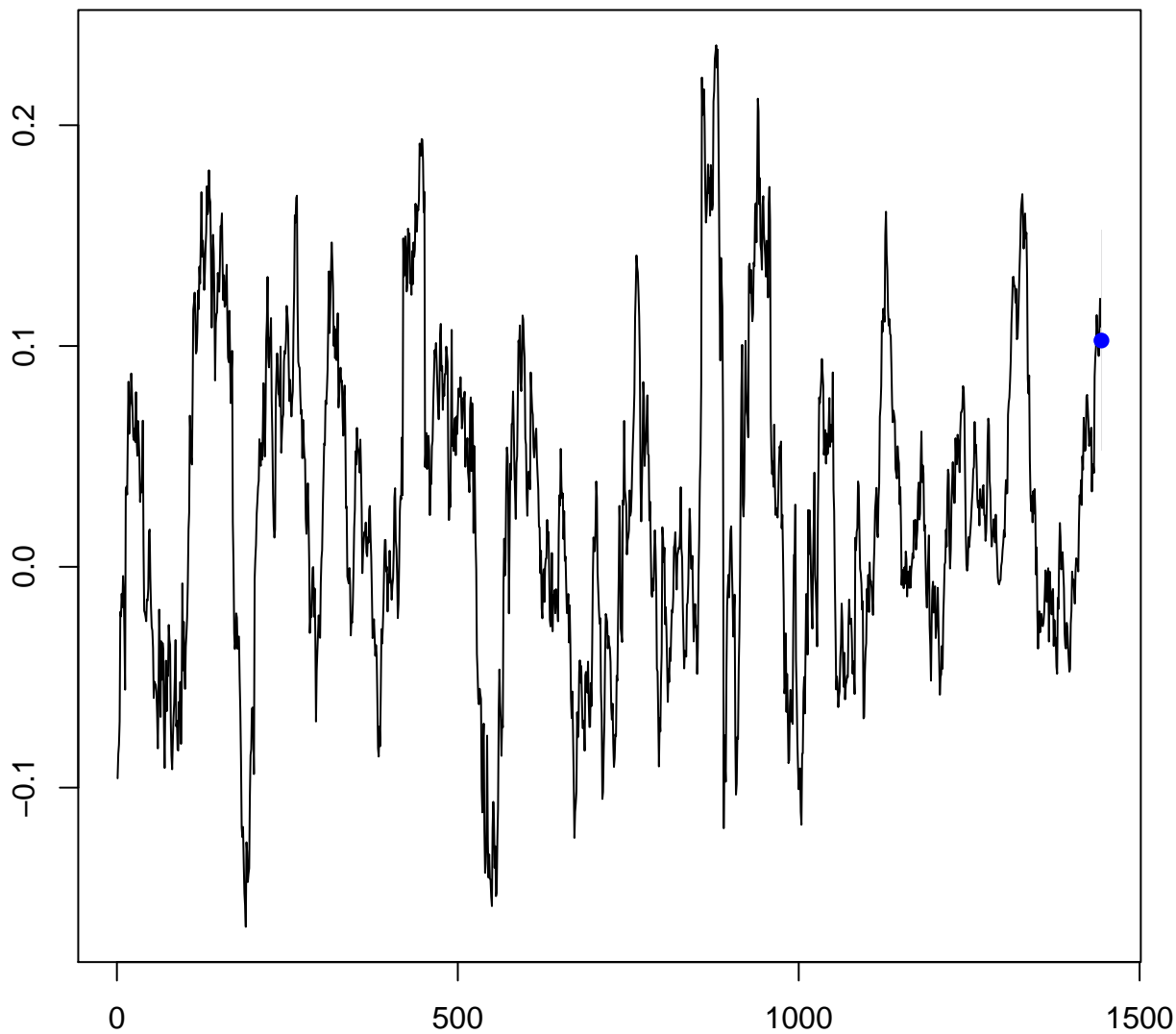
ARIMA Forecast



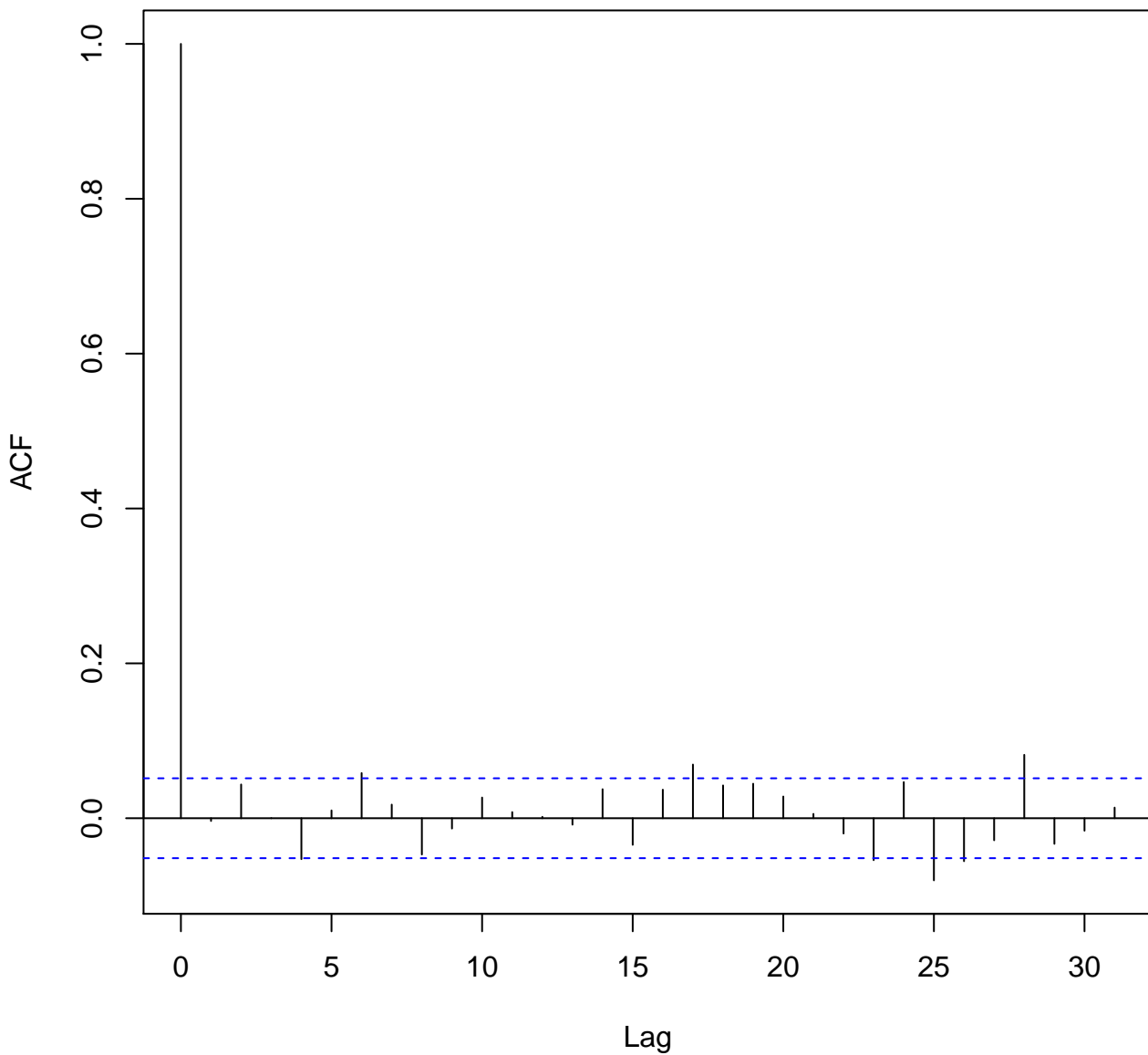
Residuals plot



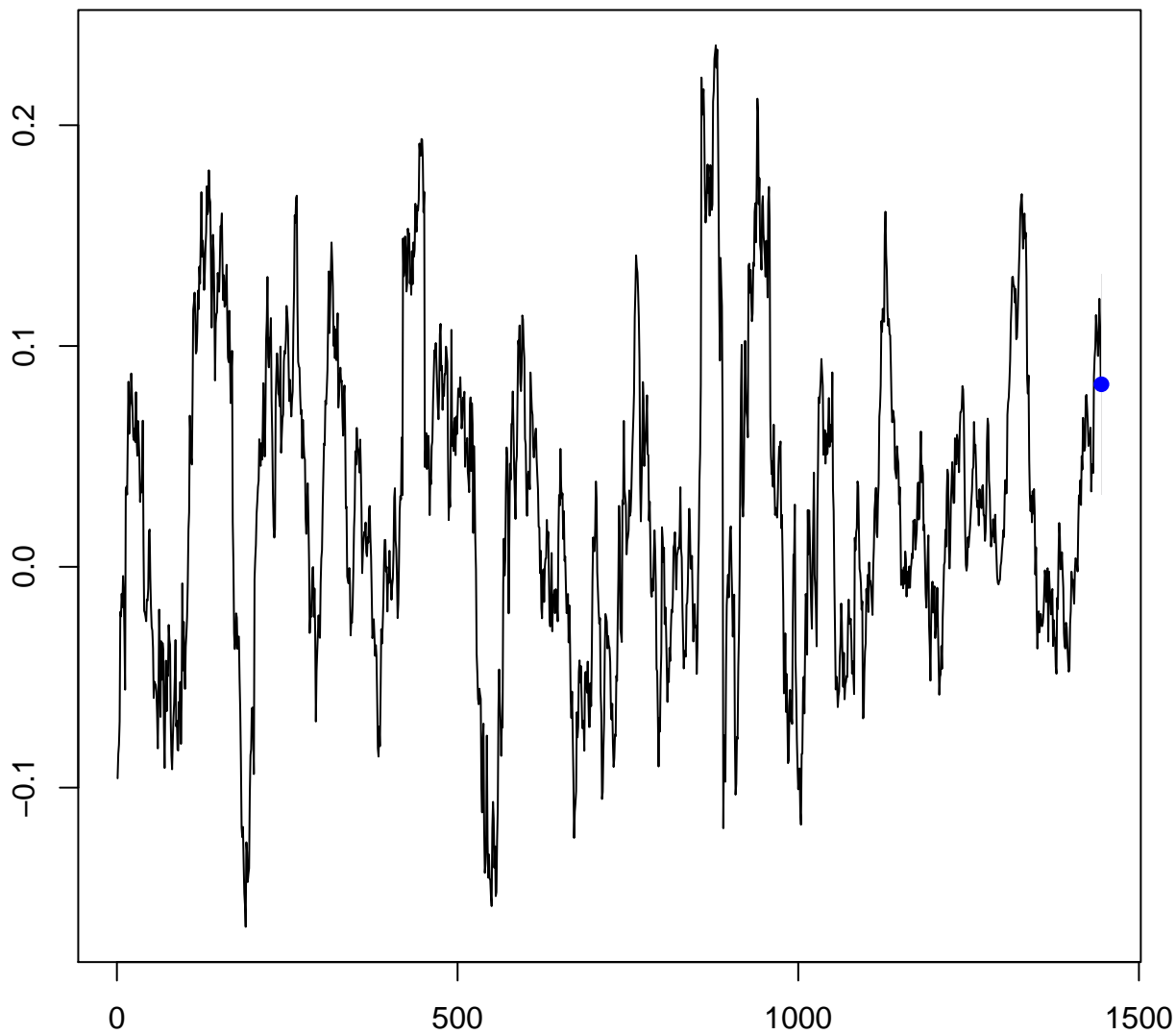
ARIMA Forecast



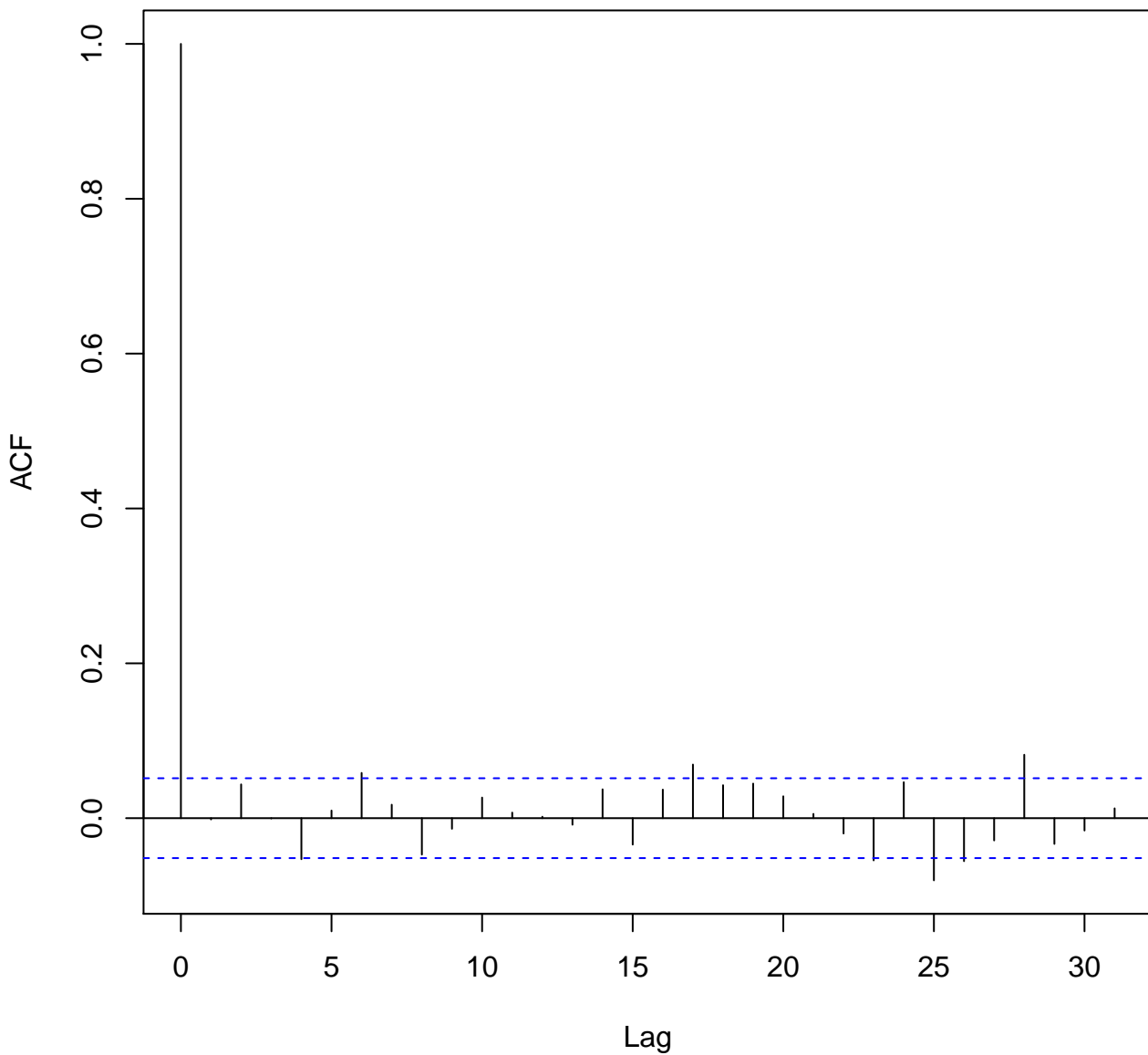
Residuals plot



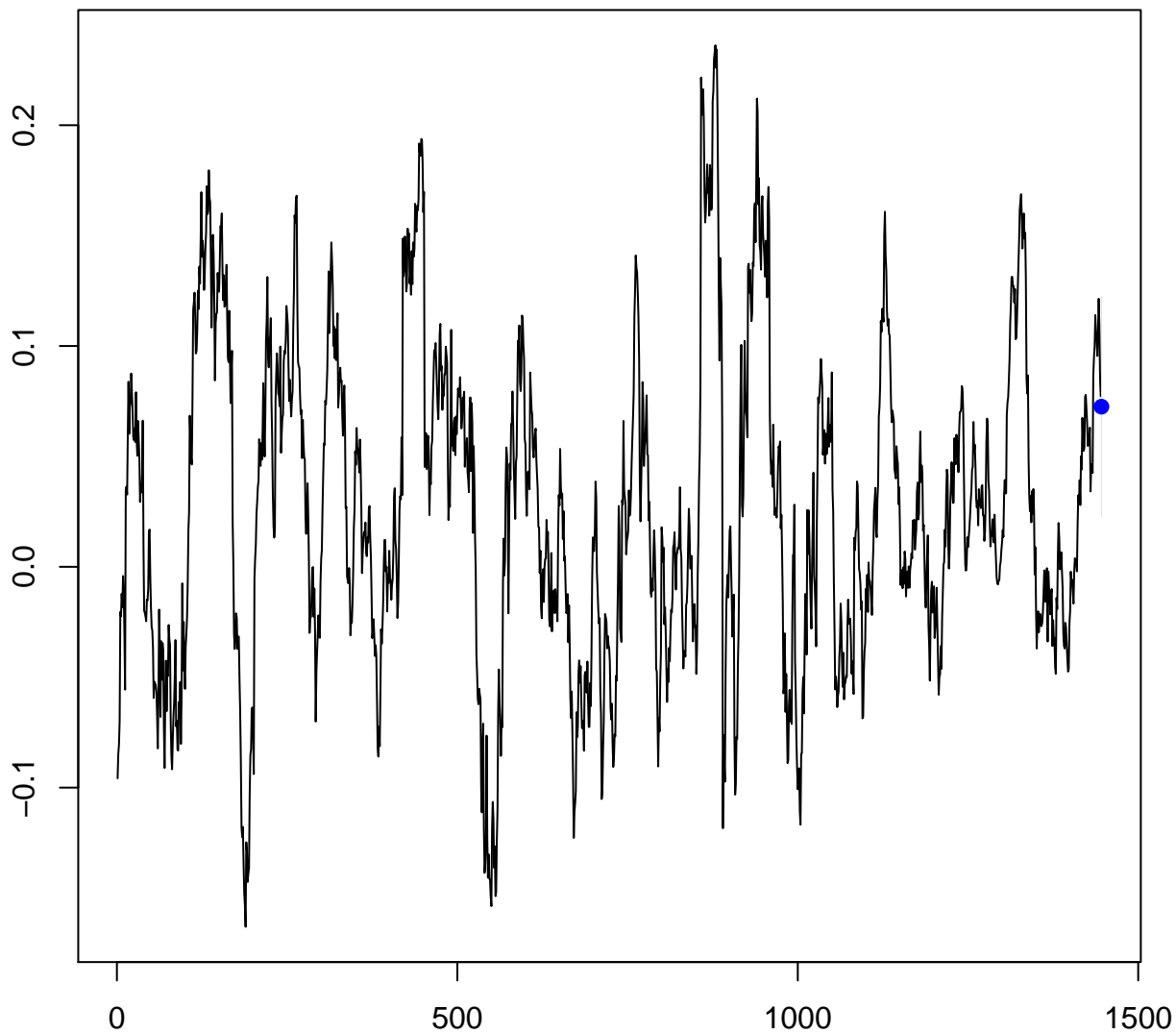
ARIMA Forecast



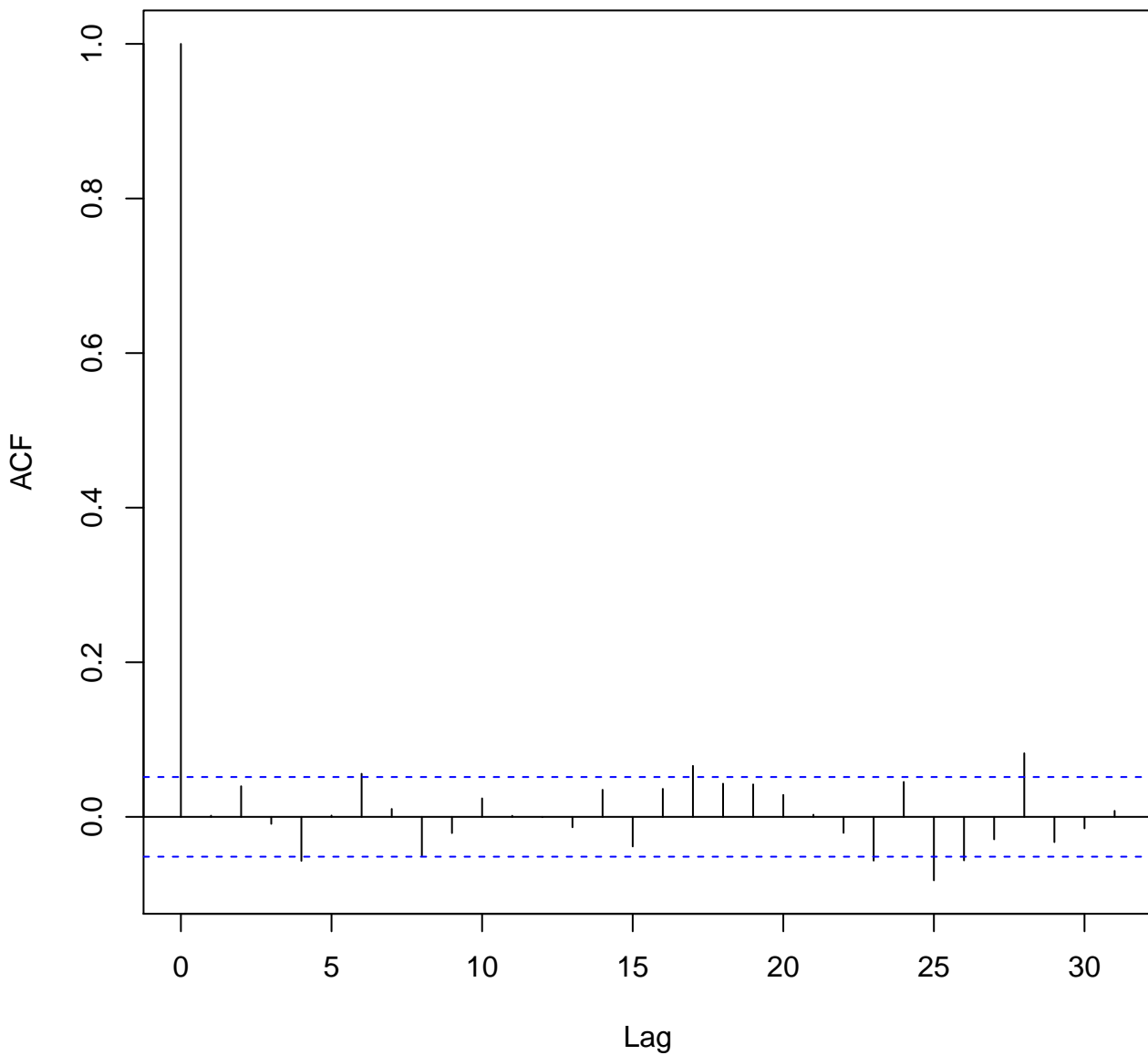
Residuals plot



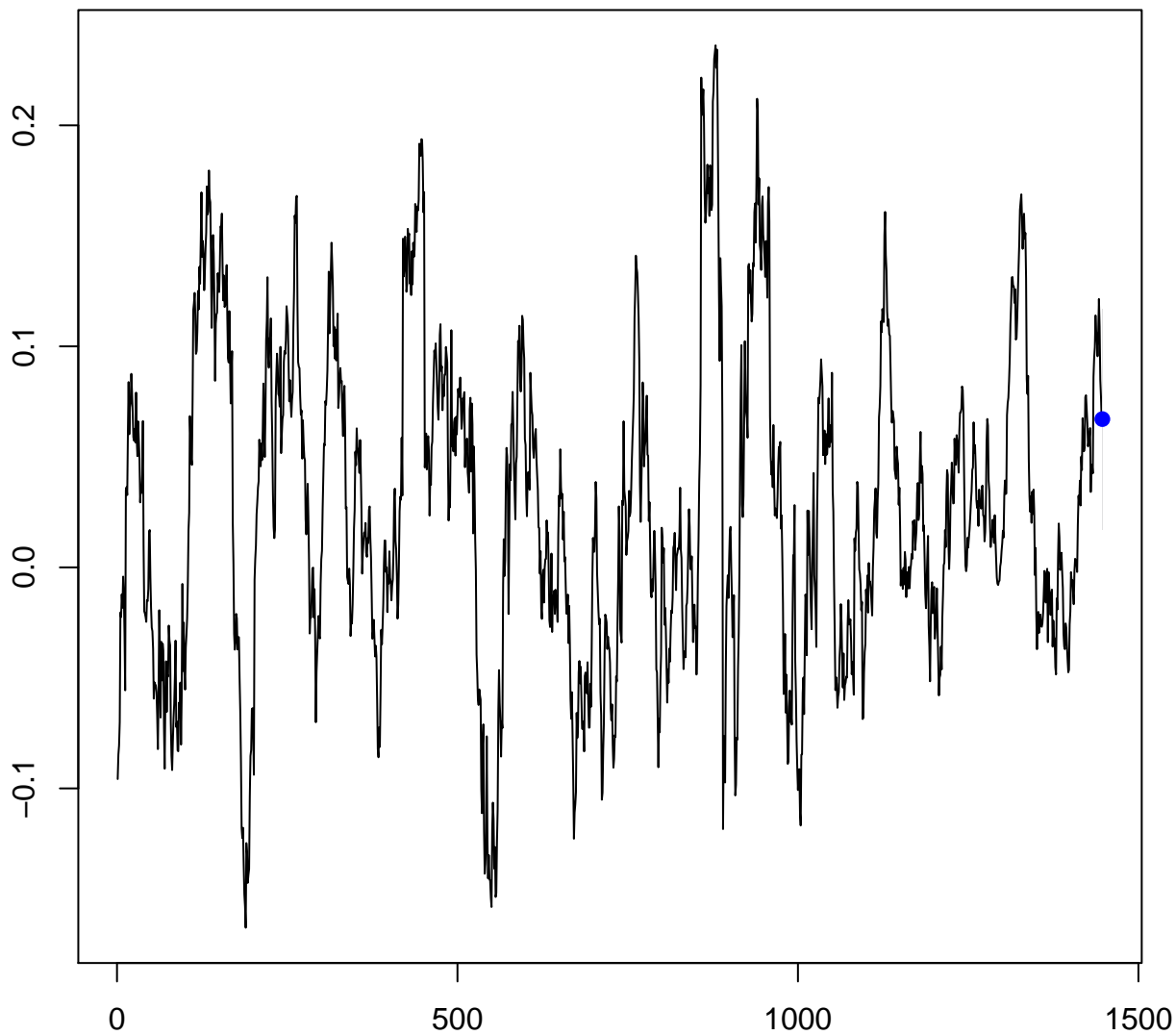
ARIMA Forecast



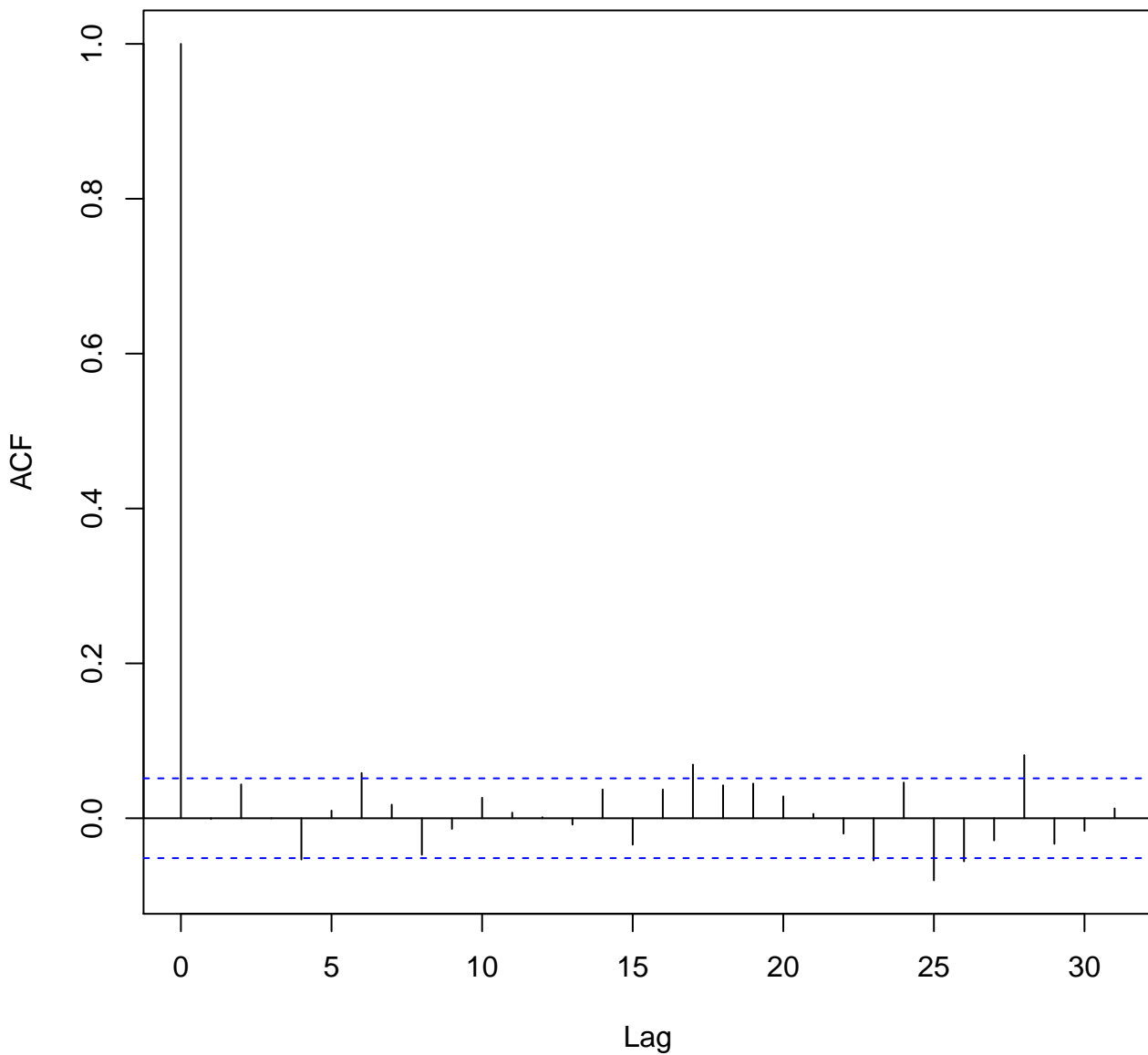
Residuals plot



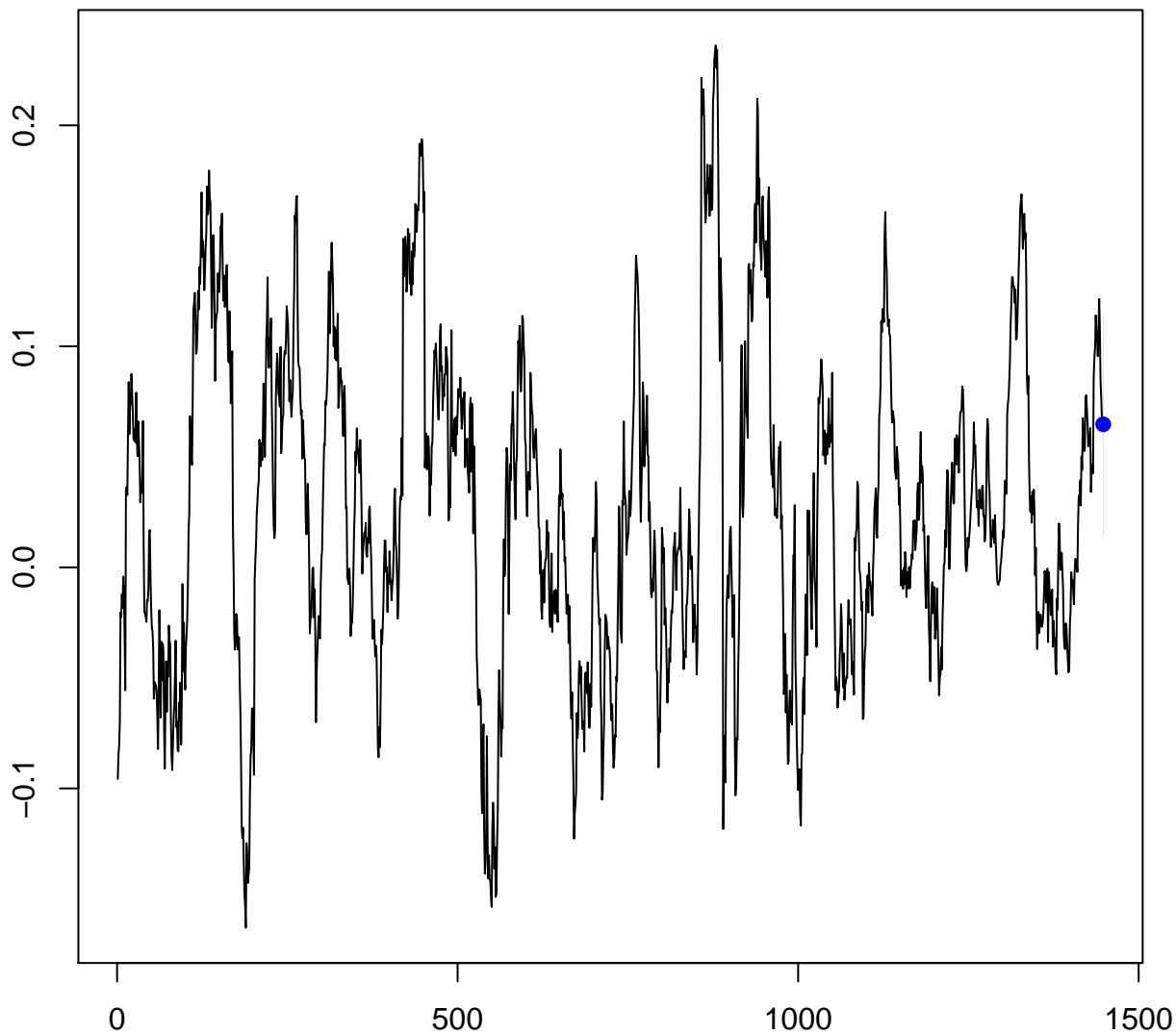
ARIMA Forecast



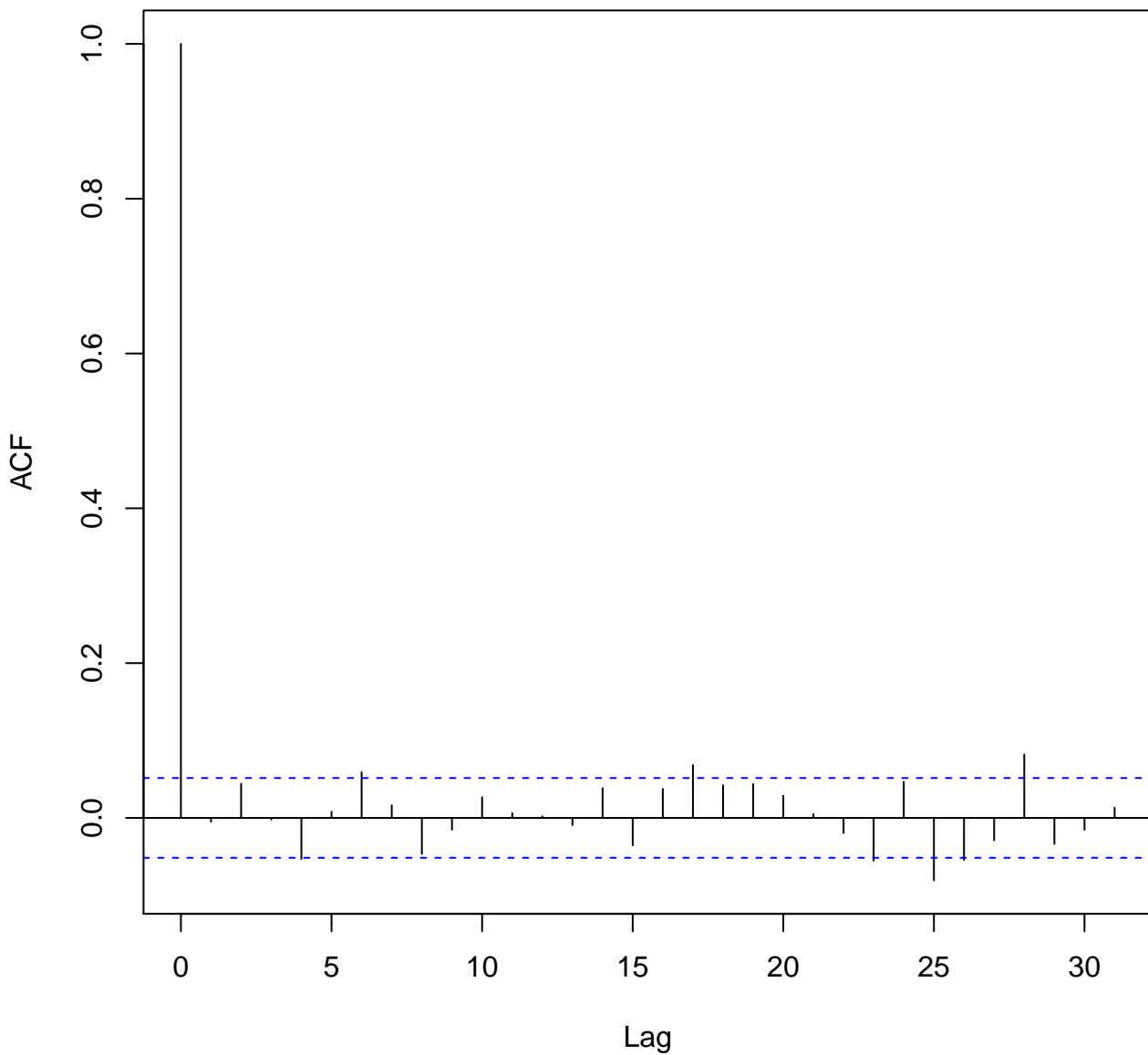
Residuals plot



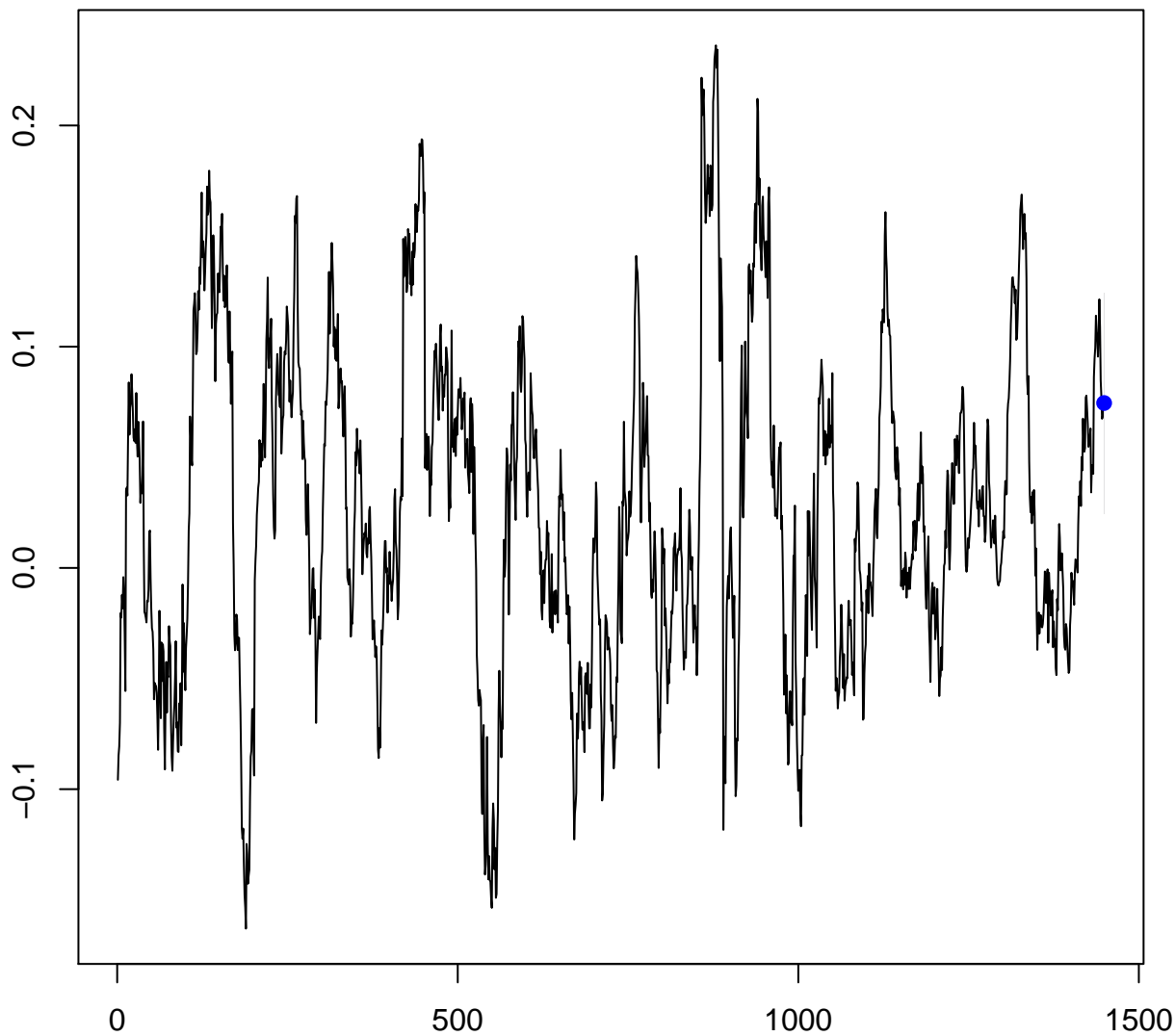
ARIMA Forecast



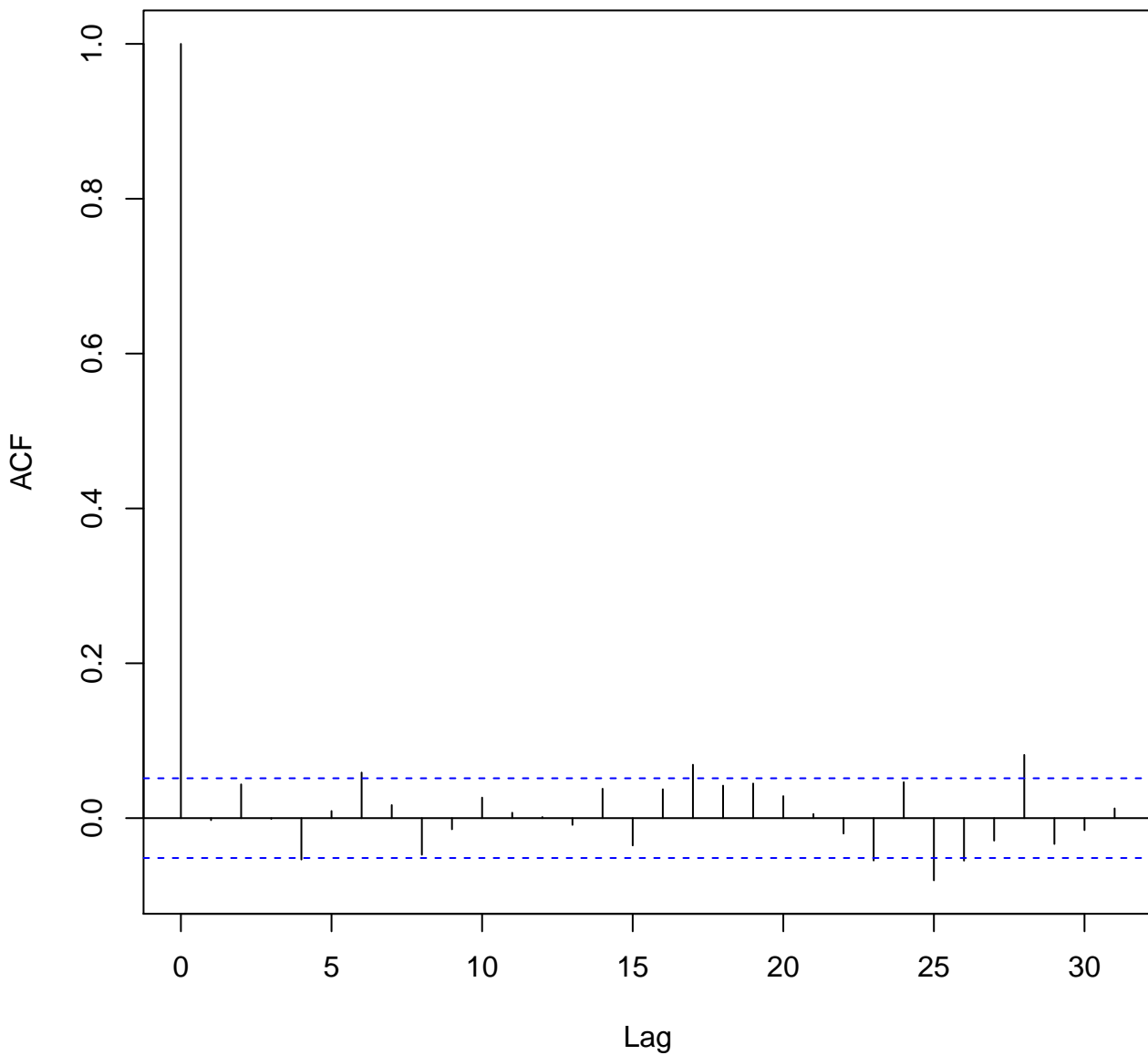
Residuals plot



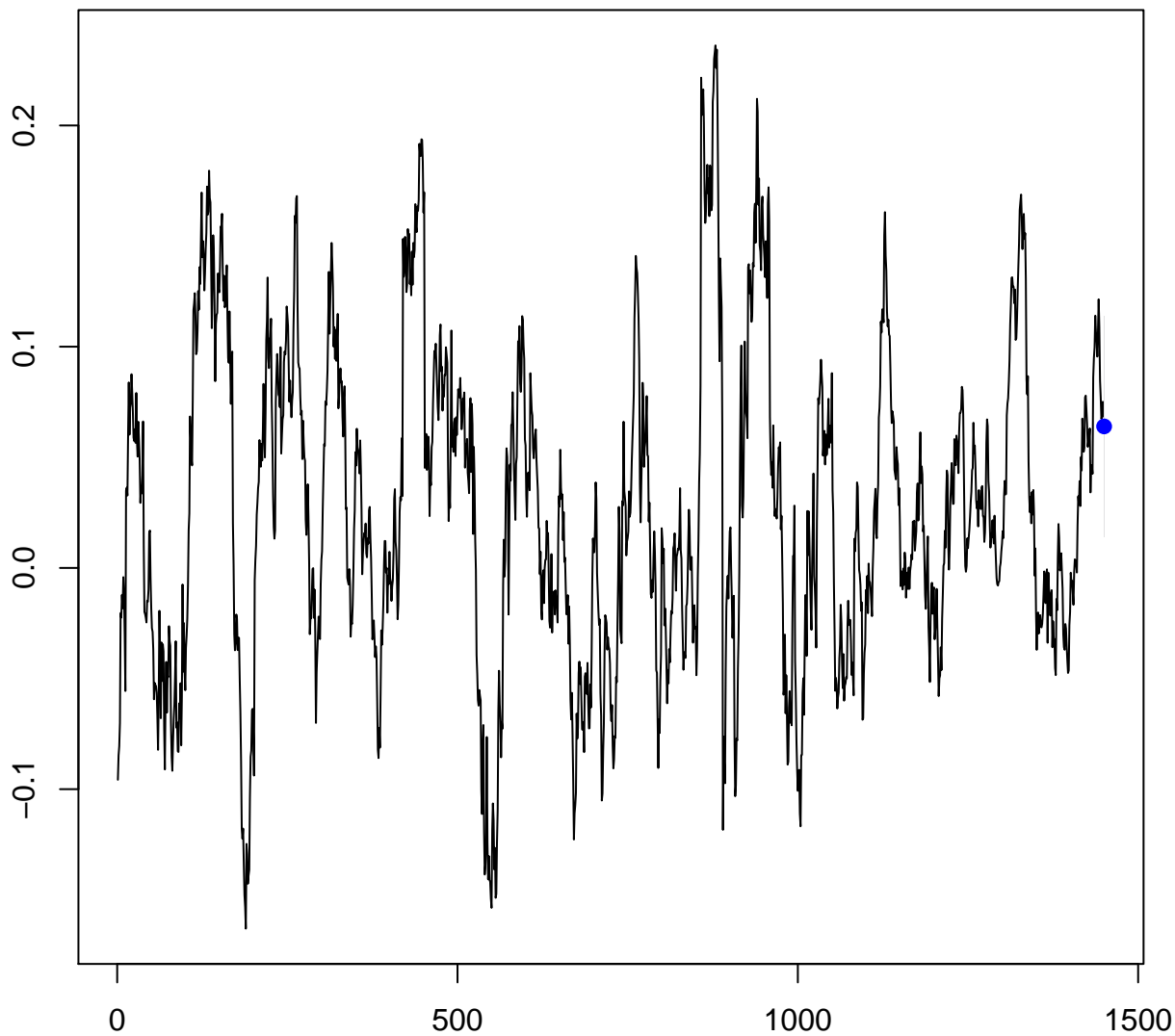
ARIMA Forecast



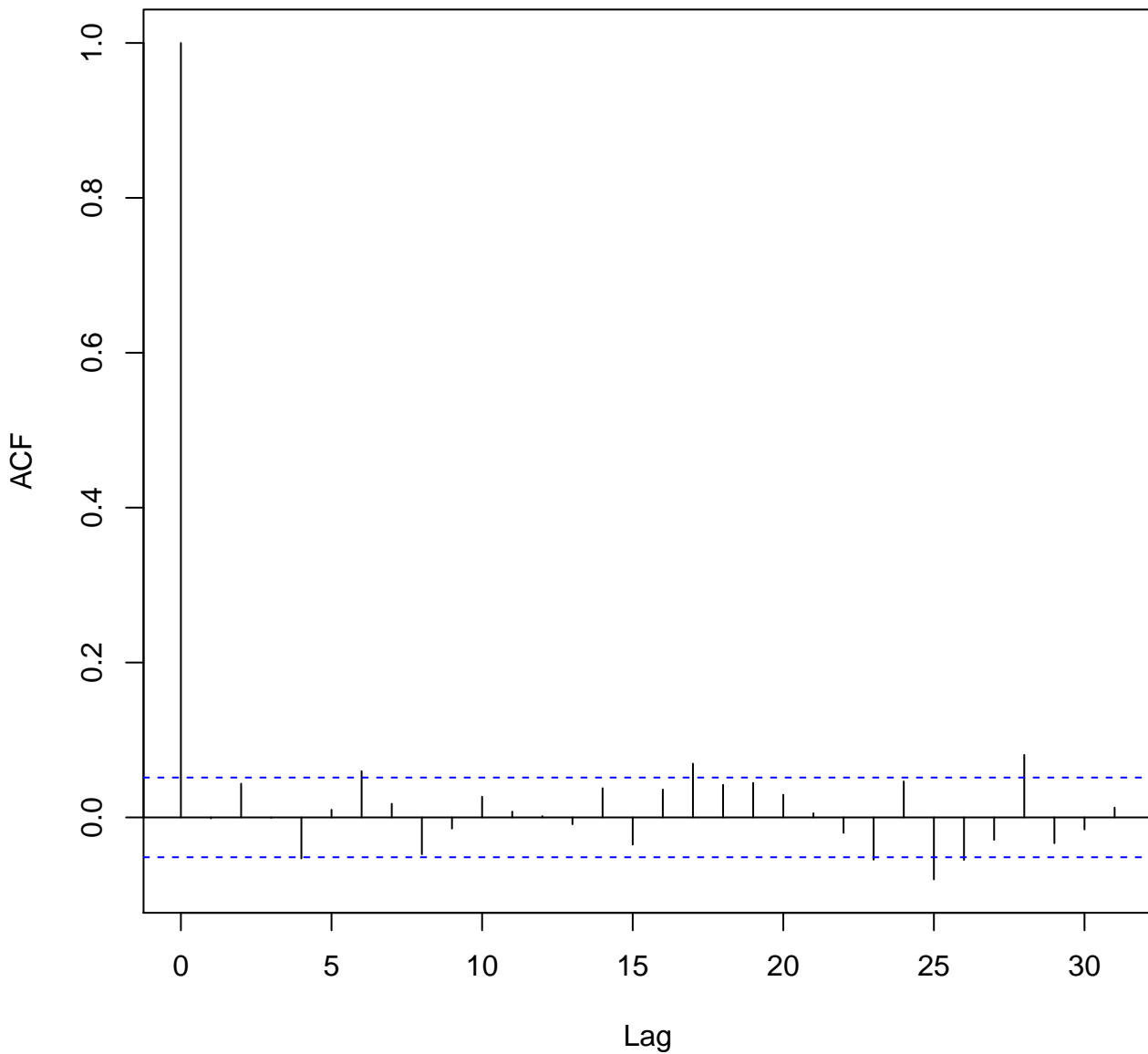
Residuals plot



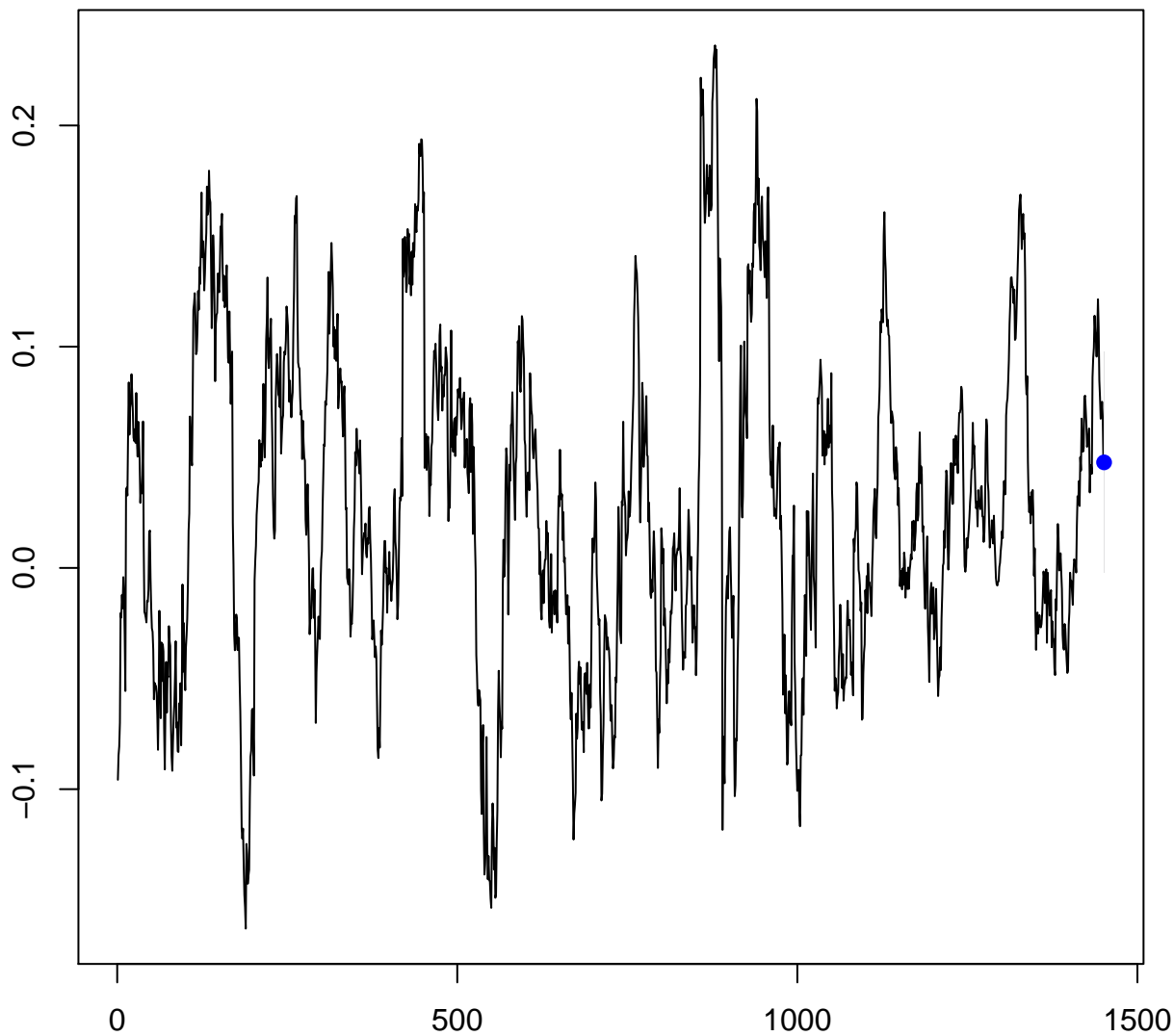
ARIMA Forecast



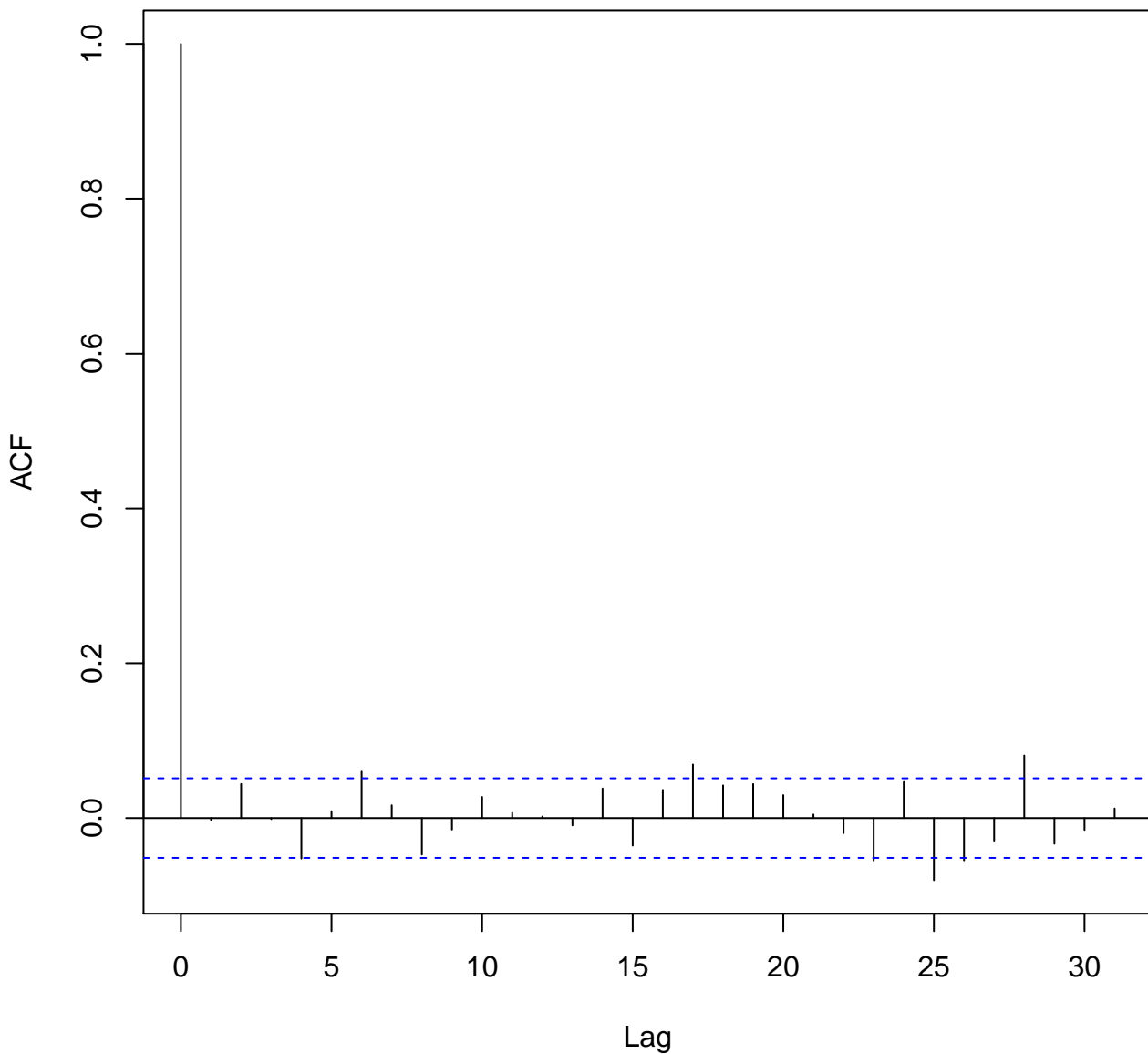
Residuals plot



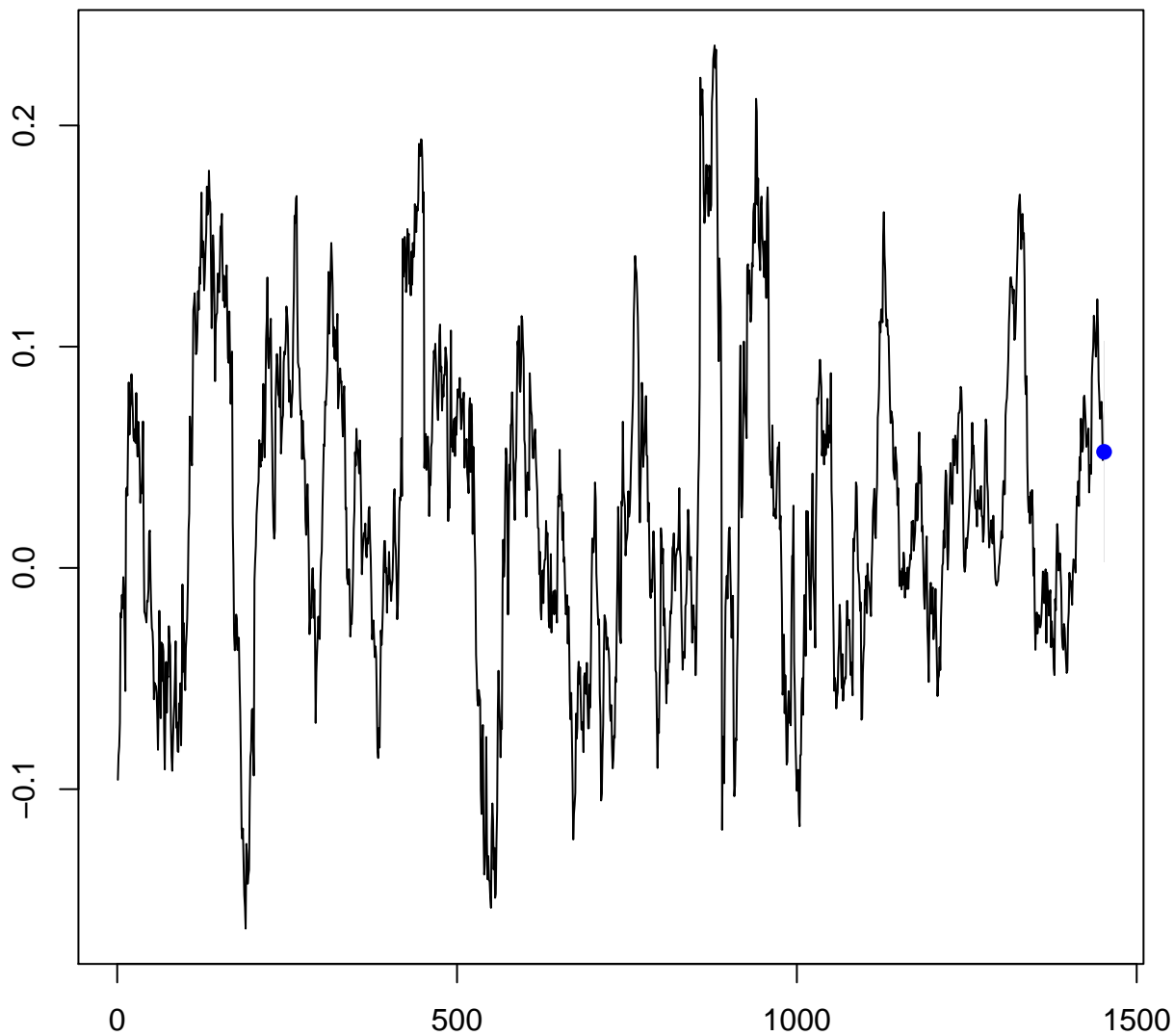
ARIMA Forecast



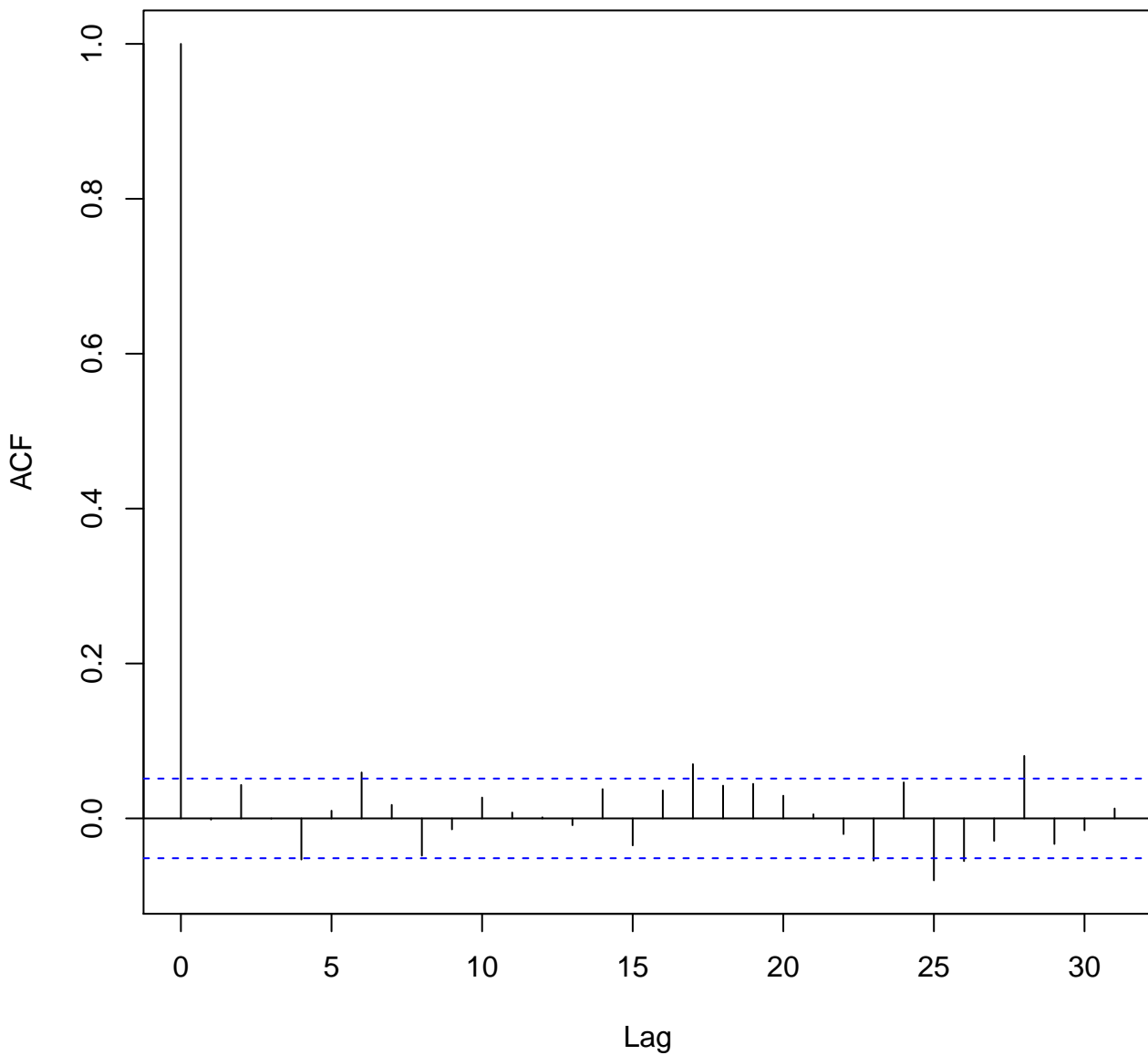
Residuals plot



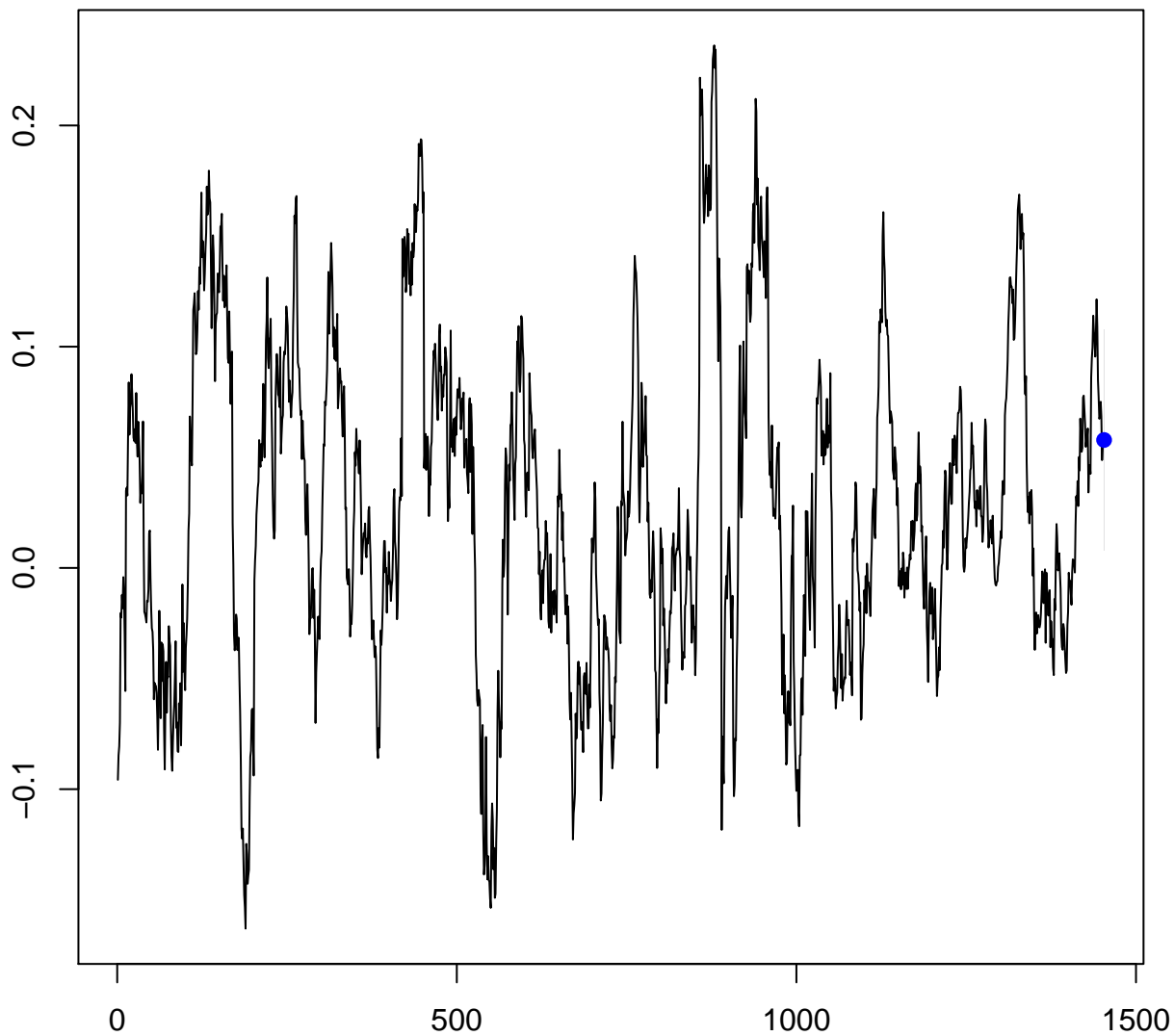
ARIMA Forecast



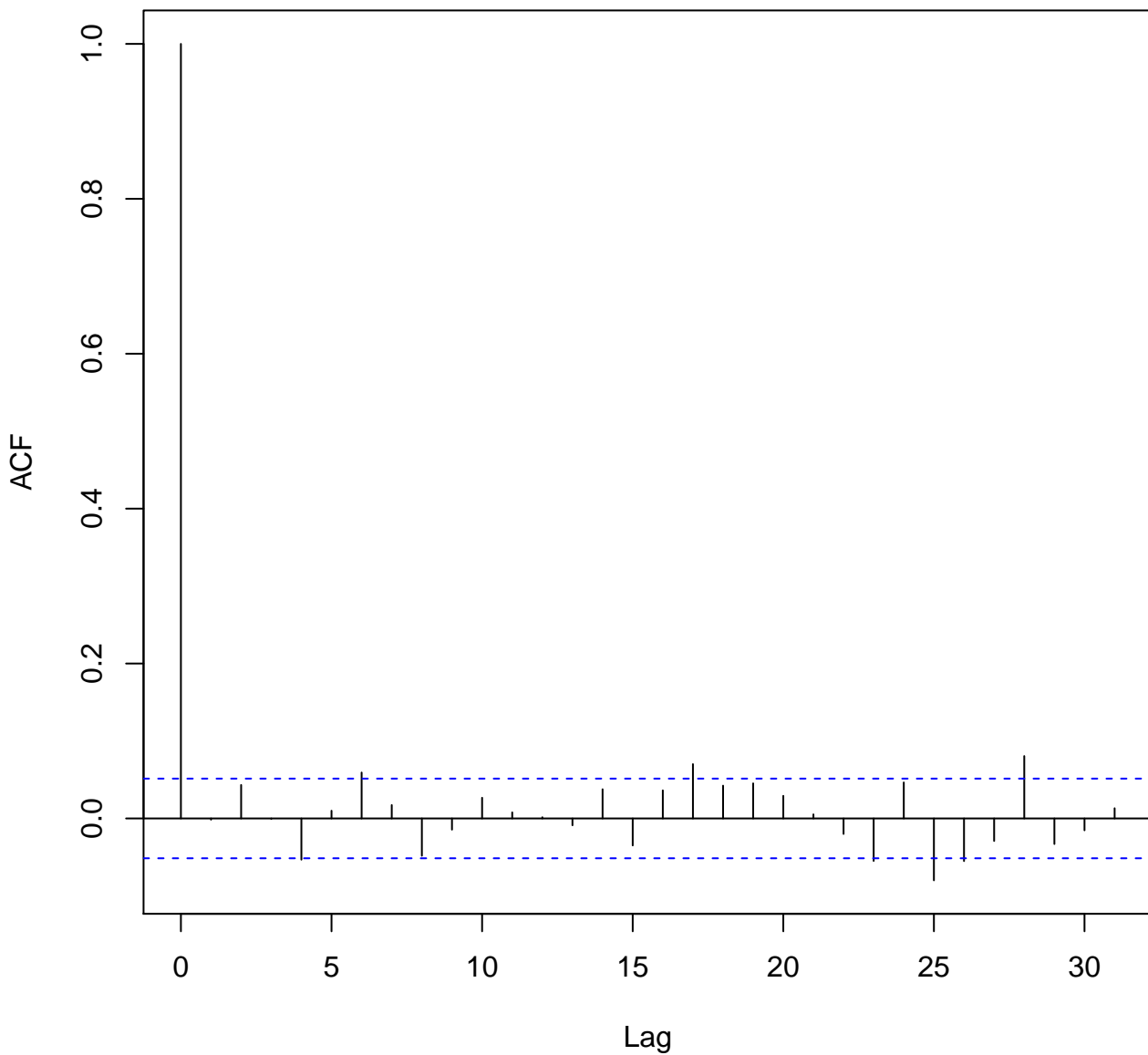
Residuals plot



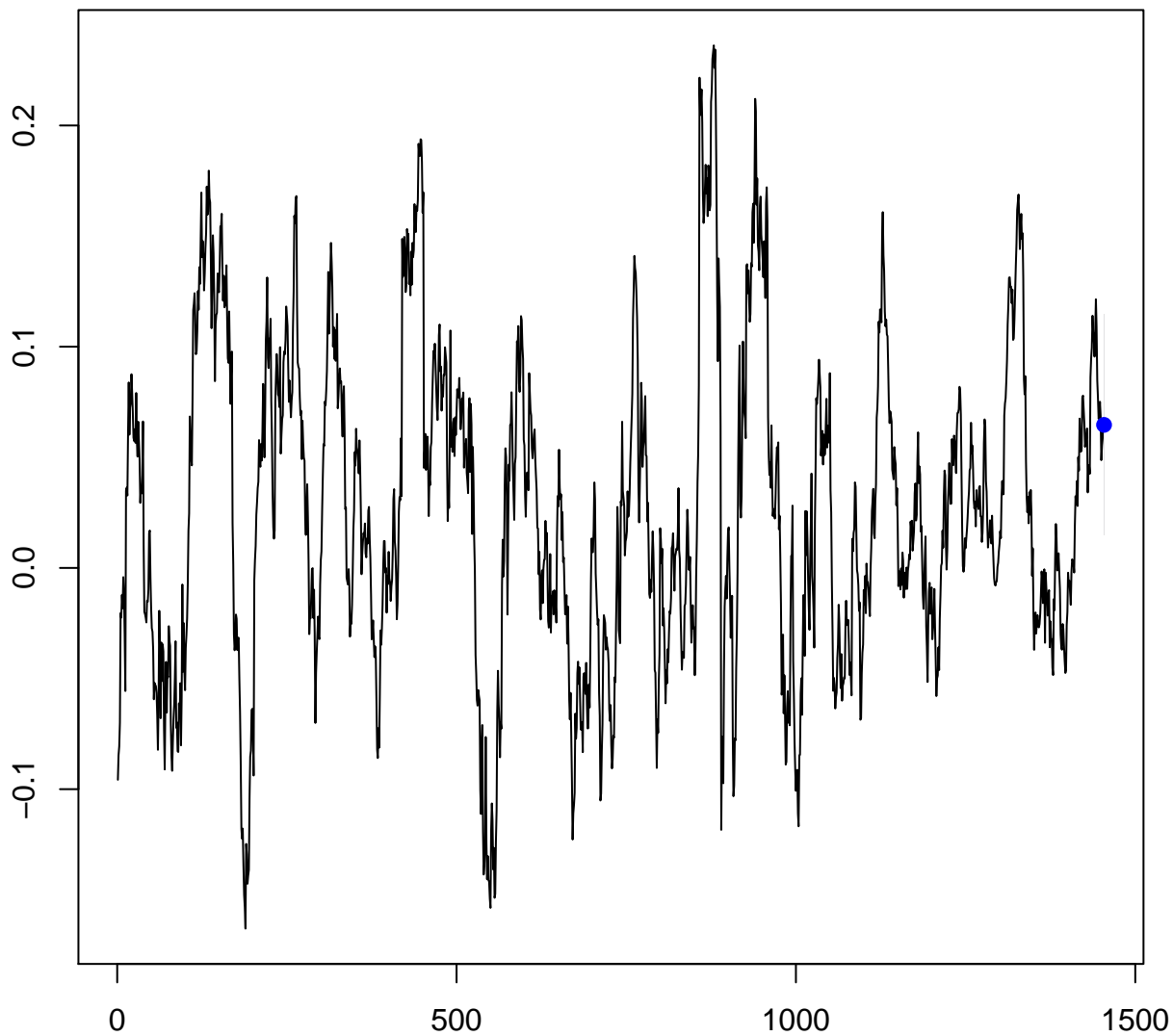
ARIMA Forecast



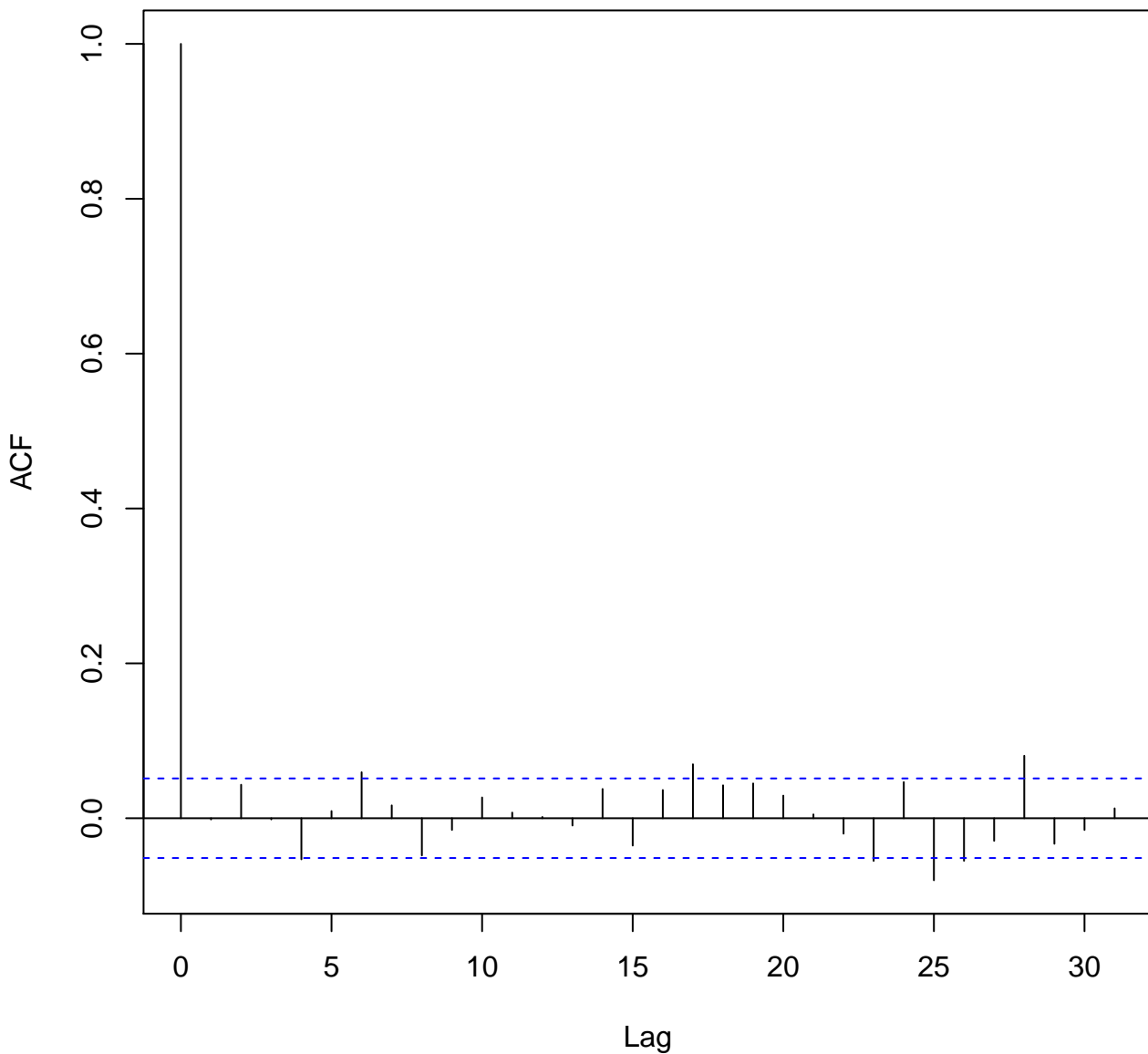
Residuals plot



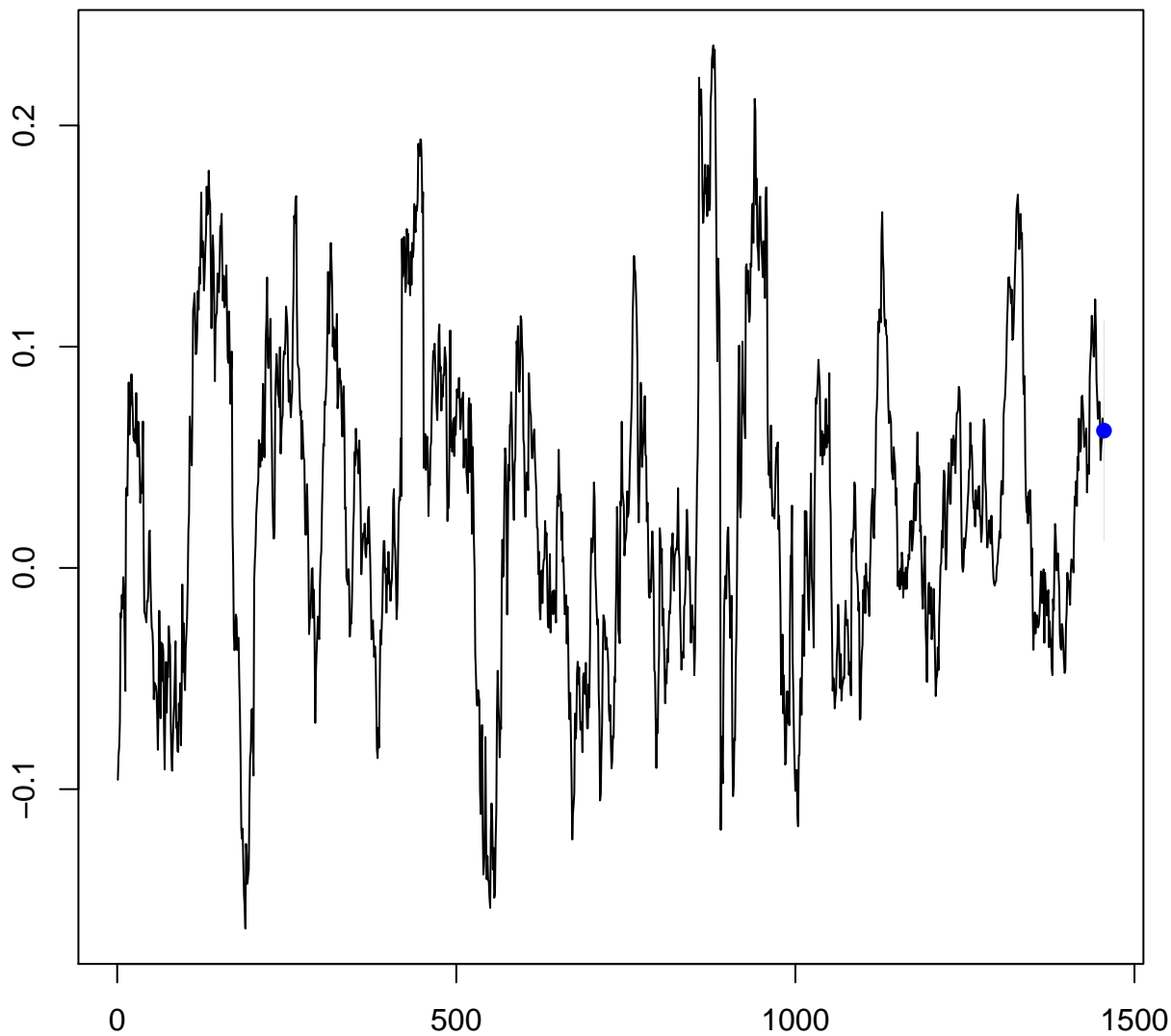
ARIMA Forecast



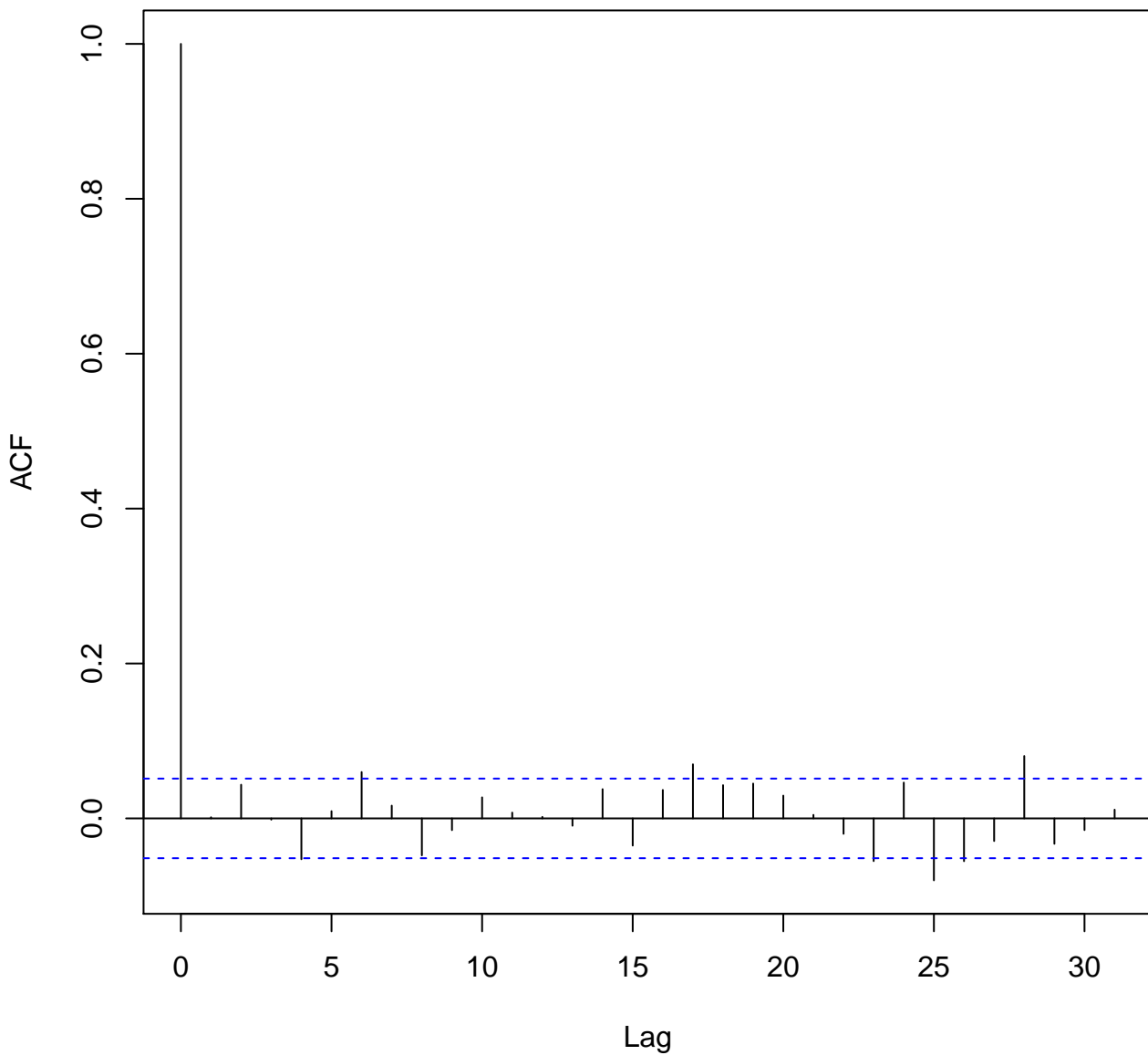
Residuals plot



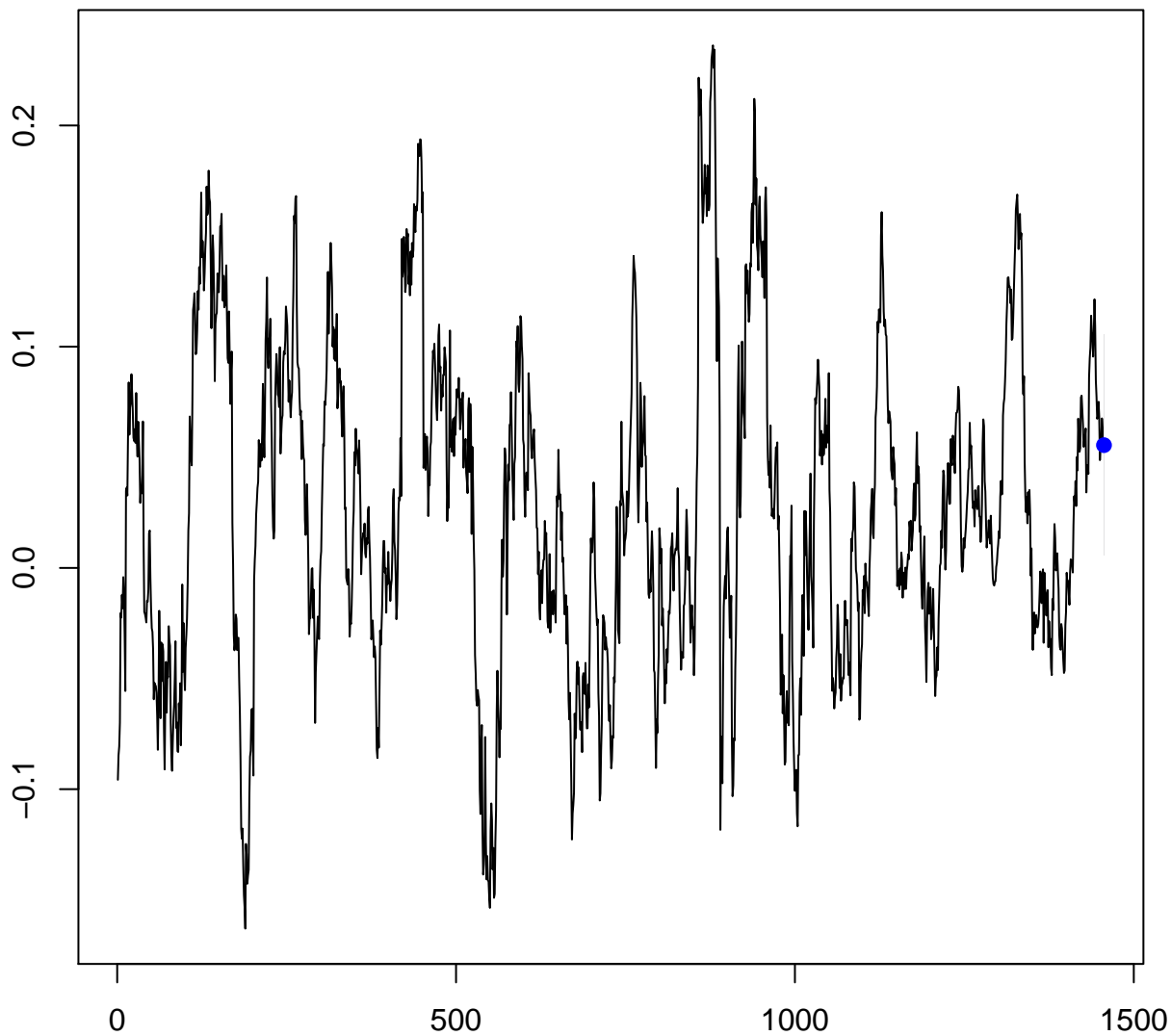
ARIMA Forecast



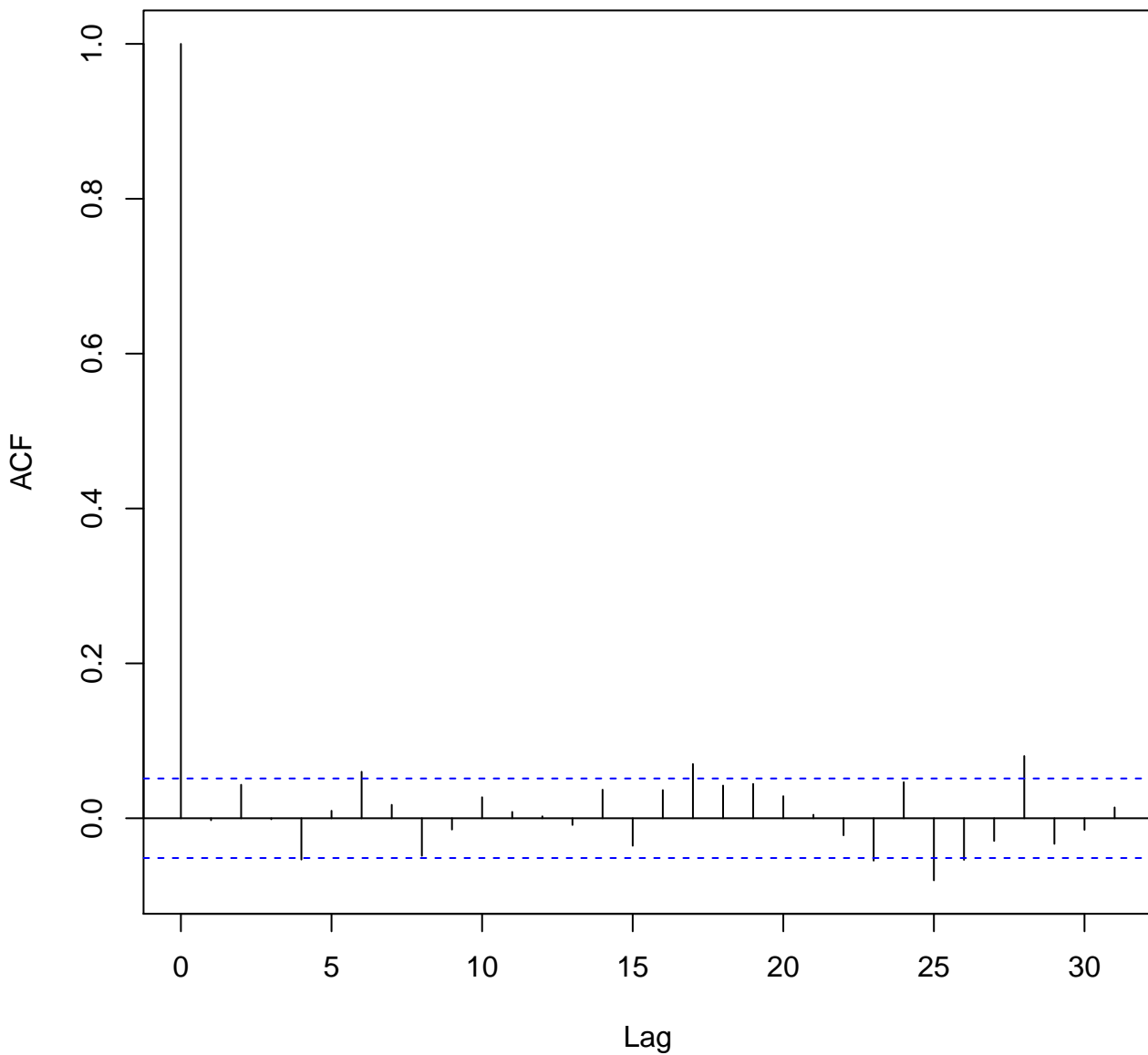
Residuals plot



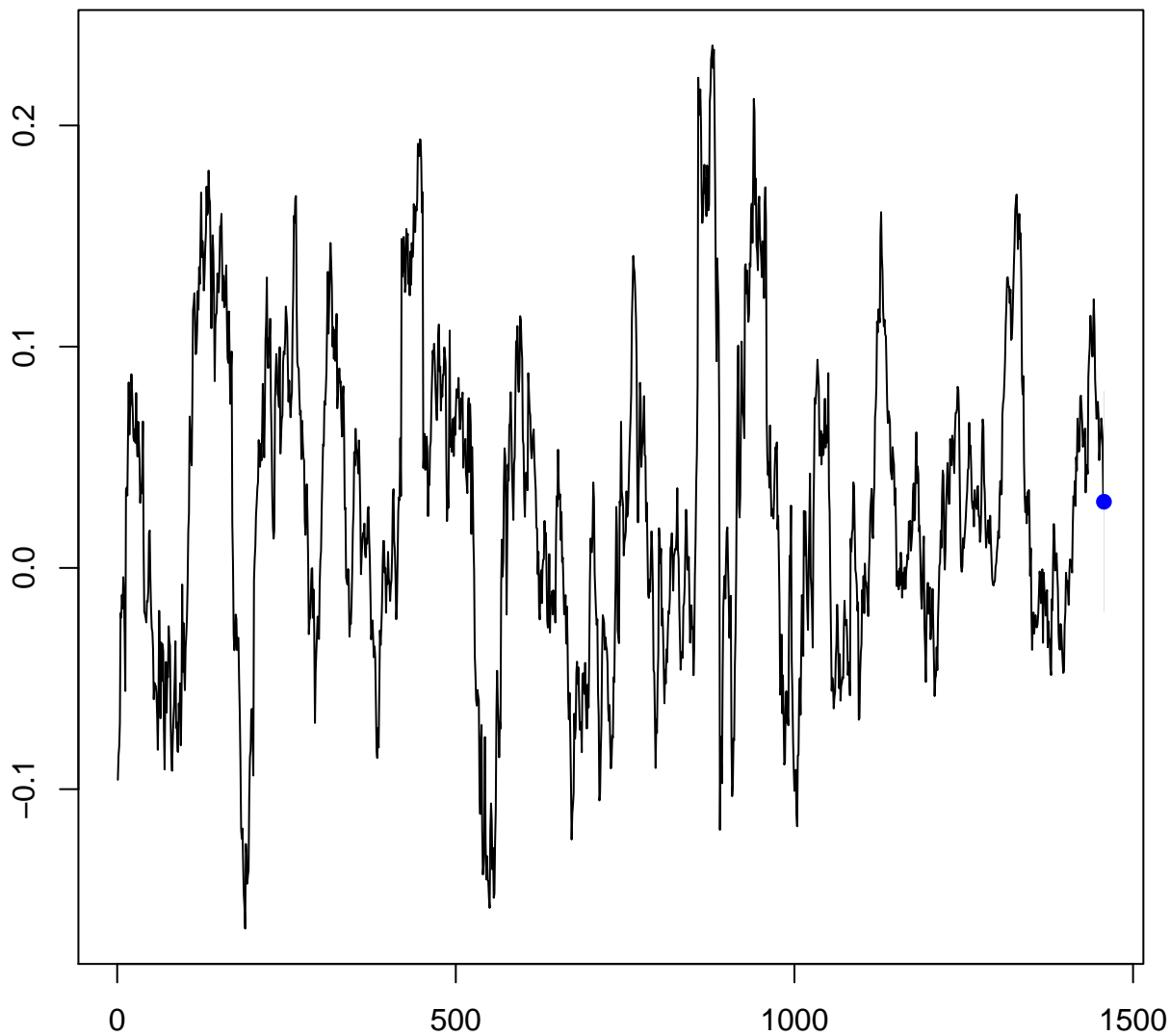
ARIMA Forecast



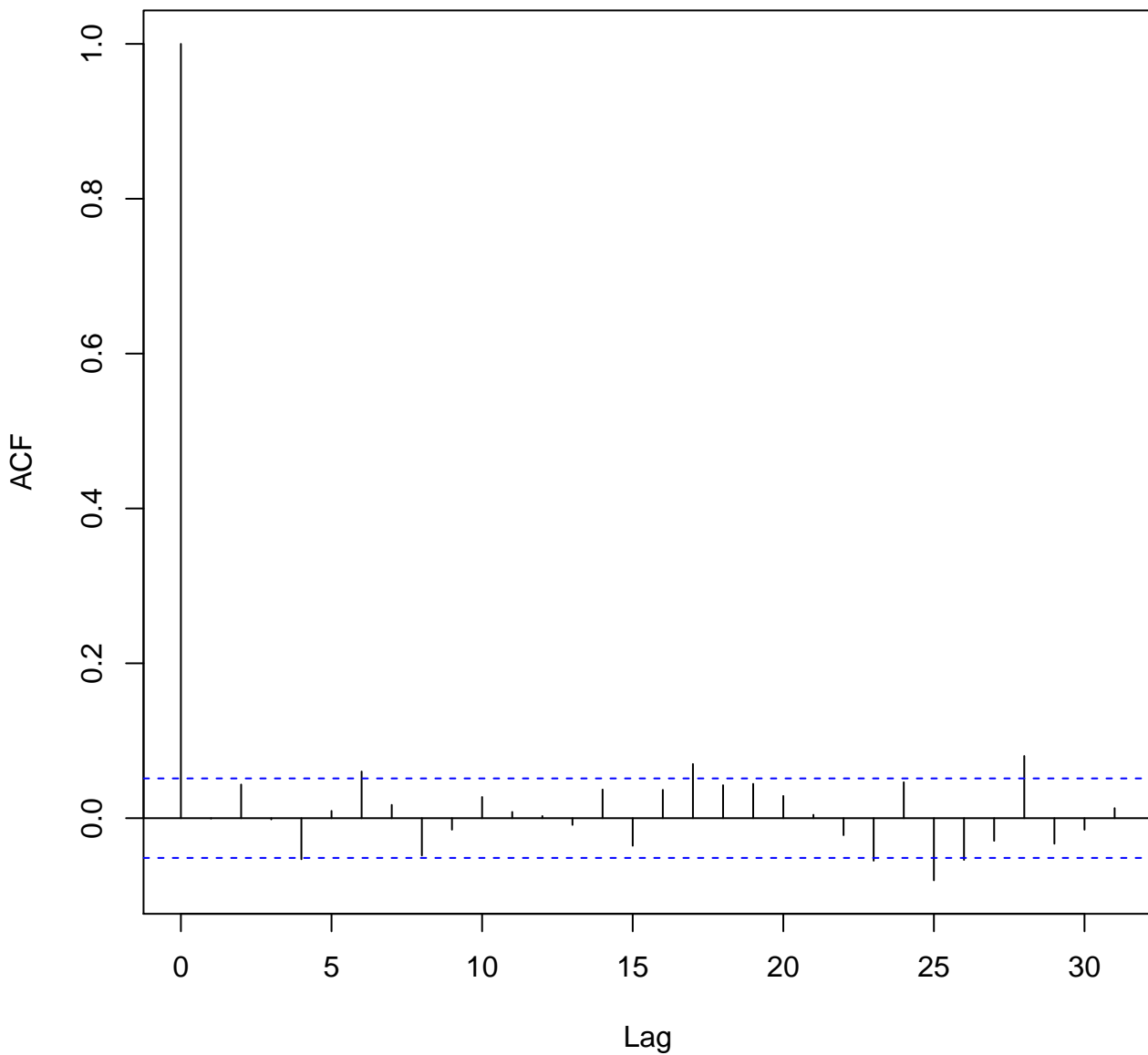
Residuals plot



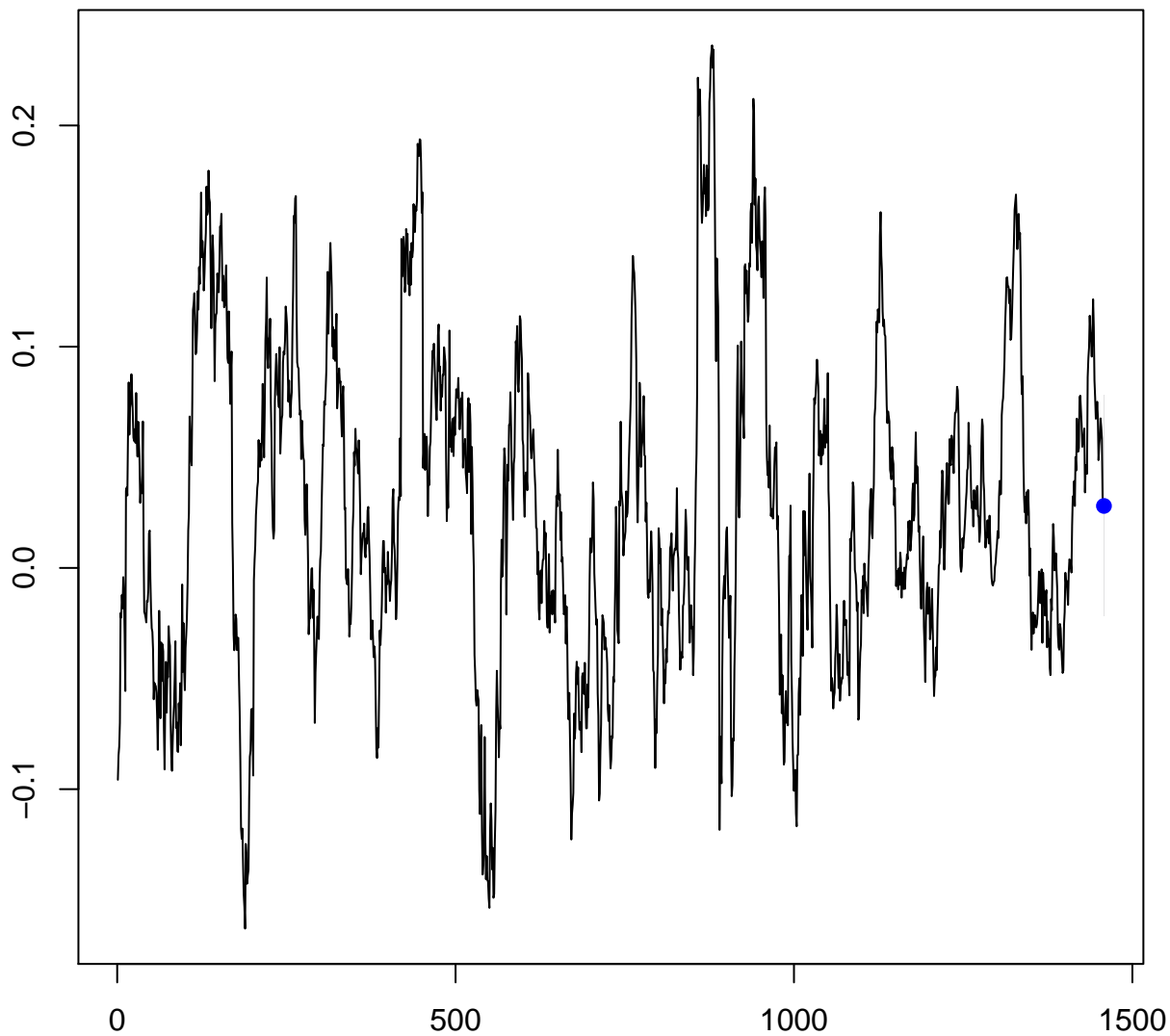
ARIMA Forecast



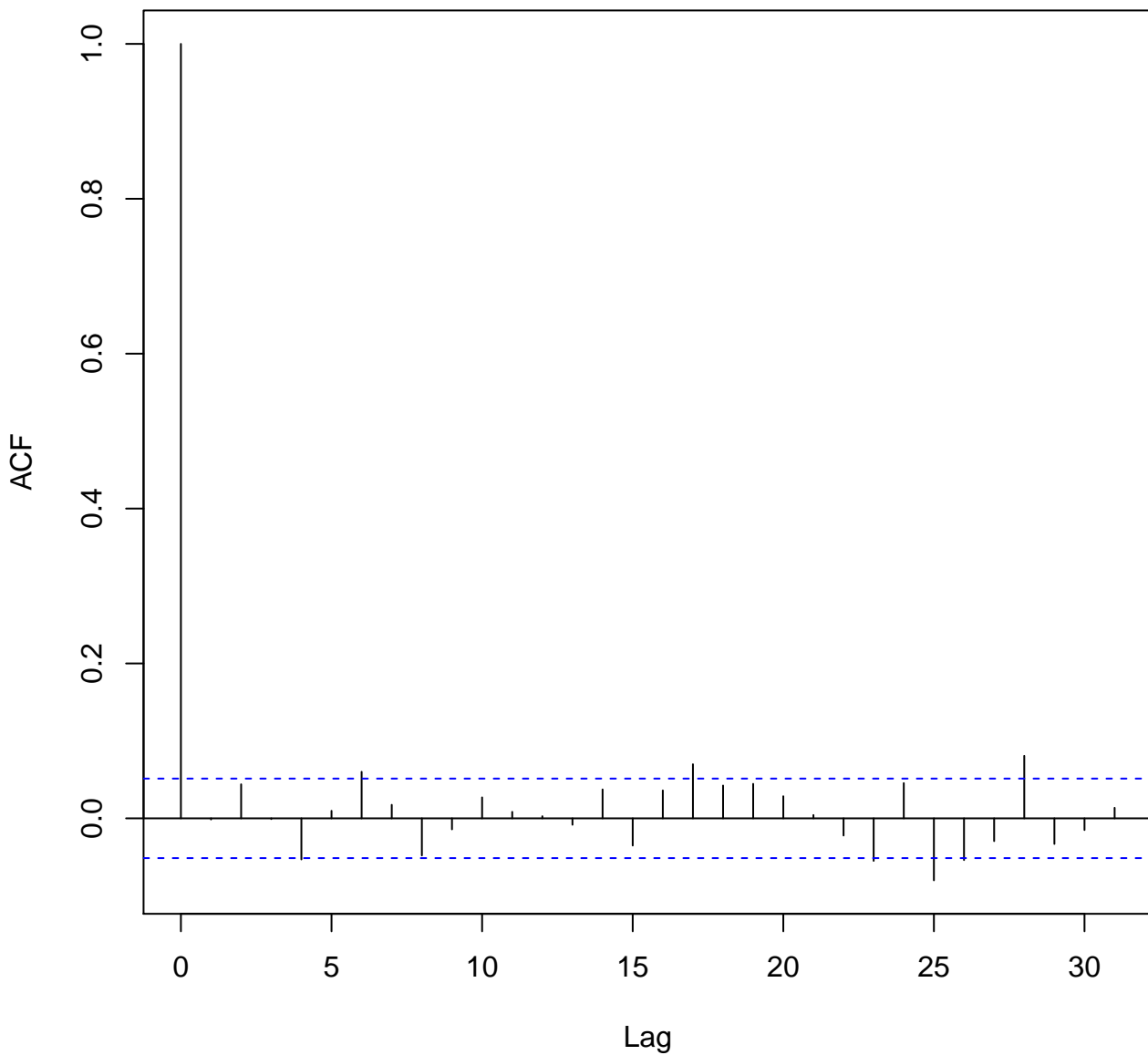
Residuals plot



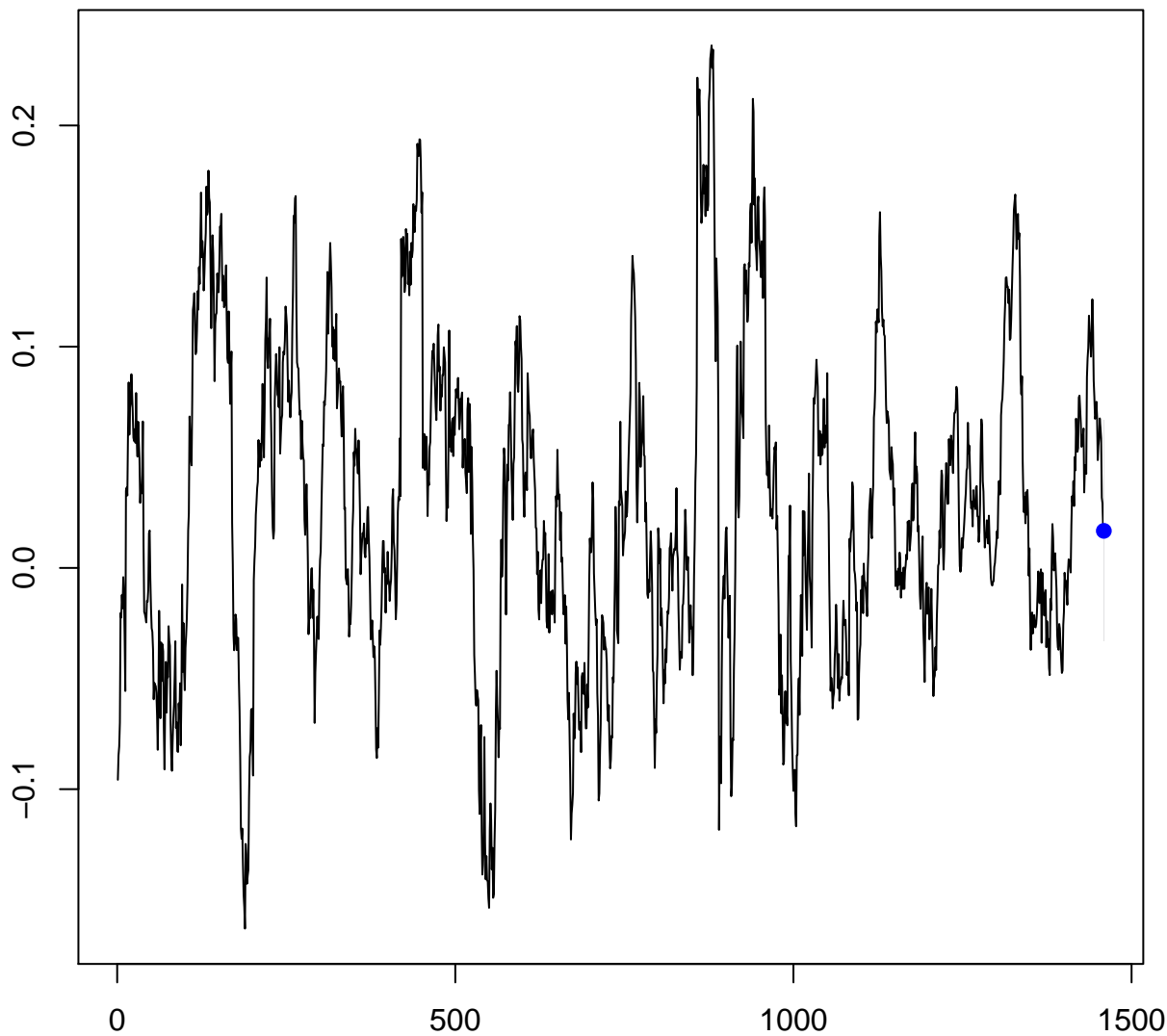
ARIMA Forecast



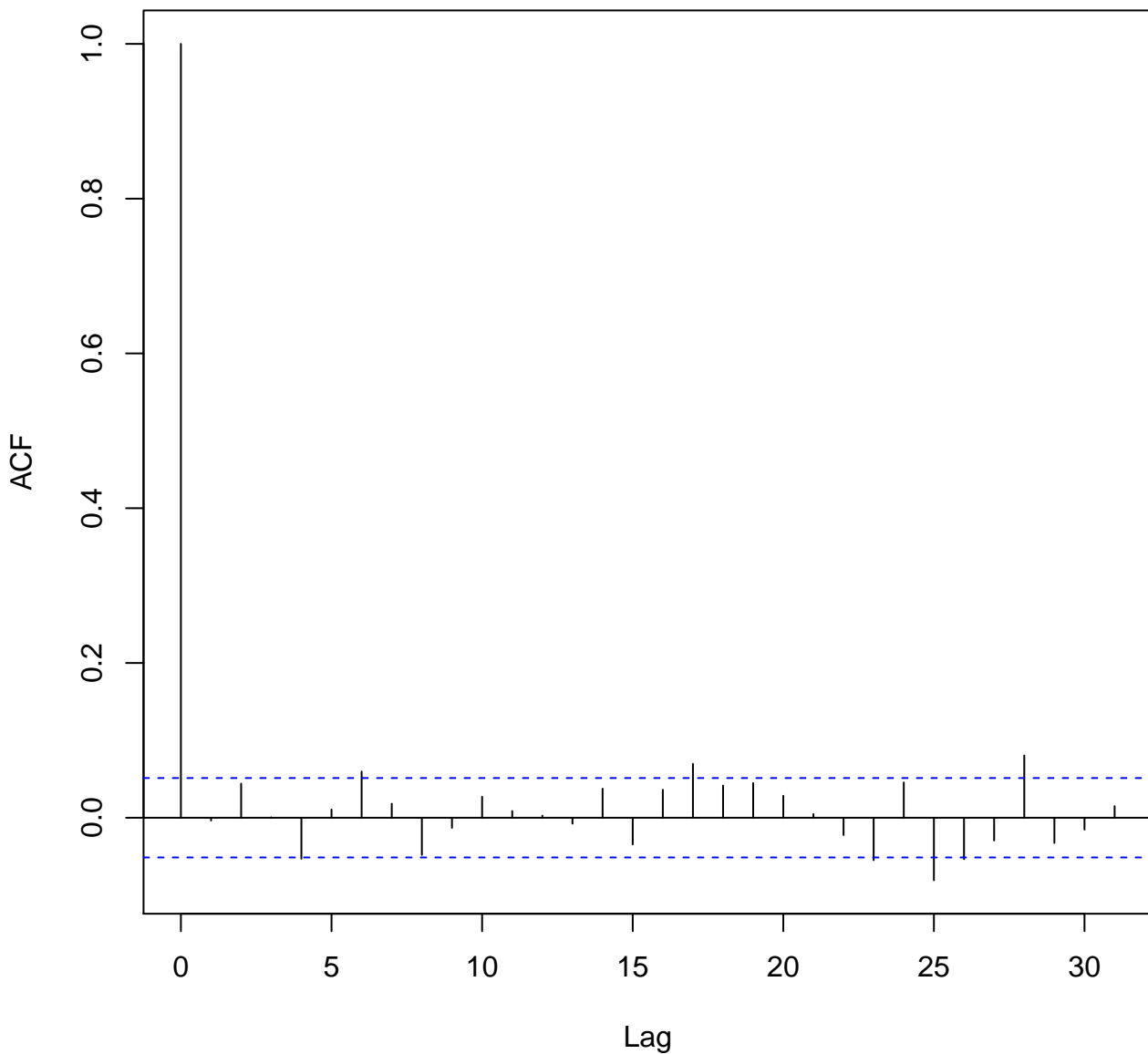
Residuals plot



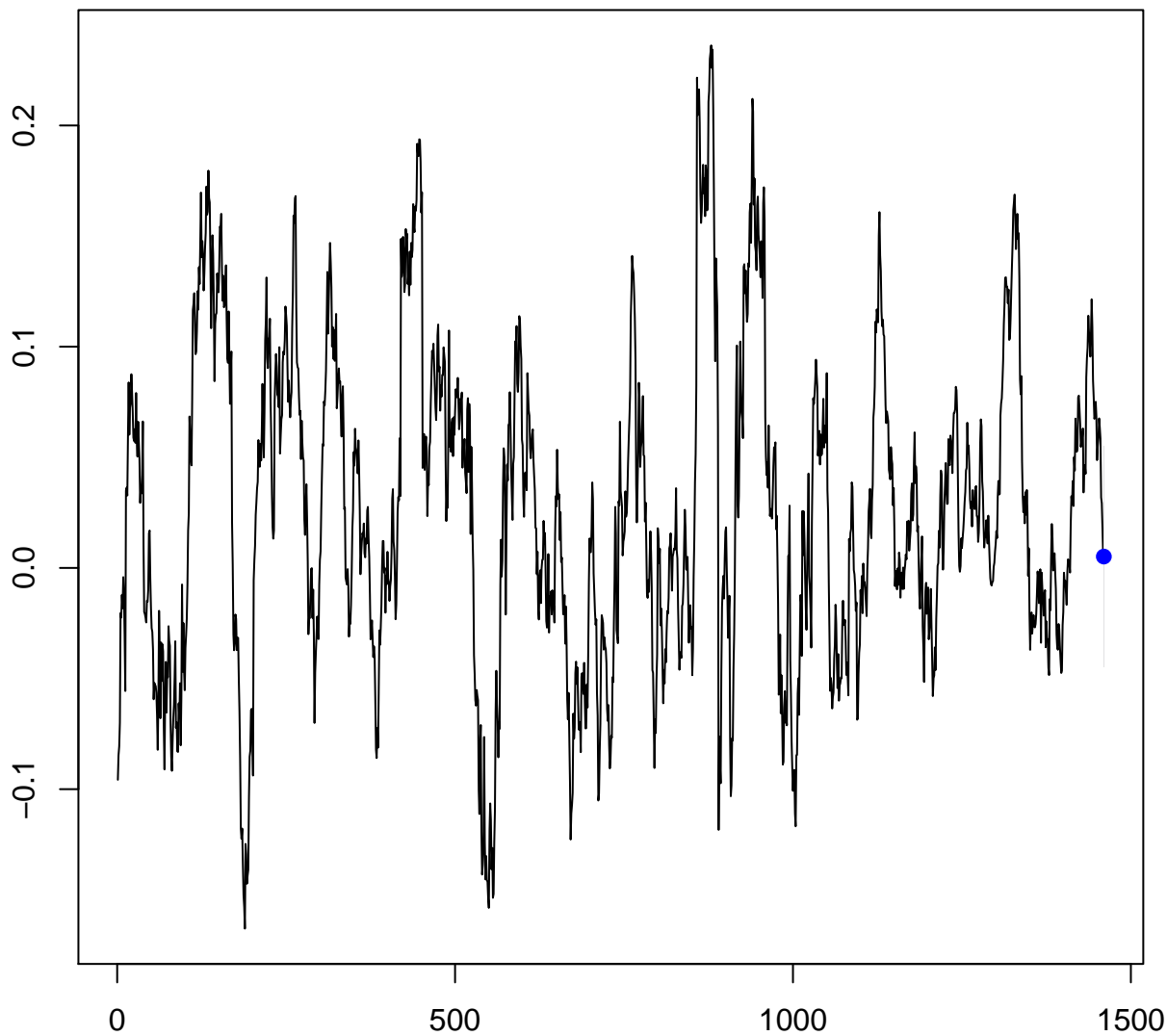
ARIMA Forecast



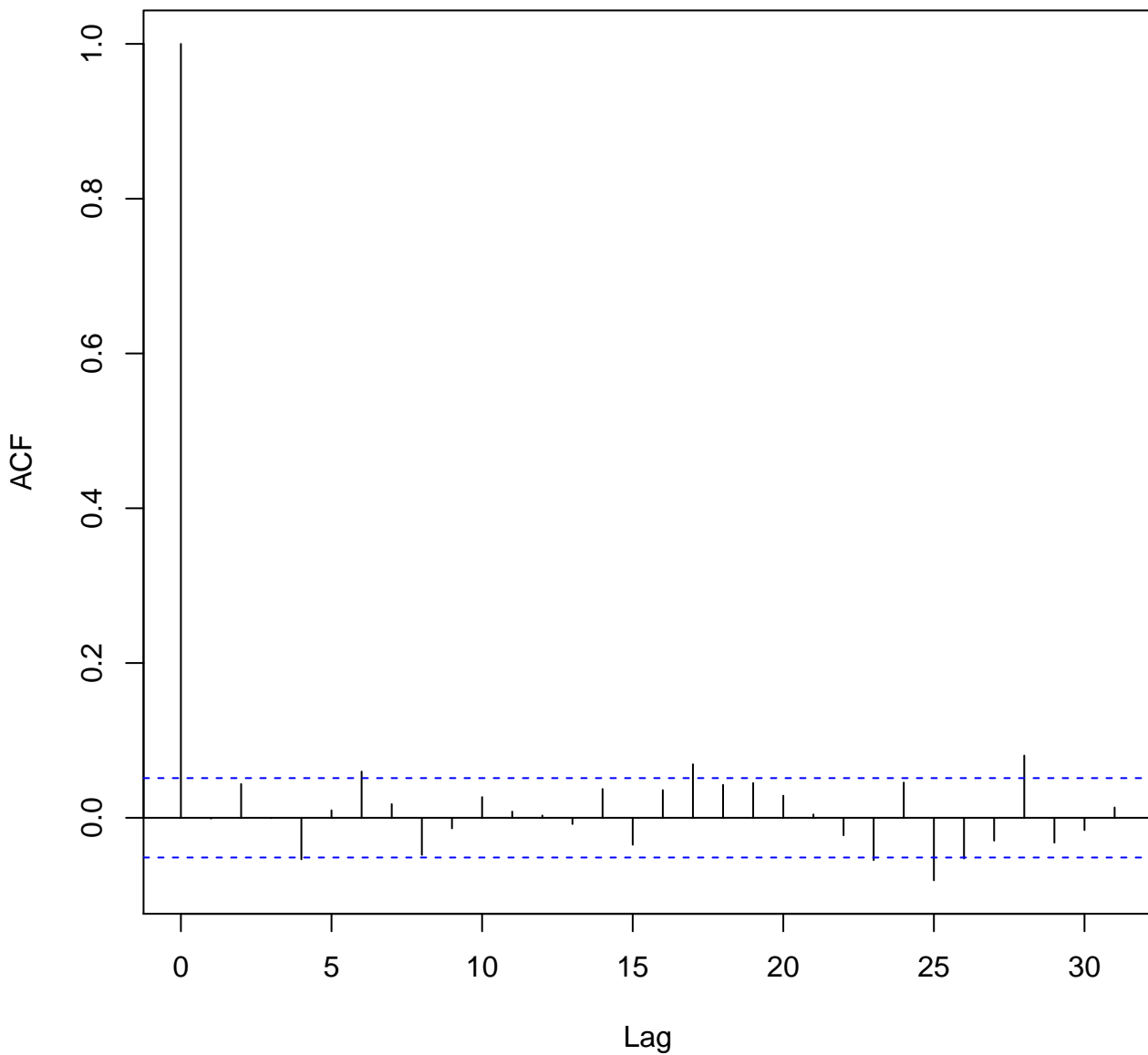
Residuals plot



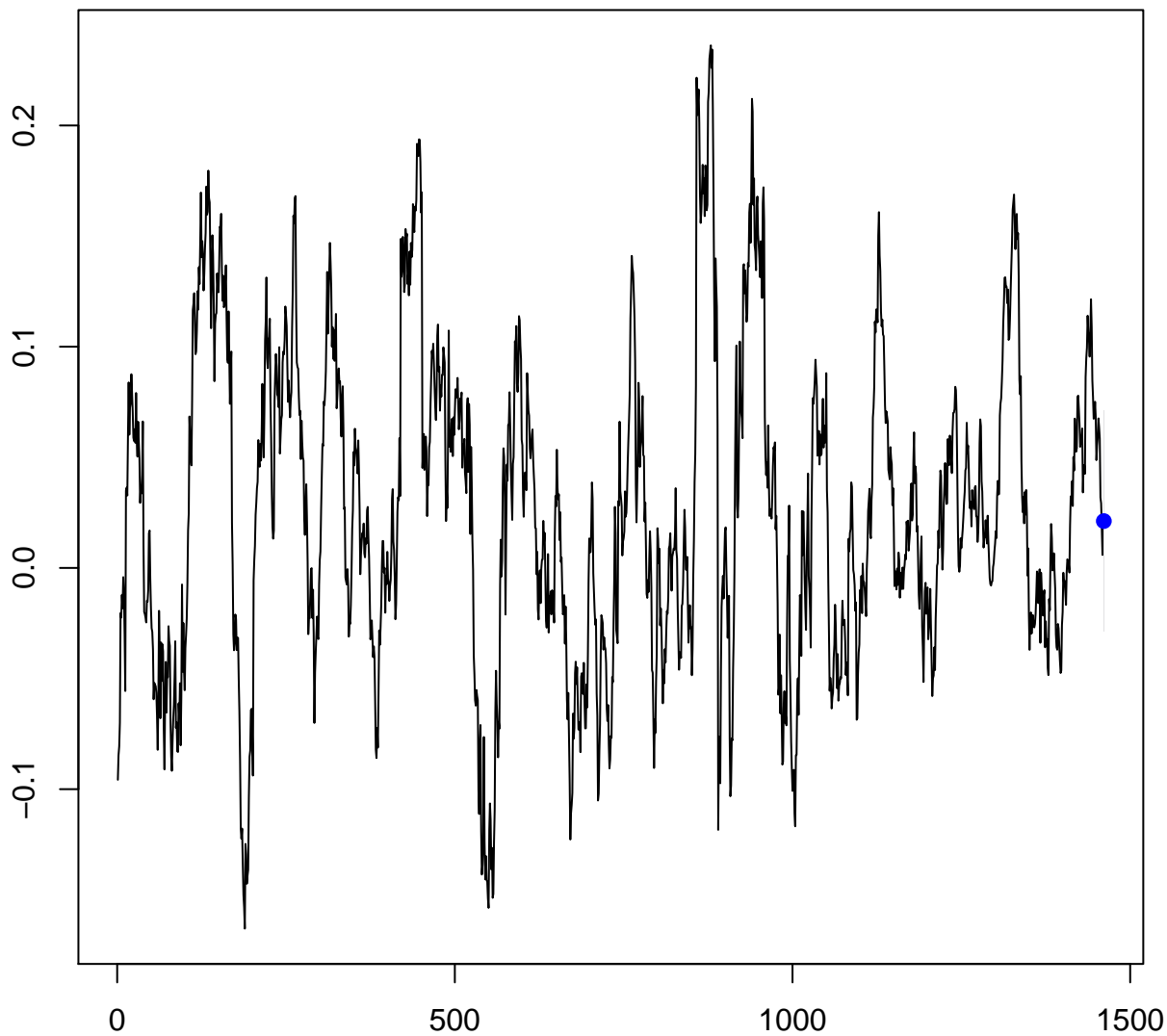
ARIMA Forecast



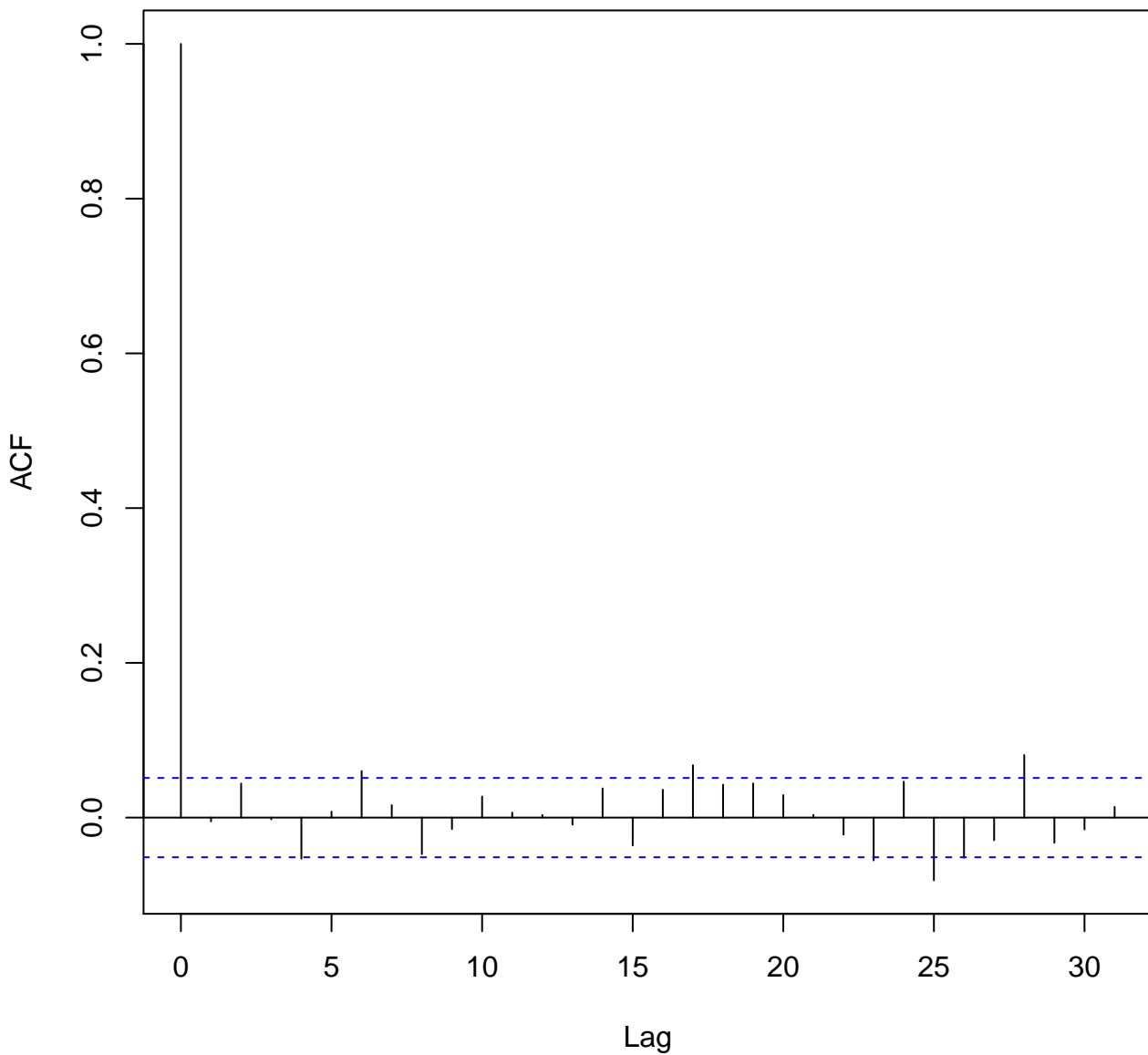
Residuals plot



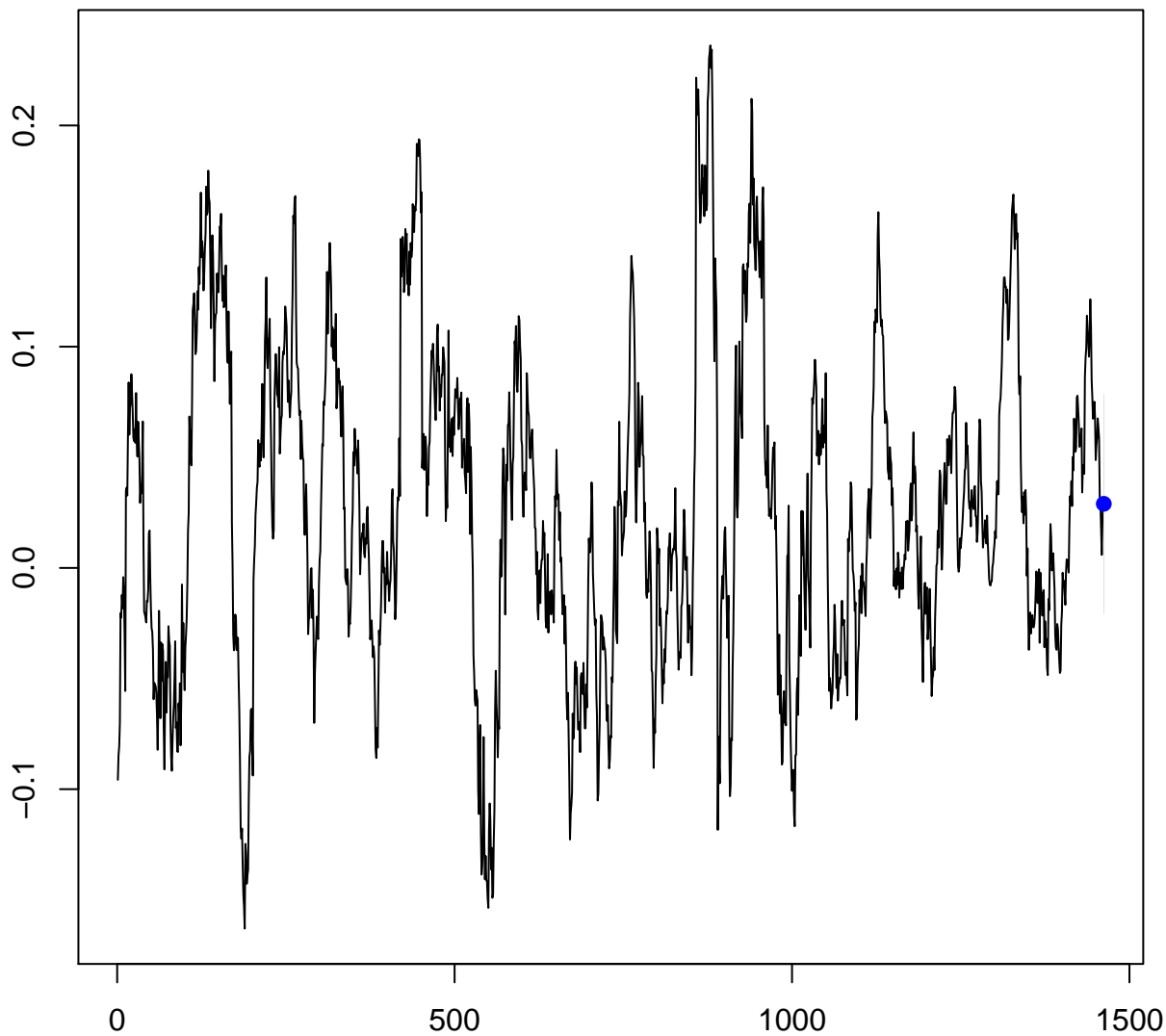
ARIMA Forecast



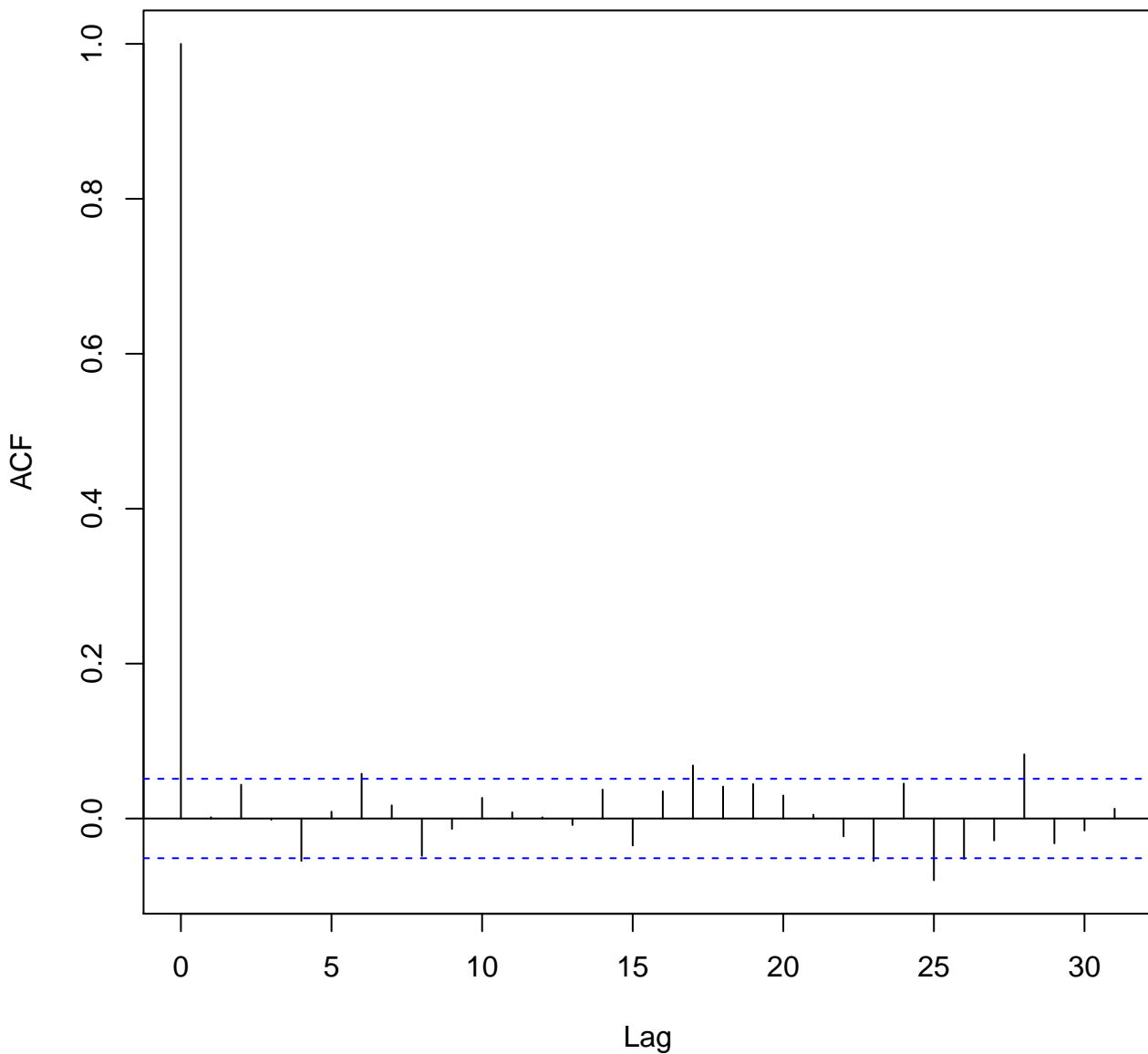
Residuals plot



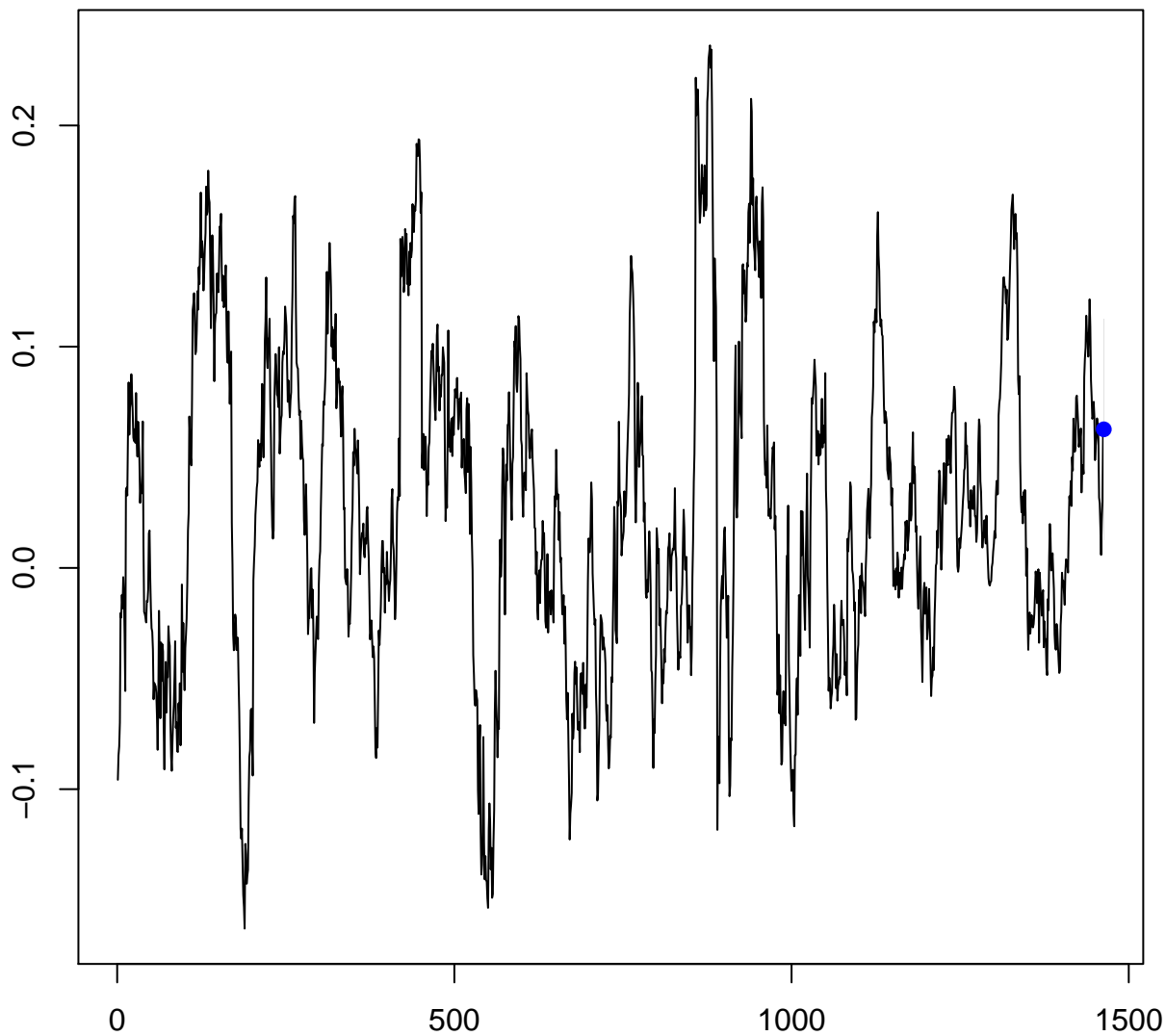
ARIMA Forecast



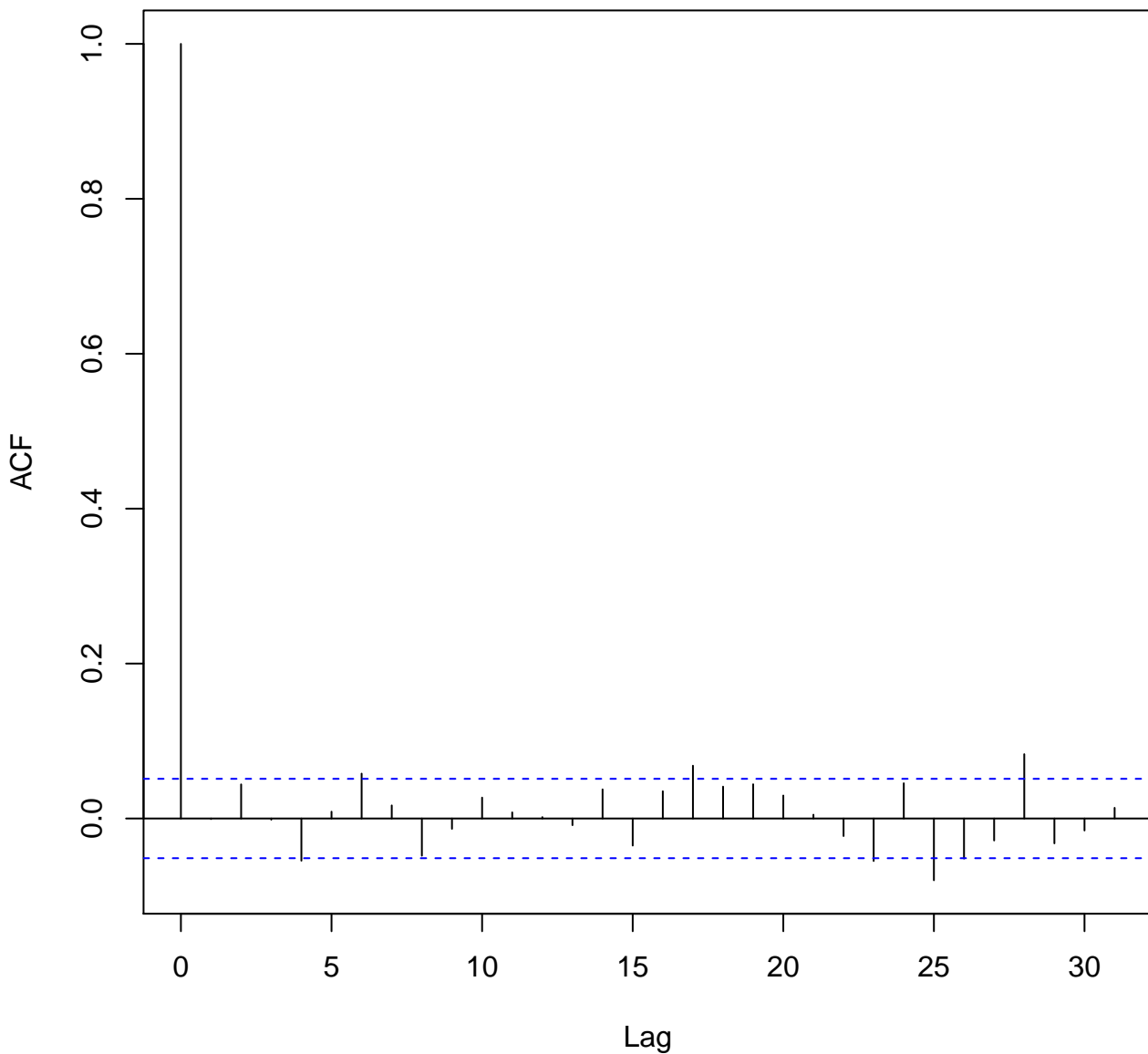
Residuals plot



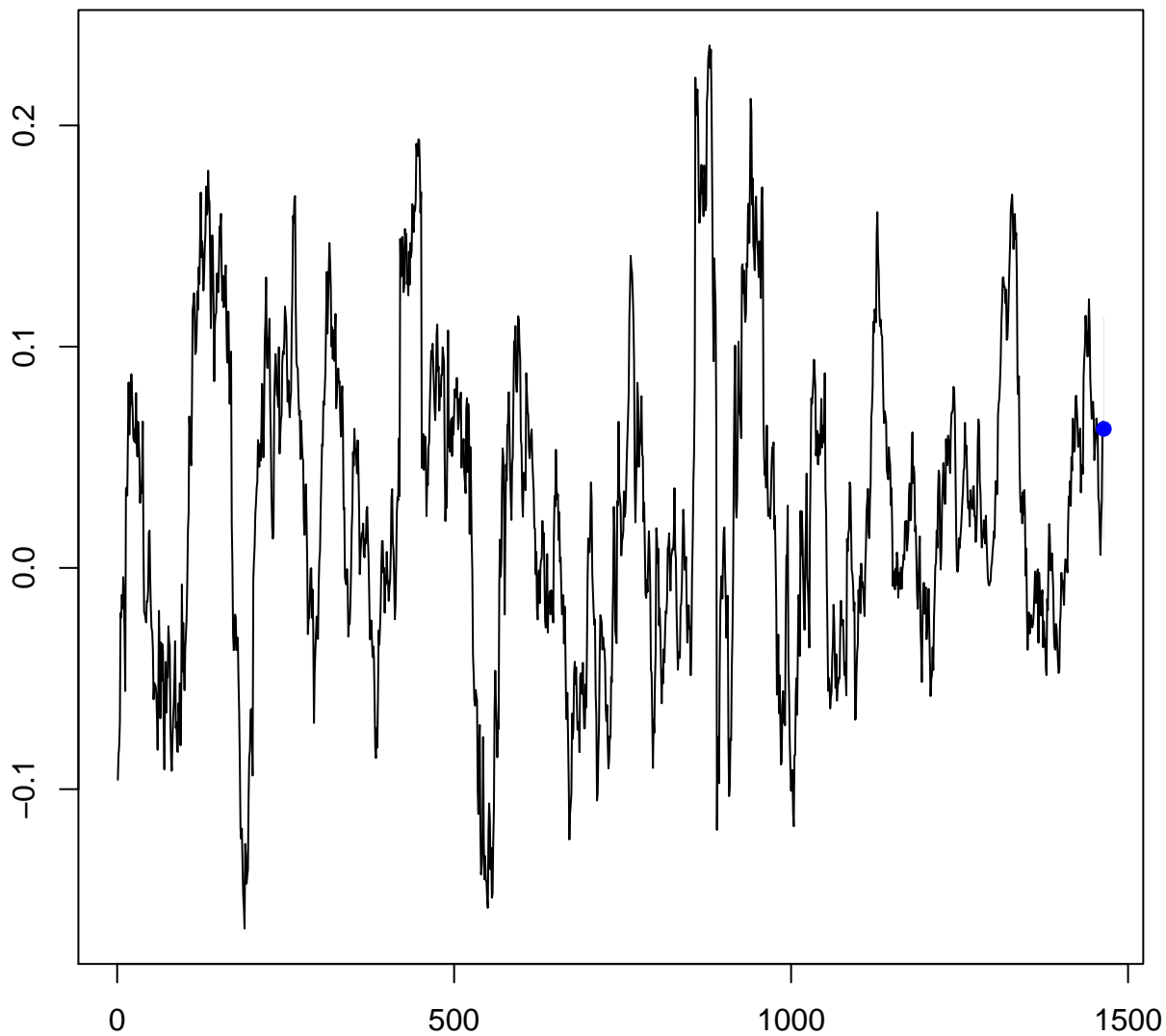
ARIMA Forecast



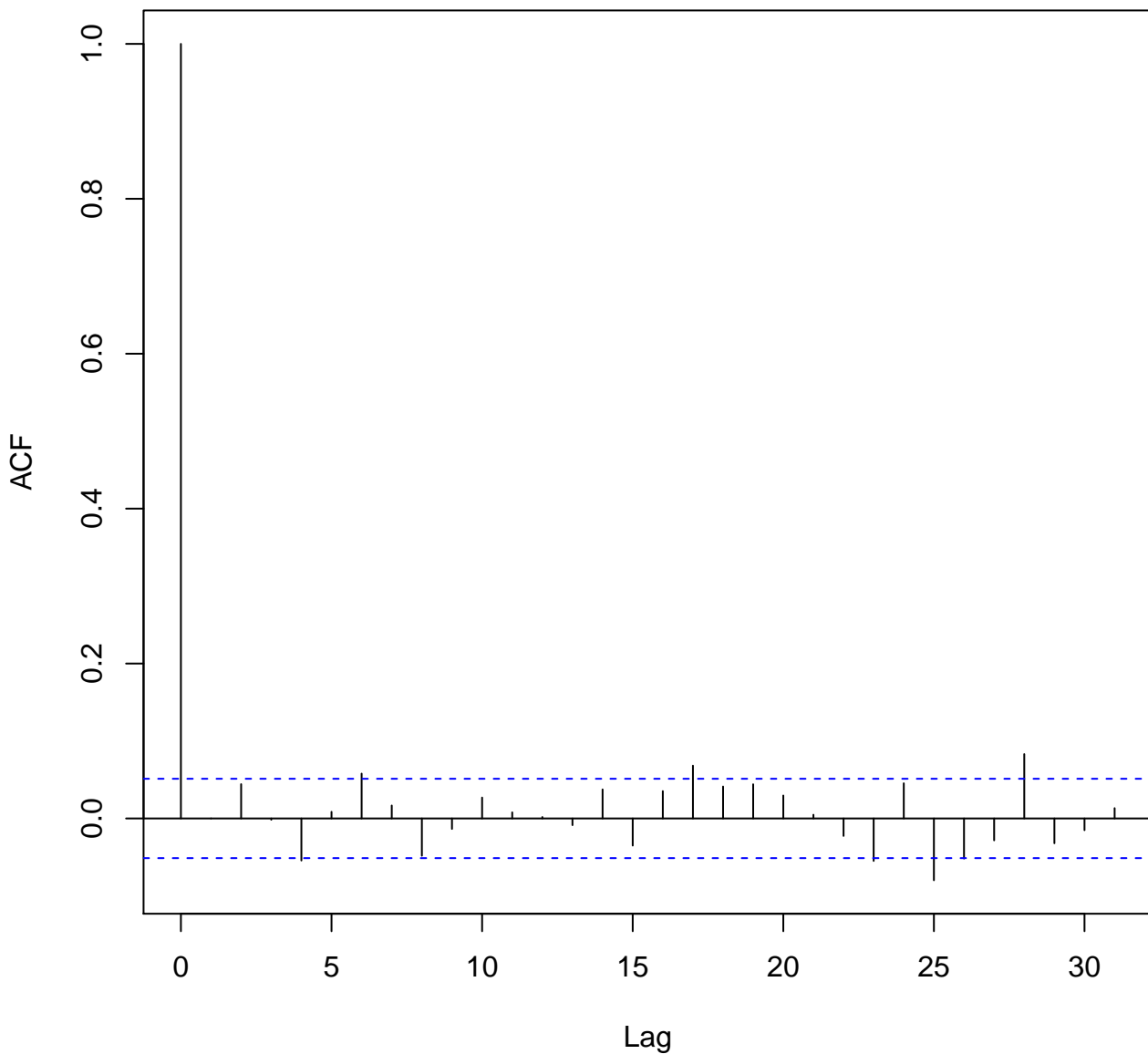
Residuals plot



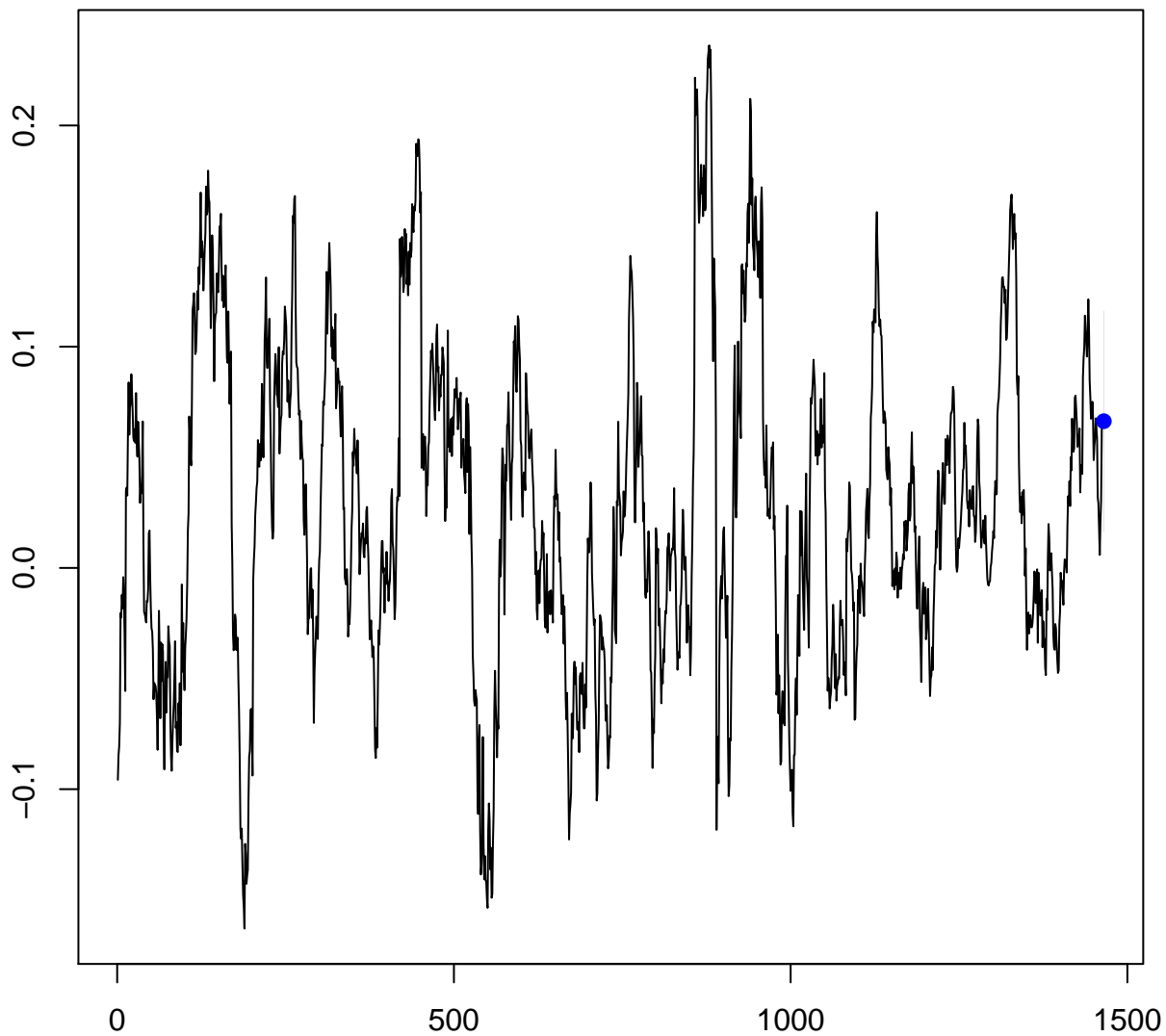
ARIMA Forecast



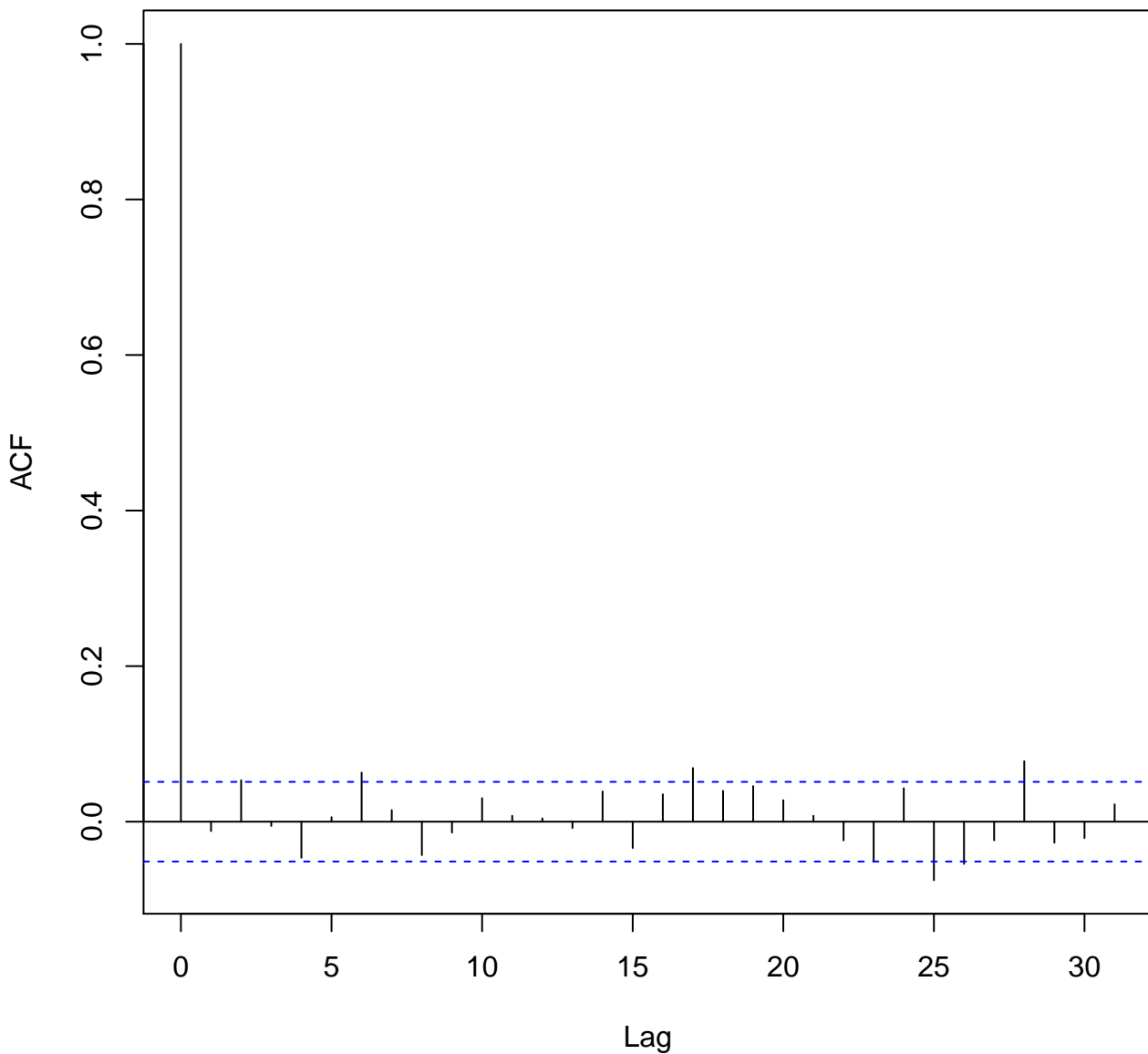
Residuals plot



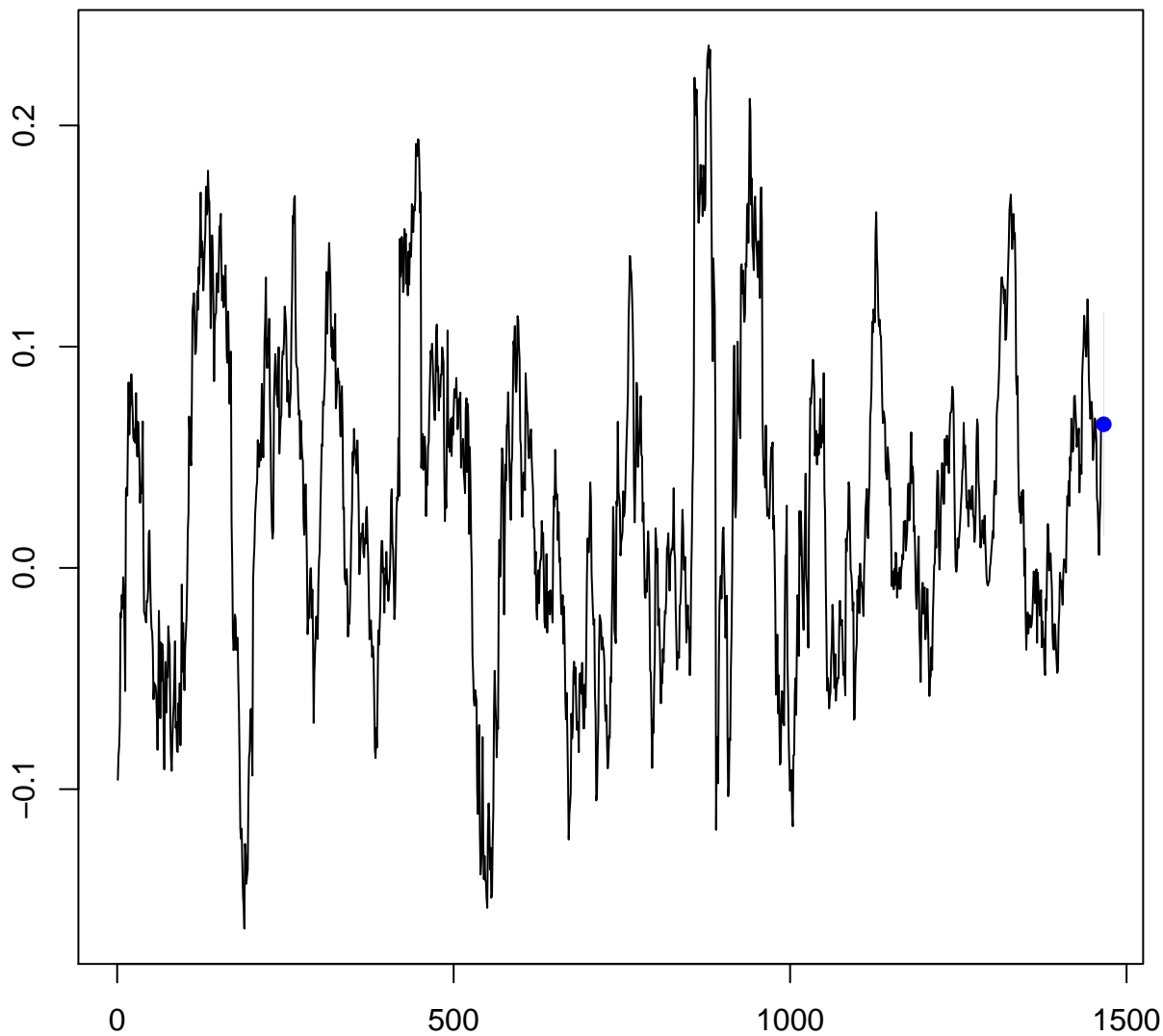
ARIMA Forecast



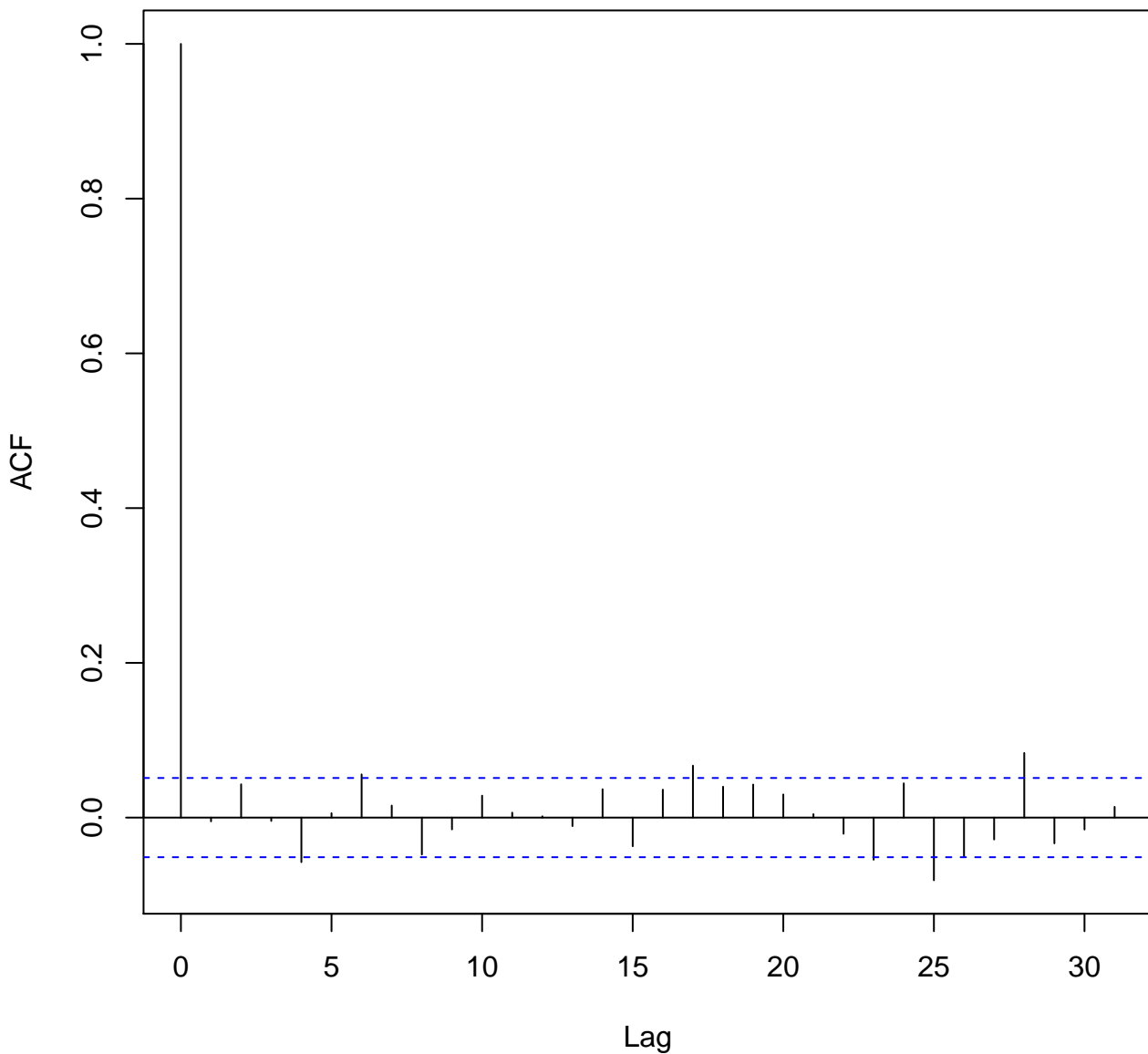
Residuals plot



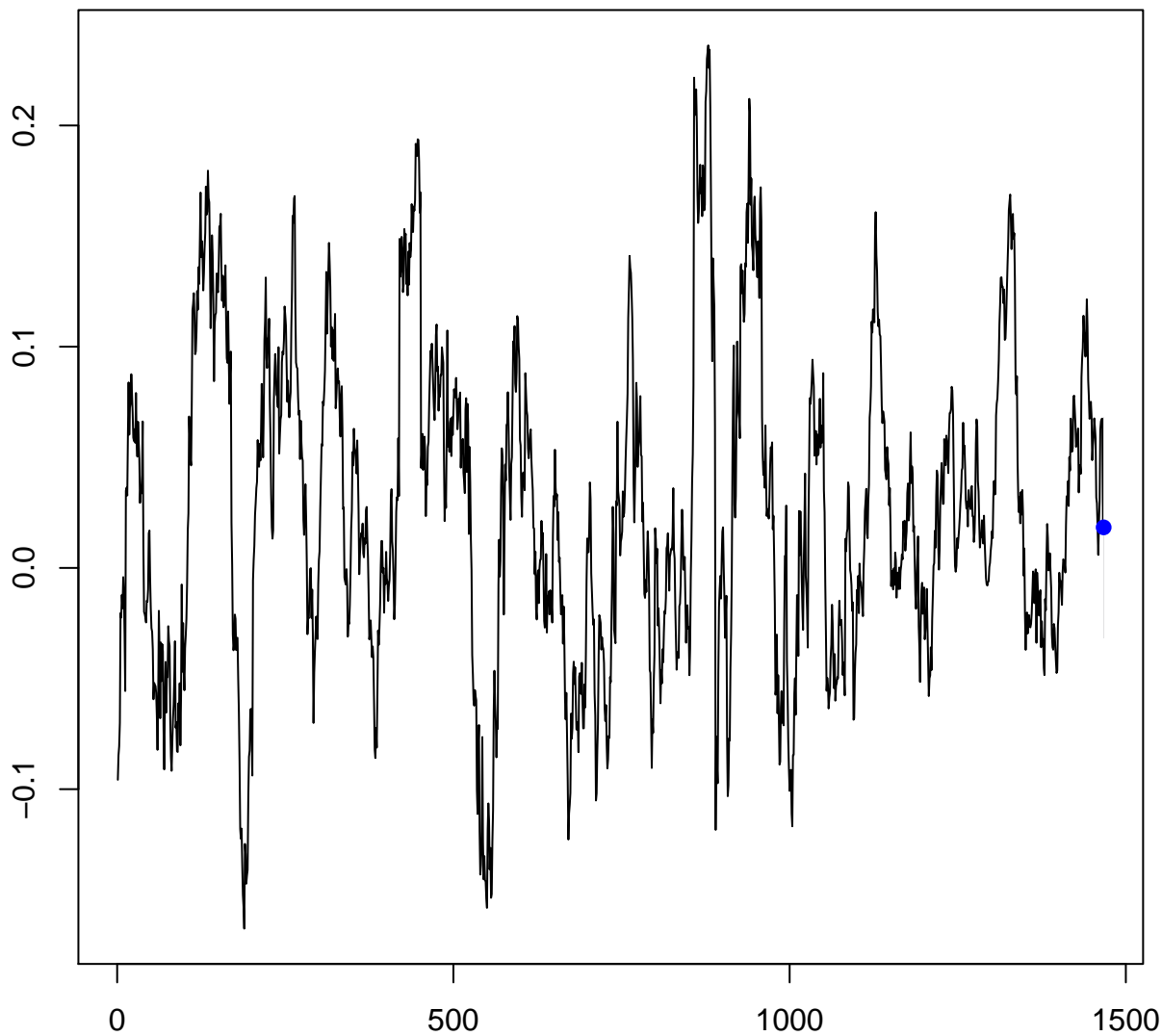
ARIMA Forecast



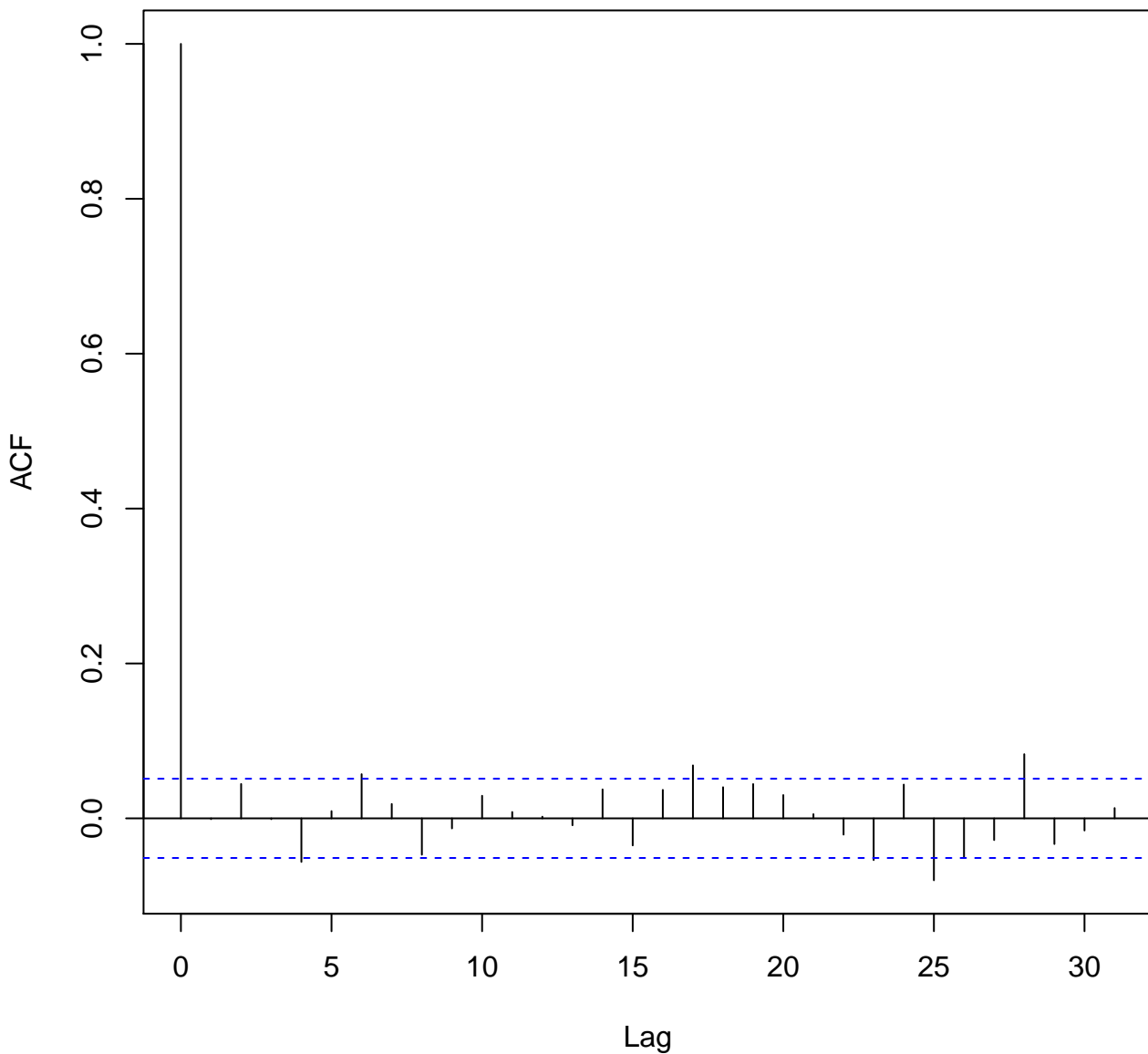
Residuals plot



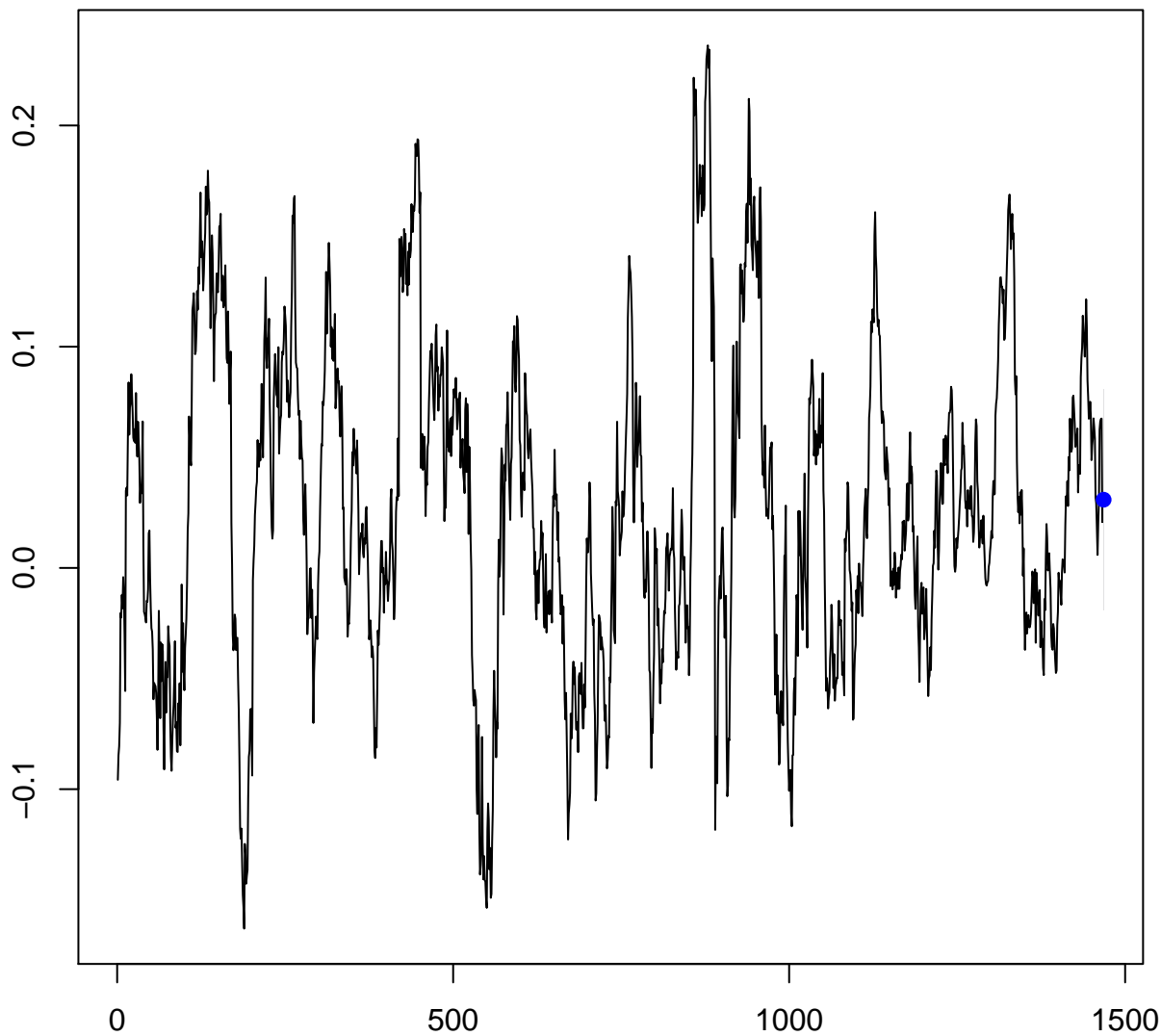
ARIMA Forecast



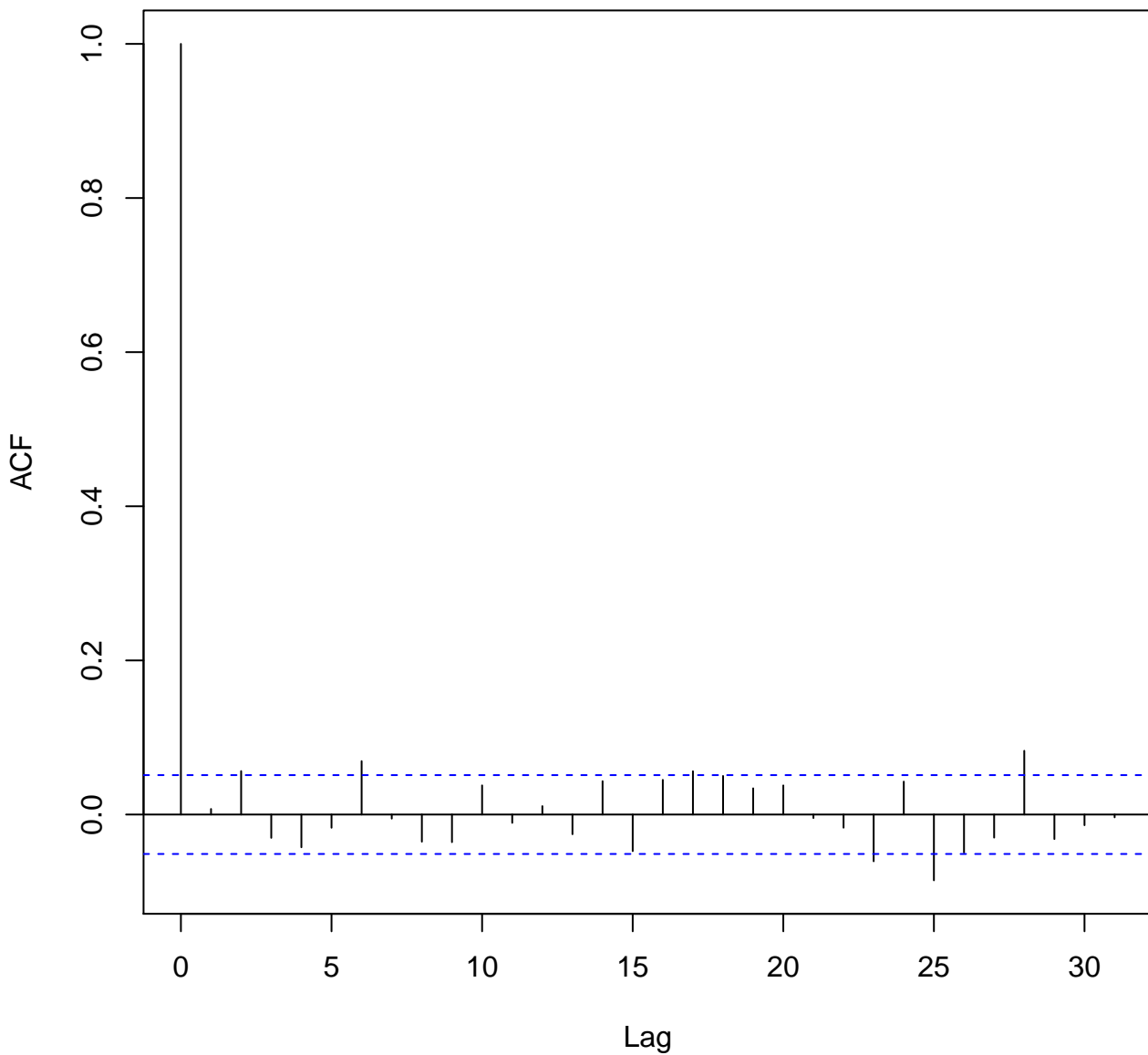
Residuals plot



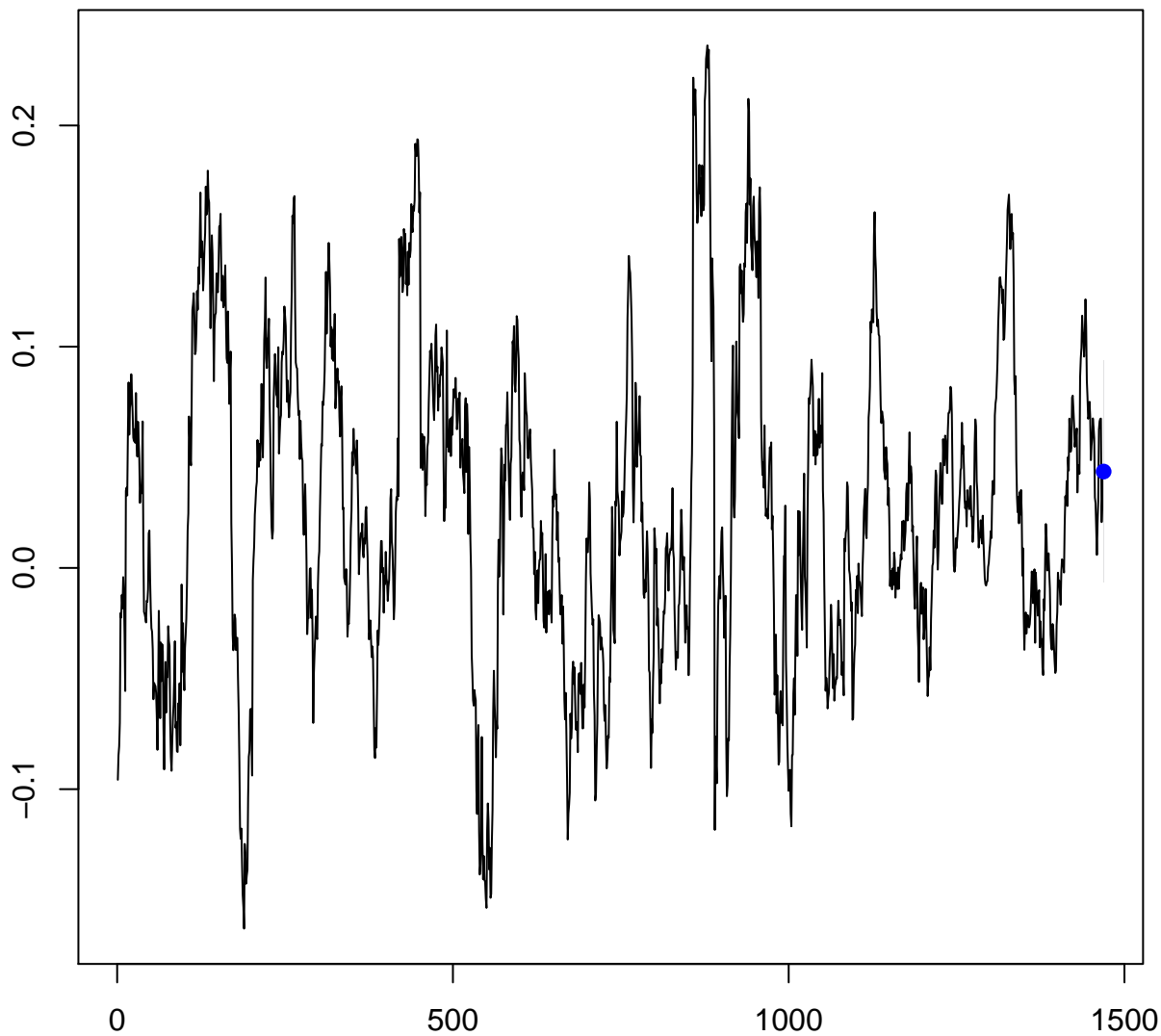
ARIMA Forecast



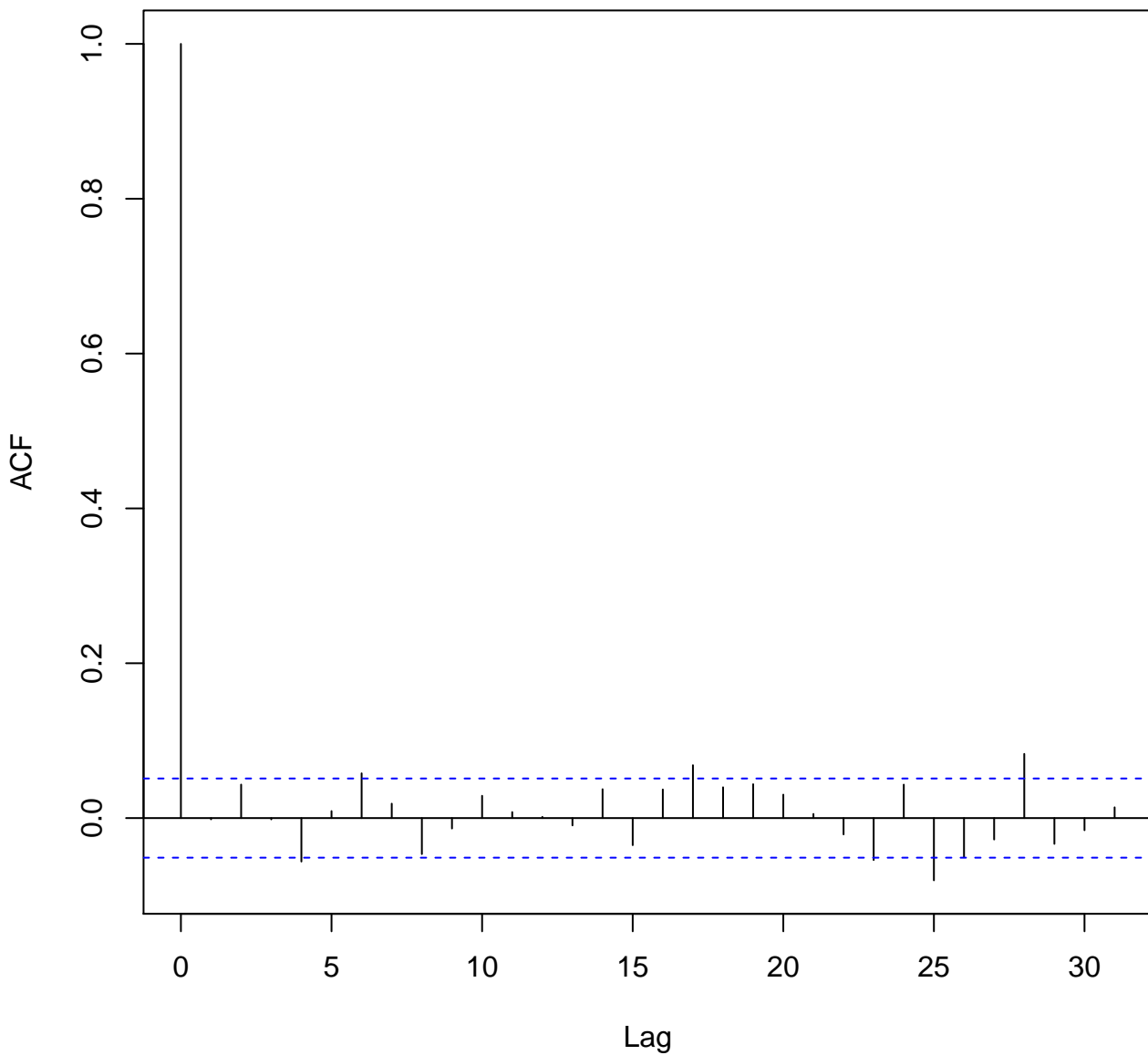
Residuals plot



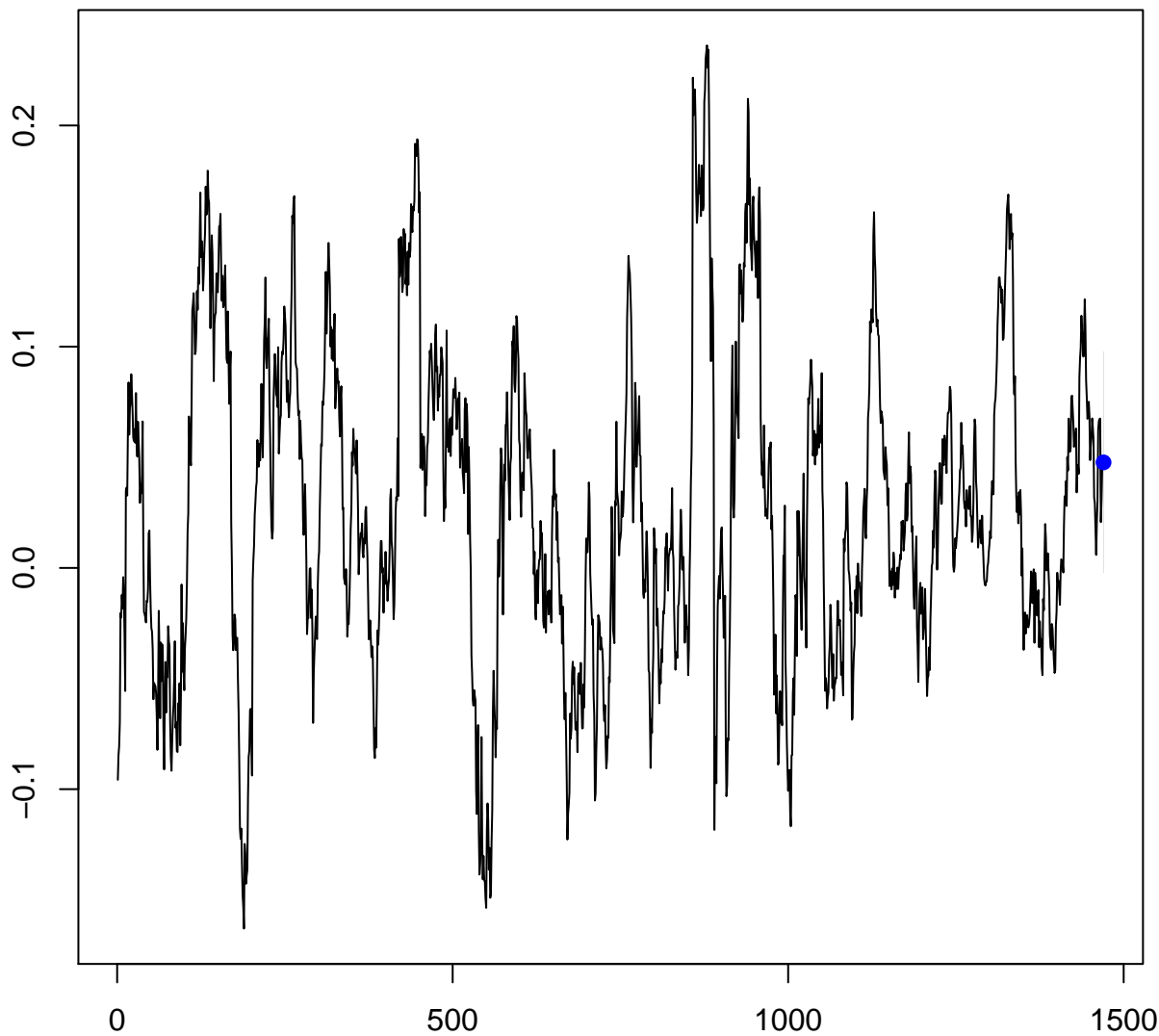
ARIMA Forecast



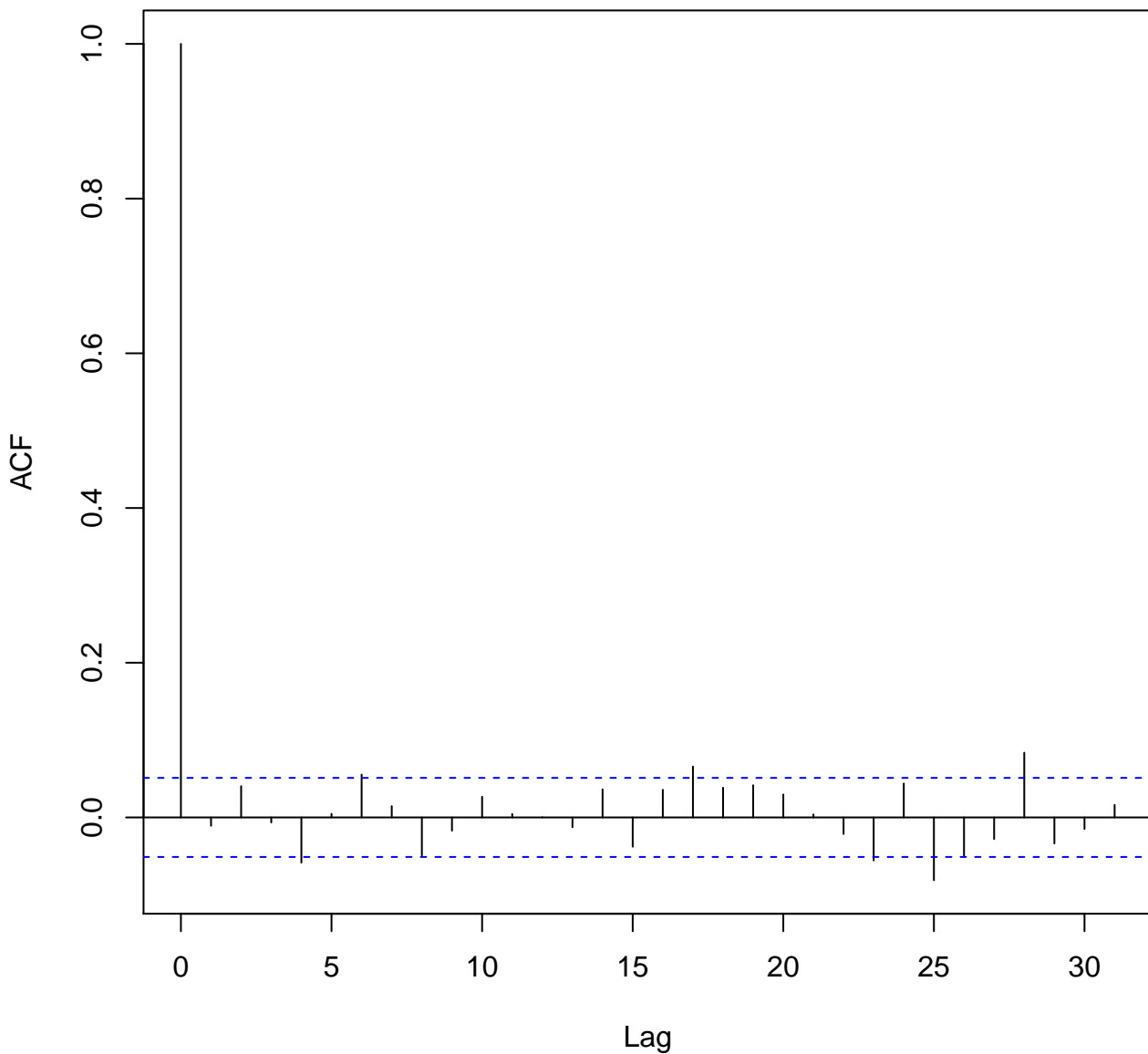
Residuals plot



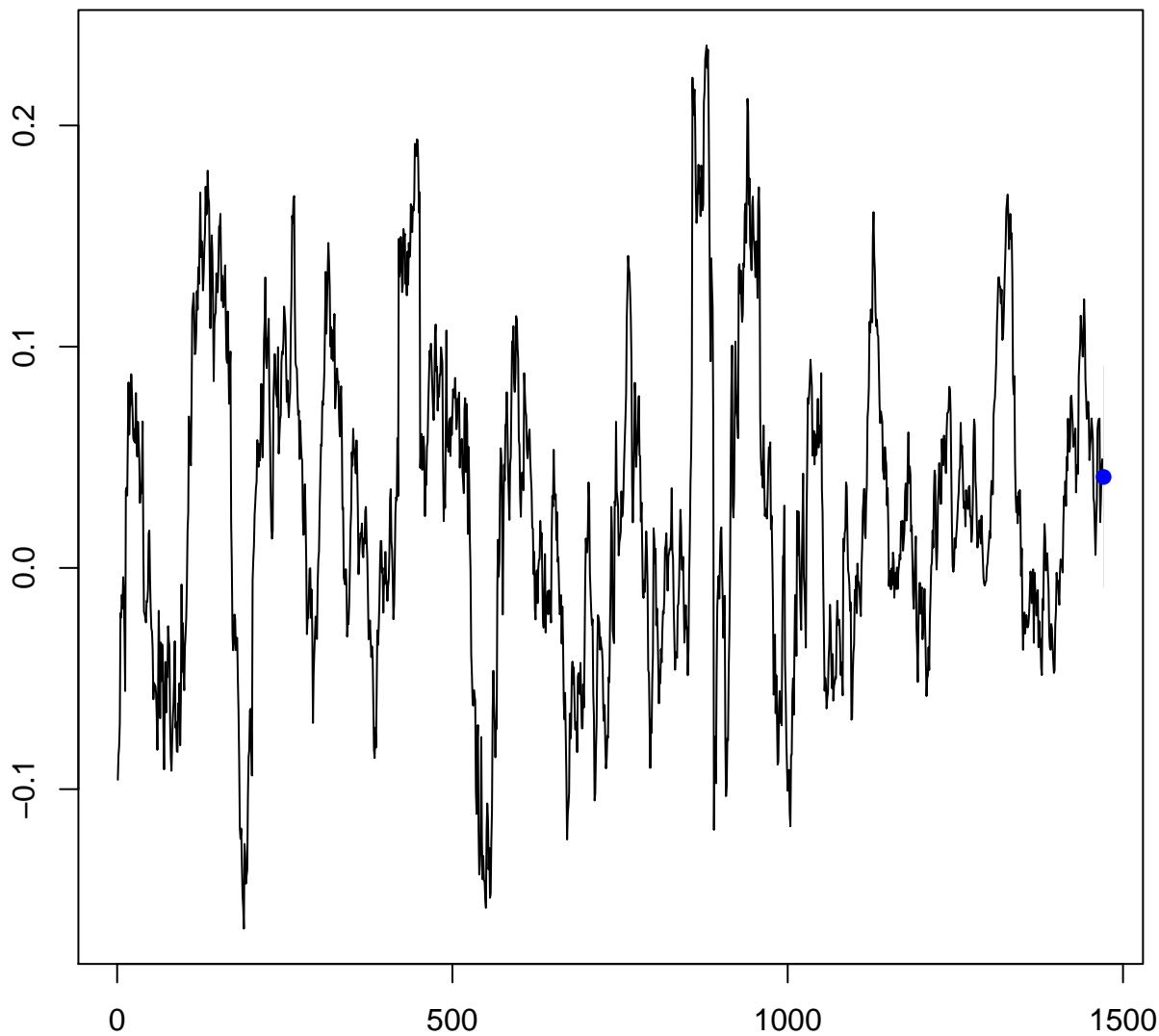
ARIMA Forecast



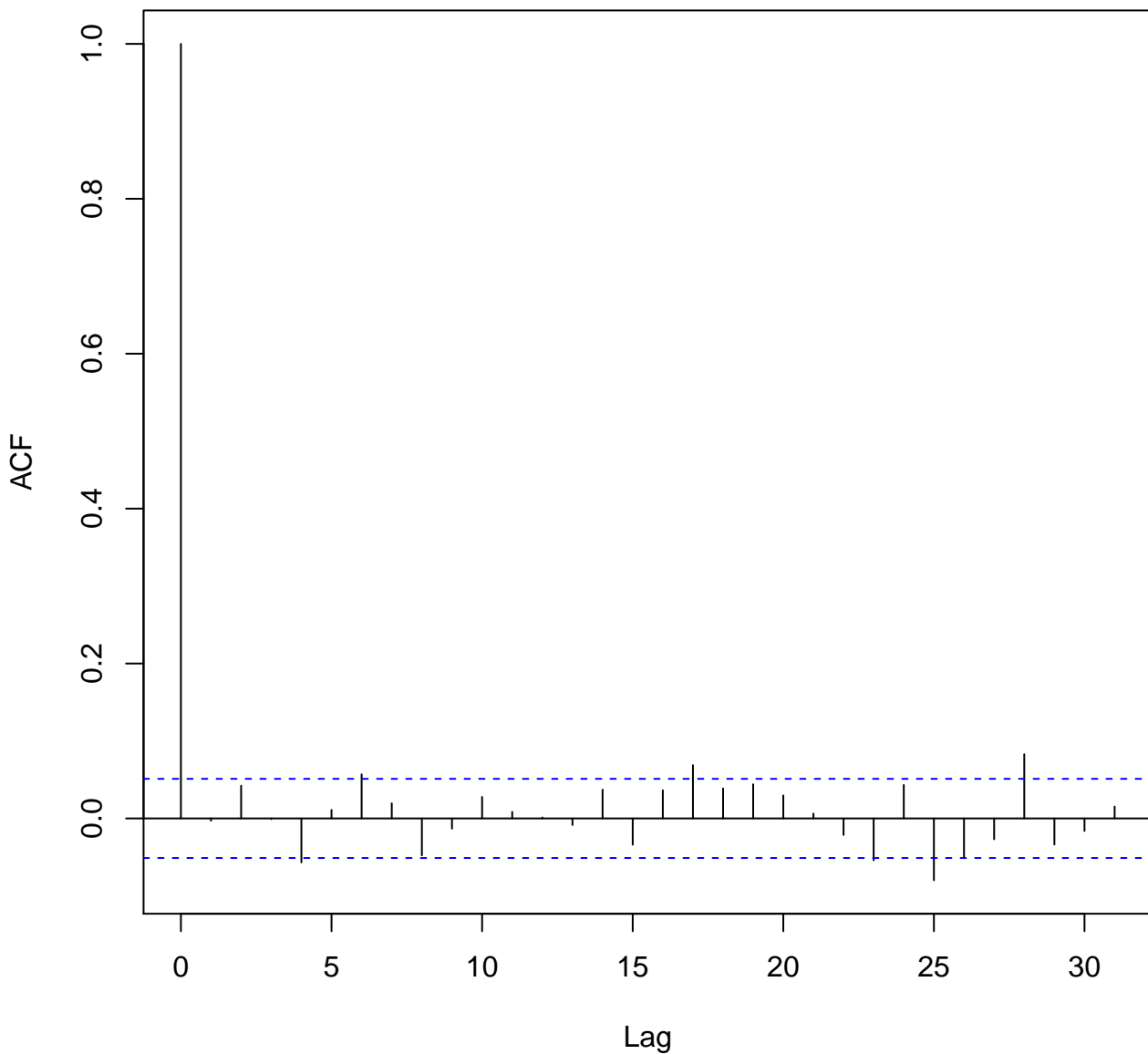
Residuals plot



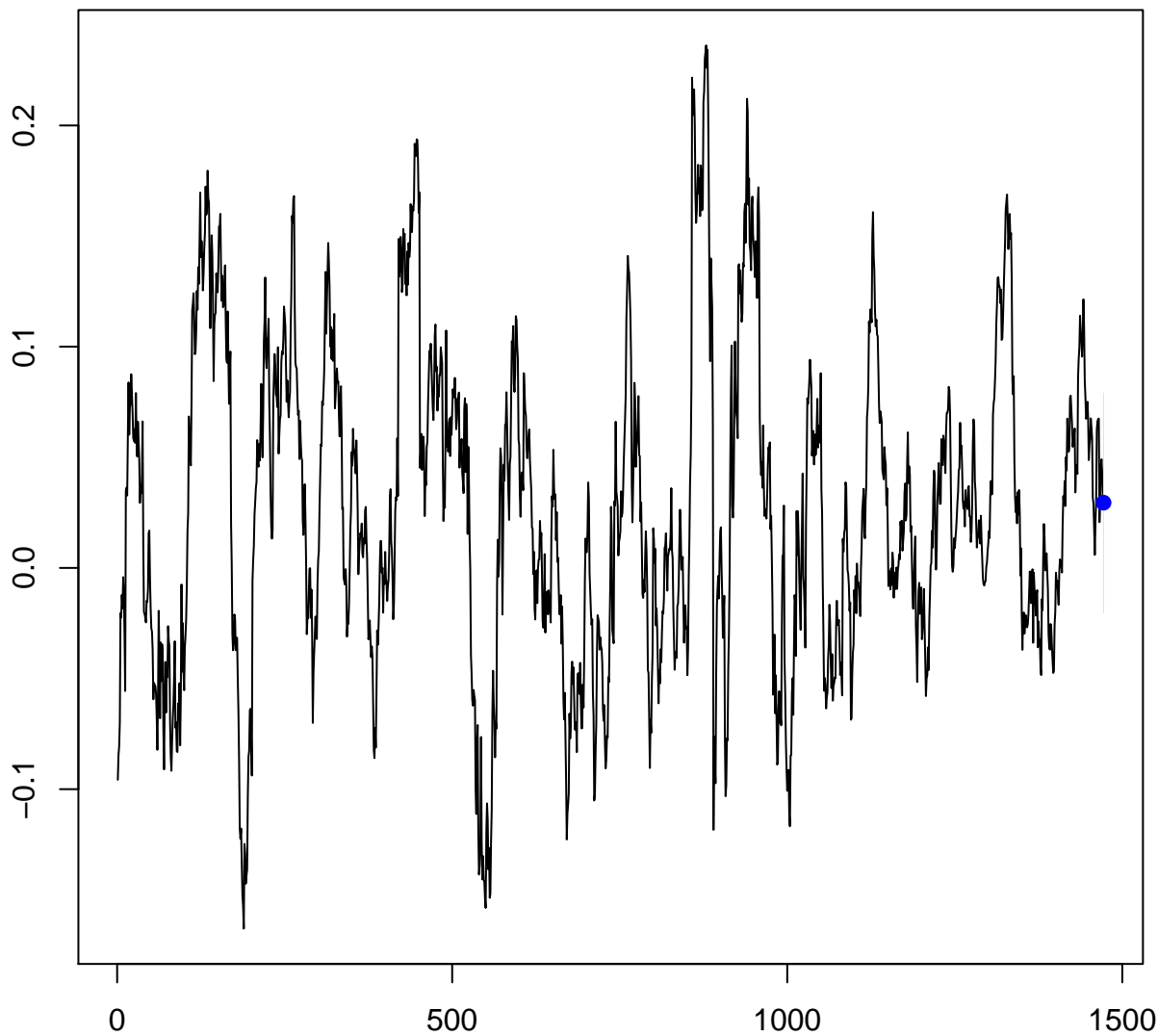
ARIMA Forecast



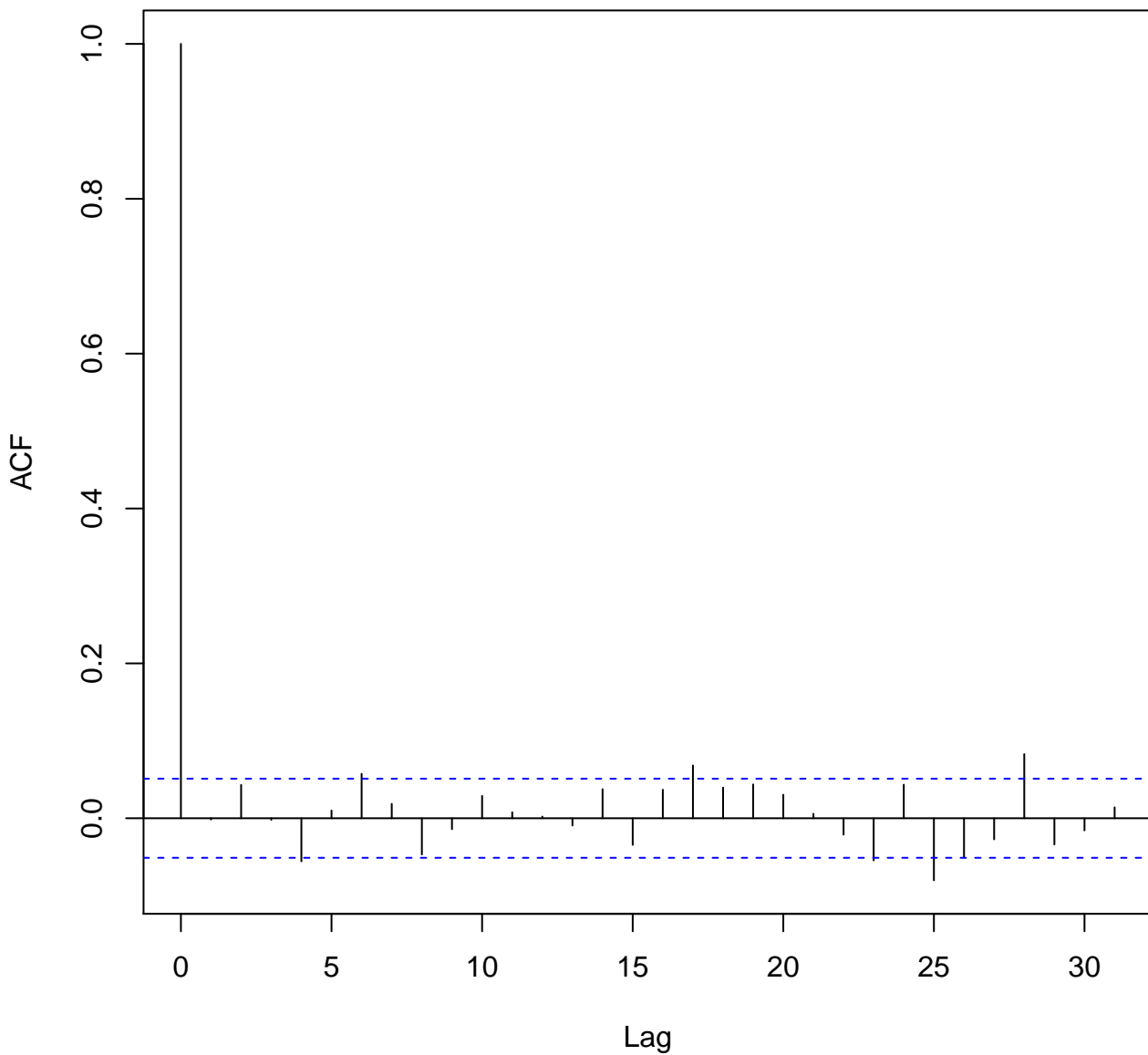
Residuals plot



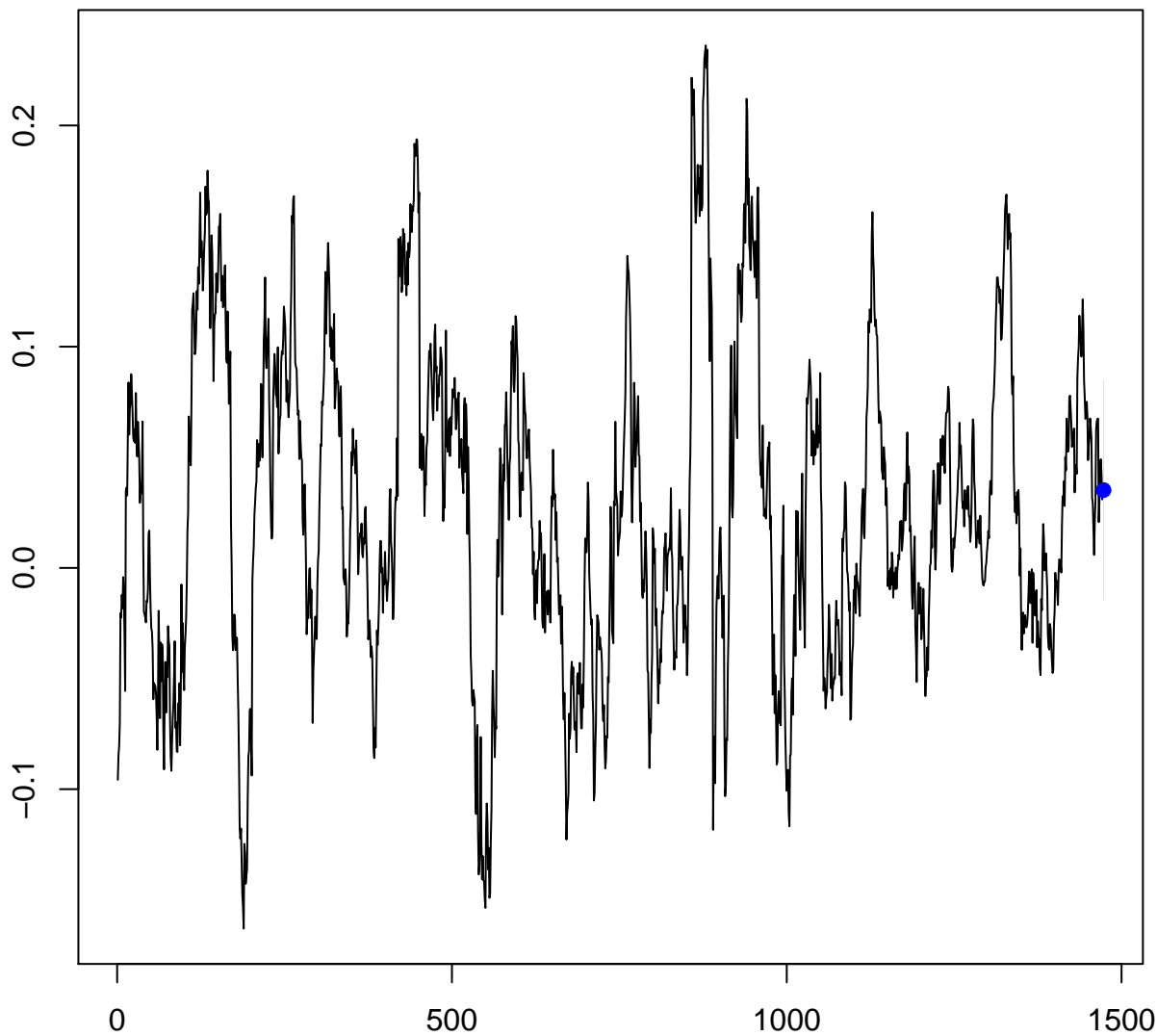
ARIMA Forecast



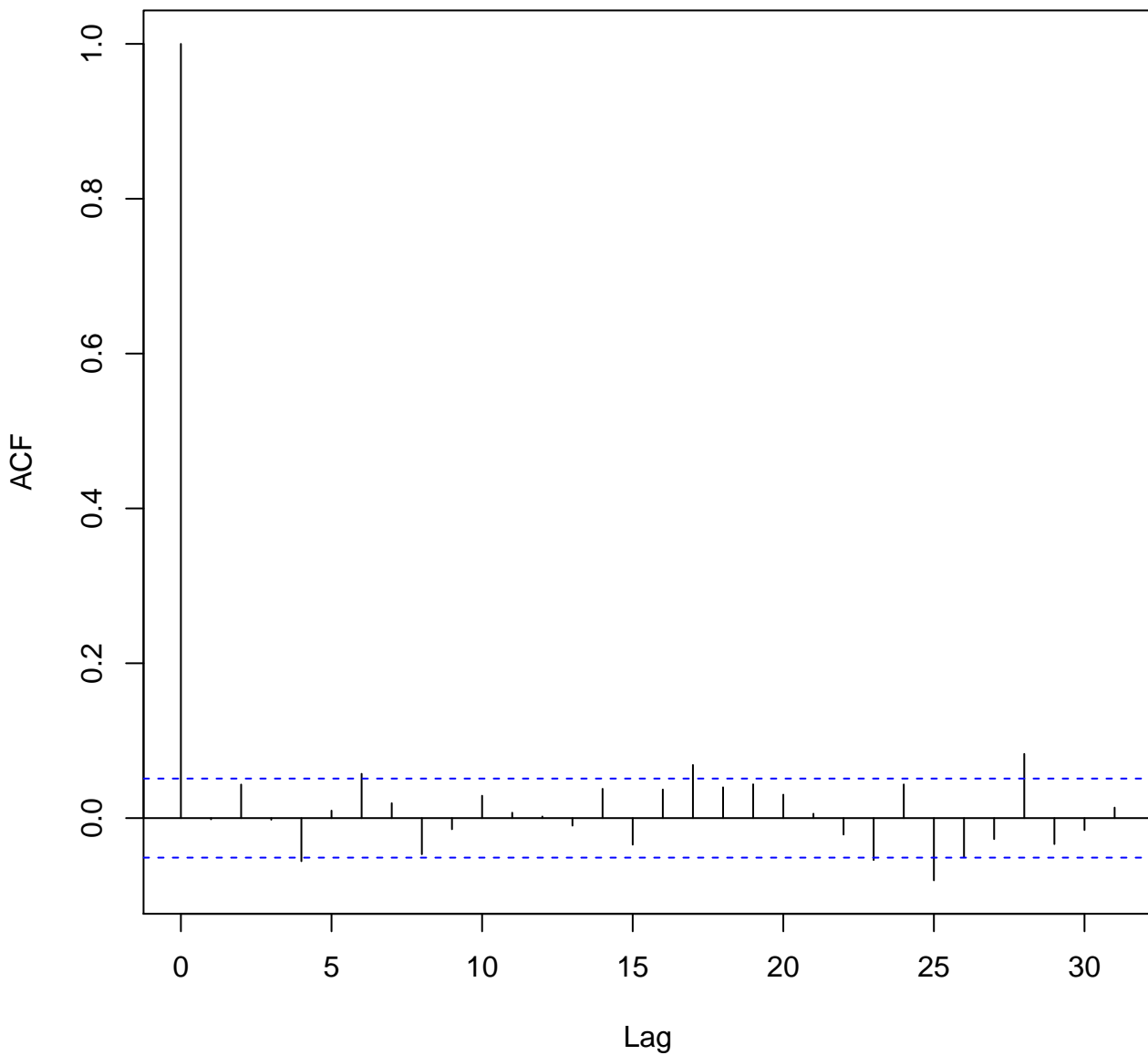
Residuals plot



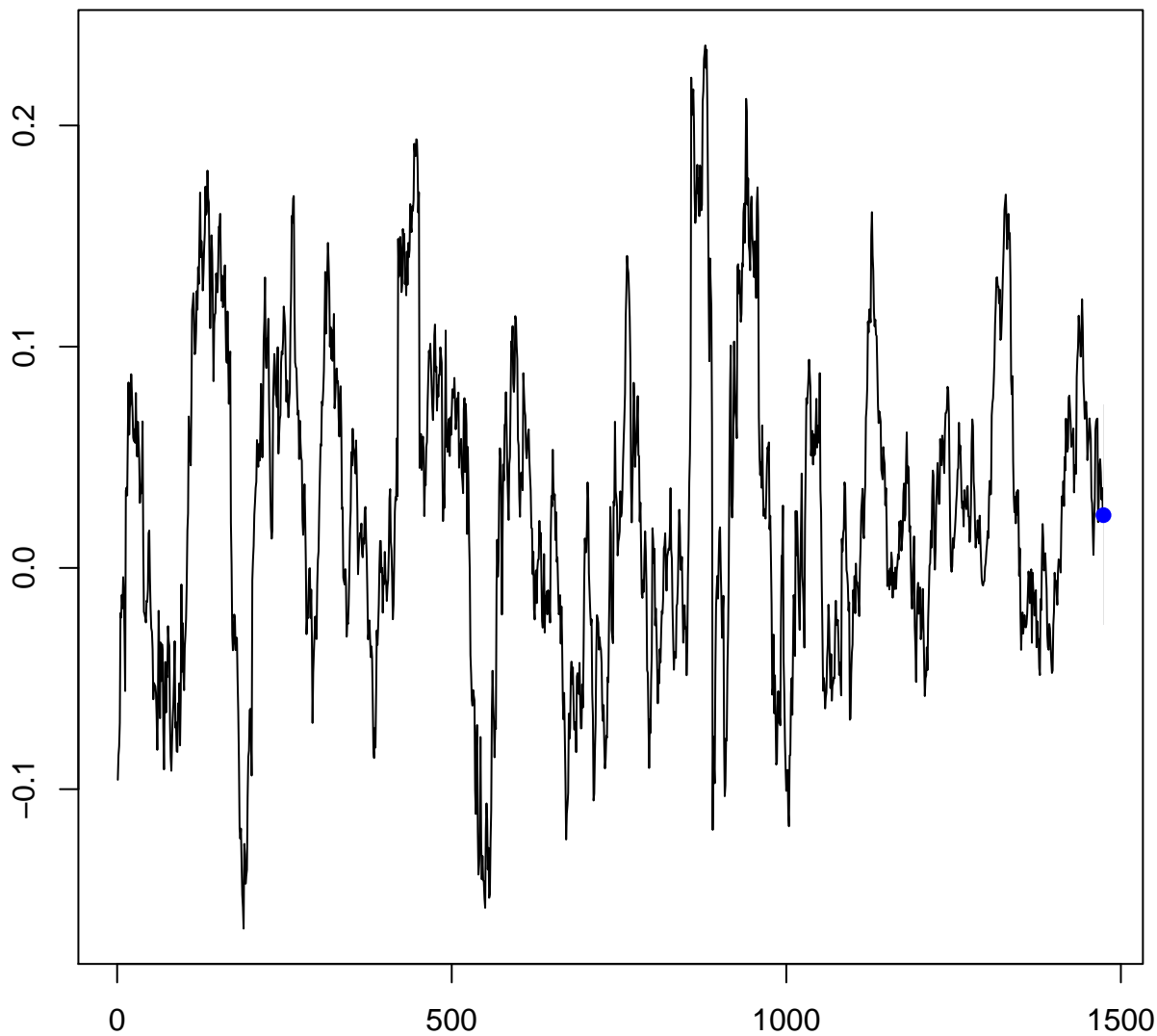
ARIMA Forecast



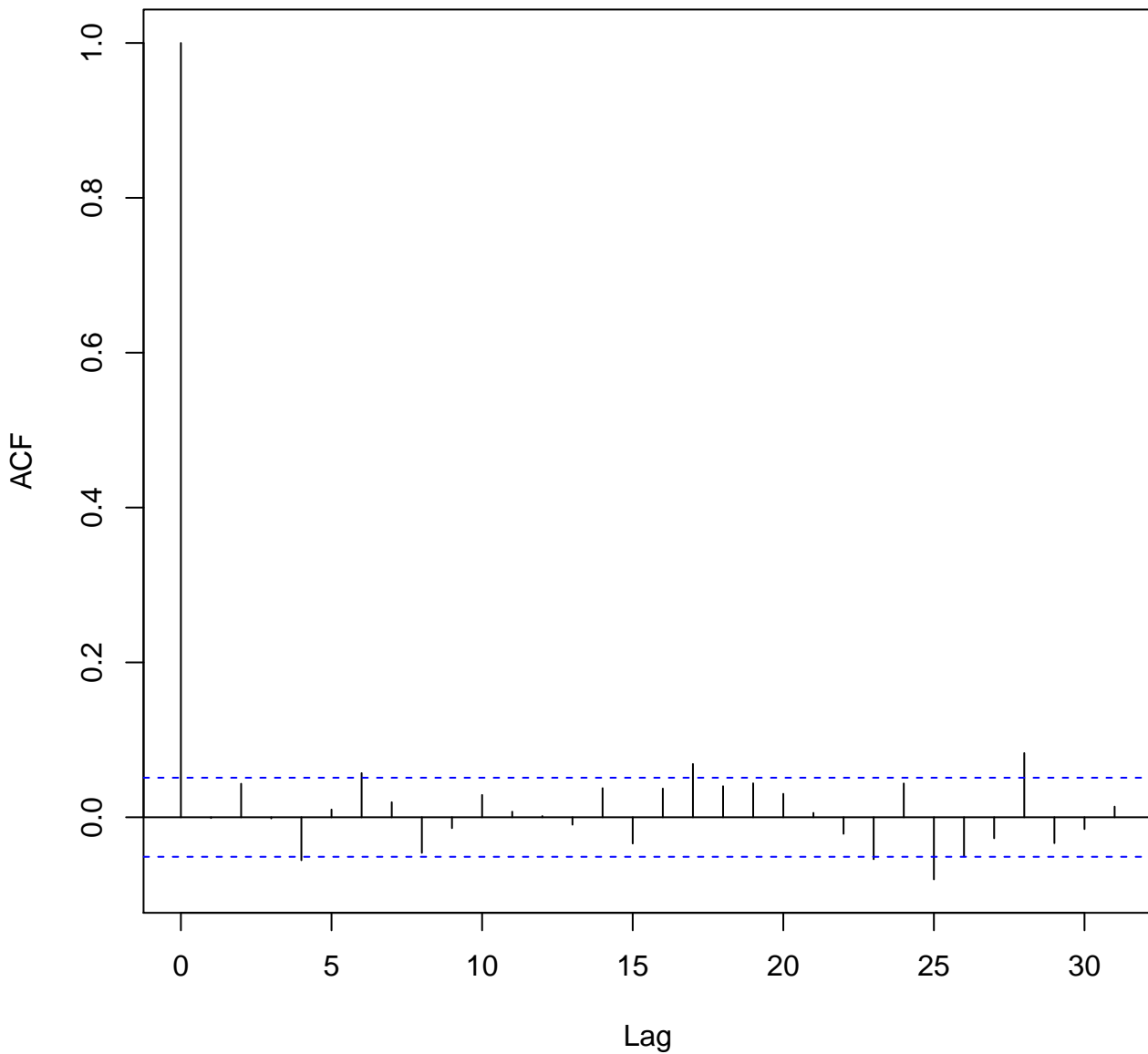
Residuals plot



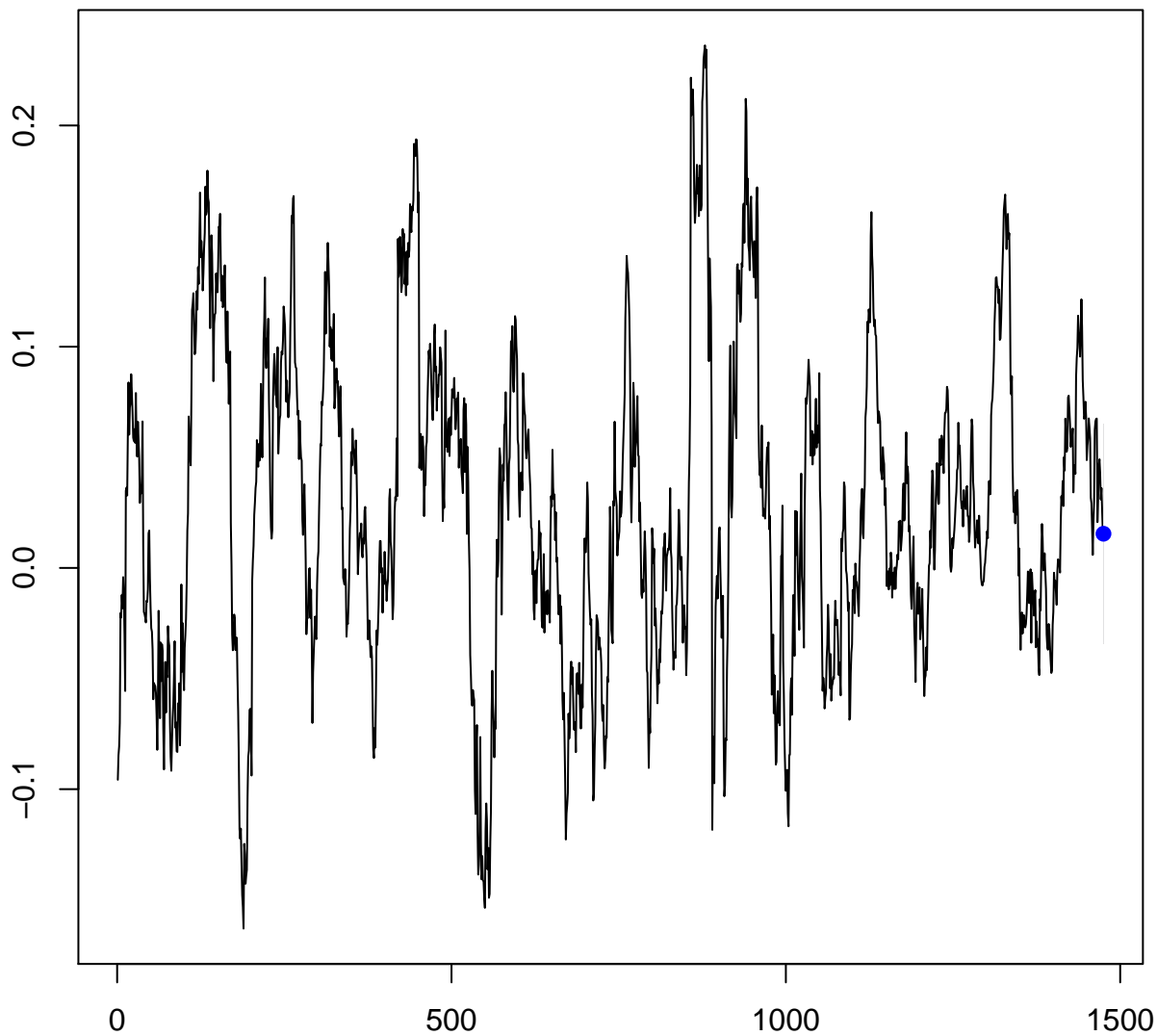
ARIMA Forecast



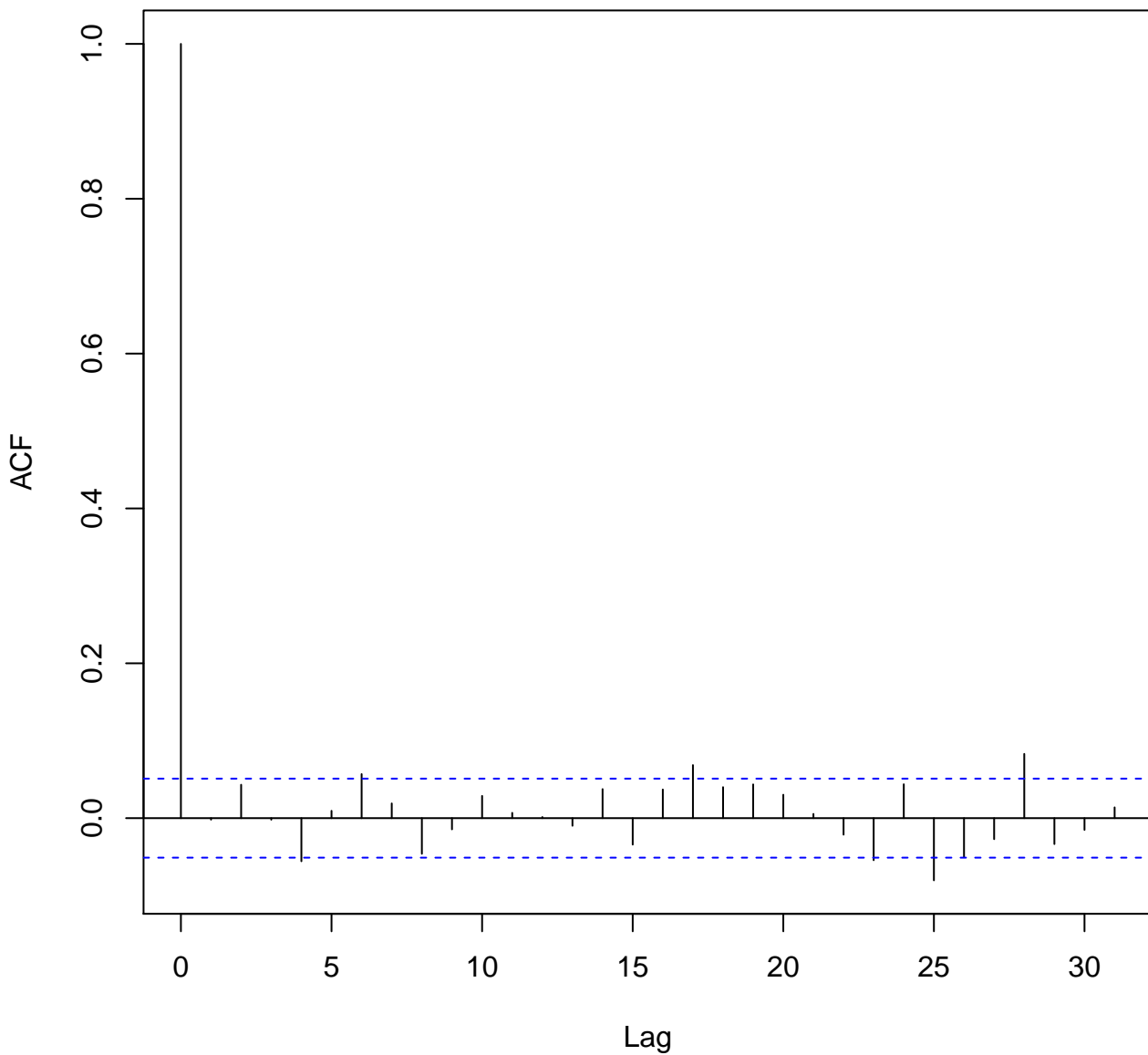
Residuals plot



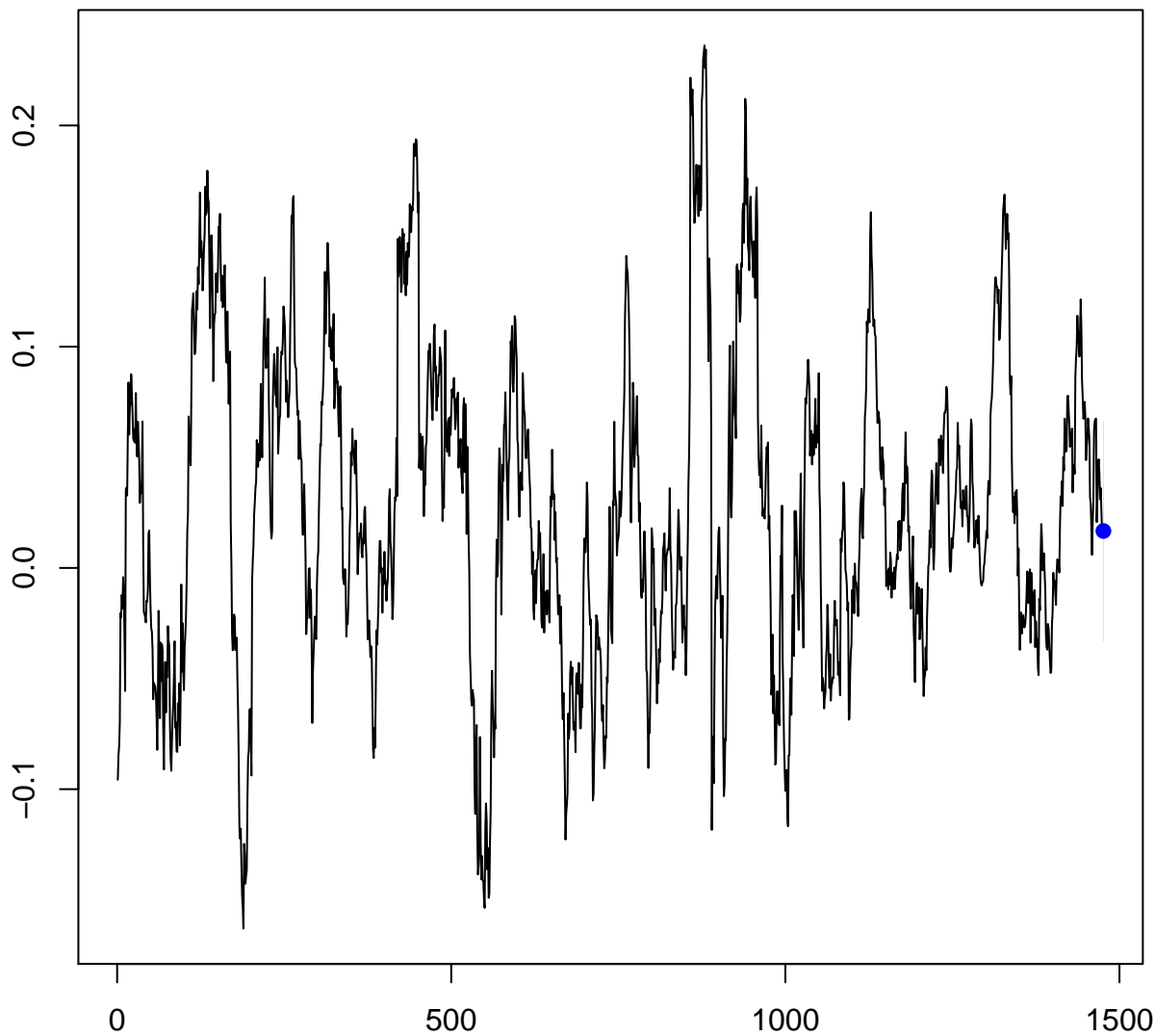
ARIMA Forecast



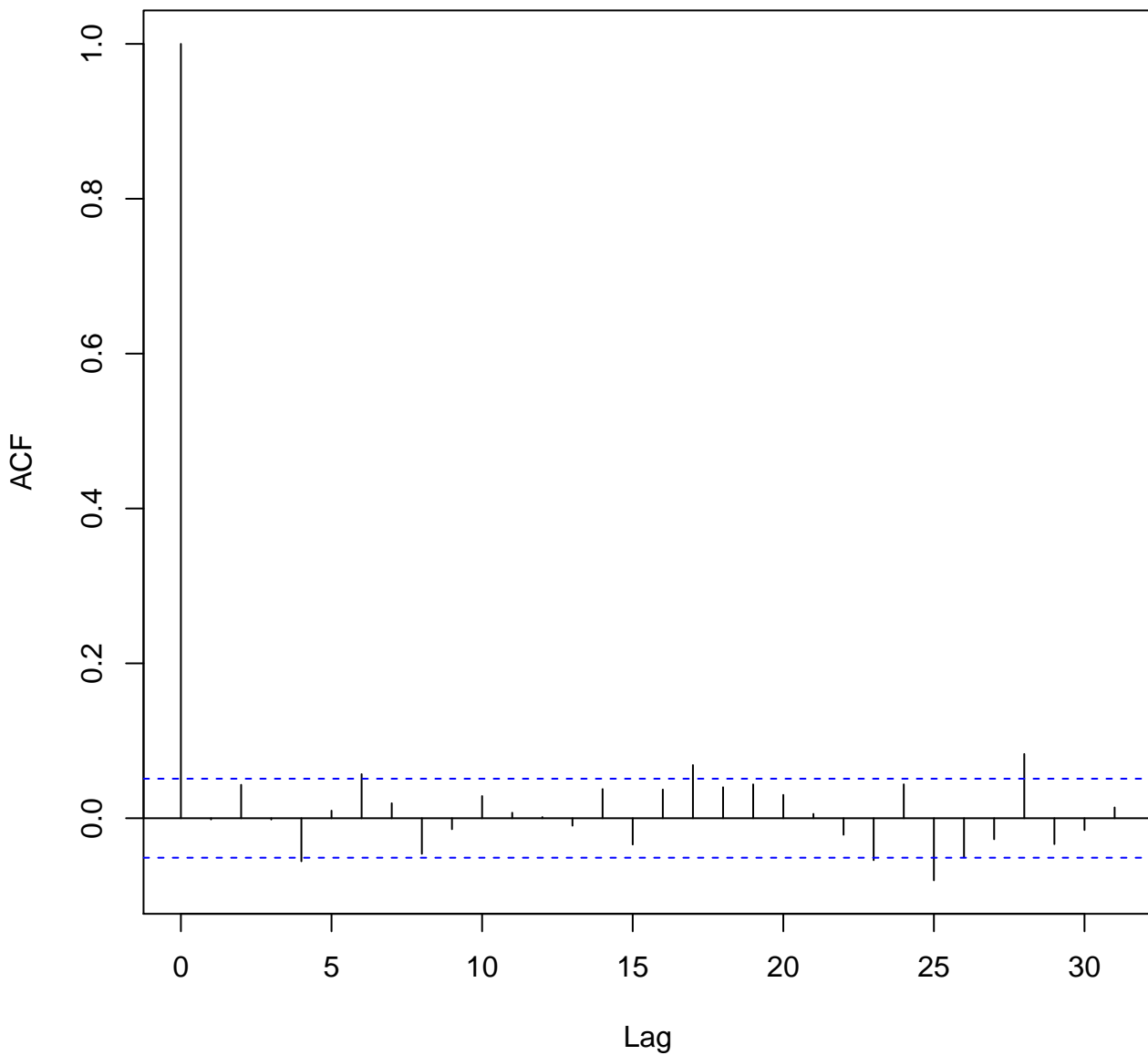
Residuals plot



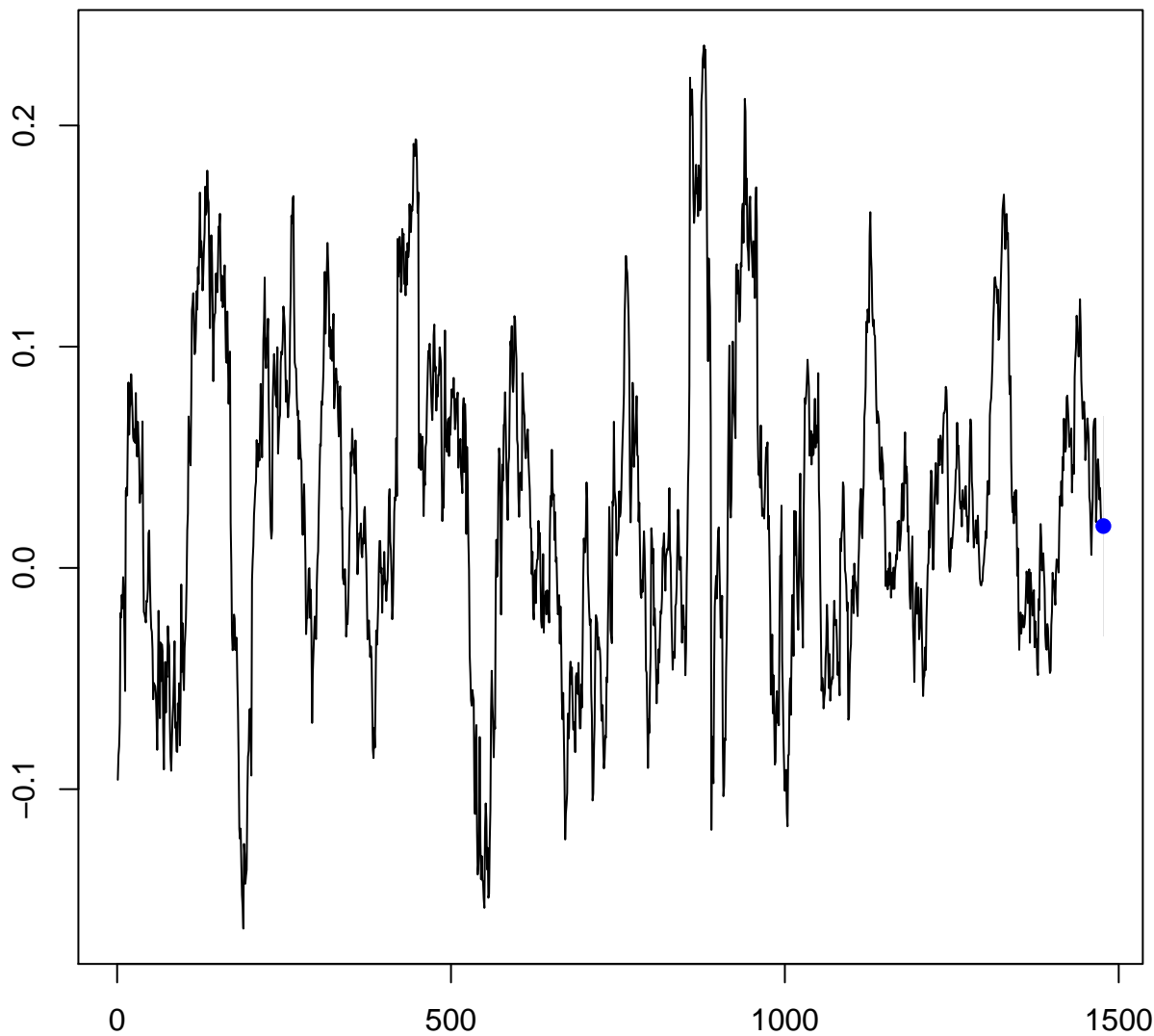
ARIMA Forecast



Residuals plot

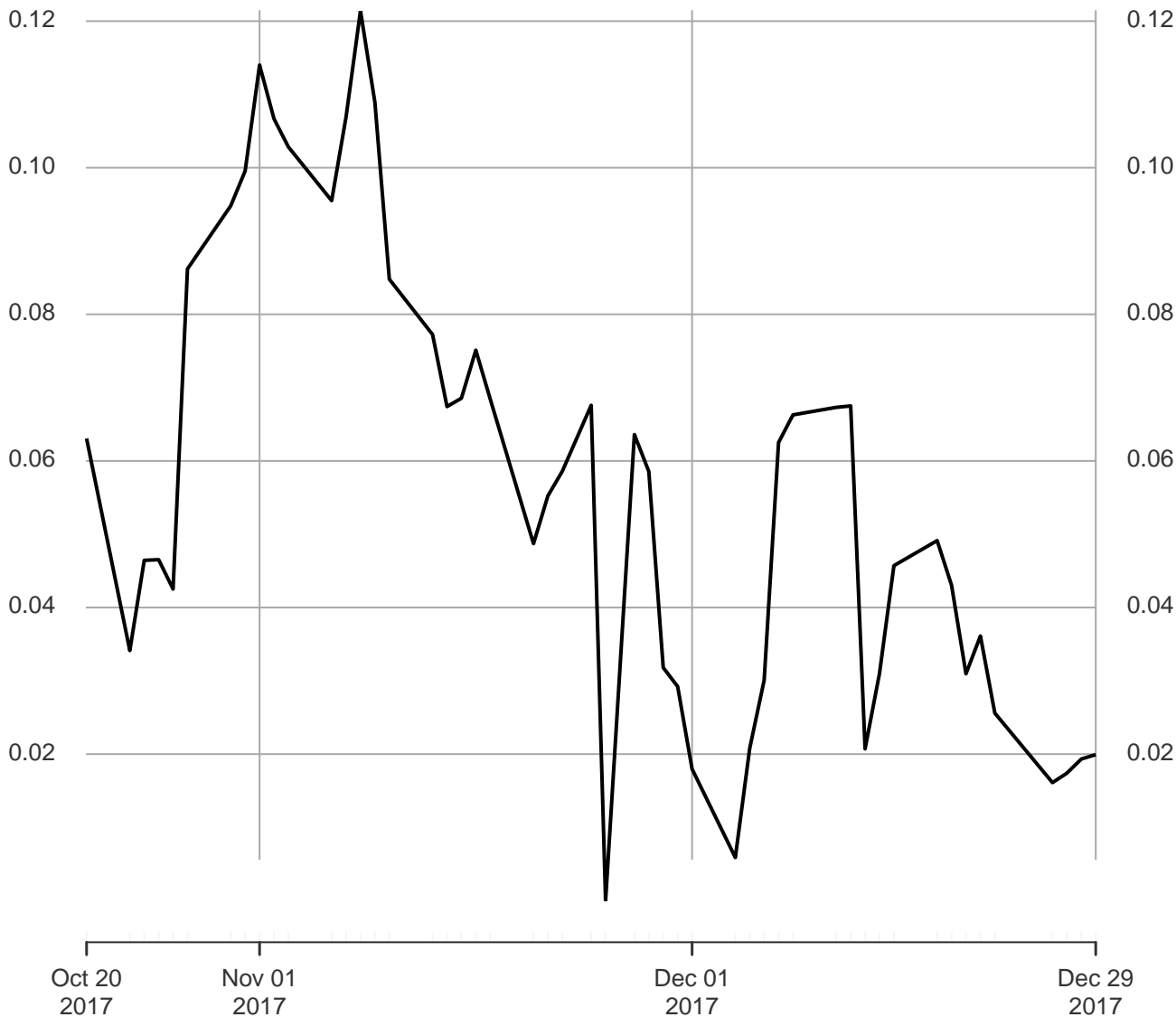


ARIMA Forecast



Actual Returns vs Forecasted Returns

2017-10-20 / 2017-12-29



Actual Returns vs Forecasted Returns

2017-10-20 / 2017-12-29

