



Contribute

Tools

[Print/export](#)

In other projects

Languages

Español

اردو

中文

114

 [Edit links](#)



From Wikipedia, the free encyclopedia

Contents [hide]




- History [edit]

- Anantapur, Chittoor, East Godavari, Guntur, Kadapa, Krishna, Kurnool, Nellore, Prakasam, Srikakulam, Visakhapatnam and West Godavari.
- Prakasam district was created out of parts of Guntur district, Nellore district and Kurnool district in 1970.
- Vizianagaram district was created out of parts of Visakhapatnam district and Srikakulam district in 1979.

On 26 January, 2022, the Y. S. Jagan Mohan Reddy government in Andhra Pradesh has proposed 13 new districts and notified under AP Districts Formation Act, Section 3(5).^[1]

Districts [\[edit \]](#)

Code ^[2] ♦	District ♦	Headquarters ♦	Largest city ♦	Revenue divisions ♦	Mandals ♦	Population ♦	Area (in sq.km) ♦	Density (per sq.km) ♦	Sex ratio ♦	Map ♦
SR	Srikakulam	Srikakulam	Srikakulam	2	30	21,91,471	4,592	477	1015/1000	
VZ	Vizianagaram	Vizianagaram	Vizianagaram	2	26	18,84,868	3,846	490	1016/1000	
VS	Visakhapatnam	Visakhapatnam	Visakhapatnam	2	10	18,13,000	928	1953	1006/1000	
EG	East Godavari	Rajahmundry	Rajahmundry	2	20	19,03,000	2,709	702	1005/1000	
WG	West Godavari	Bhimavaram	Bhimavaram	2	19	17,80,000	2,178	817	1004/1000	
KR	Krishna	Machilipatnam	Machilipatnam	2	25	17,35,000	3,775	459	992/1000	
GU	Guntur	Guntur	Guntur	2	18	20,91,000	2,443	855	1003/1000	
PR	Prakasam	Ongole	Ongole	3	38	22,38,000	14,322	156	981/1000	
NE	Nellore	Nellore	Nellore	3	35	23,37,000	9,141	255	986/1000	
KU	Kurnool	Kurnool	Kurnool	2	28	23,66,000	8,507	274	988/1000	

AN	Anantapur	Anantapur	Anantapur	3	34	23,59,000	11,315	208	977/1000	
CU	Kadapa	Kadapa	Kadapa	3	34	19,90,000	10,723	185	985/1000	
CH	Chittoor	Chittoor	Chittoor	2	33	19,85,000	7,210	275	985/1000	

Source: Andhra Pradesh State Portal^[3]

Proposed districts [edit]

Source:^[4]

District	Headquarters	Largest city	Revenue divisions ^{[citation needed]}	Mandals	Population	Area (in sq.km)	Density (per sq.km)
Manyam	Parvathipuram	Parvathipuram	2	4	9,72,000	3,935	247.01
Alluri Sitarama Raju	Paderu	Paderu	2	3	9,54,000	12,251	77.87
Anakapalli	Anakapalli	Anakapalli	2	7	18,73,000	4,412	424.52
Kakinada	Kakinada	Kakinada	2	7	19,37,000	2,605	743.6
Konaseema	Amalapuram	Amalapuram	2	6	18,73,000	2,615	716.3
Eluru	Eluru	Eluru	3	7	20,03,000	6,413	312.33
NTR	Vijayawada	Vijayawada	3	7	22,18,000	3,316	668.88
Bapatla	Bapatla	Chirala	2	6	15,87,000	3,829	414.47
Palnadu	Narasaraopeta	Narasaraopeta	2	7	20,42,000	7,298	279.80
Nandyal	Nandyal	Nandyal	3	6	16,87,000	9,155	184.27
Sri Satyasai	Puttaparthi	Hindupur	3	6	17,22,000	7,771	221.59
Annamaya	Rayachoti	Madanapalle	3	6	17,68,000	8,459	209.01
Sri Balaji	Tirupati	Tirupati	3	7	22,18,000	9,176	241.72

See also [edit]

- List of districts in India
- List of districts of Telangana

External links [edit]

References [edit]

- ↑ ***a*** ***b*** Raghavendra, V. (26 January 2022). "With creation of 13 new districts, AP now has 26 districts". *The Hindu*. ISSN 0971-751X. Archived from the original on 26 January 2022. Retrieved 26 January 2022.
- ↑ "NIC Policy on format of e-mail Address" (PDF). *www.mail.nic.in*. 11 September 2008. Archived from the original (PDF) on 11 September 2008. Retrieved 15 February 2021.
- ↑ "Population of AP districts(2011)". *ap.gov.in*. p. 14. Archived from the original (PDF) on 22 October 2020. Retrieved 13 March 2021.
- ↑ "Government at doorstep: Andhra Pradesh to have 26 new districts". *Deccan Chronicle*. 26 January 2022. Retrieved 8 March 2022.



 V ⋅ T ⋅ E	 State of Andhra Pradesh [show]
 V ⋅ T ⋅ E	 Districts of states and union territories of India [show]
<div> <div></div> <div>Categories: Andhra Pradesh-related lists Lists of districts in India Districts of Andhra Pradesh</div></div>	

This page was last edited on 12 March 2022, at 07:11 (UTC).

Text is available under the Creative Commons Attribution-ShareAlike License 3.0; additional terms may apply. By using this site, you agree to the Terms of Use and Privacy Policy. Wikipedia® is a registered trademark of the Wikimedia Foundation, Inc., a non-profit organization.

Privacy policy About Wikipedia Disclaimers Contact Wikipedia Mobile view Developers Statistics Cookie statement

