

Grey Pilgram Page

Shodan Webcams

port: 3389, 80

Shodan Search

Search Keys

By Port: "port: number number"

By Organization: Company Name

By network CIDR: net: 0.0.0.0/0

Chain multiple separated by spaces: net: 8.9.9.0/24 port: 80 443 org: Microsoft/li>

40.121.209.2Microsoft Corporation-78.156638.707799999999999

120.27.223.233Aliyun Computing Co.113.7266000000000234.772500000000001

176.12.31.79A1 Bulgaria23.3166999999999742.6833

47.92.105.79Aliyun Computing Co.113.7266000000000234.772500000000001

211.149.163.39China Network Information Center113.7266000000000234.772500000000001

122.114.11.34ZhengZhou GIANT Computer Network Technology

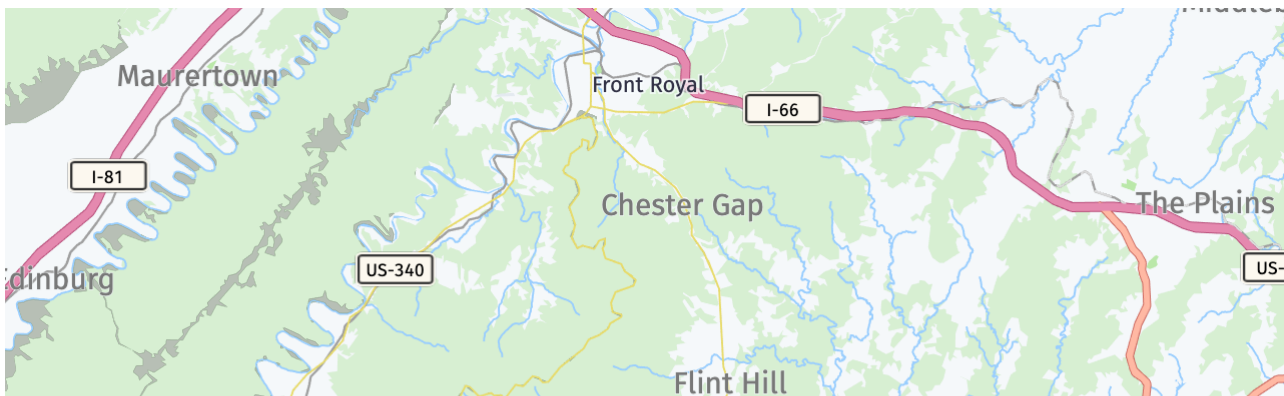
Co.113.7266000000000234.772500000000001

166.161.63.52Verizon Wireless-97.82237.7510000000000005

68.168.223.244Interserver-74.063440.791

84.183.238.67Deutsche Telekom AG9.828800000000000152.339

104.155.111.206Google Cloud-122.077537.405599999999999



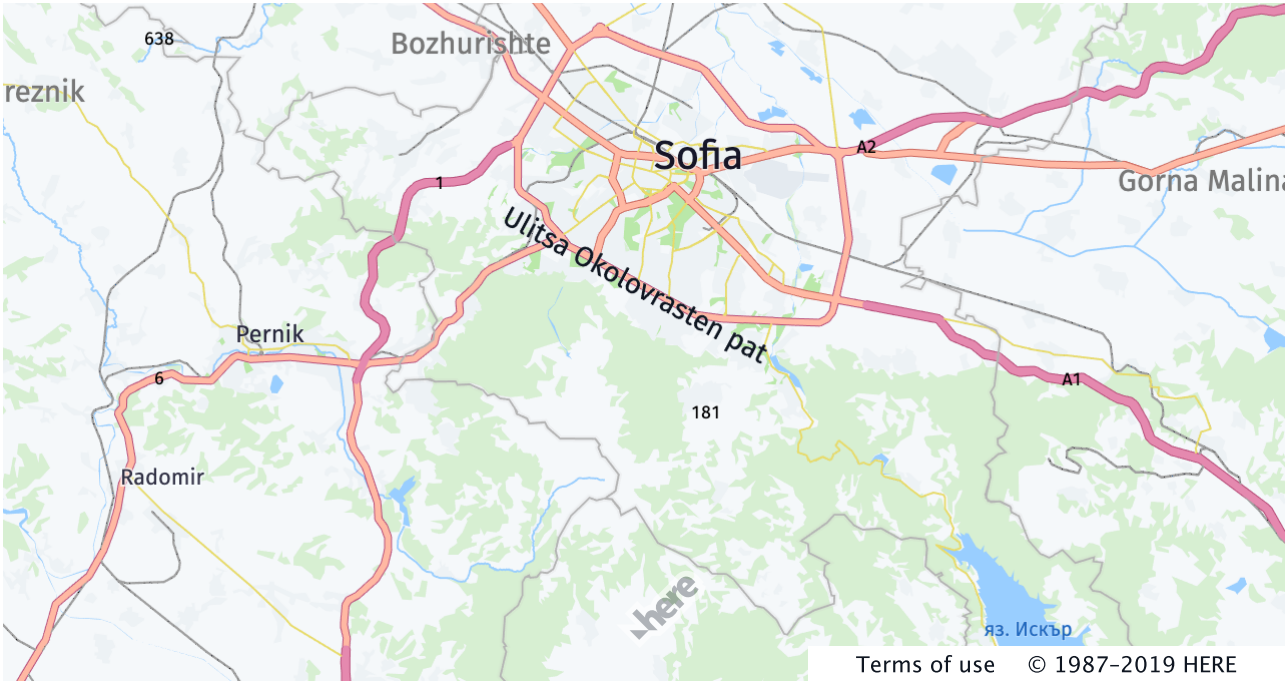


IP Address: 40.121.209.2 ISP: Microsoft Corporation Longitude: -78.1566 Latitude: 38.707799999999999
<<<<<<< HEAD

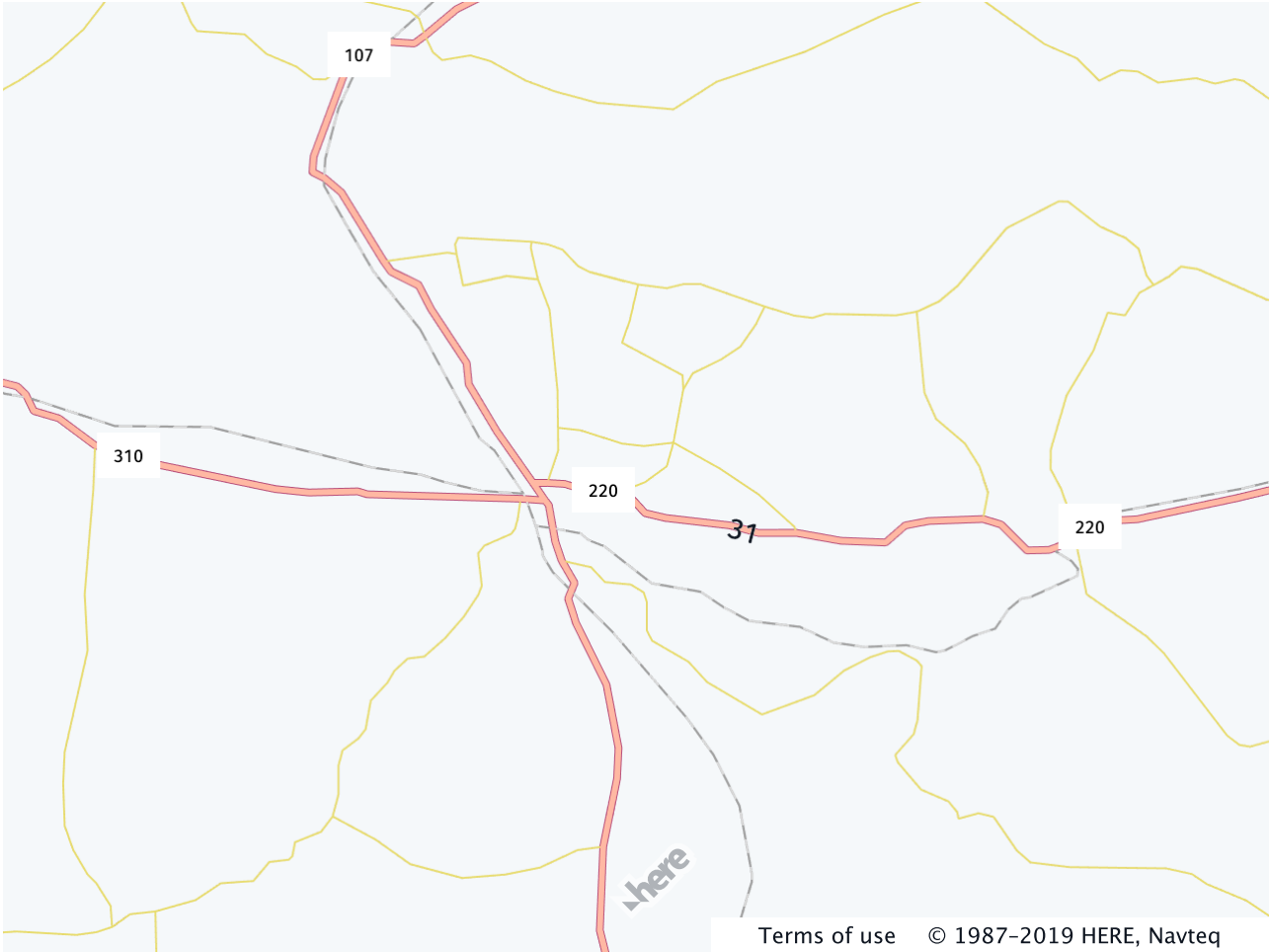


IP Address: 120.27.223.233 ISP: Aliyun Computing Co. Longitude: 113.72660000000002 Latitude: 34.772500000000001




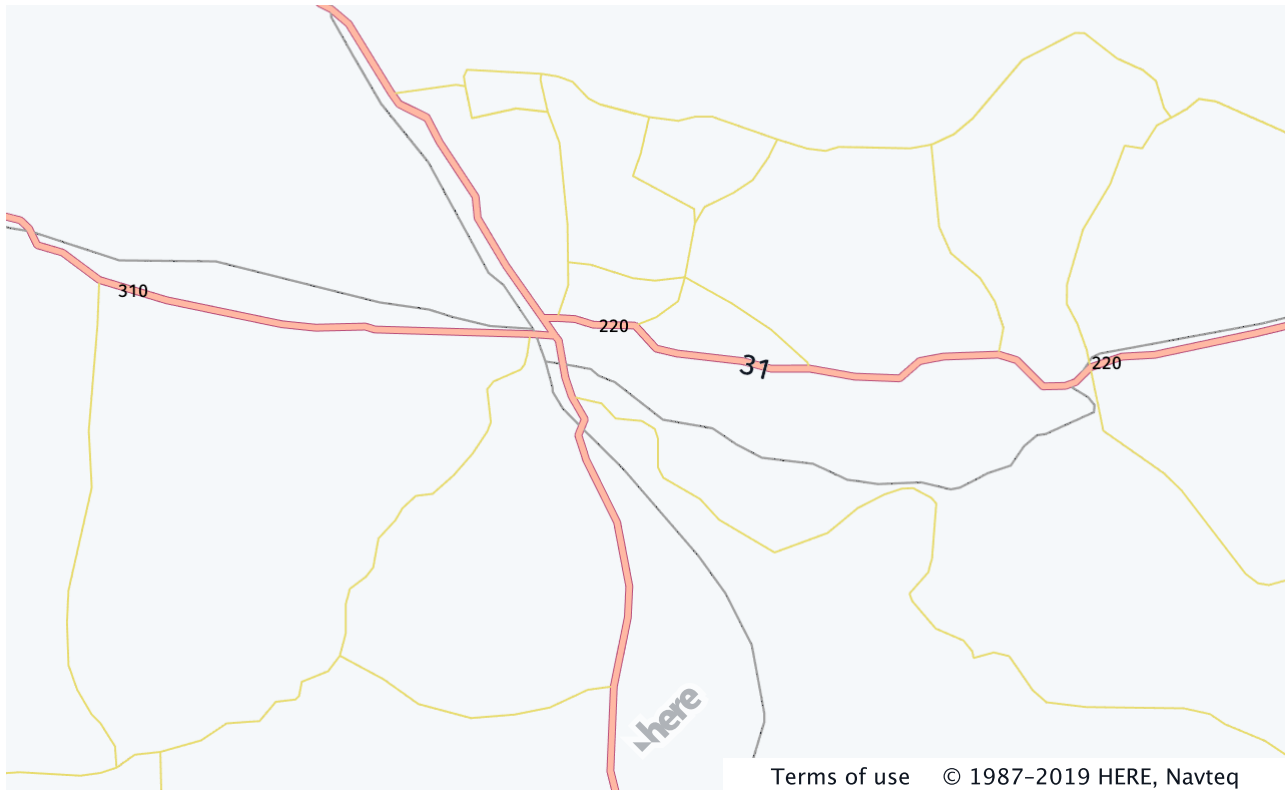


IP Address: 176.12.31.79 ISP: A1 Bulgaria Longitude: 23.316699999999997 Latitude: 42.6833



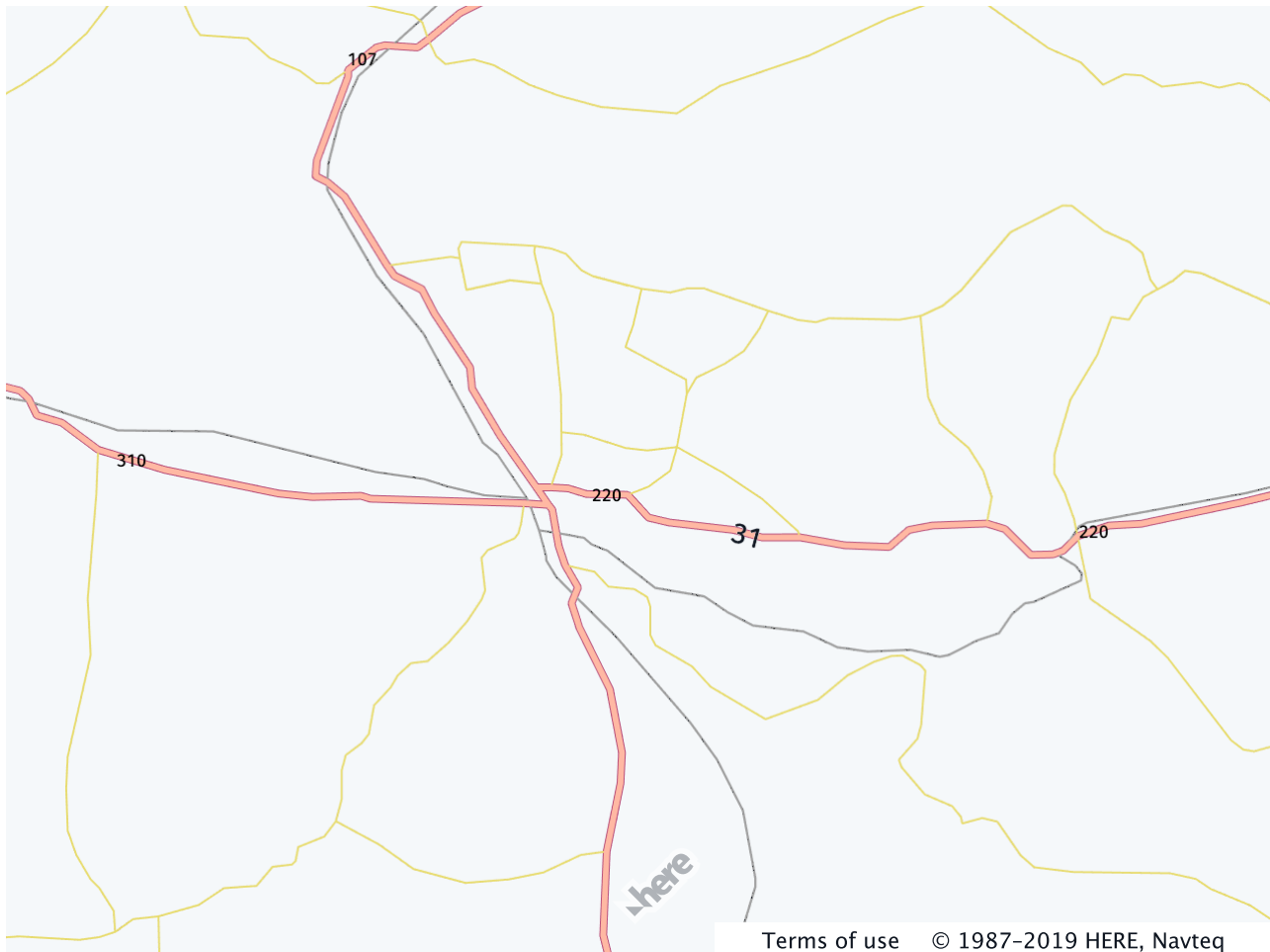
IP Address: 47.92.105.79 ISP: Aliyun Computing Co. Longitude: 113.72660000000002 Latitude: 34.77250000000001





Terms of use © 1987–2019 HERE, Navteq

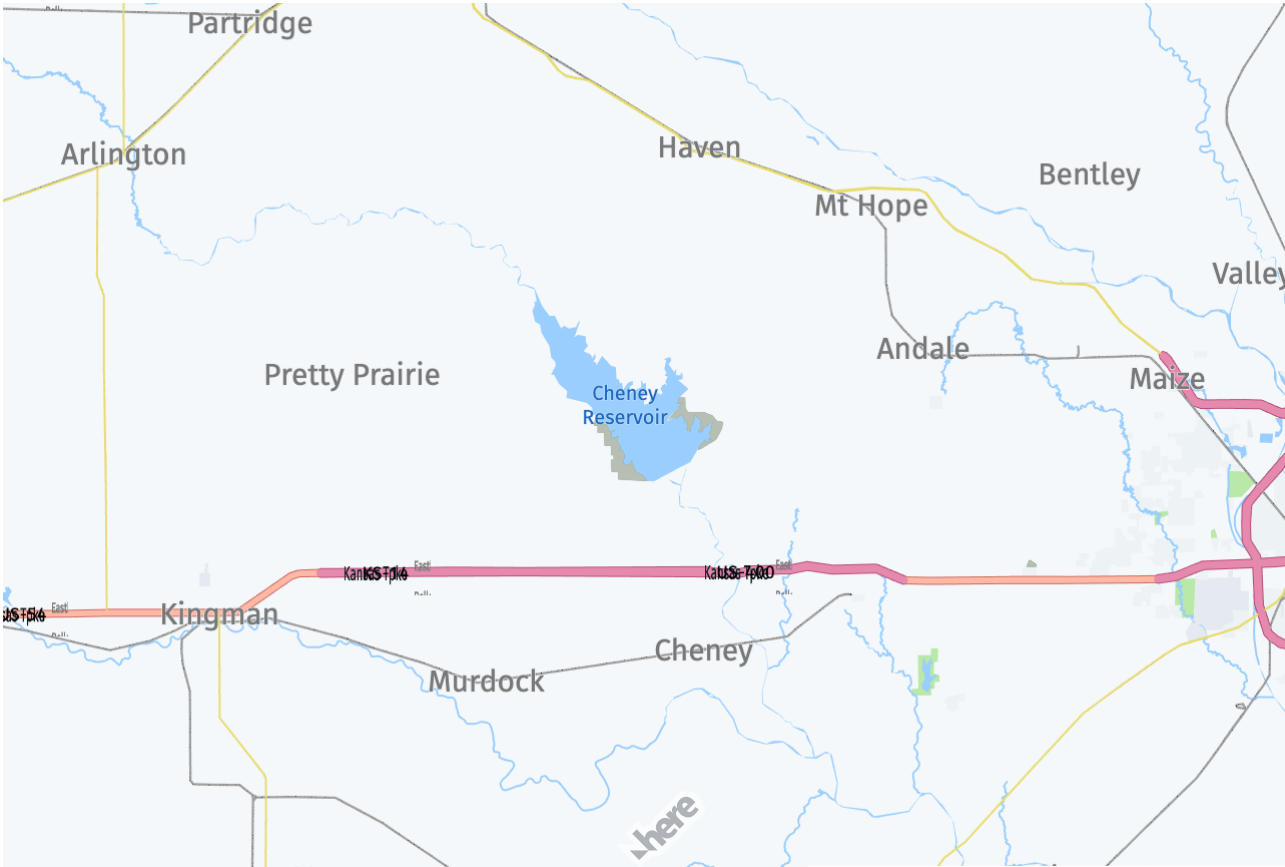
IP Address: 211.149.163.39 ISP: China Network Information Center Longitude: 113.72660000000002 Latitude: 34.77250000000001



Terms of use © 1987–2019 HERE, Navteq

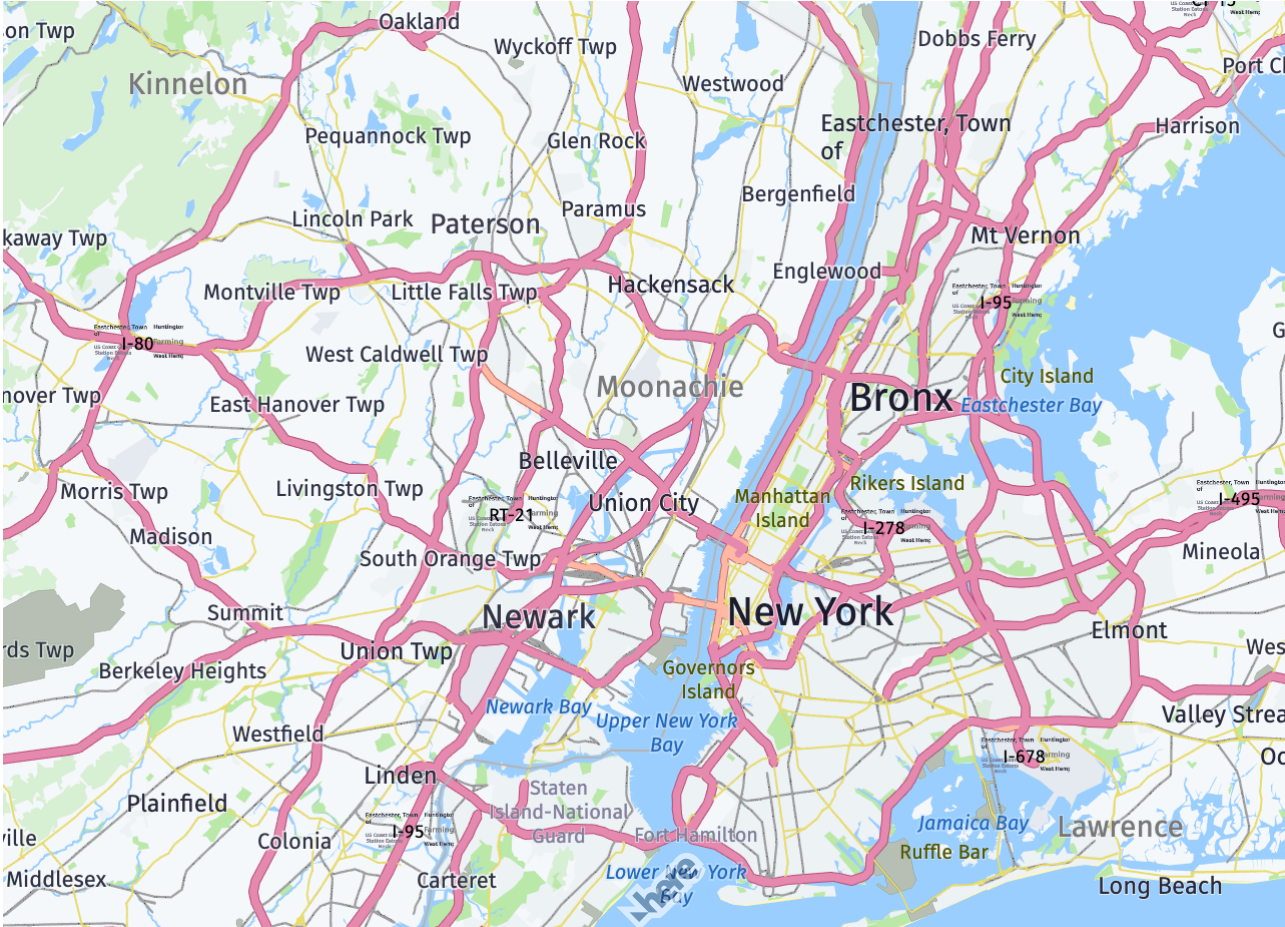
IP Address: 122.114.11.34 ISP: ZhengZhou GIANT Computer Network Technology Co. Longitude: 113.72660000000002 Latitude: 34.77250000000001





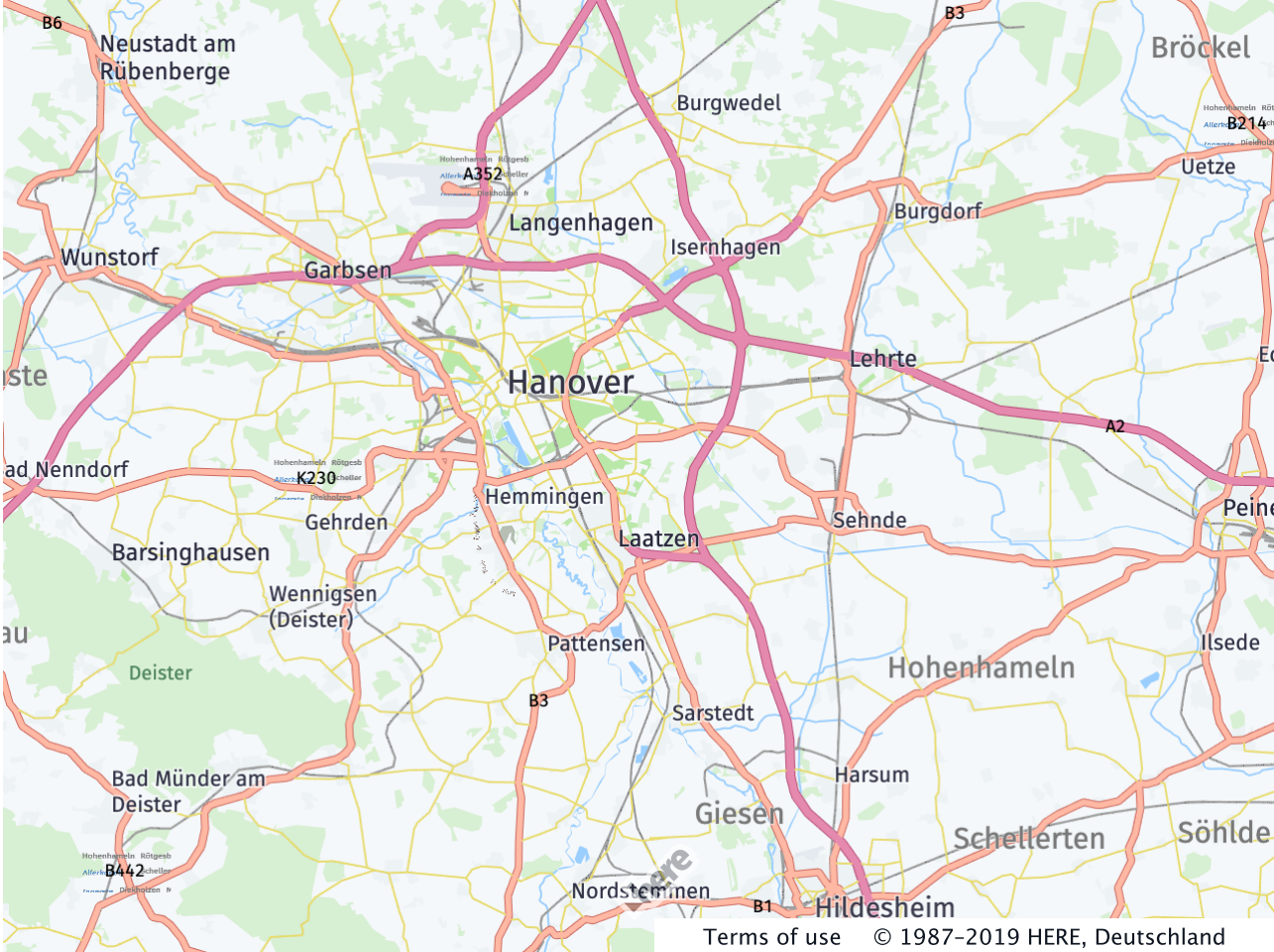
Terms of use © 1987–2019 HERE

IP Address: 166.161.63.52 ISP: Verizon Wireless Longitude: -97.822 Latitude: 37.751000000000005

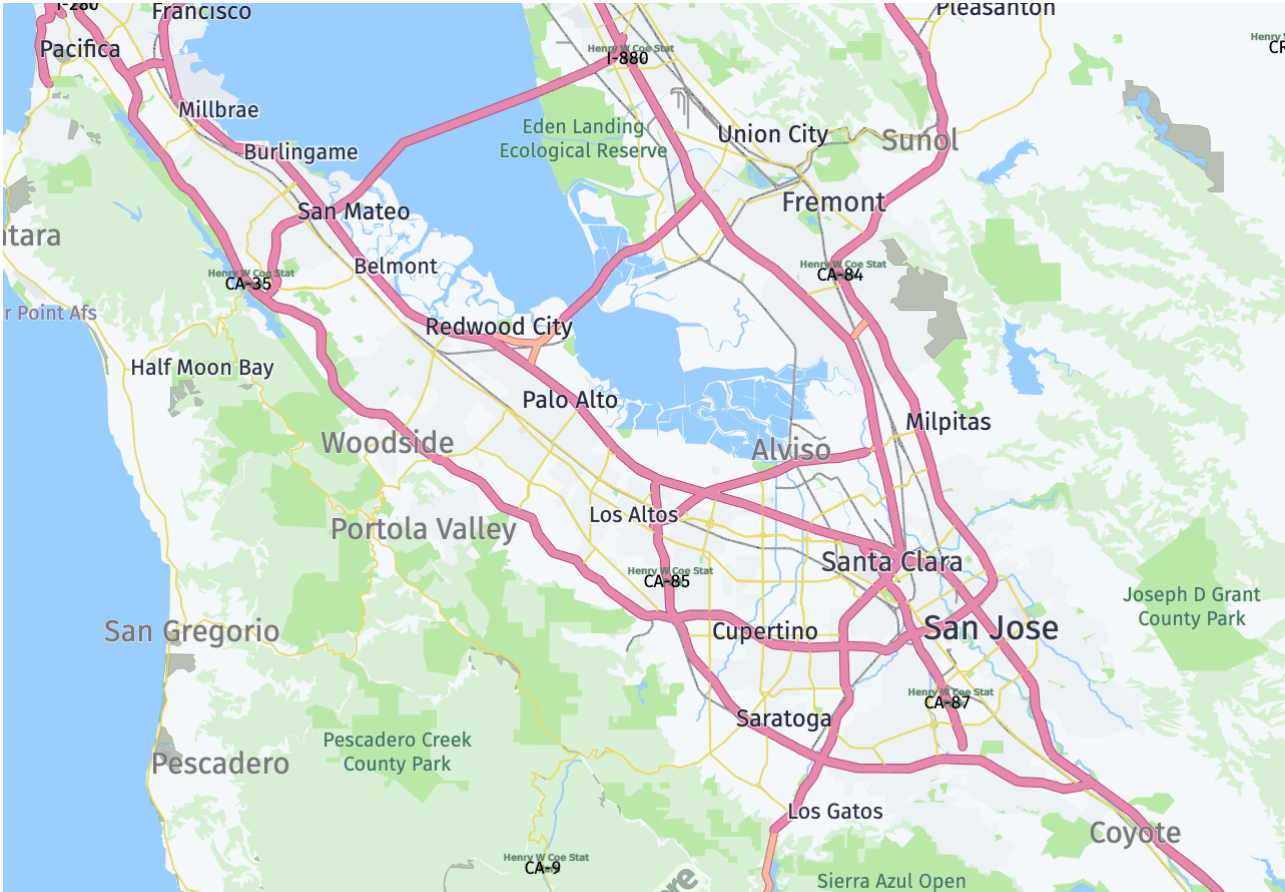


Terms of use © 1987–2019 HERE

IP Address: 68.168.223.244 ISP: Interserver Longitude: -74.0634 Latitude: 40.791



IP Address: 84.183.238.67 ISP: Deutsche Telekom AG Longitude: 9.828800000000001 Latitude: 52.339





IP Address: 104.155.111.206 ISP: Google Cloud Longitude: -122.0775 Latitude: 37.40559999999999