

Boat Ramp Conditions For Selected Nebr. Reservoirs

January 29, 2018

The information presented in the following pages represents the information available at the time the report was generated and has been aggregated from external sources. No guarantees are provided on the accuracy of the information in this report and no assurances are provided on the status or availability of any individual boat launch facility. Please contact the appropriate facility managers to determine usability of any access facilities.

In addition, any given boat ramp will be out-of-service when water levels are anywhere from 2-4 feet ABOVE the end of the ramp depending on vehicle/trailer configurations. Individual ramps in this report have been labeled “Out-Of-Service” if water elevations are less than 2 feet above the end of the ramp or if water levels are above the top of the ramp.

Contents

Sources	2
Current Water Levels	2
Box Butte	3
Calamus	4
Davis Creek	5
Elwood	6
Enders	7
Harlan	8
Jeffrey	9
Johnson	10
McConaughy	11
McConaughy	12
Medicine Creek	13
Merritt	14
Minatare	15
Red Willow	16
Sherman	17
Swanson	18
Winters Creek	19

Sources

Information for this report was gathered from: Bureau Of Reclamation, Central Public Power District, Army Corp Of Engineers, Farwell Irrigation District, and the Nebraska Game and Parks Commission.

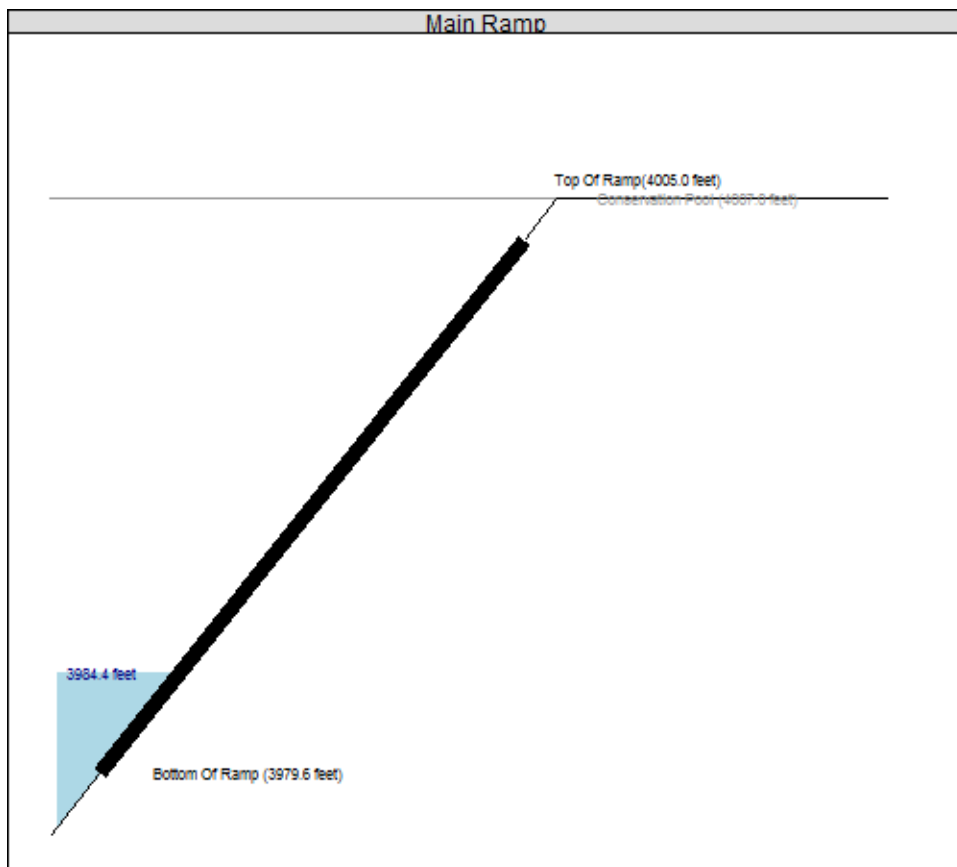
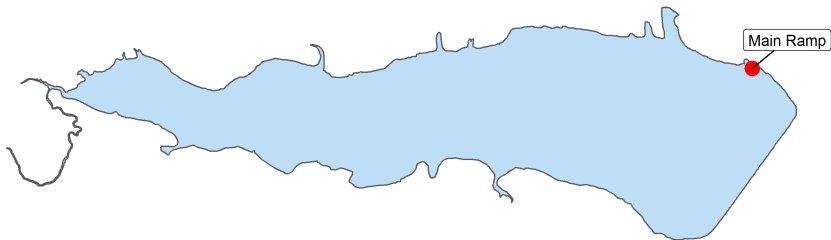
Specific sources of current water elevations were:

Reservoir	Source
Box Butte	https://www.usbr.gov/gp-bin/arcweb_bbne.pl
Calamus	https://www.usbr.gov/gp-bin/arcweb_cane.pl
Davis Creek	https://www.usbr.gov/gp-bin/arcweb_dane.pl
Elwood	http://cnppid.com/wp-content/uploads/2016/06/lakeRiverData.html
Enders	https://www.usbr.gov/gp-bin/arcweb_edne.pl
Harlan	https://www.usbr.gov/gp-bin/arcweb_hcne.pl
Jeffrey	http://cnppid.com/wp-content/uploads/2016/06/lakeRiverData.html
Johnson	http://cnppid.com/wp-content/uploads/2016/06/lakeRiverData.html
McConaughy	http://cnppid.com/wp-content/uploads/2016/06/lakeRiverData.html
Medicine Creek	https://www.usbr.gov/gp-bin/arcweb_hsne.pl
Merritt	https://www.usbr.gov/gp-bin/arcweb_mrne.pl
Minatare	https://www.usbr.gov/gp-bin/arcweb_lmne.pl
Red Willow	https://www.usbr.gov/gp-bin/arcweb_hbne.pl
Sherman	http://farwellid.org/sherman%20reservoir.html
Swanson	https://www.usbr.gov/gp-bin/arcweb_trne.pl
Winters Creek	https://www.usbr.gov/gp-bin/arcweb_wcne.pl

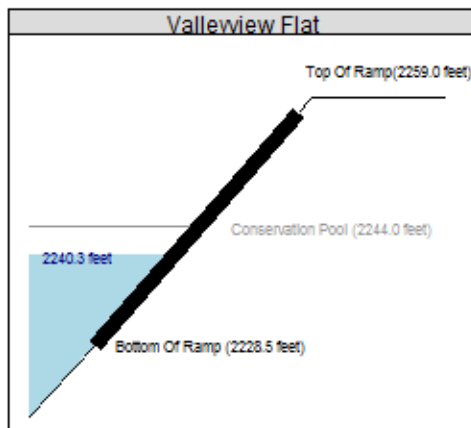


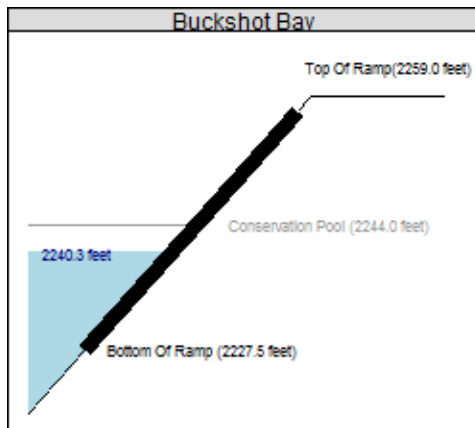
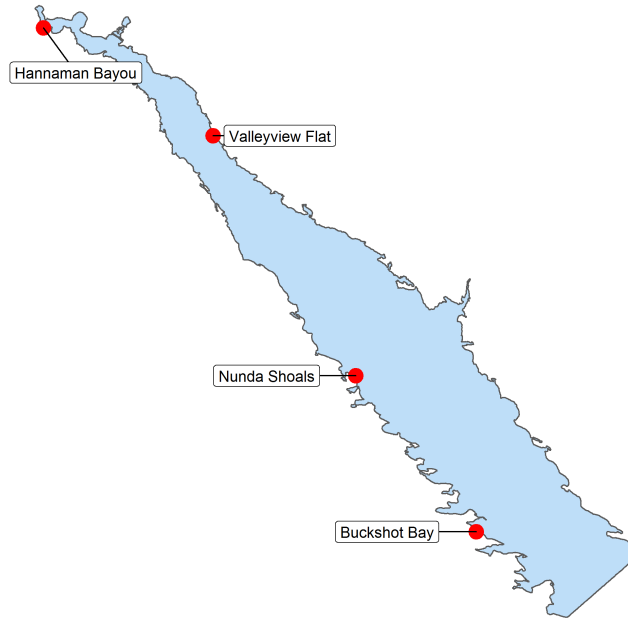
Current Water Levels

Reservoir	Elevation	Conservation Pool Elevation	Feet Below Conservation Pool	Elevation Date
Box Butte	3984	4007	23	01/28/2018
Calamus	2240	2244	4	01/28/2018
Davis Creek	2054	2076	22	01/28/2018
Elwood	2602	2608	6	01/29/2018
Enders	3082	3112	30	Date Unknown
Harlan	1939	1946	7	01/28/2018
Jeffrey	2758	2759	1	01/29/2018
Johnson	2616	2618	2	01/29/2018
McConaughy	3255	3265	10	01/29/2018
Medicine Creek	2361	2366	5	Date Unknown
Merritt	2944	2946	2	01/28/2018
Minatare	4108	4125	17	01/28/2018
Red Willow	2566	2588	21	Date Unknown
Sherman	2155	2162	7	01/29/2018
Swanson	2738	2752	14	Date Unknown
Winters Creek	4122	4129	7	01/28/2018

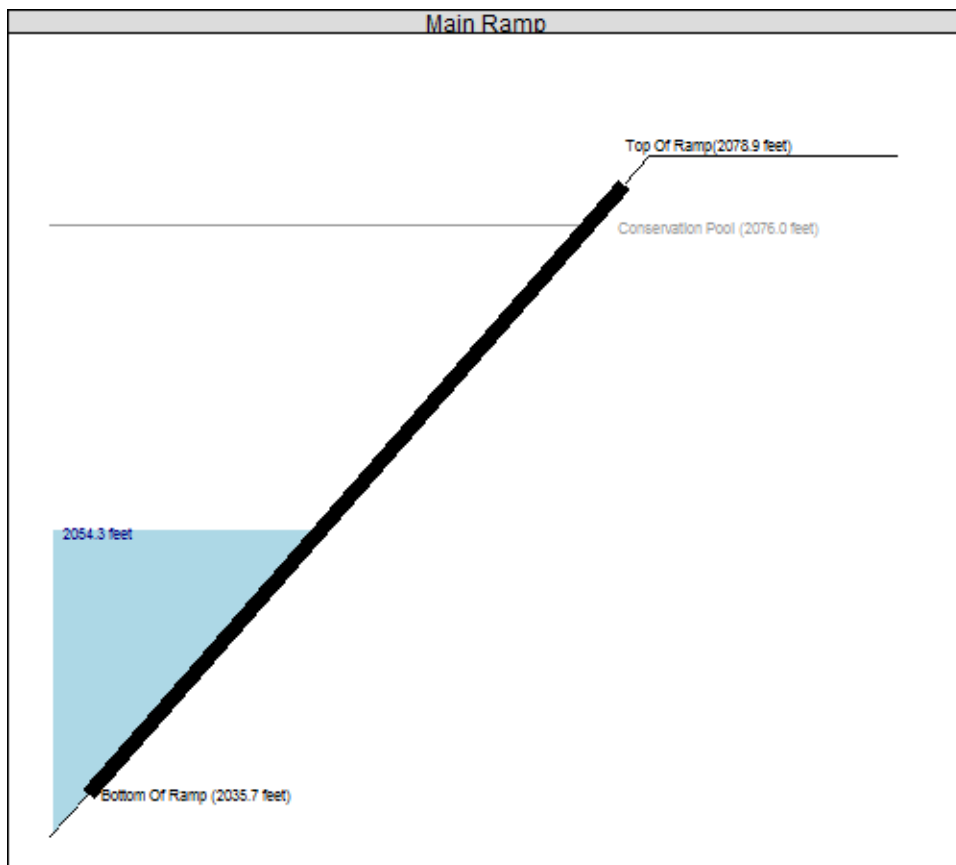
Box Butte




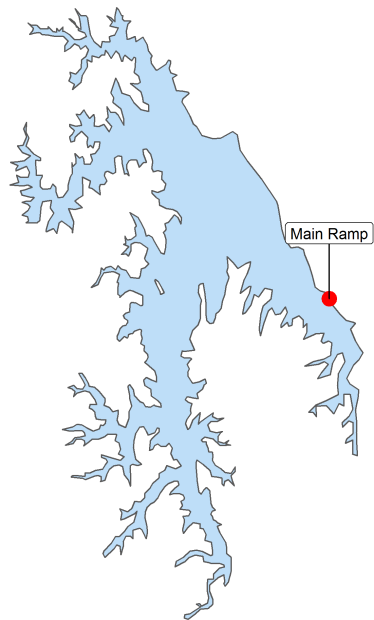
Calamus




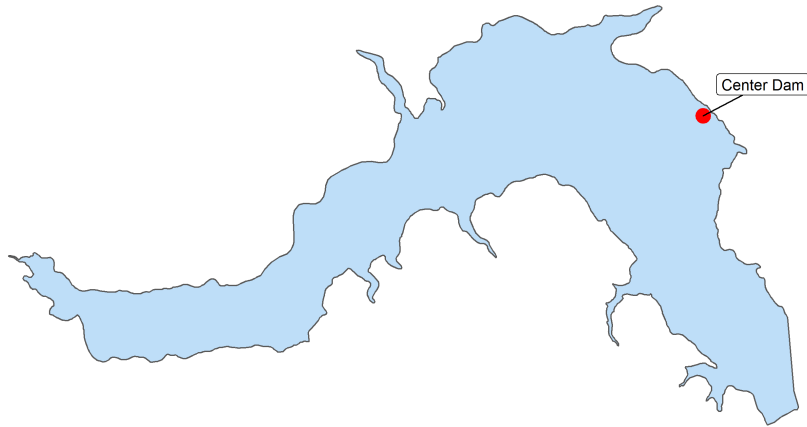
Davis Creek



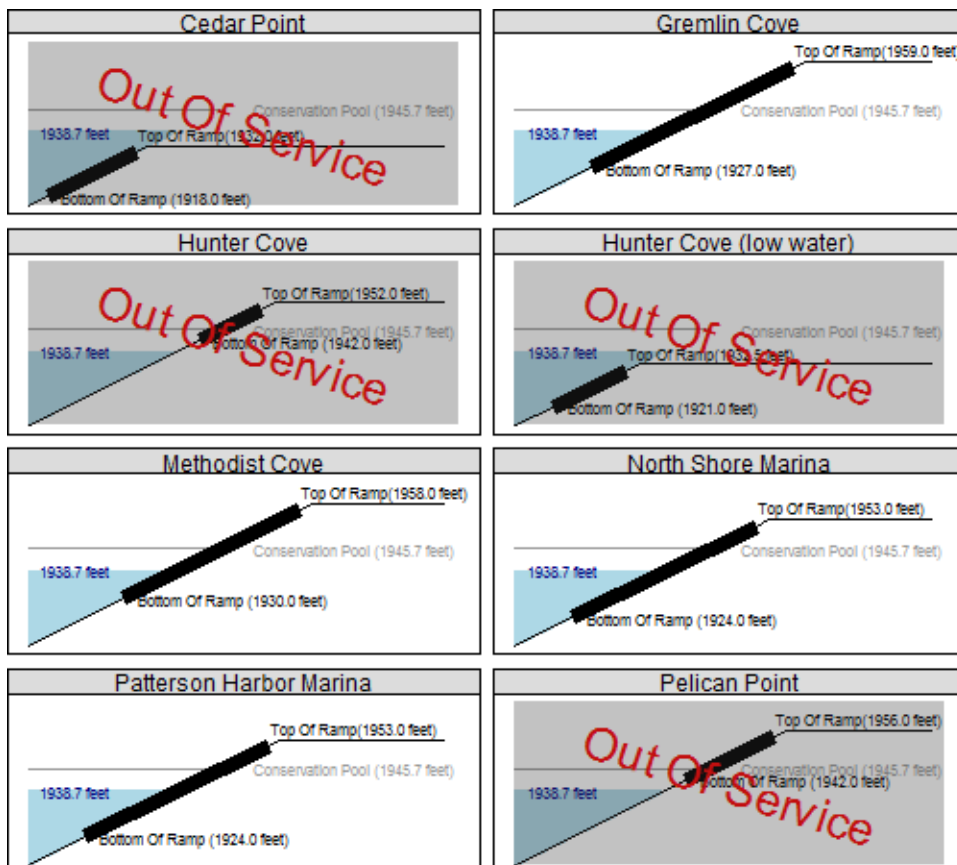
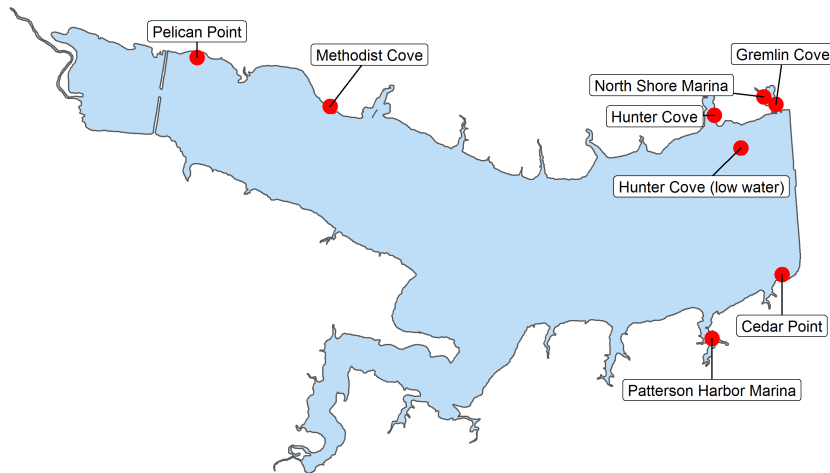
Elwood



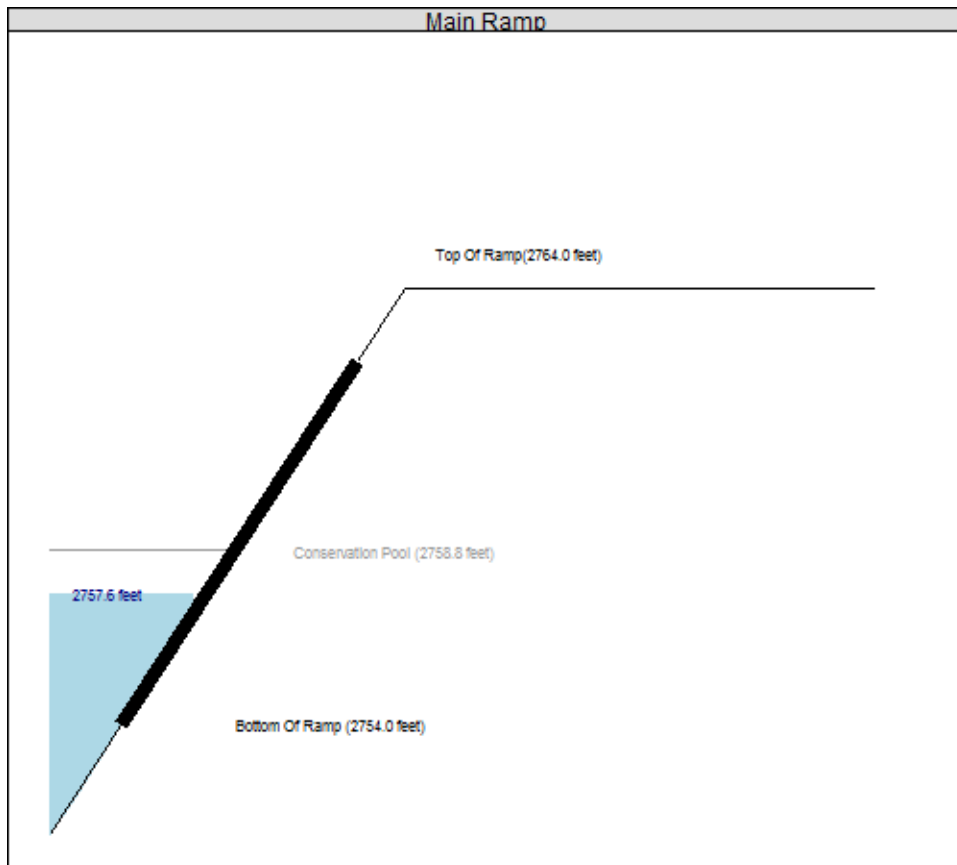
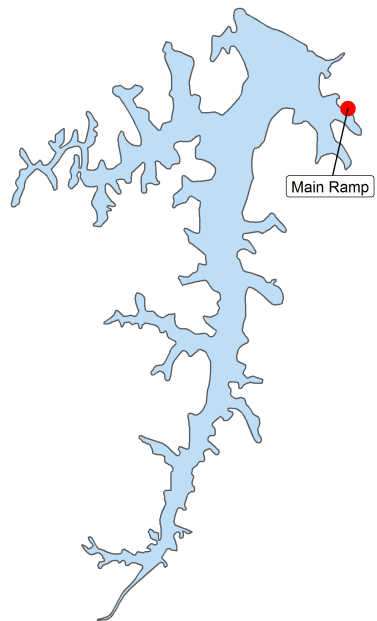
Enders



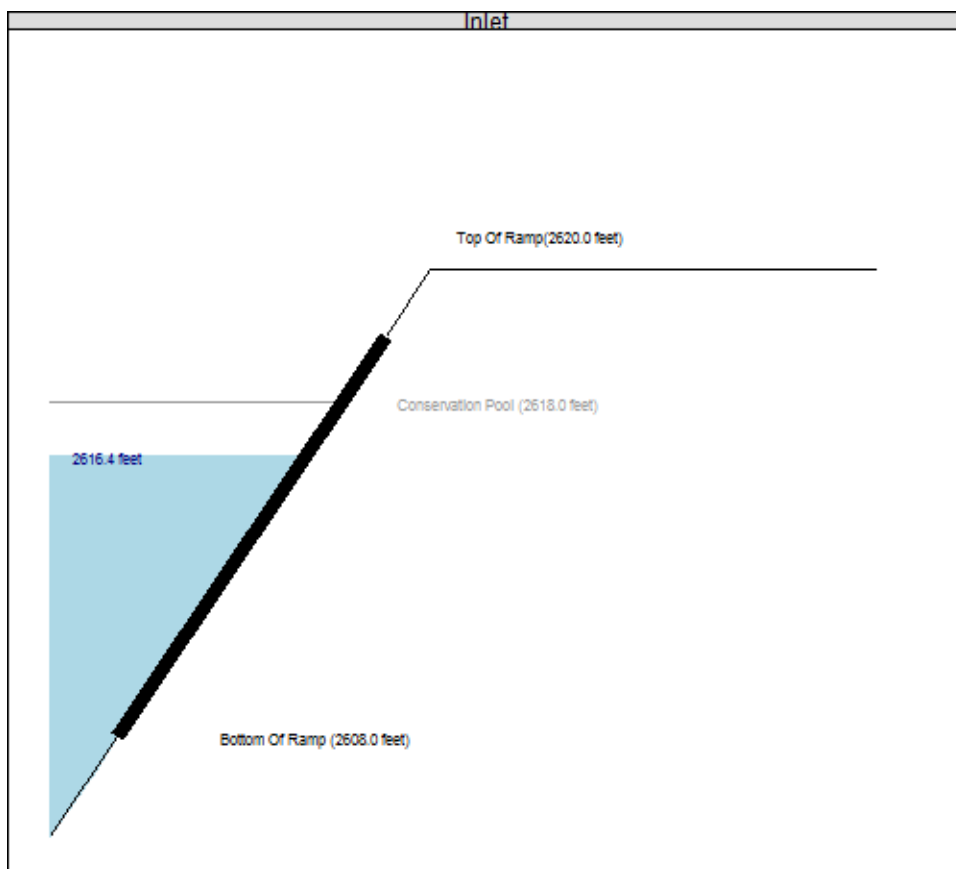
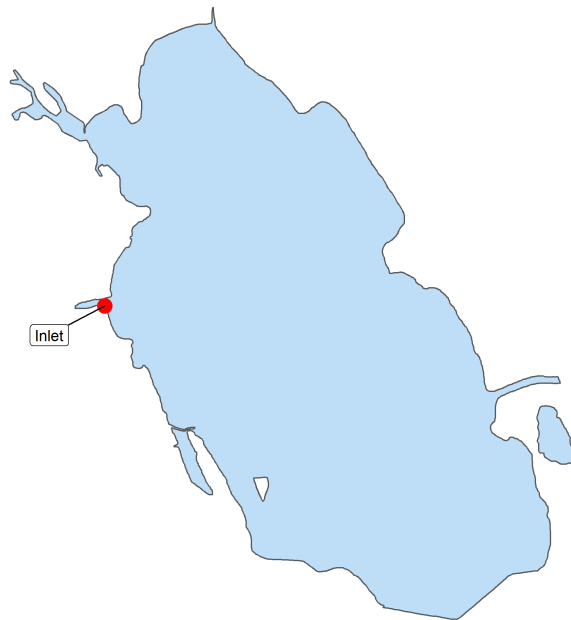
Harlan



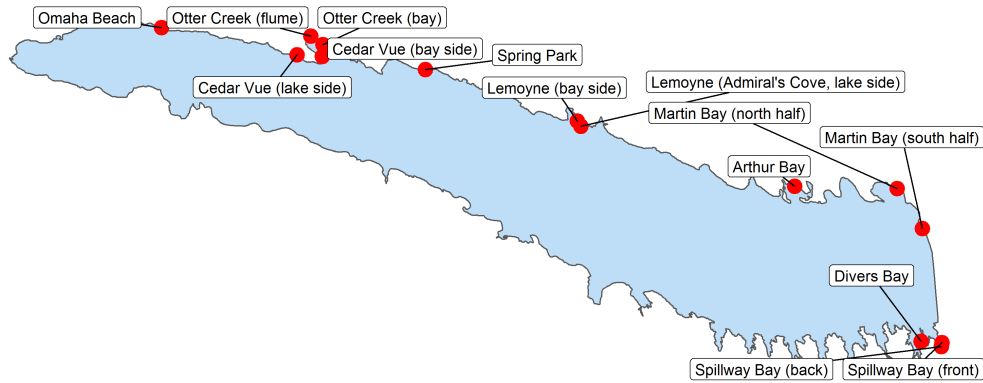
Jeffrey



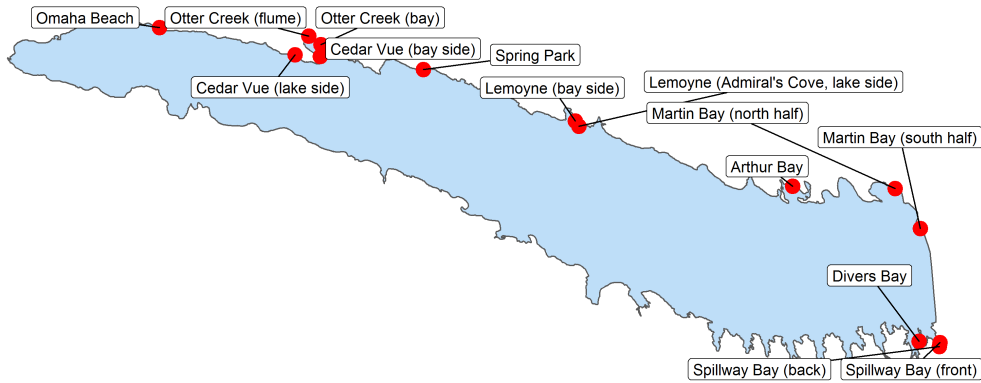
Johnson



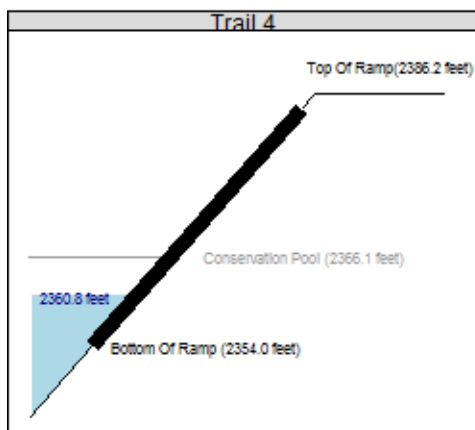
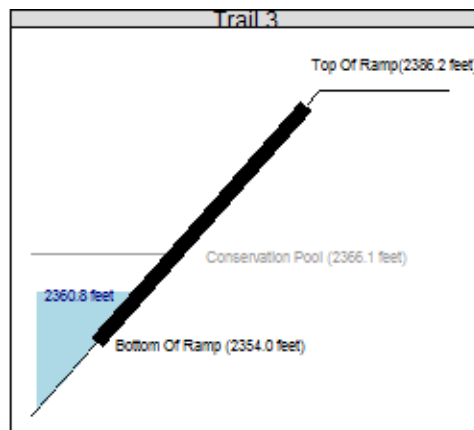
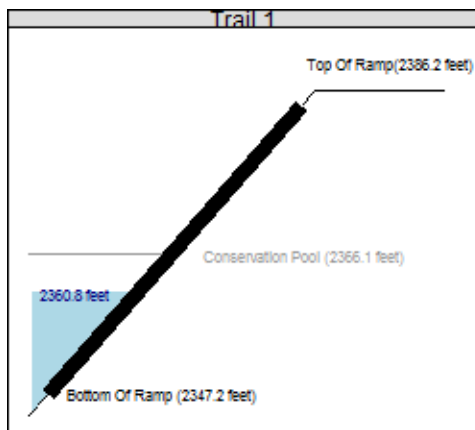
McConaughy




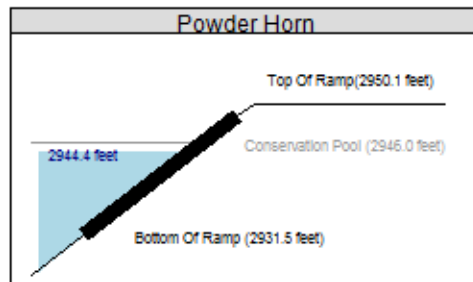
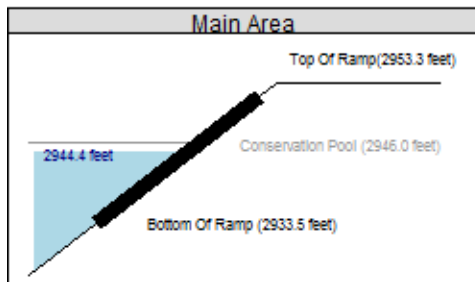

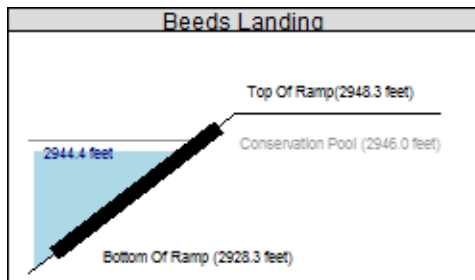
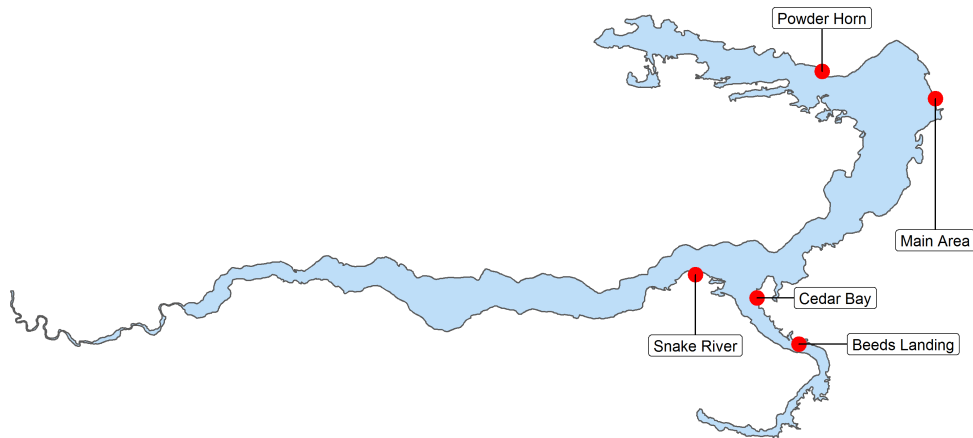
McConaughy




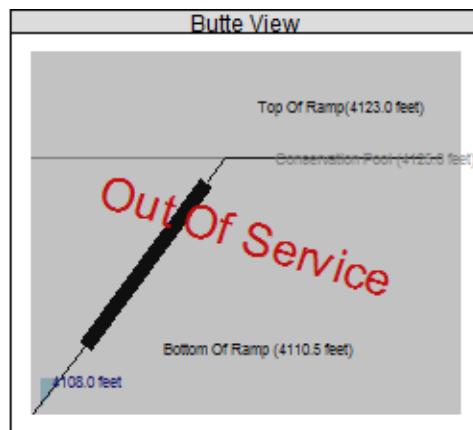
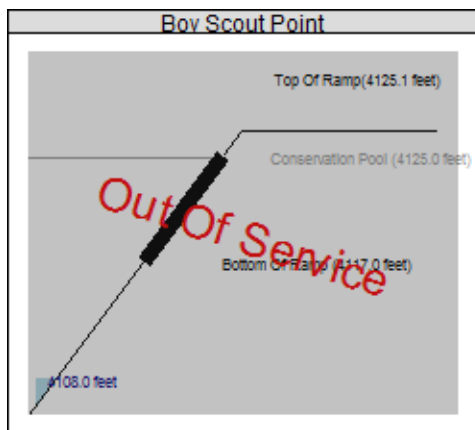
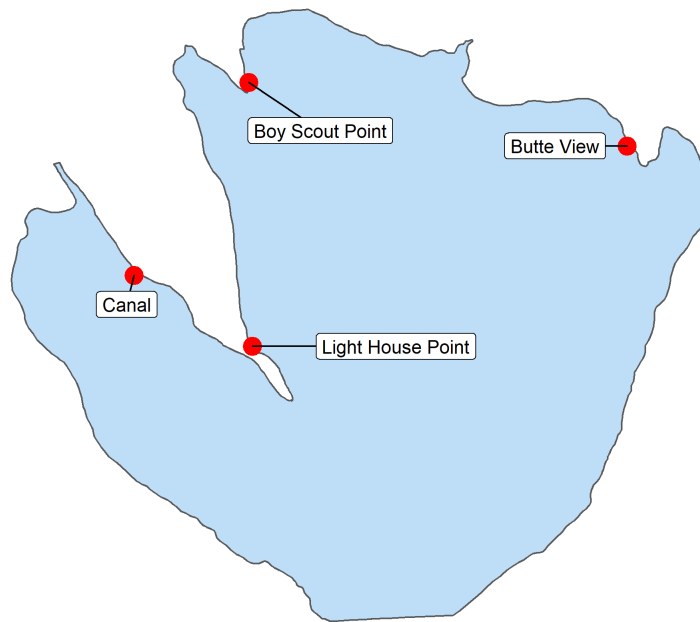
Medicine Creek




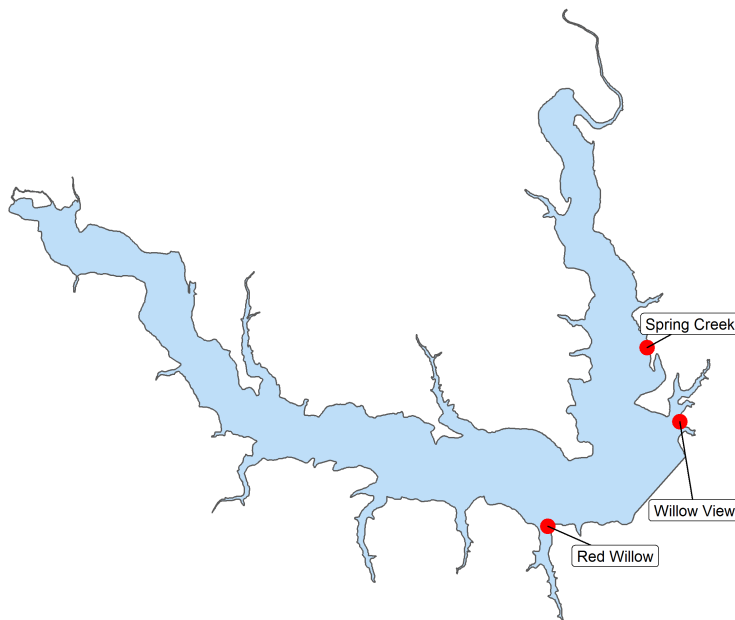
Merritt



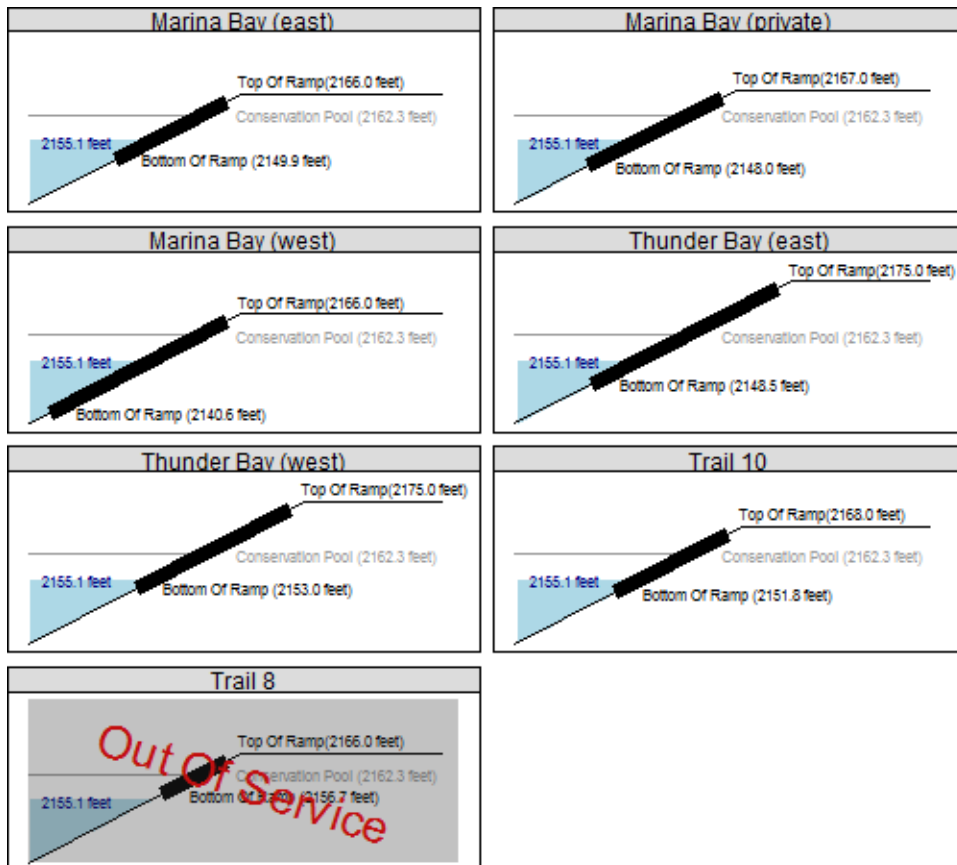
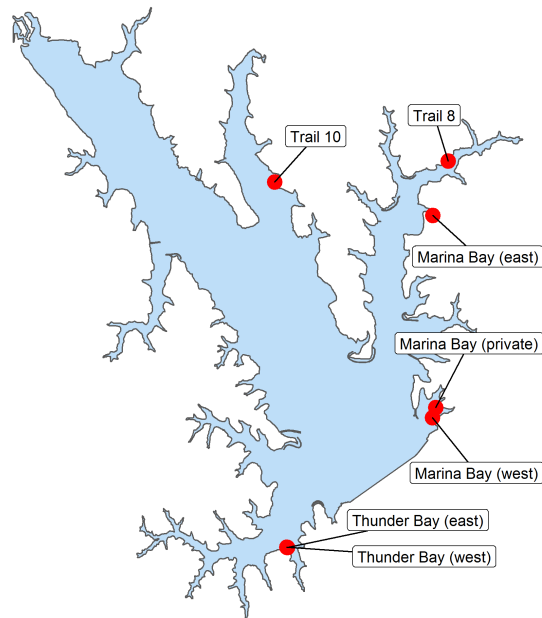
Minatare



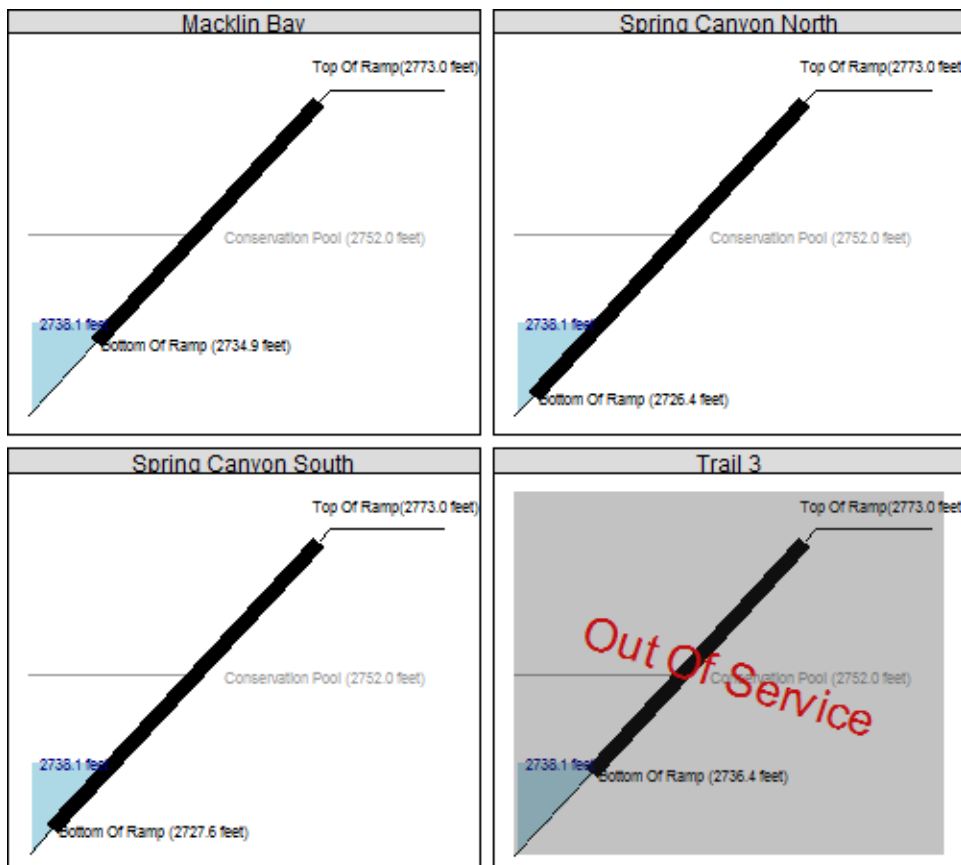
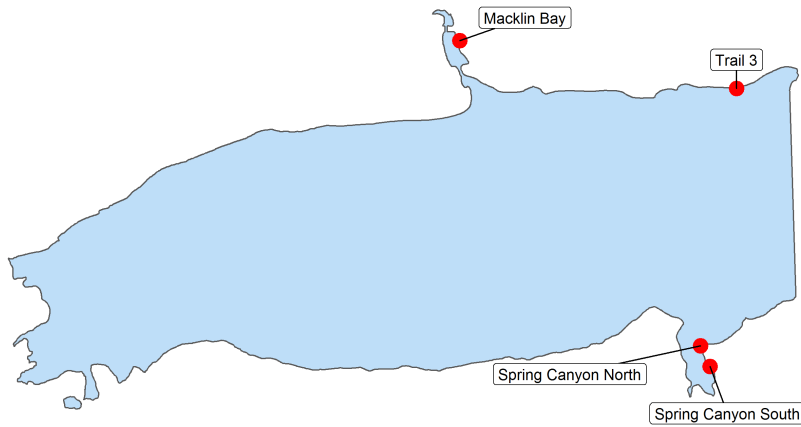
Red Willow



Sherman



Swanson



Winters Creek

