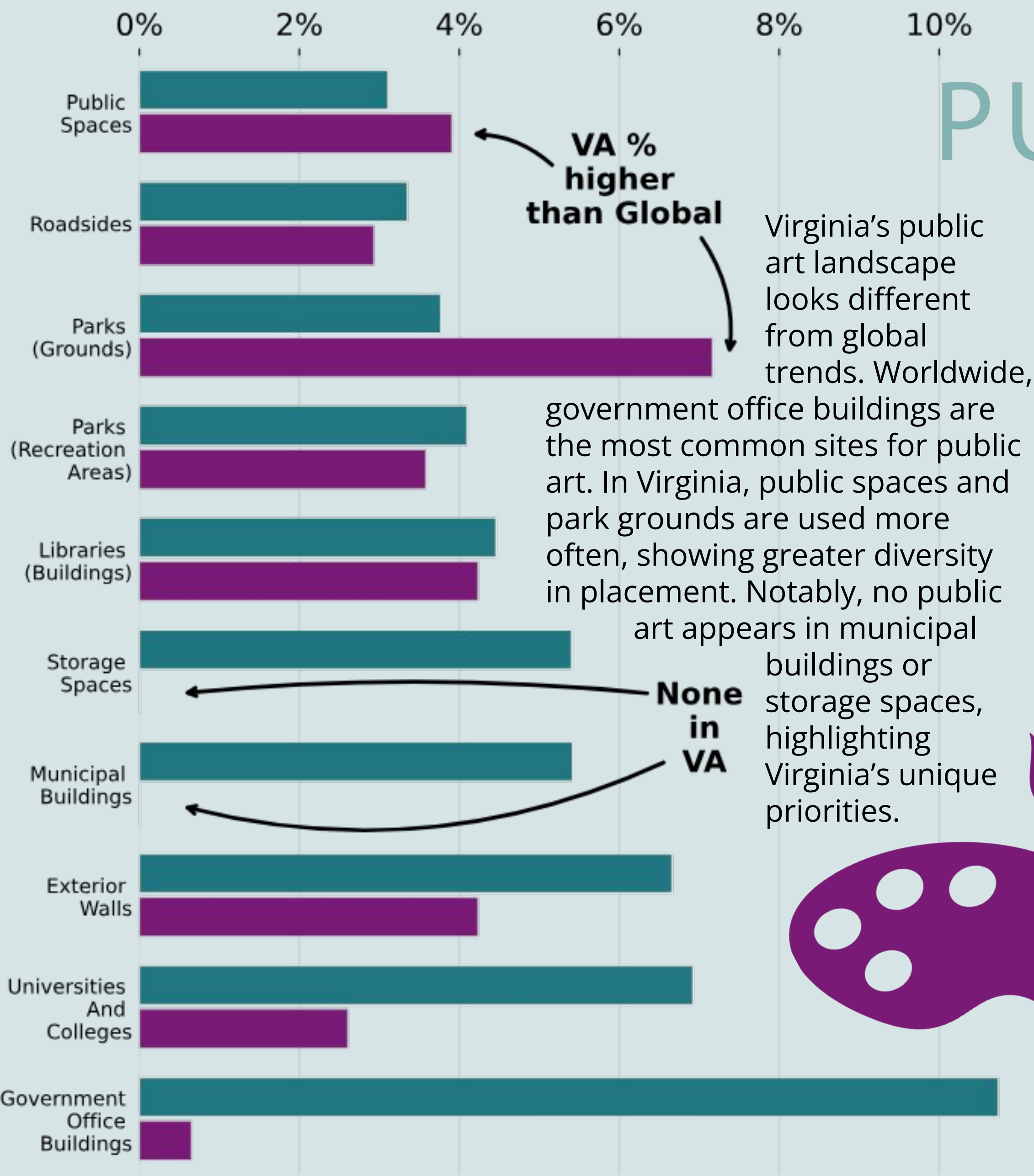


PUBLIC ART

ARCHIVE

publicartarchive.org

December 2025
Mackenzie Kleczynski



Public Art Placement Distribution
Virginia vs Global Comparison
Bars show relative proportions, not total numbers, comparing Virginia to global patterns by placement type.

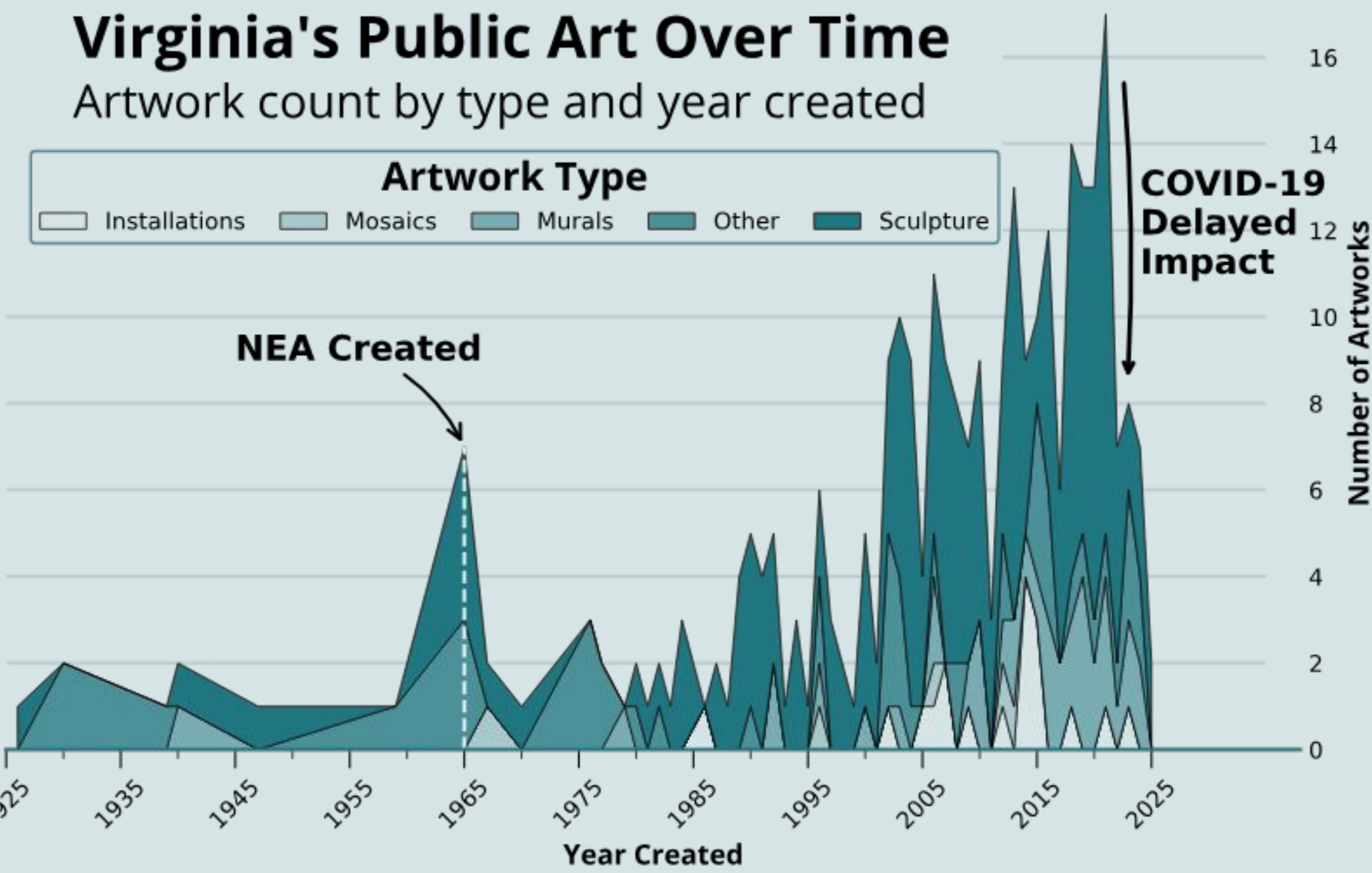
What is the PAA?
A comprehensive digital database documenting publicly accessible artworks across the United States. It preserves information public artworks, making cultural heritage searchable and accessible to researchers, artists, community members and more.¹

- SOURCES**
1. "Public Art Archive." Public Art Archive - Make Public Art More Public, publicartarchive.org
 2. Kennedy, Irene. "The Progression of Public Art: Highlights throughout History." The RiseUP Group, Inc., The RiseUP Group, Inc., 13 Mar. 2023, <https://www.riseupgroup.org/post/the-progression-of-public-art-highlights-throughout-history>

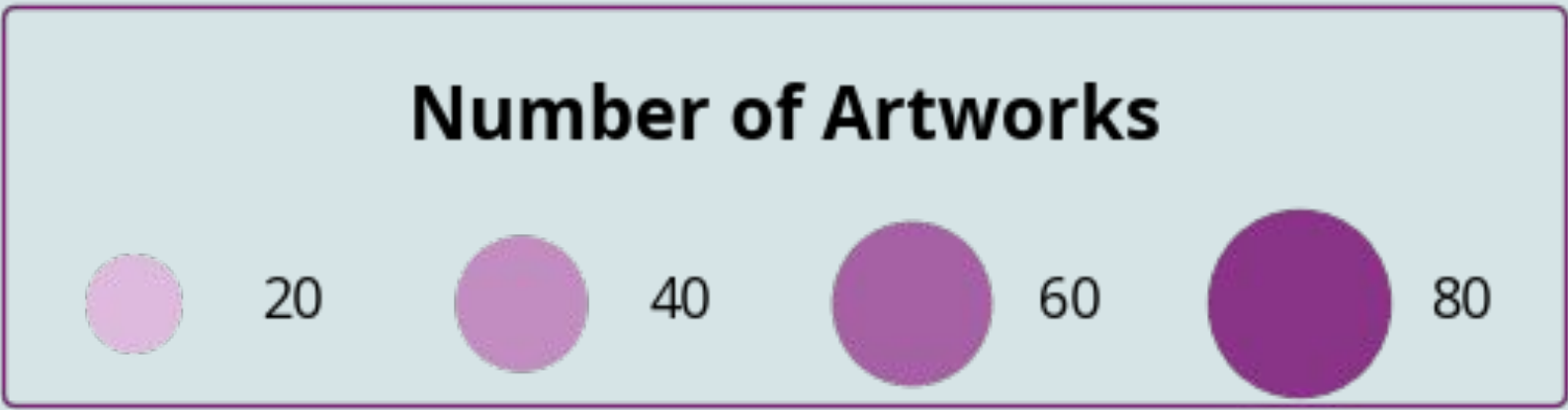


The National Endowment for the Arts
In 1965 congress creates the National Endowment for the Arts (NEA), helping public art grow nationwide and funding arts programs across the country.²
The 1965 spike in Virginia's data may reflect this federal investment in communities.

COVID-19 and Public Art Delays
Many public artworks rely on government agencies and nonprofit organizations for funding, planning, and installation. During the COVID-19 pandemic, these organizations faced funding cuts, revenue losses, and staff shortages, which may have delayed new projects. Because many public art projects can take years to complete, disruptions in 2020 and 2021 may have contributed to the drop in completed public artworks seen in Virginia in 2022.



Virginia's Public Art by City
Top 5 cities labeled



Northern Virginia Concentration
Over half of Virginia's documented public art is located in Northern Virginia, making it the state's main hub for public art.

