

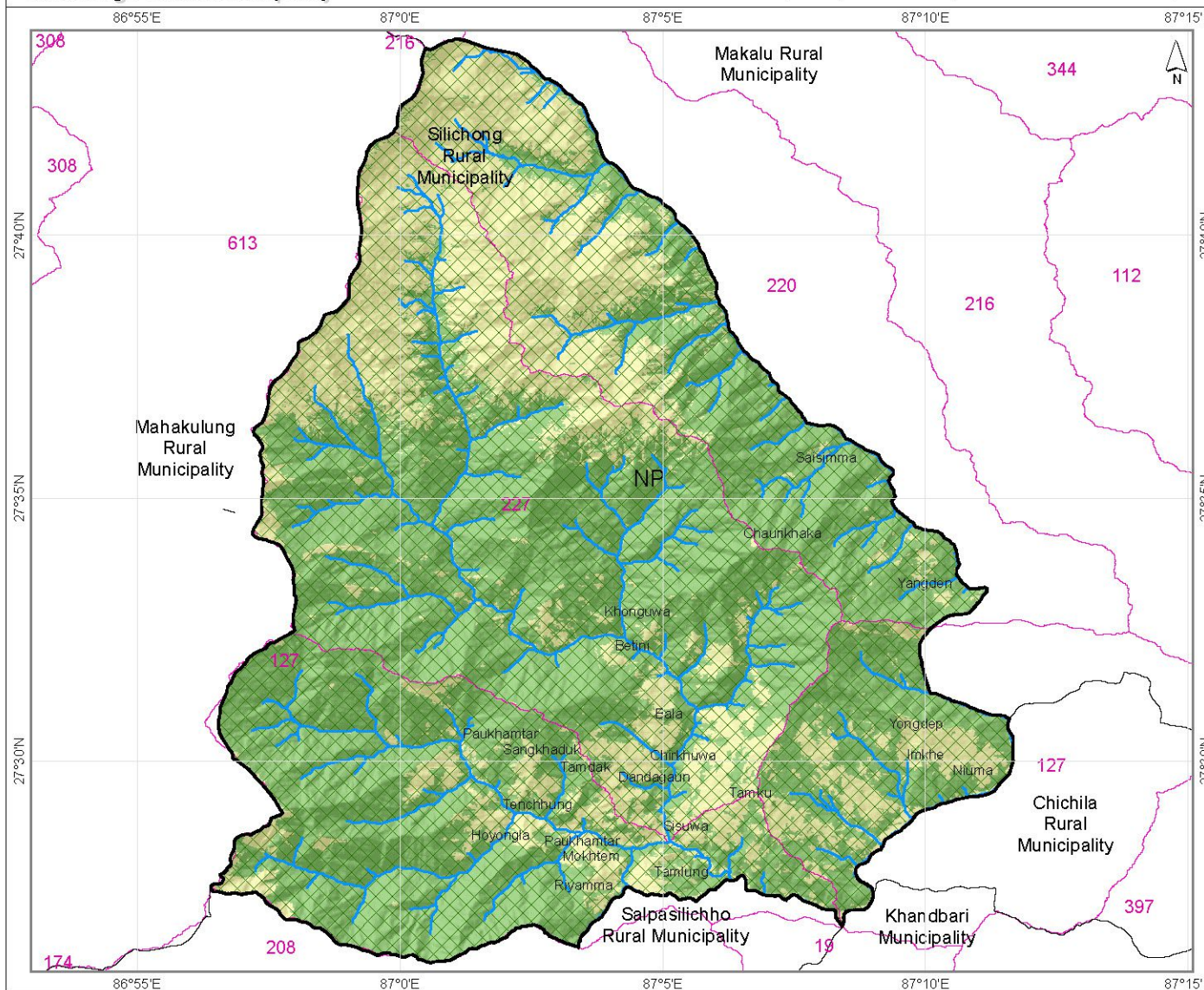
Silichong Rural Municipality

504.9 Sqkm (Total Area)

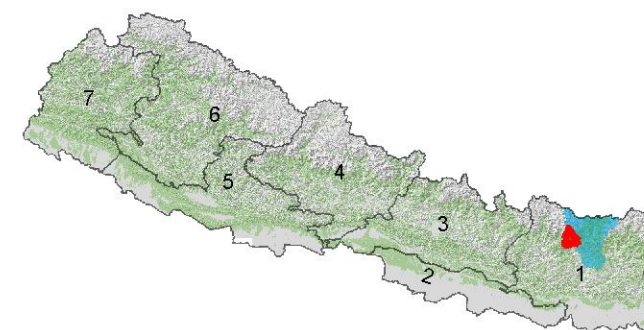
341.7 Sqkm (Forest Area)

68% Forest

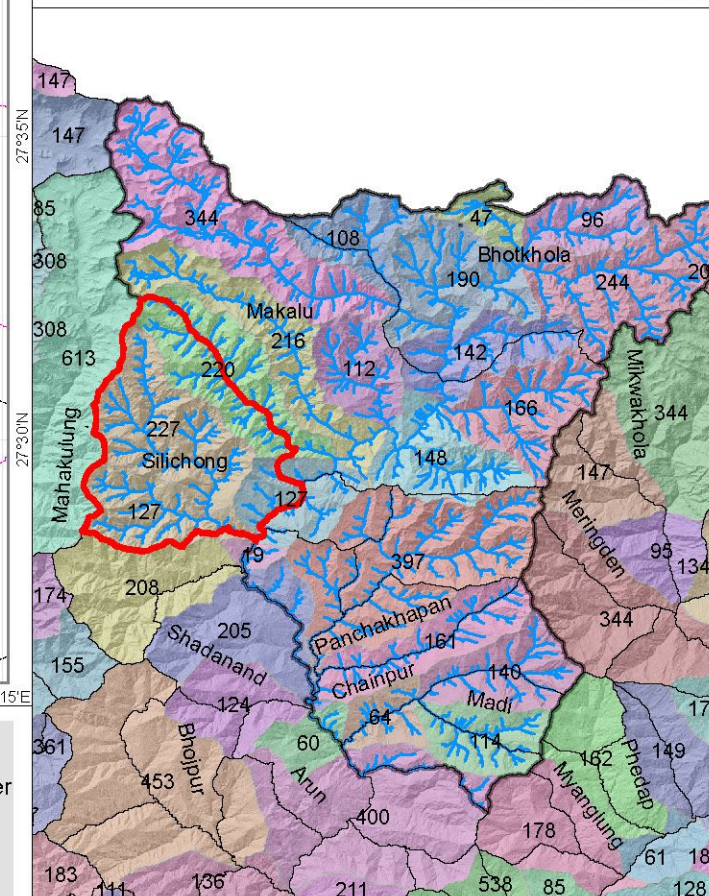
Province-1



NEPAL

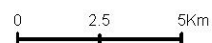


SANKHUWASABHA



Legend

-  Stream/River
-  Local Level
-  Watershed
-  Forest
-  Non Forest
-  Protected Area



Data:
Local level Admin boundary:- Department of Survey,
Ministry of Federal Affair and Local Development
Forest Cover:- Department of Forest Research and Survey
Protected Area:- Department of National Parks and Wildlife Conservation



Ministry of Forests and Soil Conservation
Department of Forest Research and Survey

CRS: GCS WGS 1984

Legend

- Stream/River
Local Level
District



www.dfrs.gov.np

Page:87