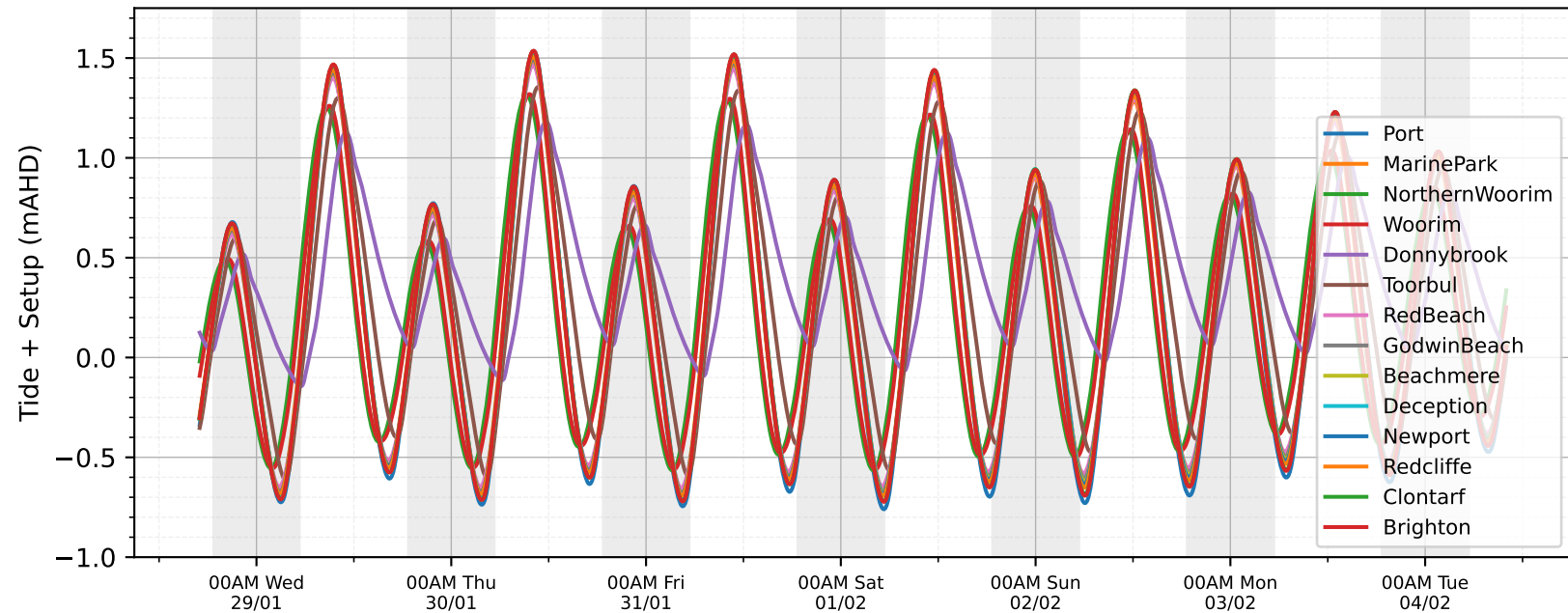


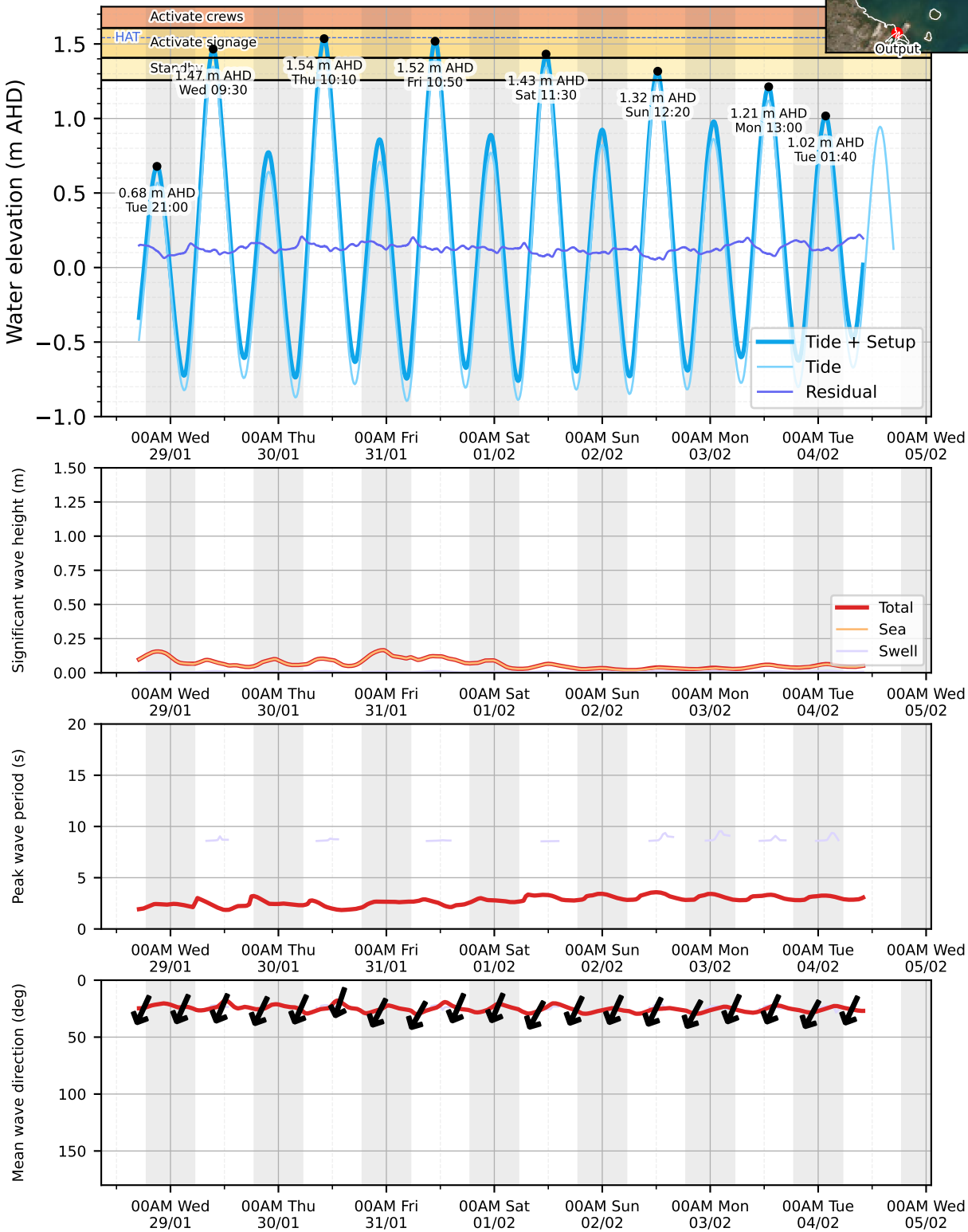
# Nearshore water level forecast

Forecast generated at 06:59AM Tue 28 Jan 2025



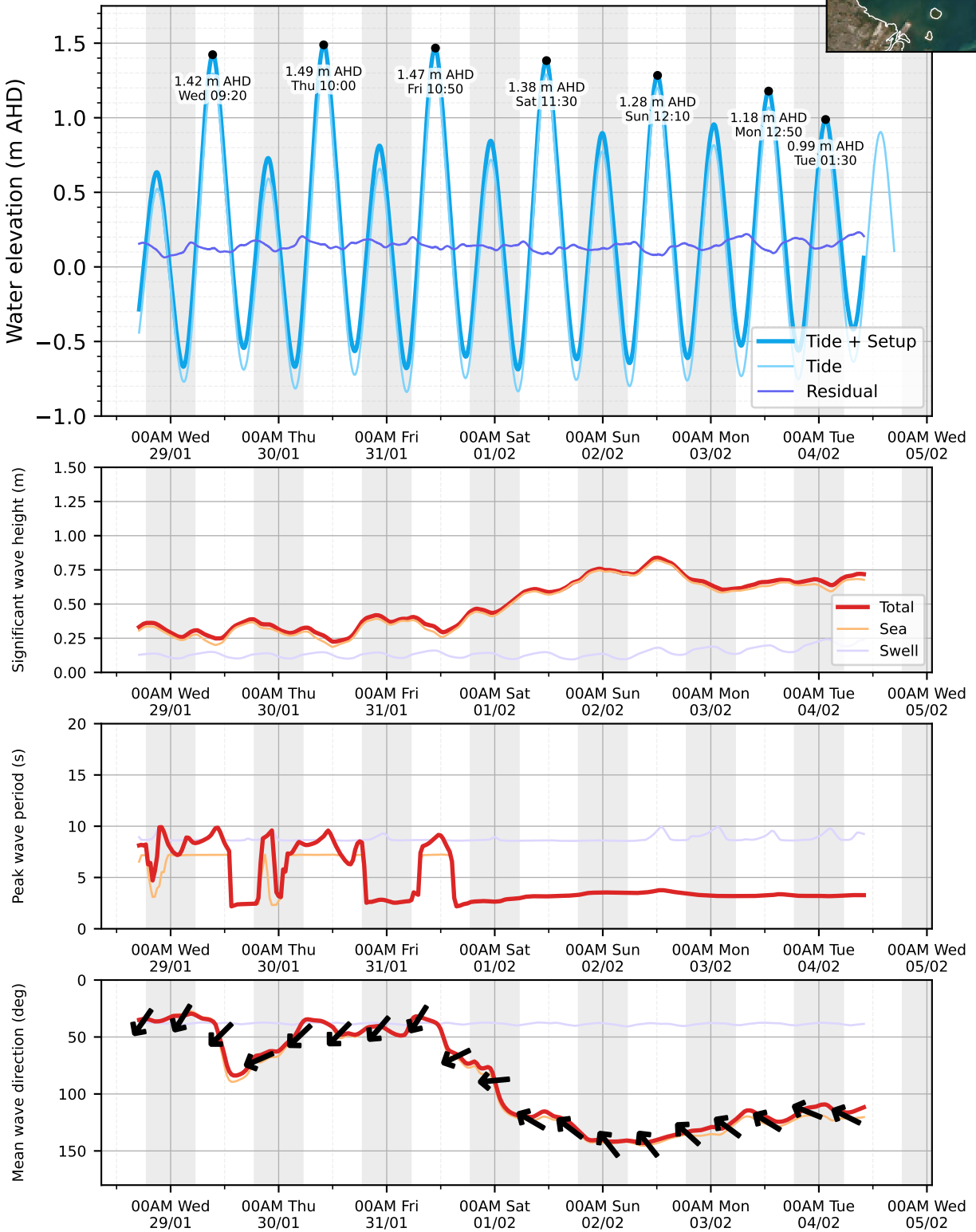
# Port nearshore wave and water level forecast

Forecast generated at 06:59AM Tue 28 Jan 2025



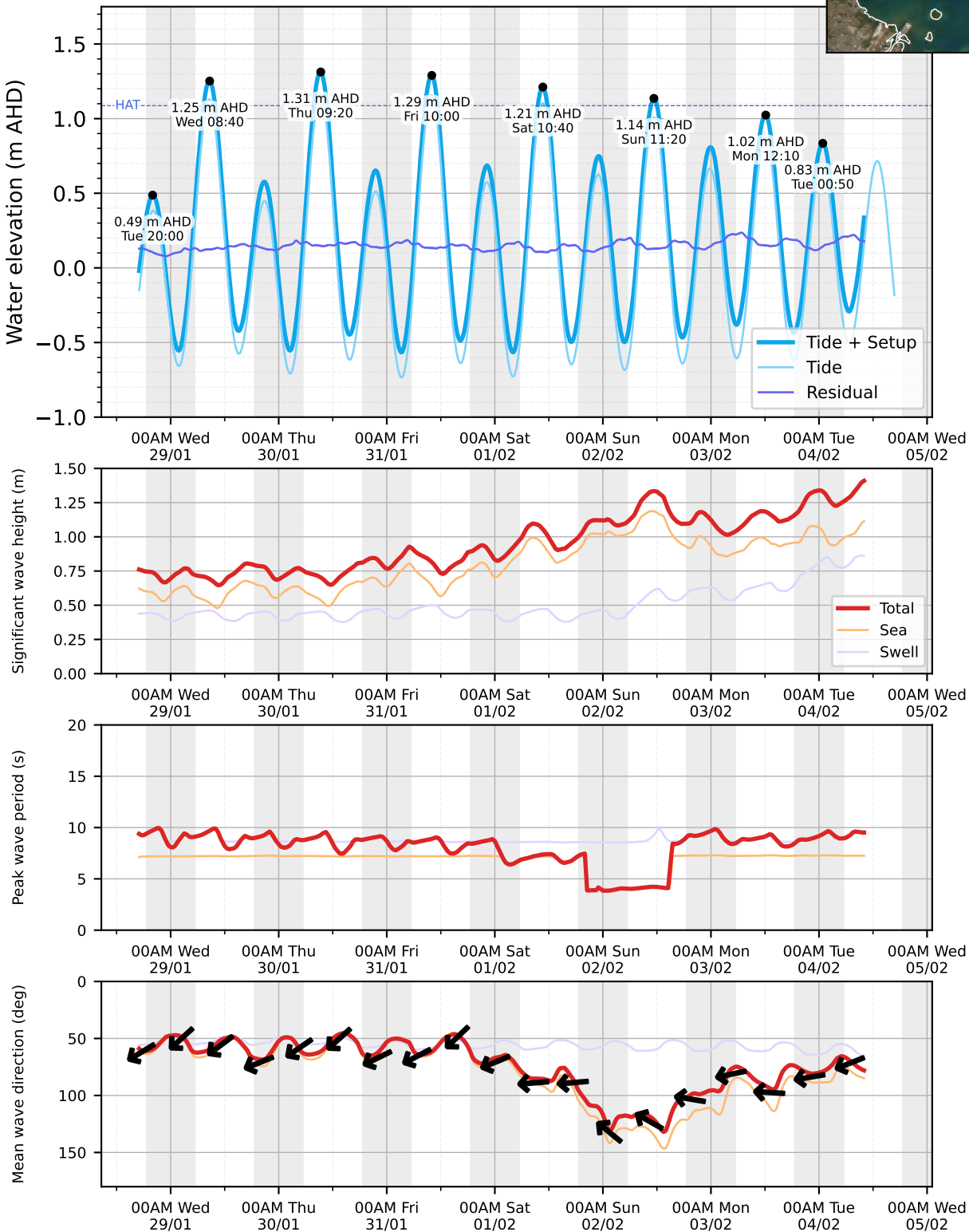
# MarinePark nearshore wave and water level forecast

Forecast generated at 06:59AM Tue 28 Jan 2025



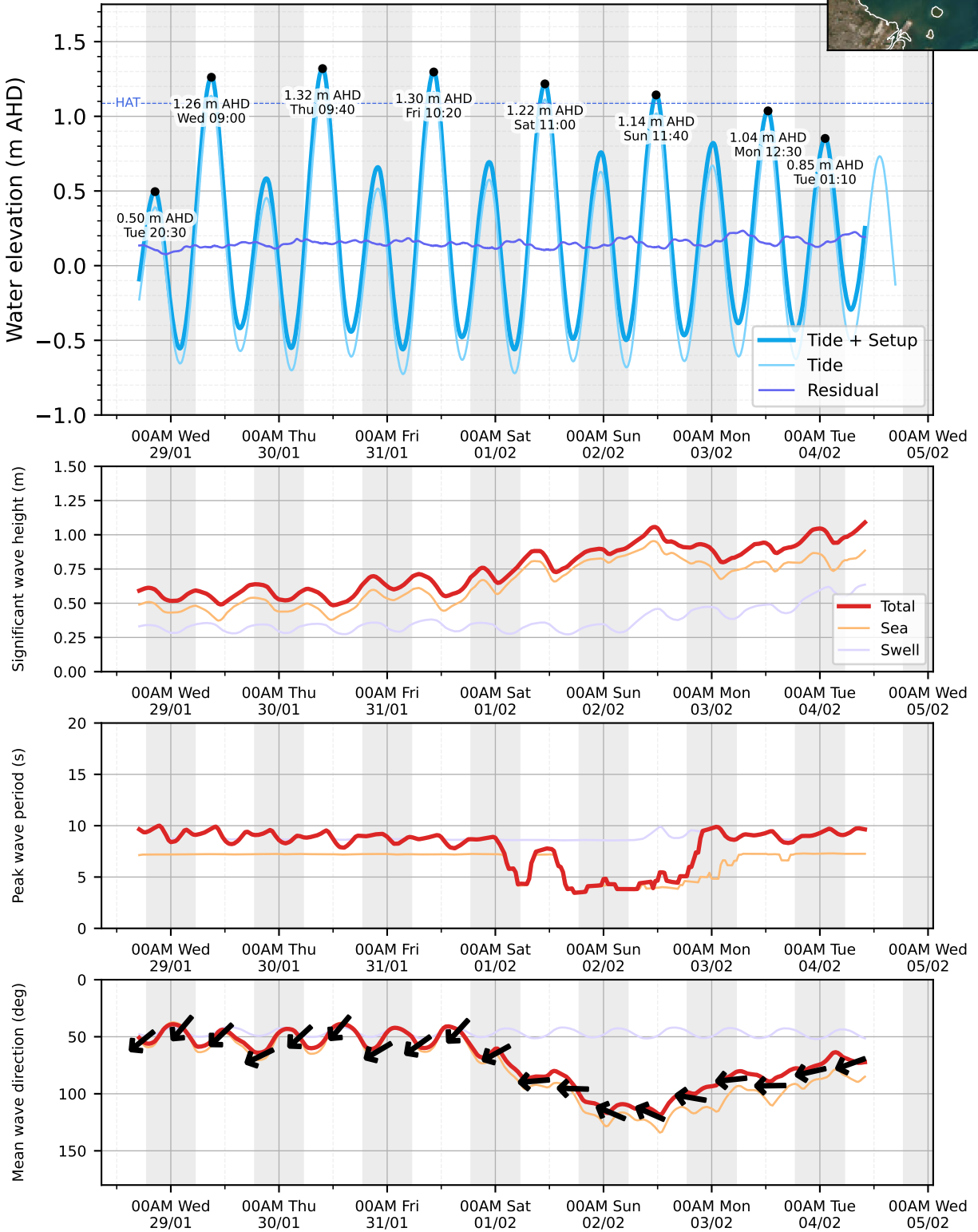
# NorthernWoorim nearshore wave and water level forecast

Forecast generated at 06:59AM Tue 28 Jan 2025



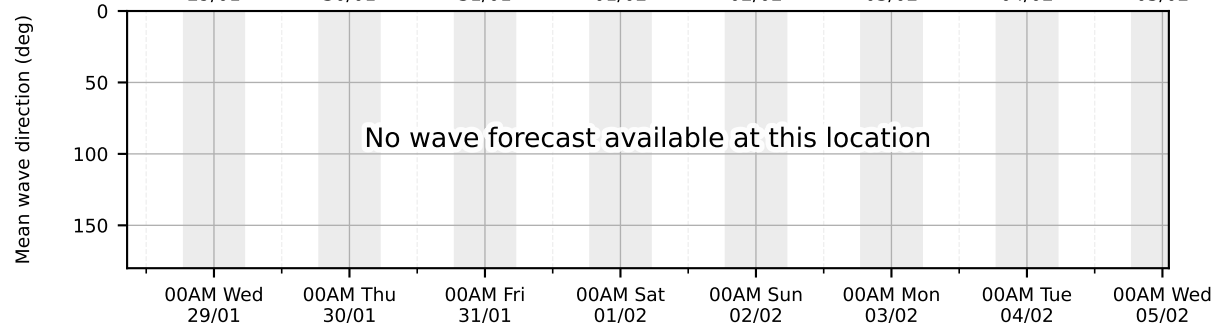
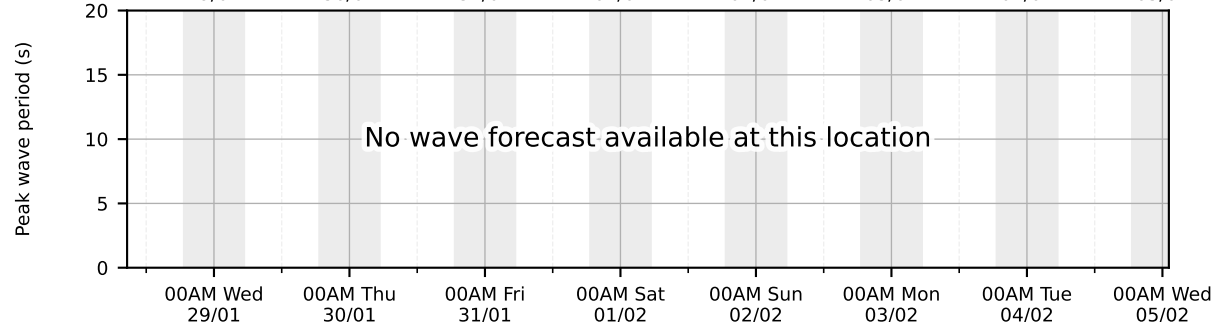
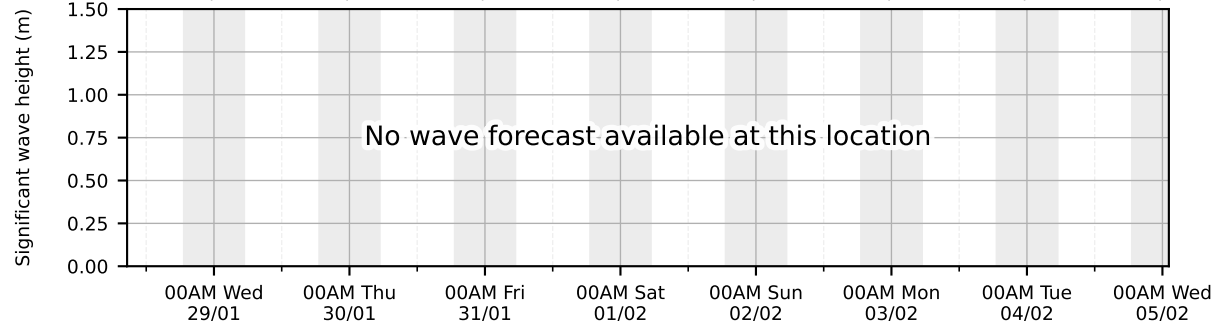
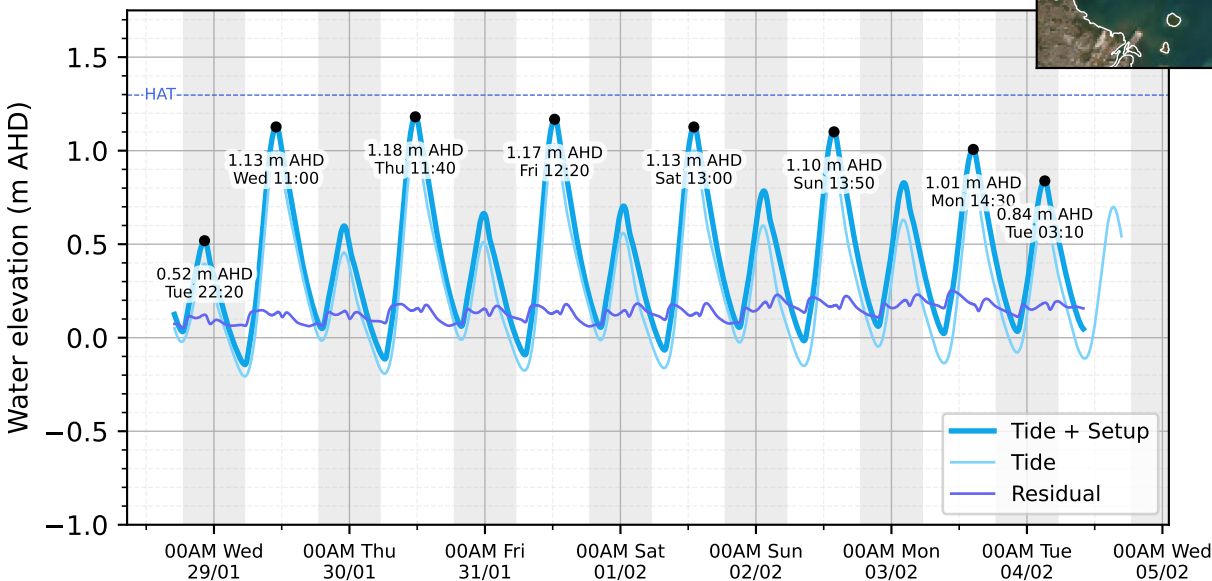
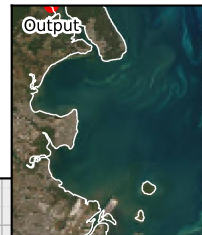
# Woorim nearshore wave and water level forecast

Forecast generated at 06:59AM Tue 28 Jan 2025



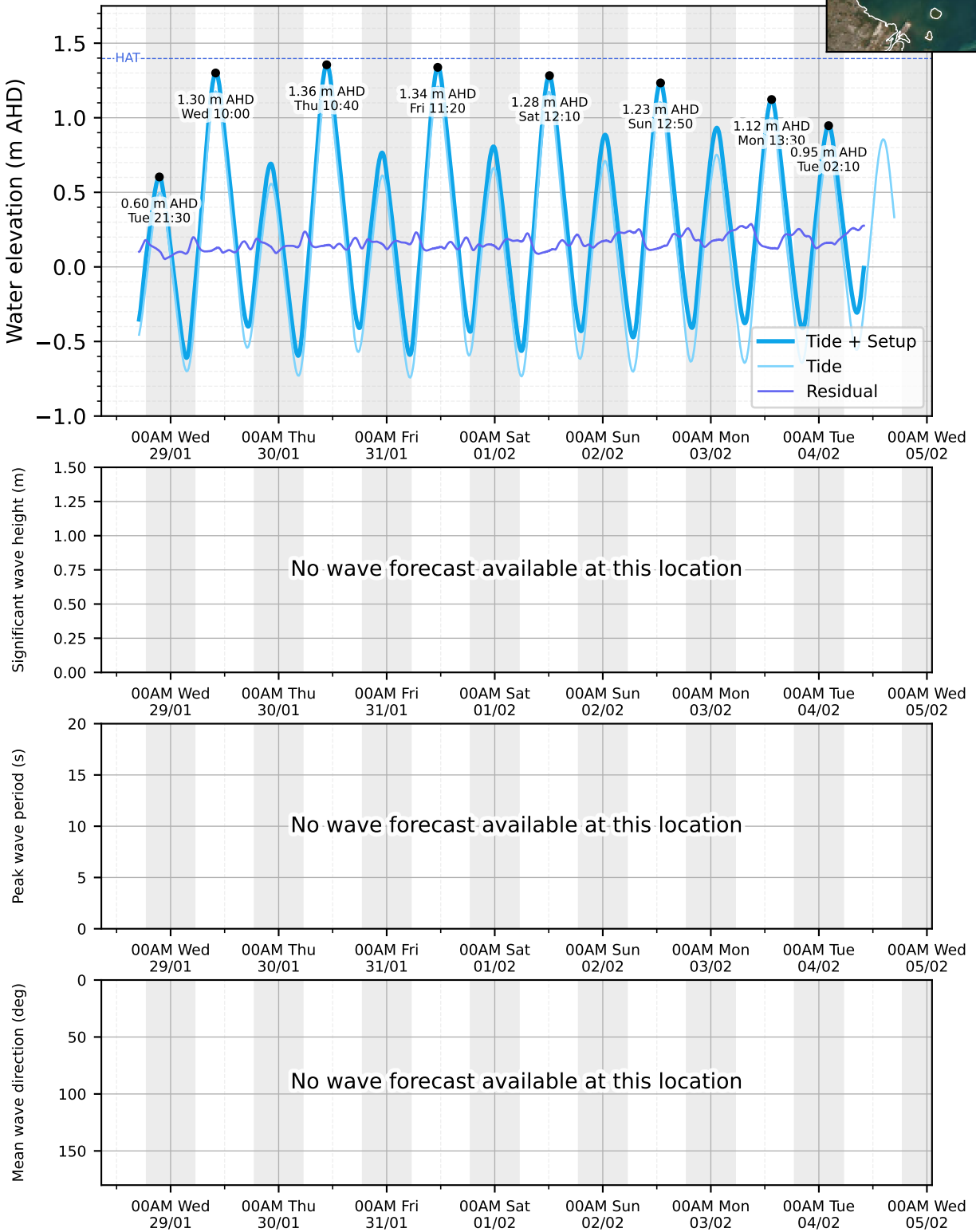
# Donnybrook nearshore wave and water level forecast

Forecast generated at 07:00AM Tue 28 Jan 2025



# Toorbul nearshore wave and water level forecast

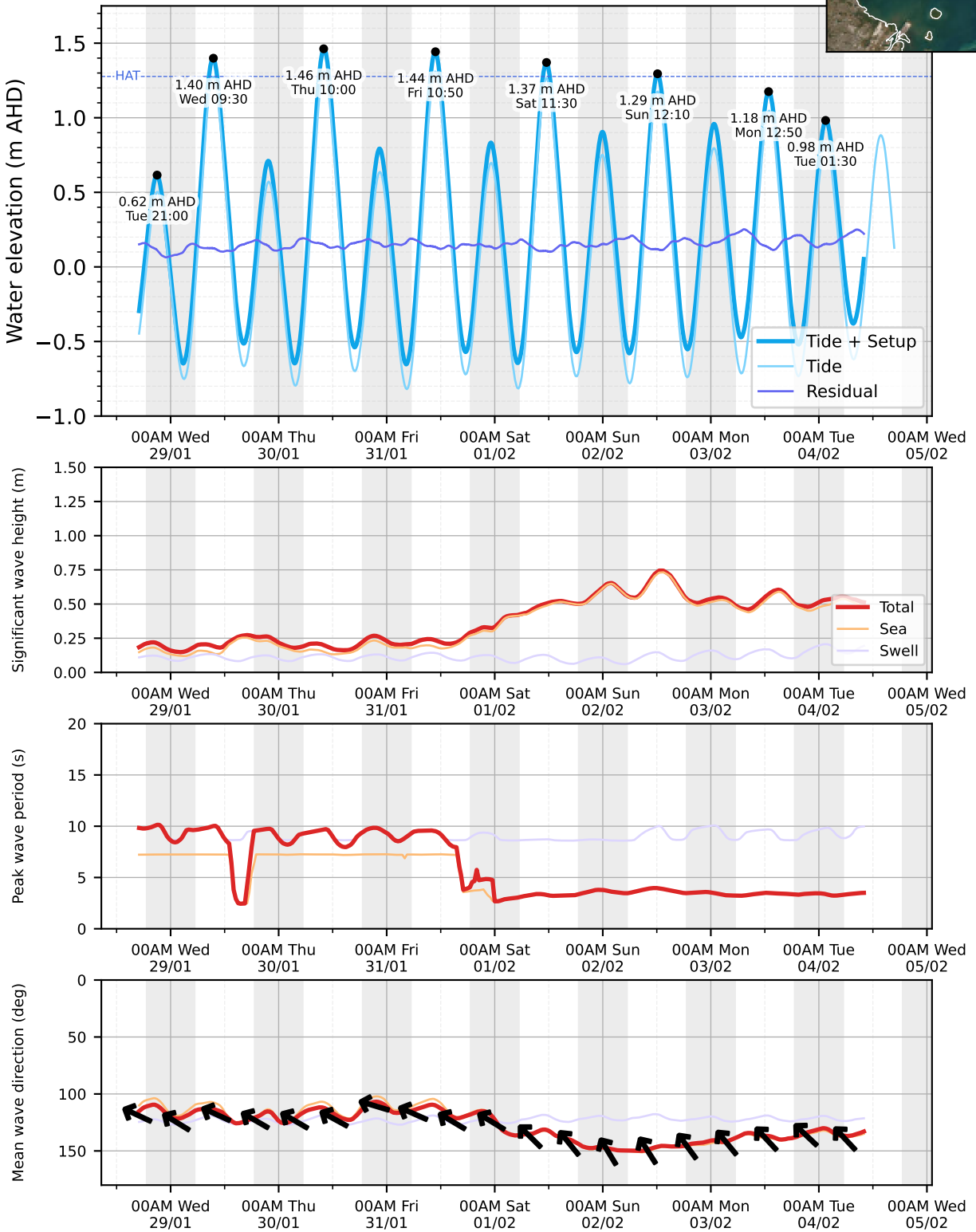
Forecast generated at 07:00AM Tue 28 Jan 2025





# RedBeach nearshore wave and water level forecast

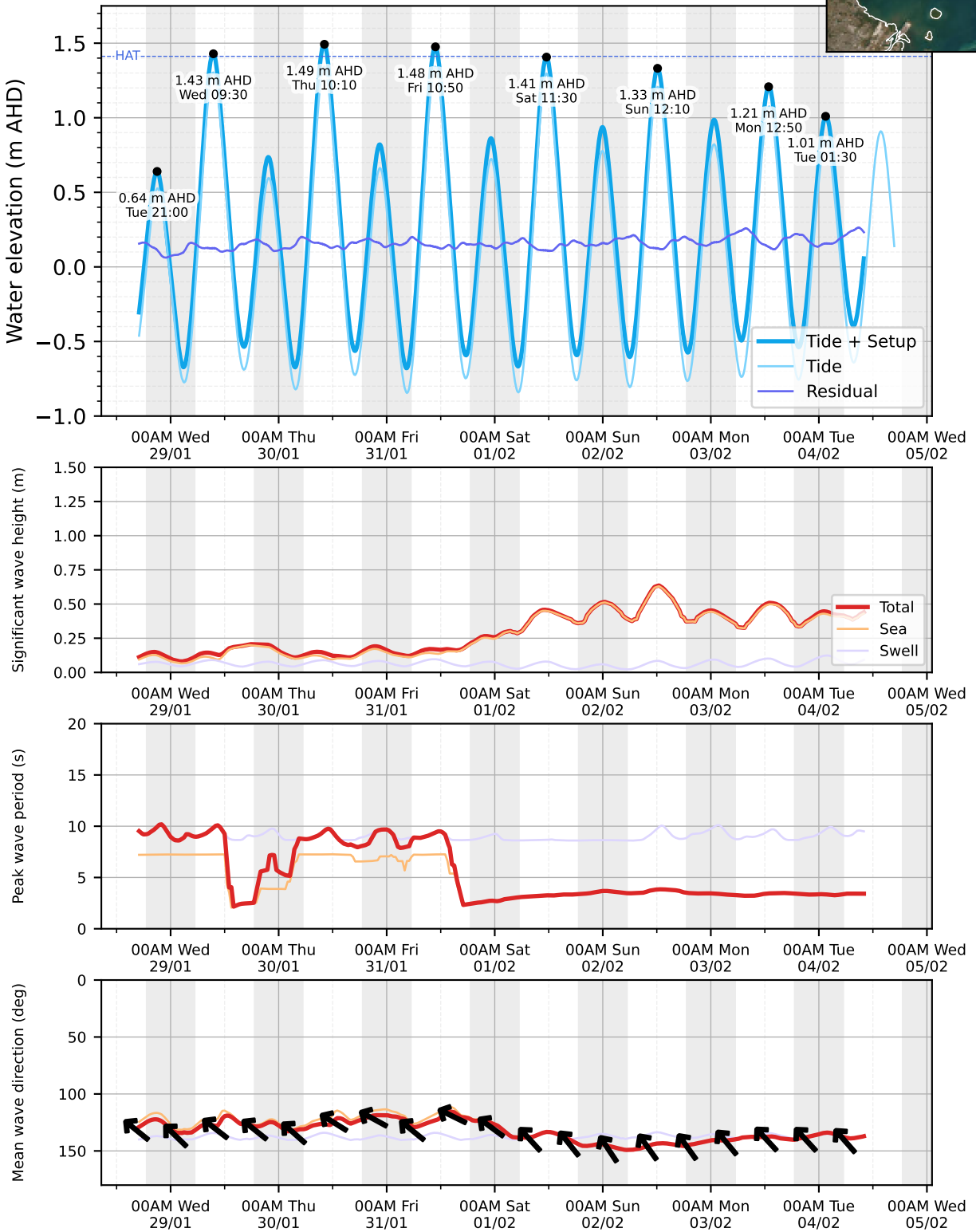
Forecast generated at 07:00AM Tue 28 Jan 2025





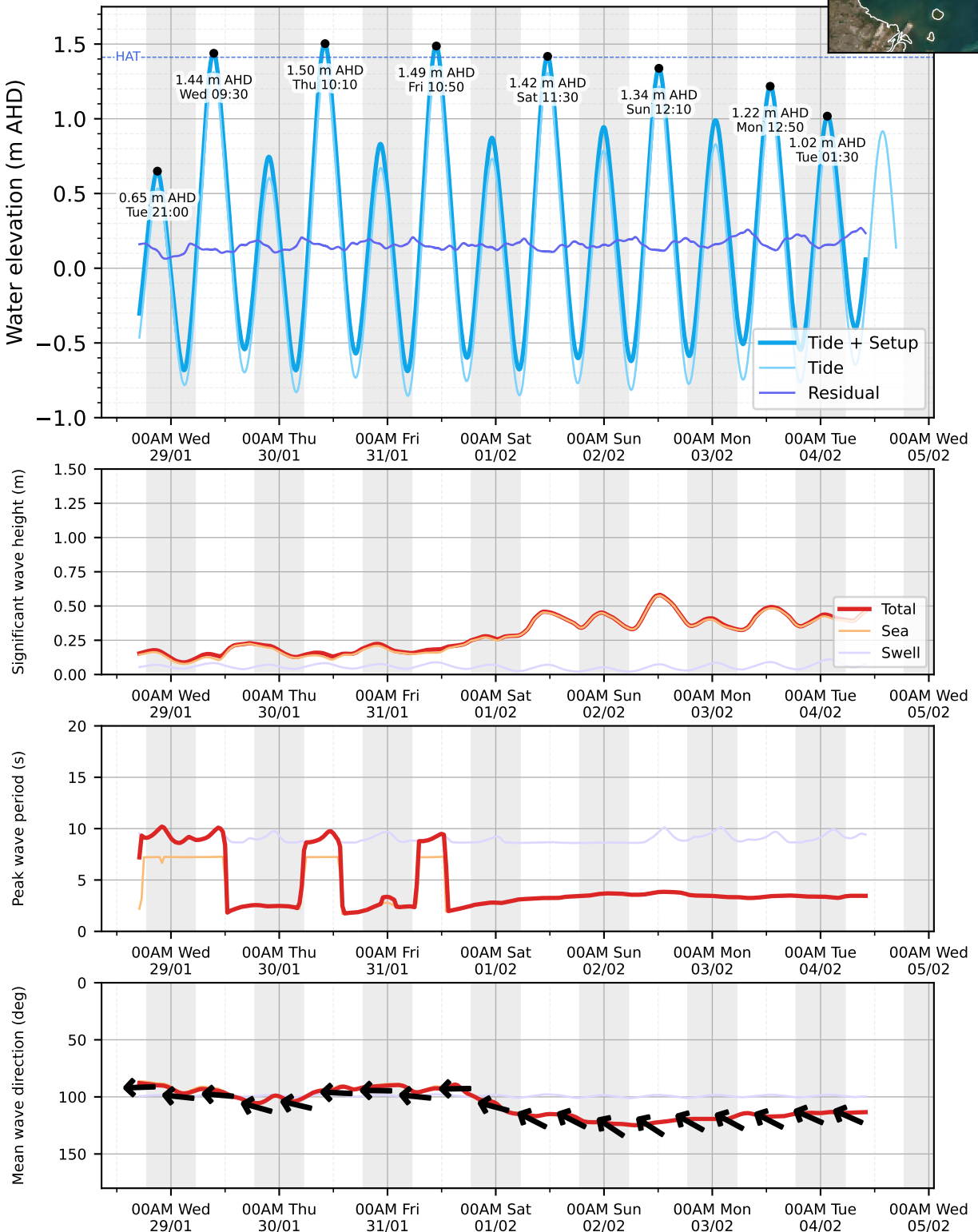
# GodwinBeach nearshore wave and water level forecast

Forecast generated at 07:00AM Tue 28 Jan 2025



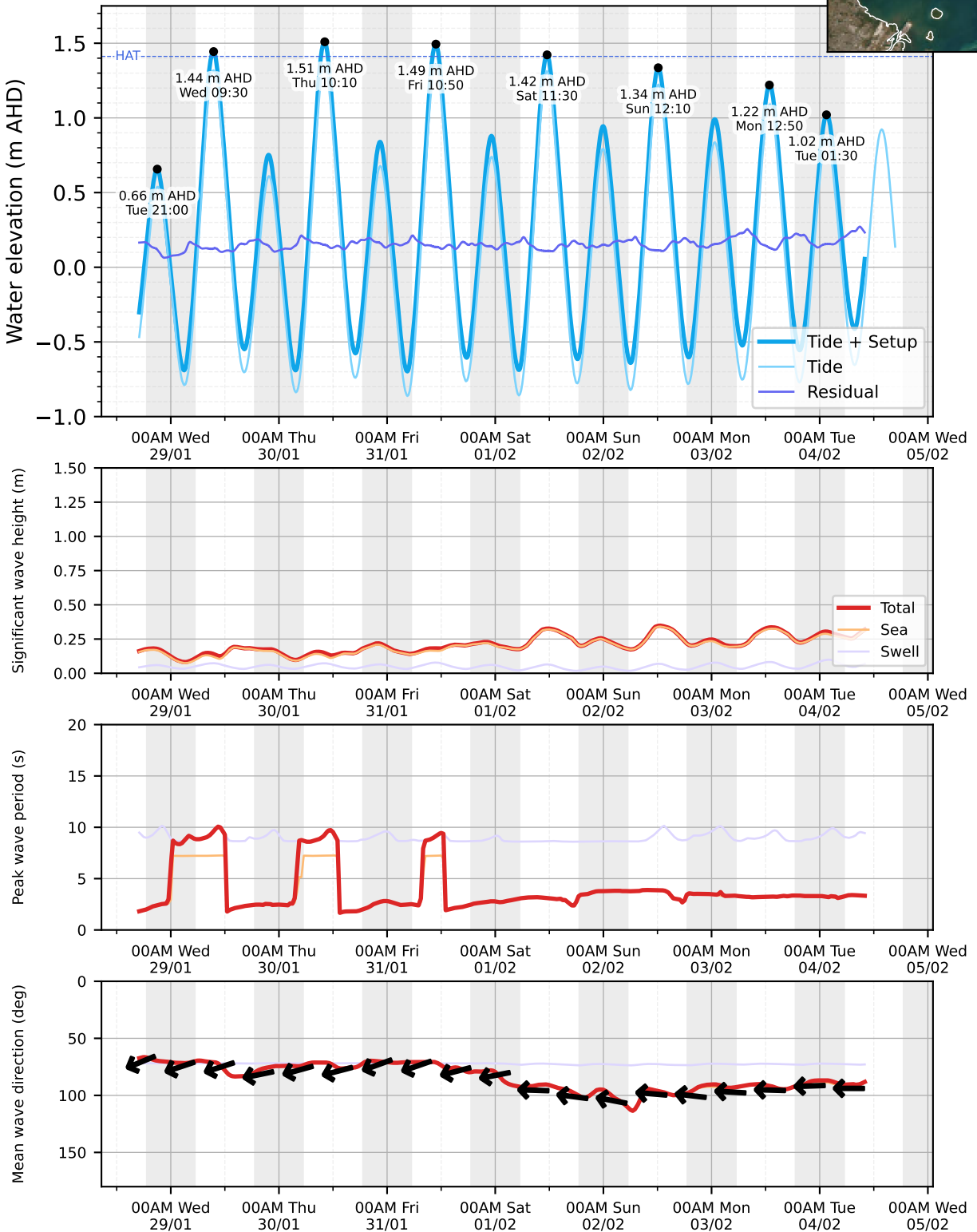
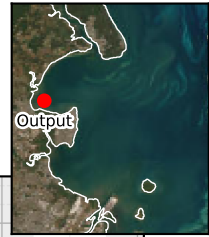
# Beachmere nearshore wave and water level forecast

Forecast generated at 07:00AM Tue 28 Jan 2025



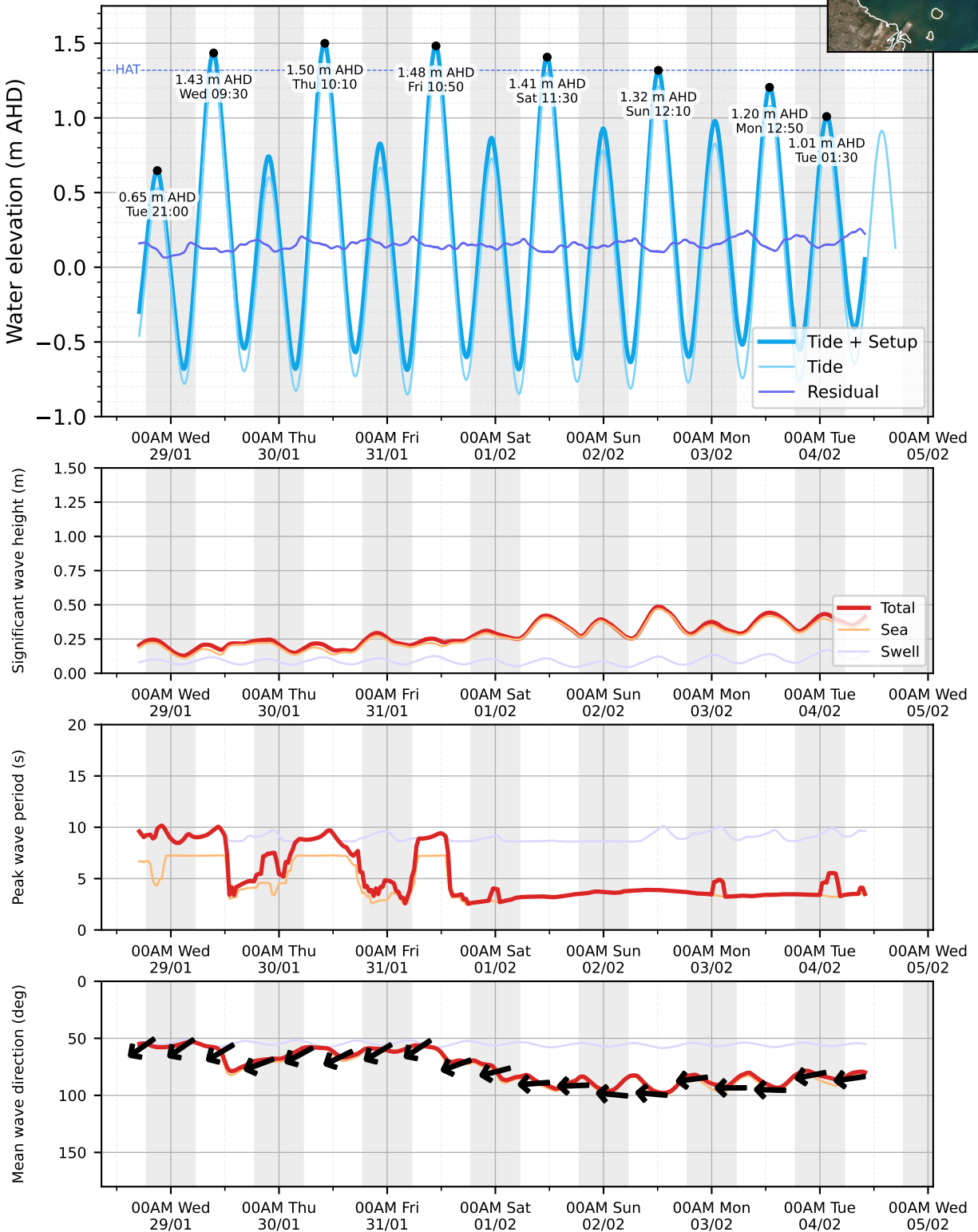
# Deception nearshore wave and water level forecast

Forecast generated at 07:00AM Tue 28 Jan 2025



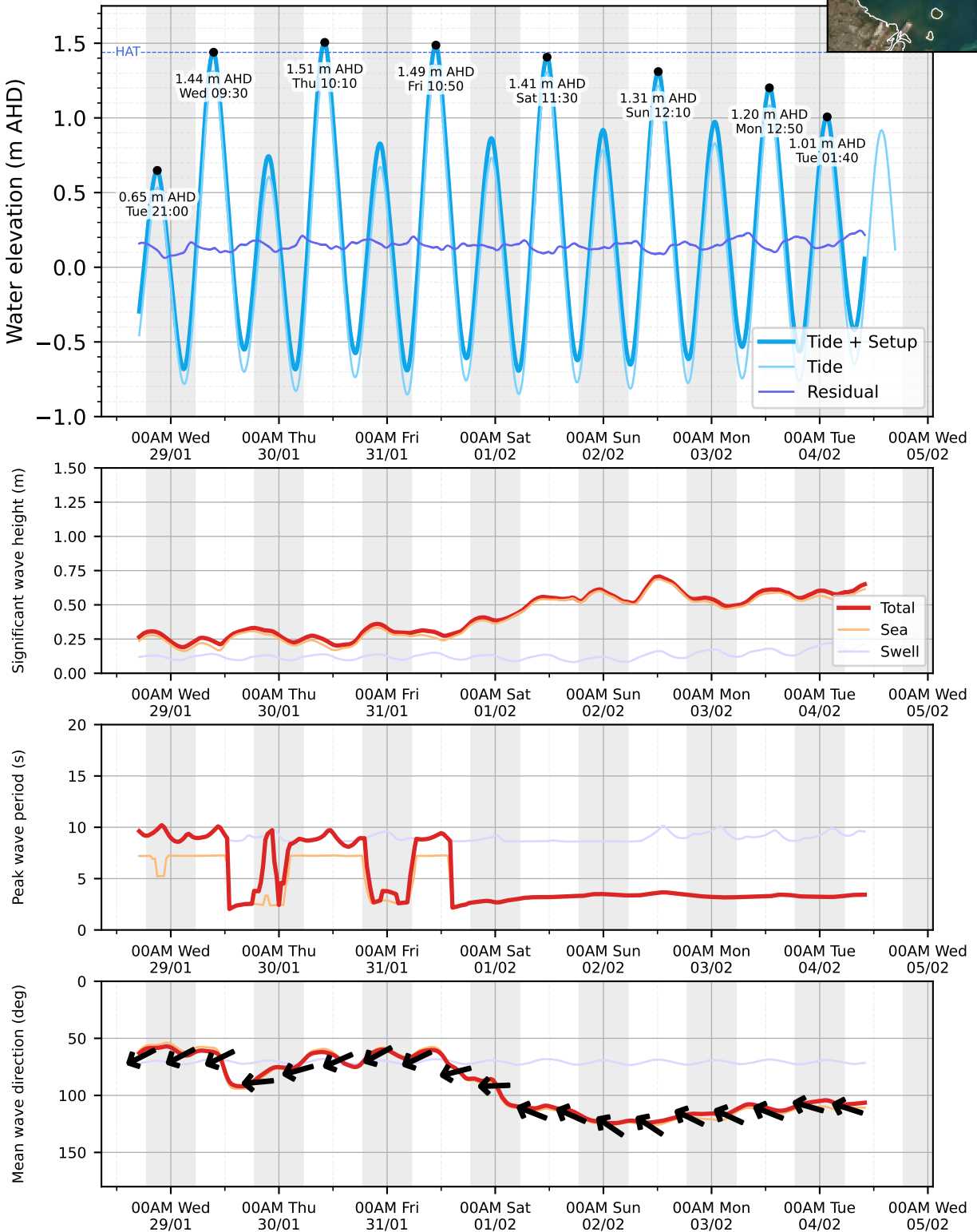
# Newport nearshore wave and water level forecast

Forecast generated at 07:01AM Tue 28 Jan 2025



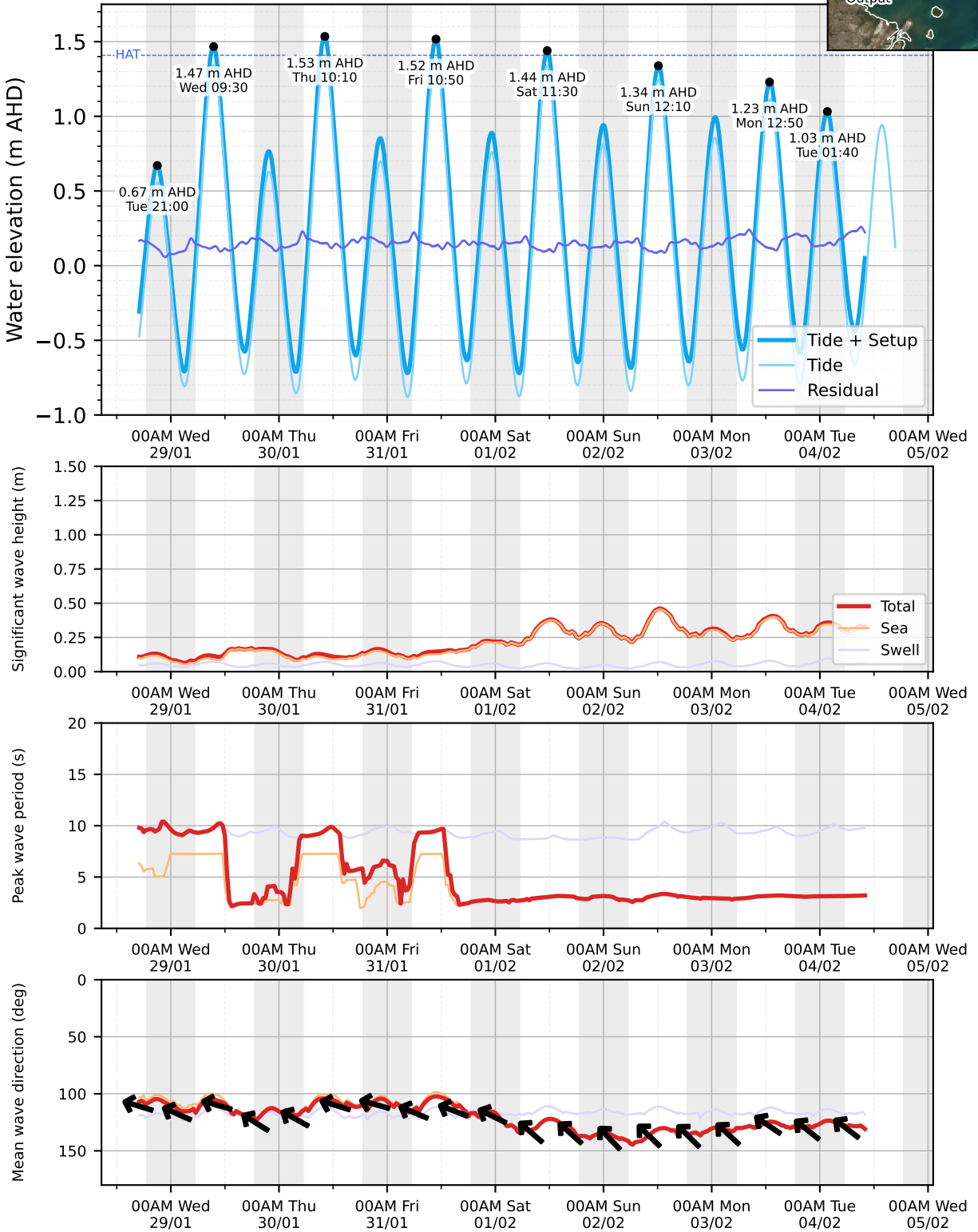
# Redcliffe nearshore wave and water level forecast

Forecast generated at 07:01AM Tue 28 Jan 2025



# Clontarf nearshore wave and water level forecast

Forecast generated at 07:01AM Tue 28 Jan 2025



# Brighton nearshore wave and water level forecast

Forecast generated at 07:01AM Tue 28 Jan 2025

