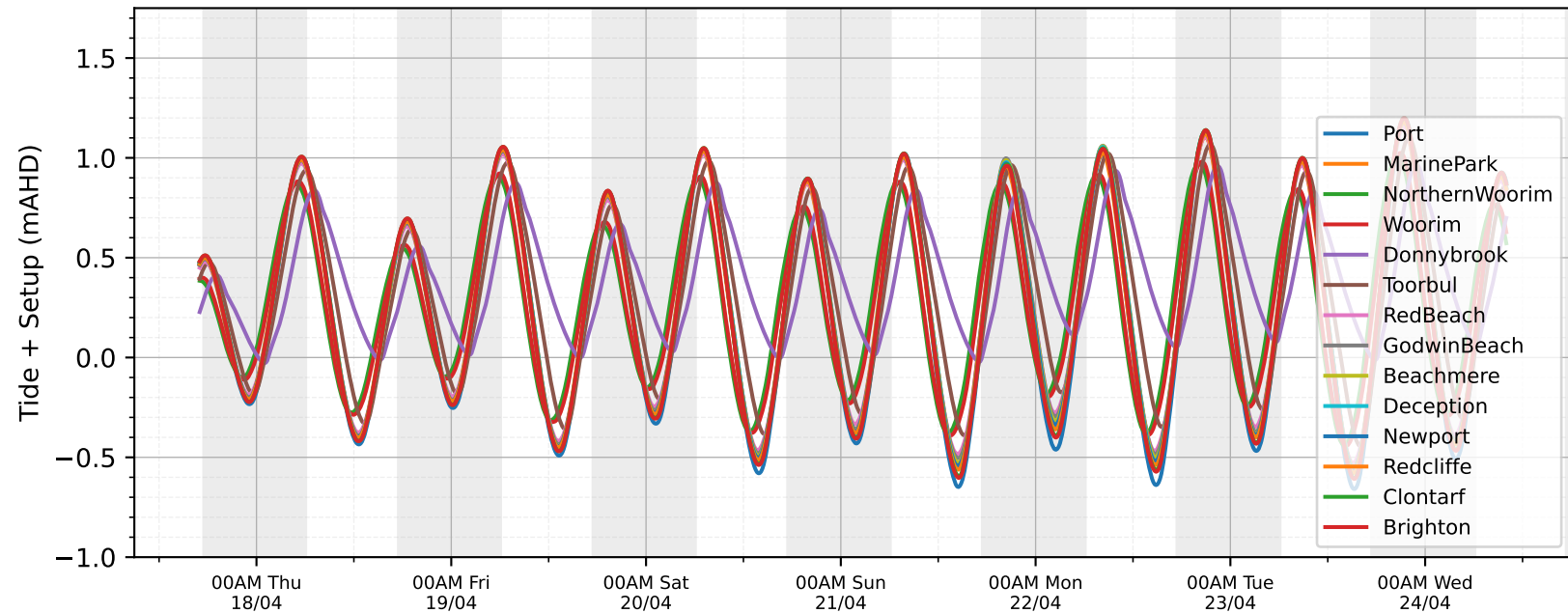


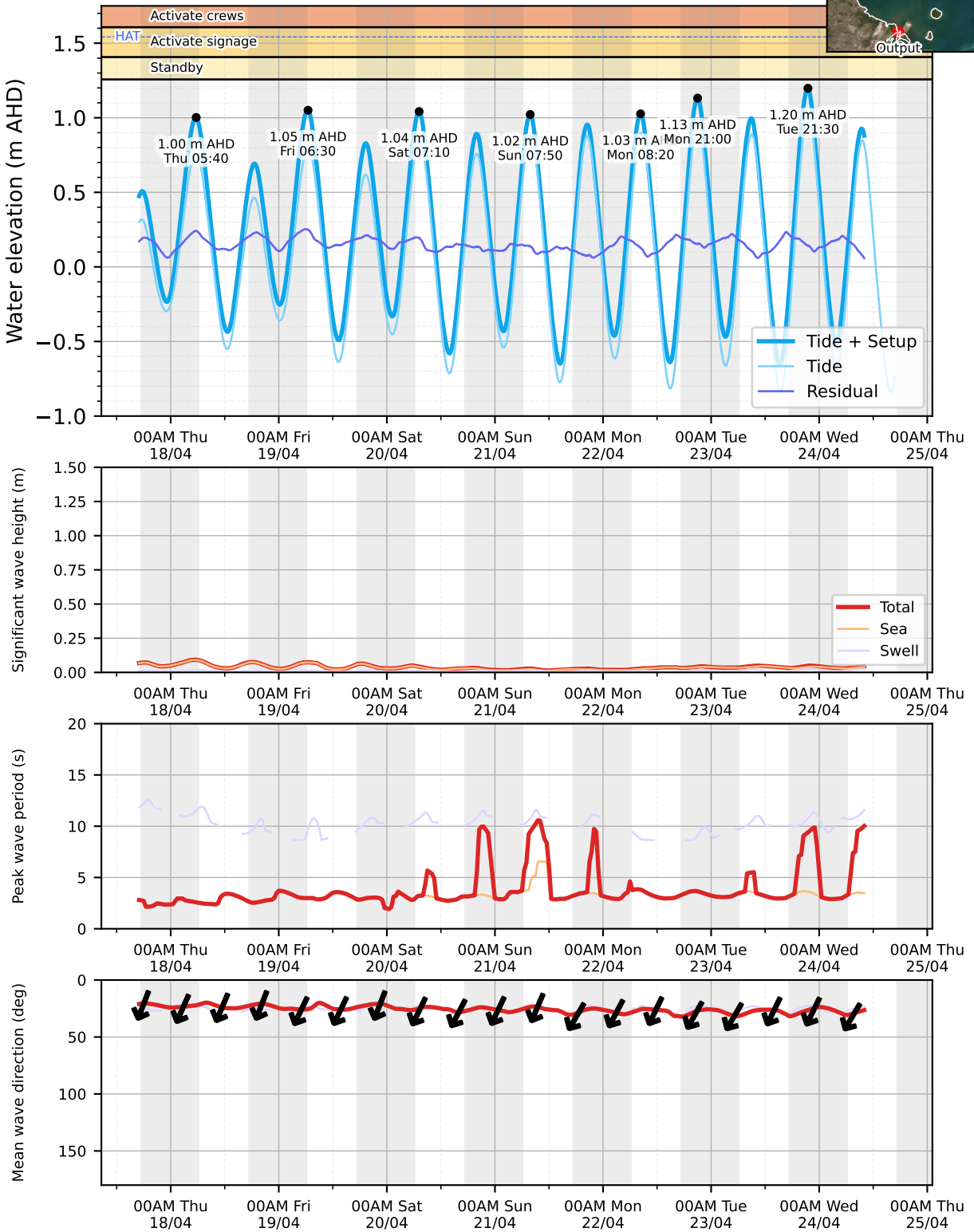
# Nearshore water level forecast

Forecast generated at 06:59AM Wed 17 Apr 2024



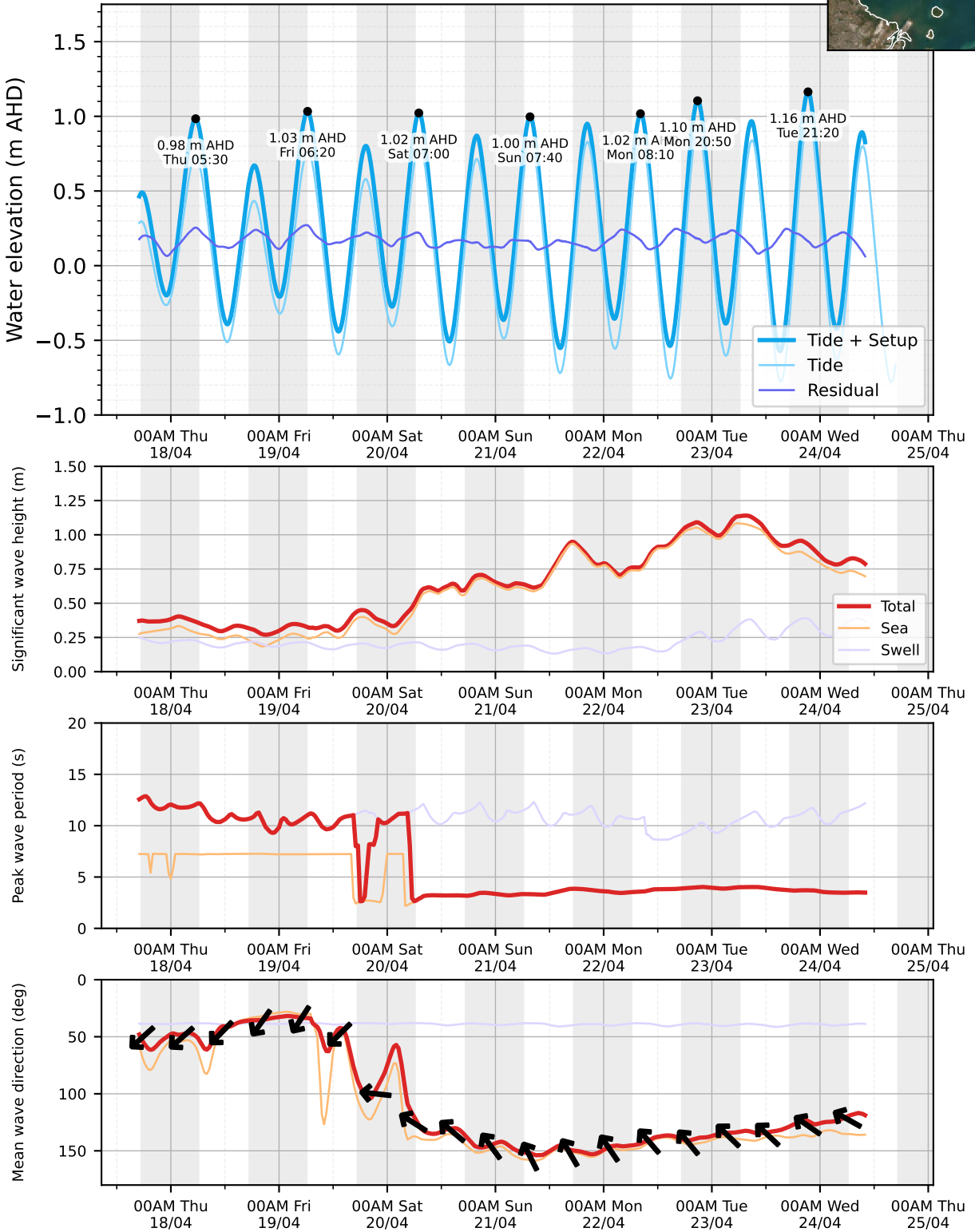
# Port nearshore wave and water level forecast

Forecast generated at 06:59AM Wed 17 Apr 2024



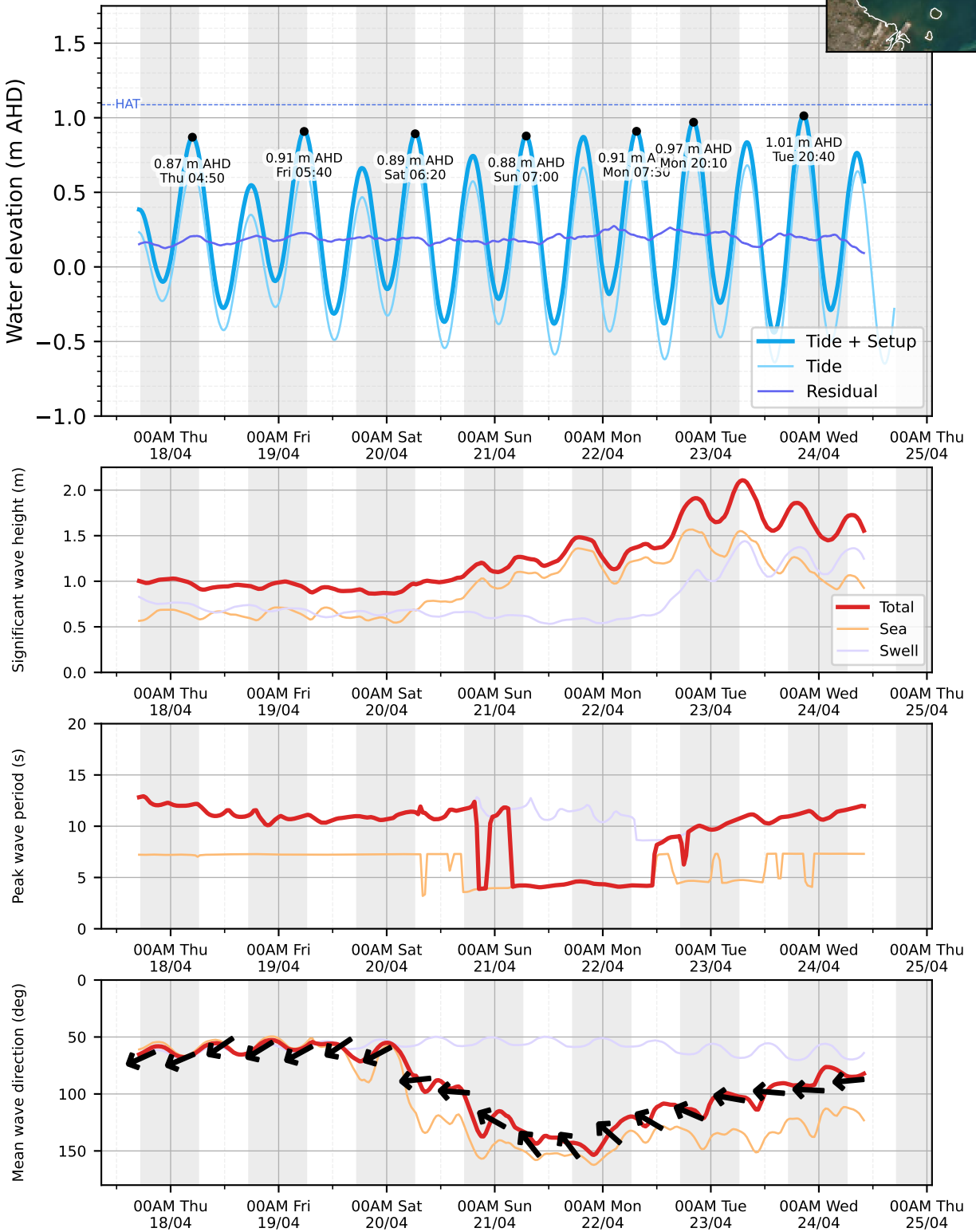
# MarinePark nearshore wave and water level forecast

Forecast generated at 06:59AM Wed 17 Apr 2024



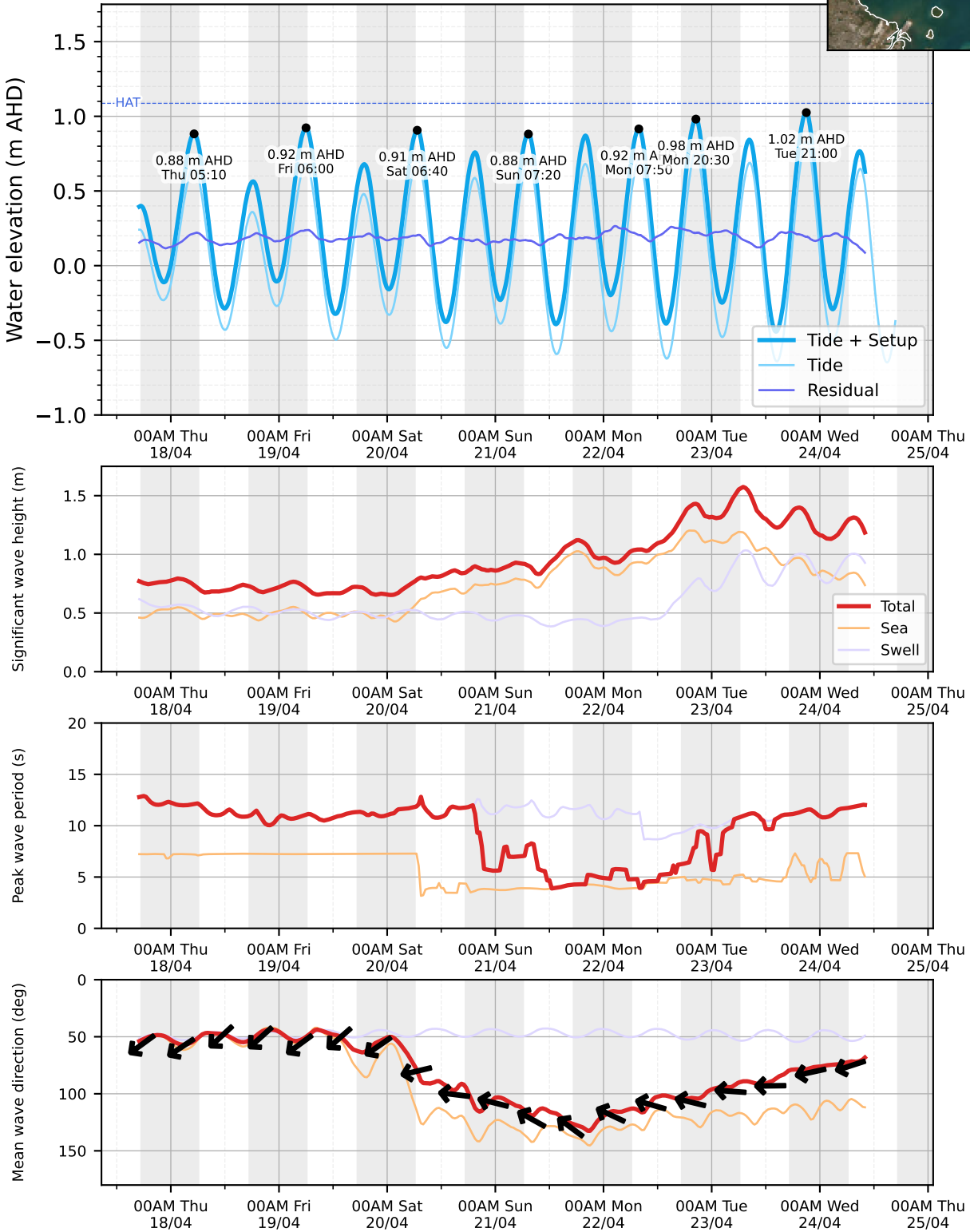
# NorthernWoorim nearshore wave and water level forecast

Forecast generated at 06:59AM Wed 17 Apr 2024



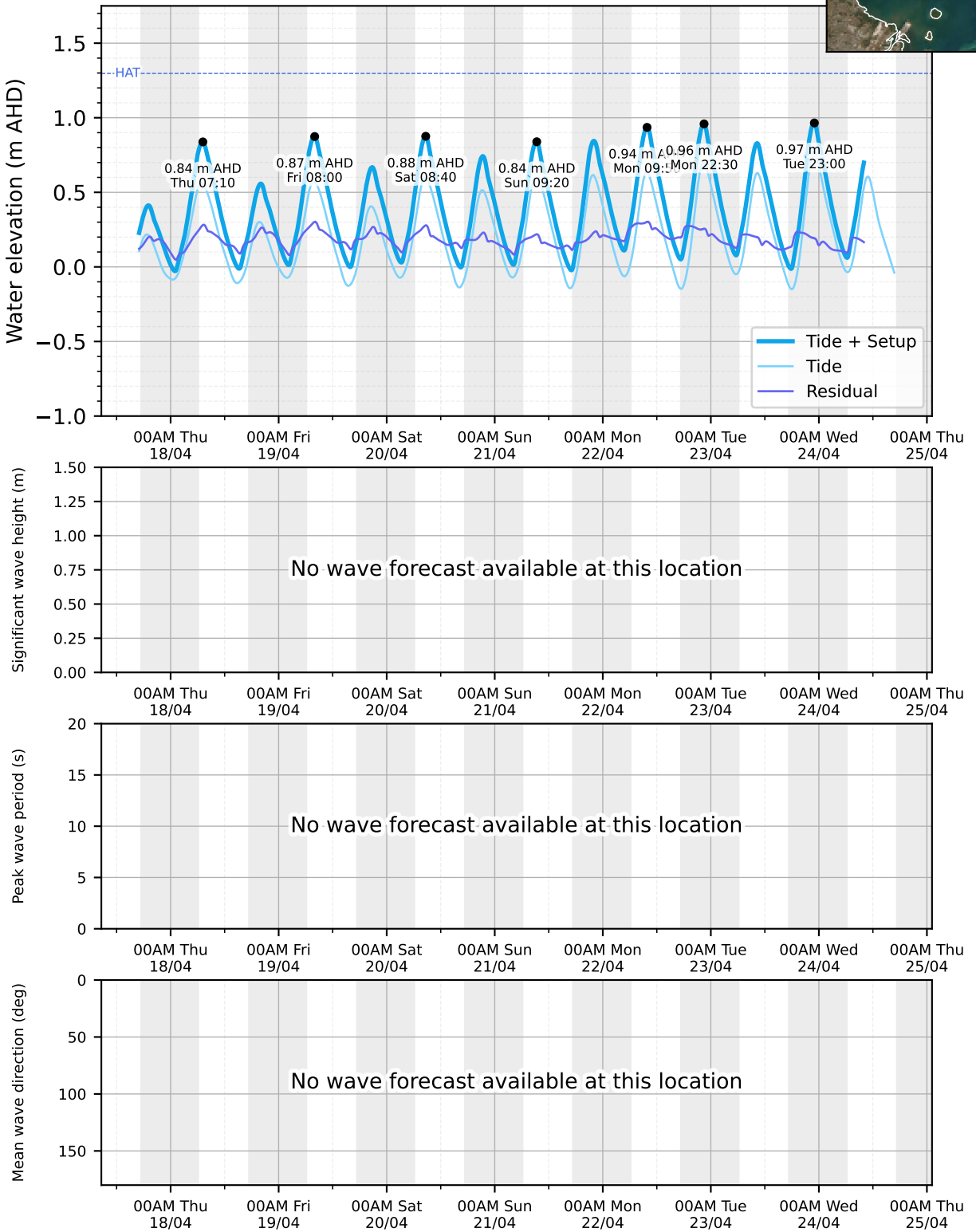
# Woorim nearshore wave and water level forecast

Forecast generated at 06:59AM Wed 17 Apr 2024



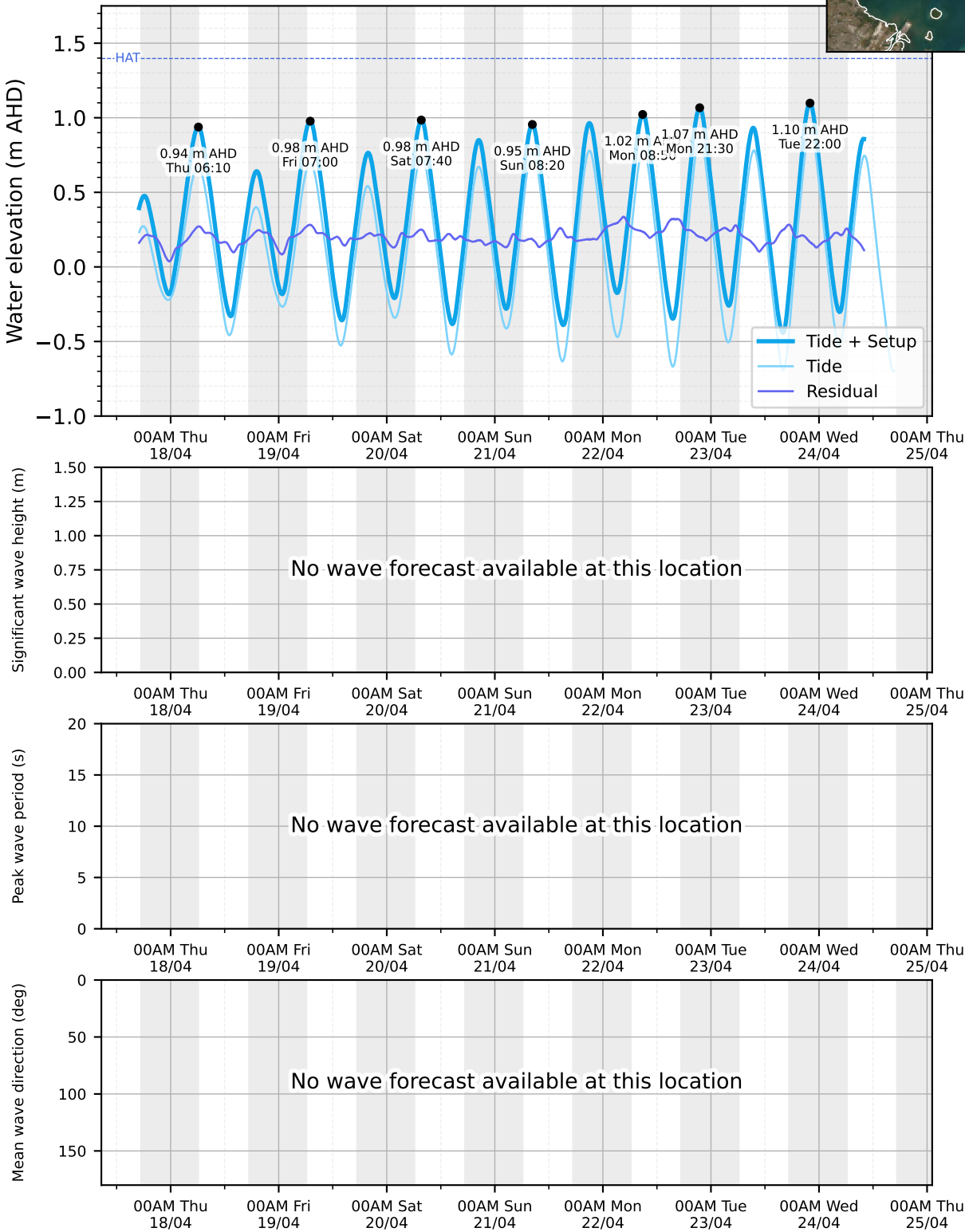
# Donnybrook nearshore wave and water level forecast

Forecast generated at 07:00AM Wed 17 Apr 2024



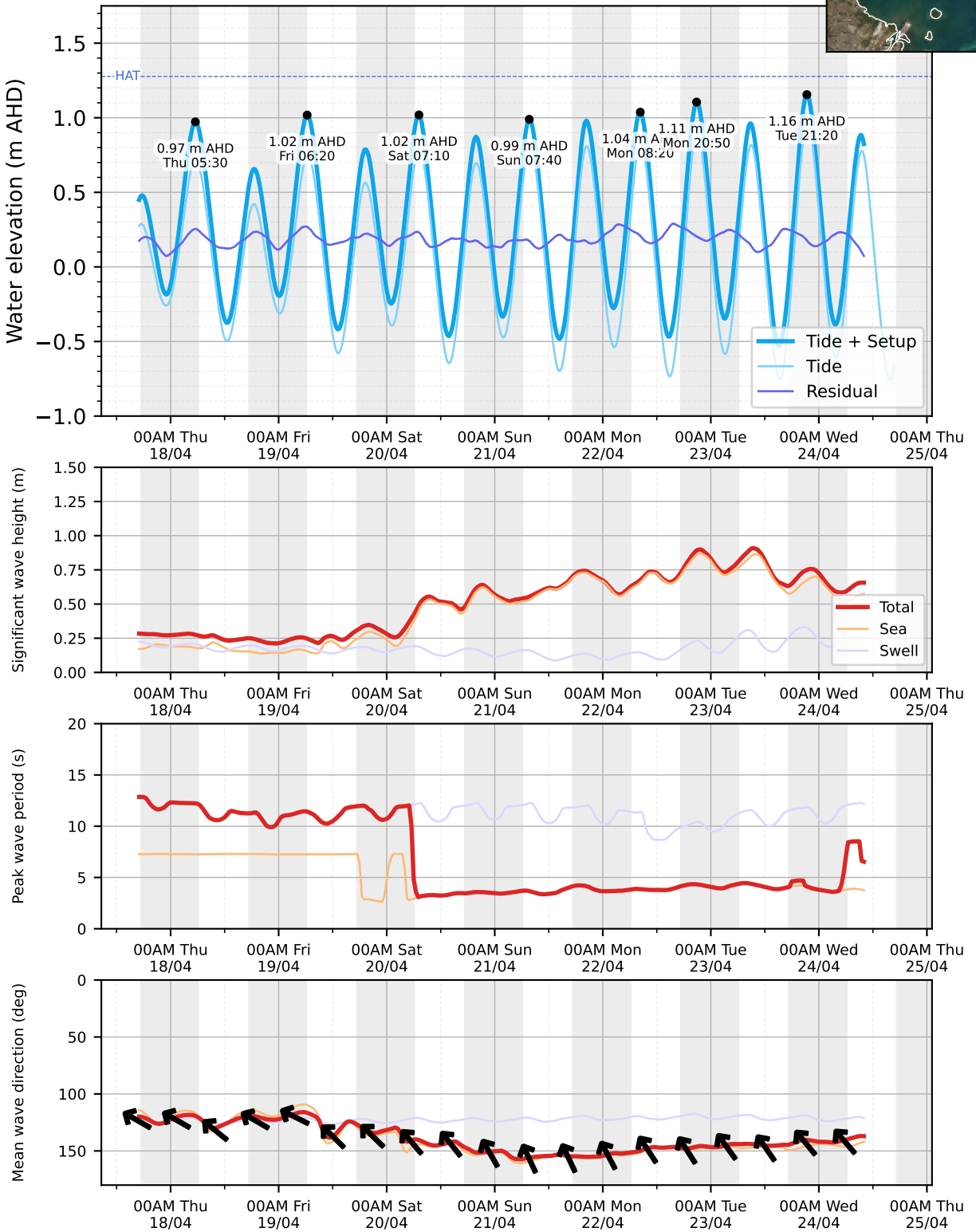
# Toorbul nearshore wave and water level forecast

Forecast generated at 07:00AM Wed 17 Apr 2024



# RedBeach nearshore wave and water level forecast

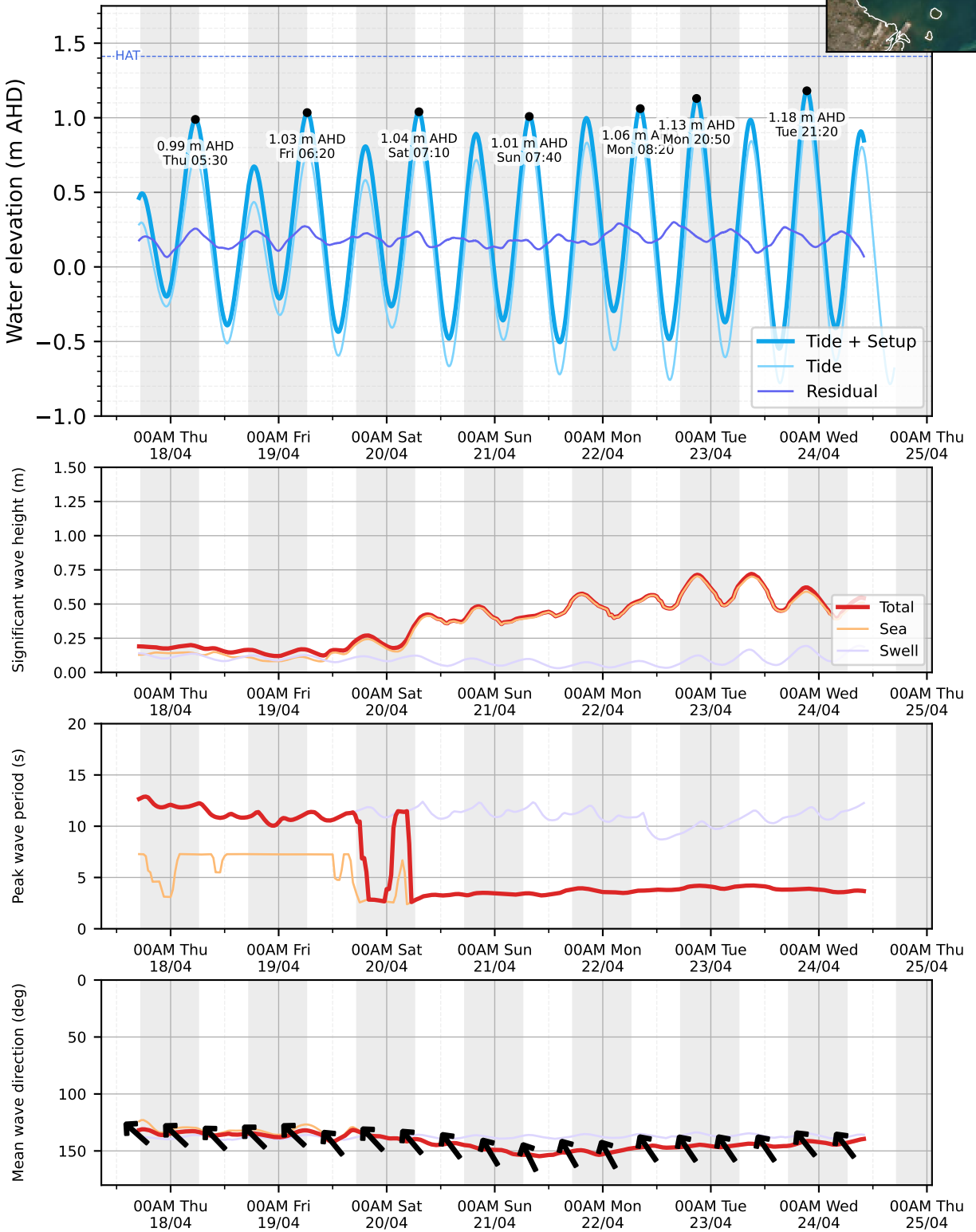
Forecast generated at 07:00AM Wed 17 Apr 2024





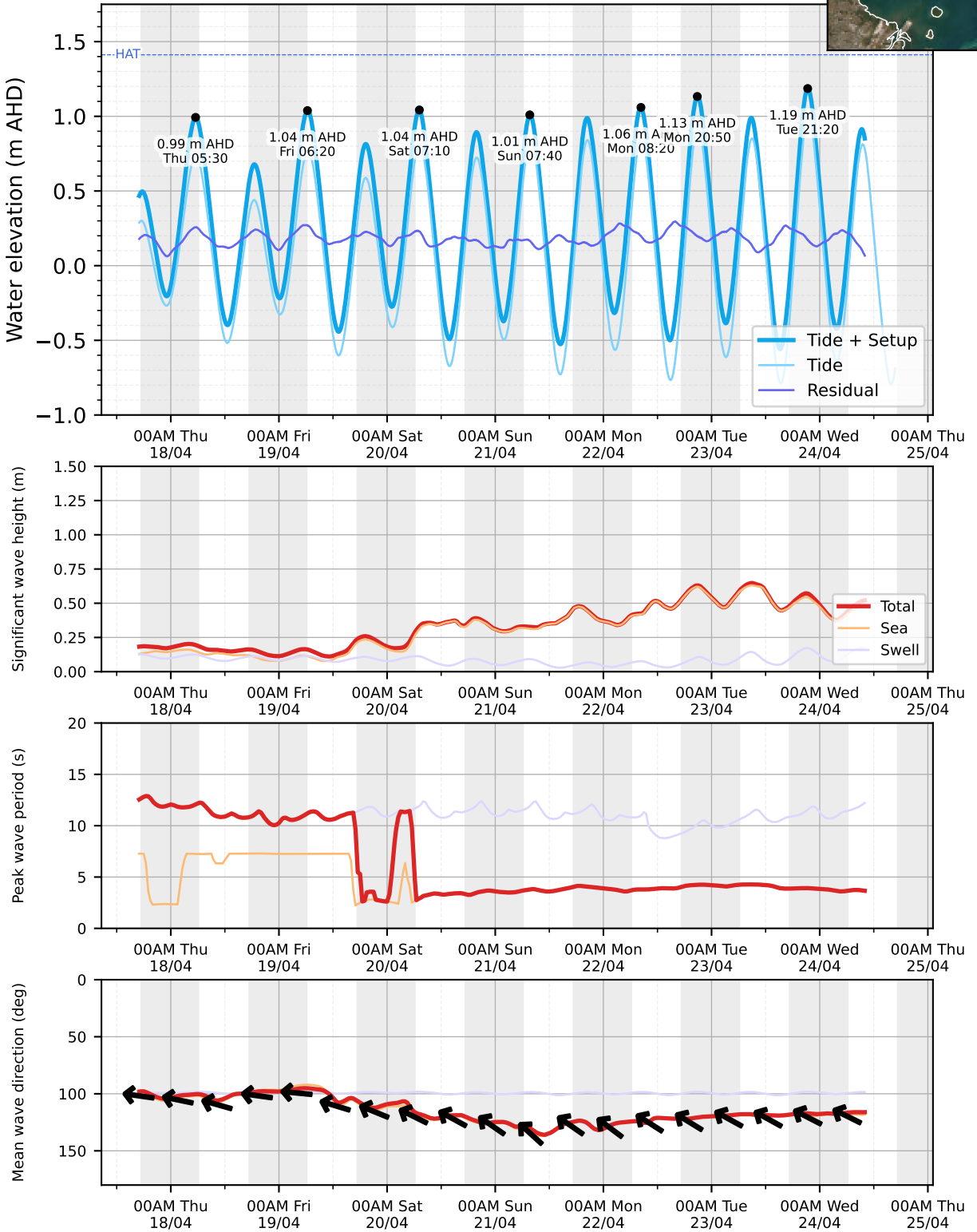
# GodwinBeach nearshore wave and water level forecast

Forecast generated at 07:00AM Wed 17 Apr 2024



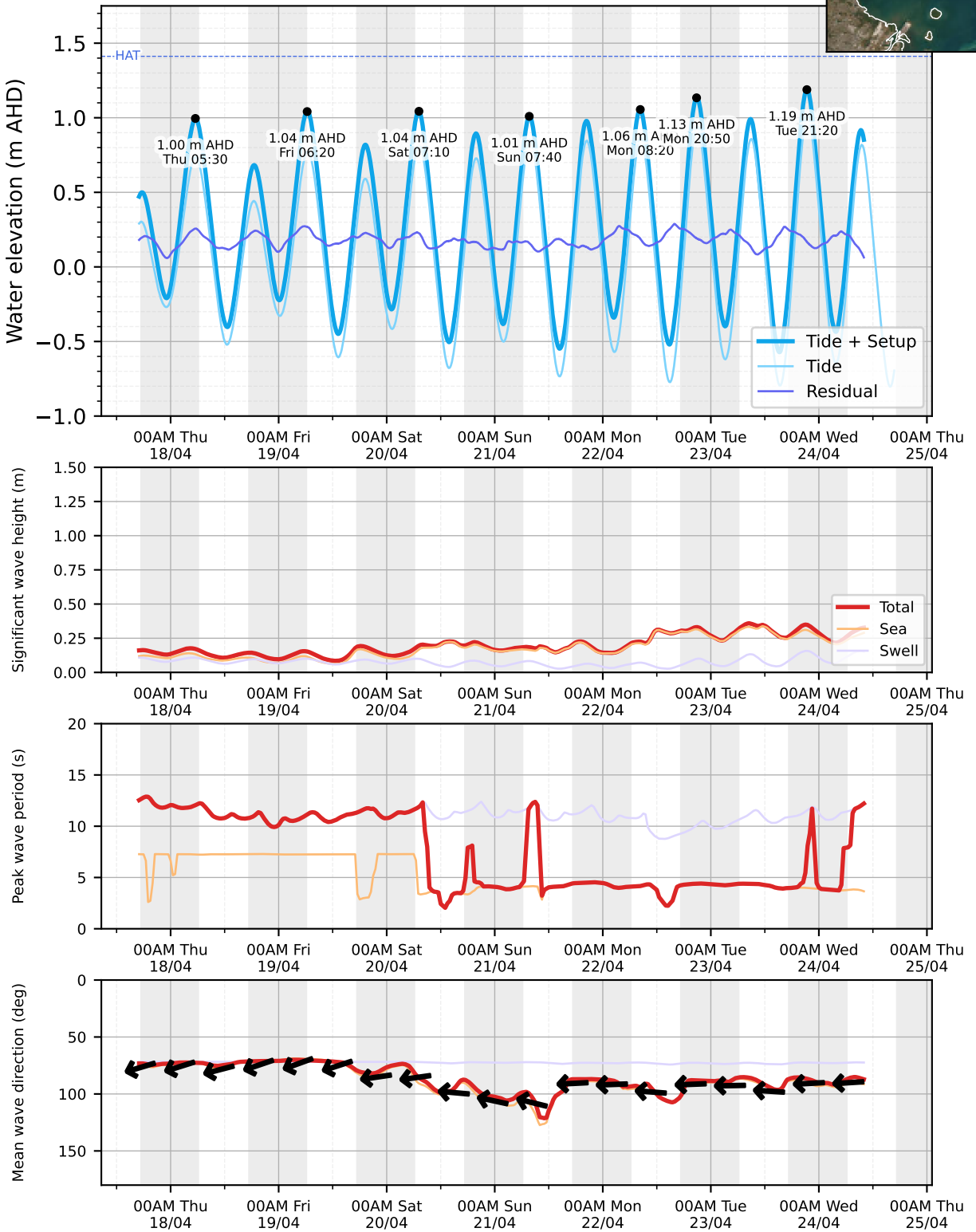
# Beachmere nearshore wave and water level forecast

Forecast generated at 07:00AM Wed 17 Apr 2024



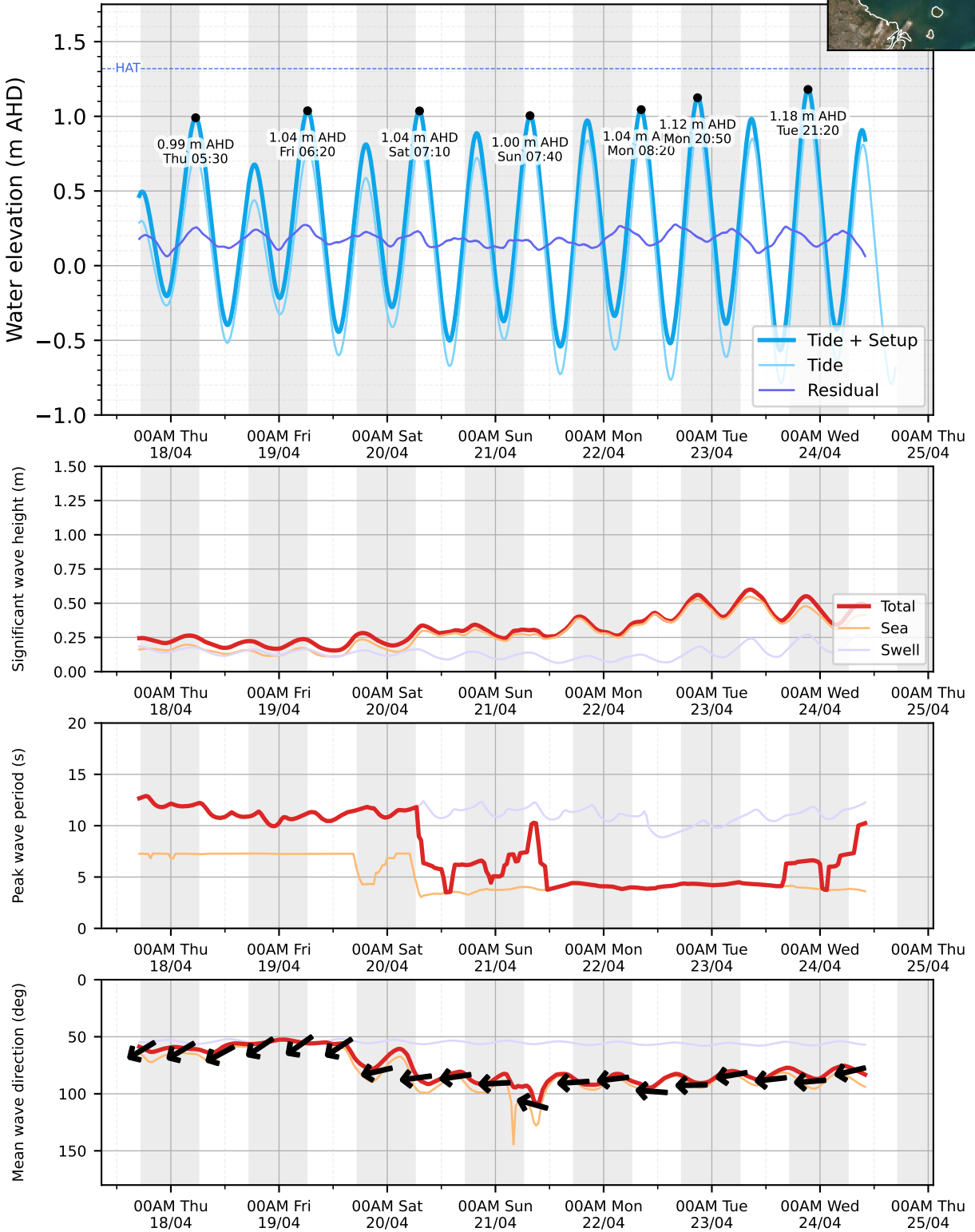
# Deception nearshore wave and water level forecast

Forecast generated at 07:00AM Wed 17 Apr 2024



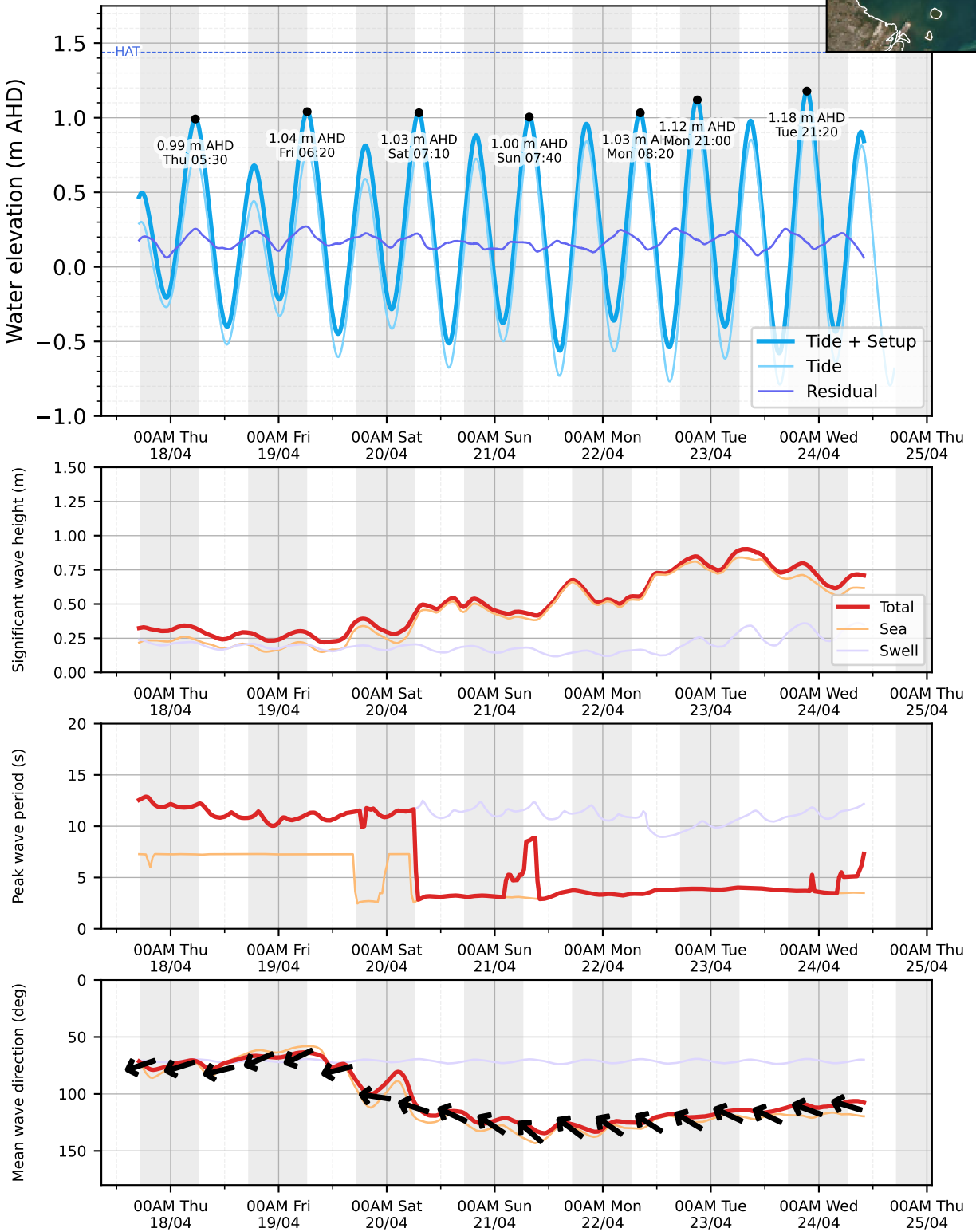
# Newport nearshore wave and water level forecast

Forecast generated at 07:01AM Wed 17 Apr 2024



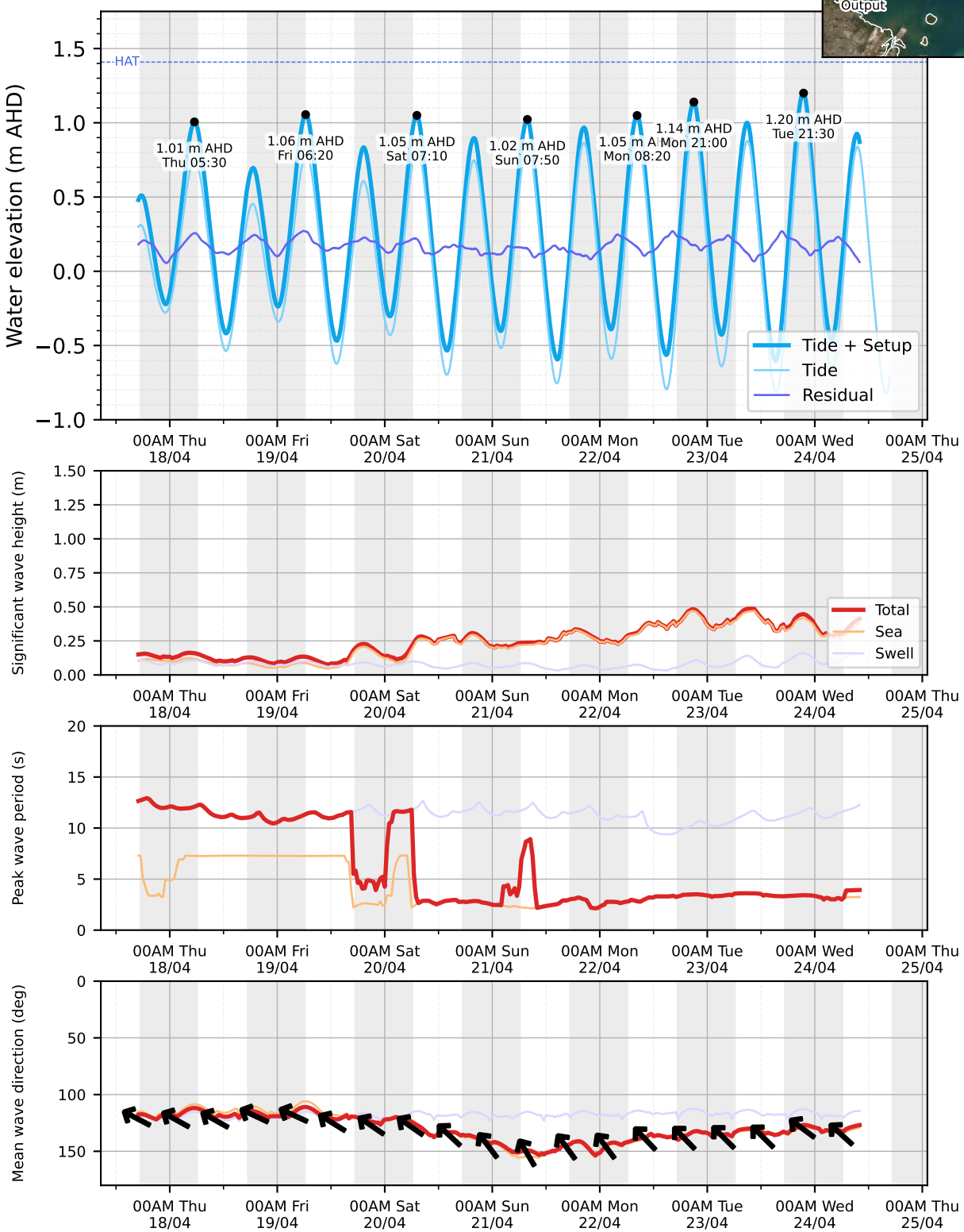
# Redcliffe nearshore wave and water level forecast

Forecast generated at 07:01AM Wed 17 Apr 2024



# Clontarf nearshore wave and water level forecast

Forecast generated at 07:01AM Wed 17 Apr 2024



# Brighton nearshore wave and water level forecast

Forecast generated at 07:01AM Wed 17 Apr 2024

