

Fig 1. View of Boreholes in DataMine Environment

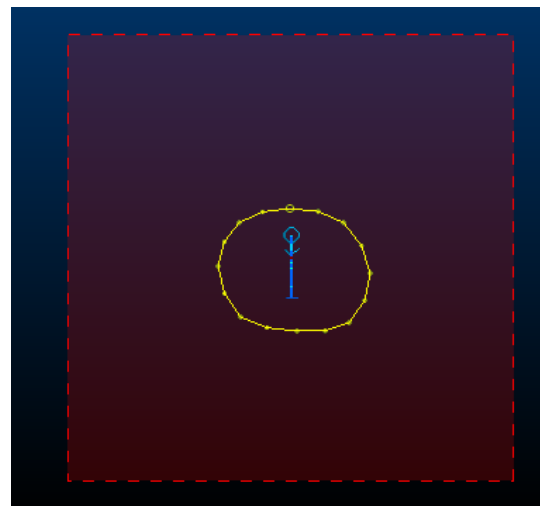


Fig 2. View of a Single String




Fig 3. Plan View of Strings




Fig 4. Final Ore Volume




fig 5. Image of Optimized Block Model



Fig 6. Variography in the Main Direction (Azi:0, Dip:0)

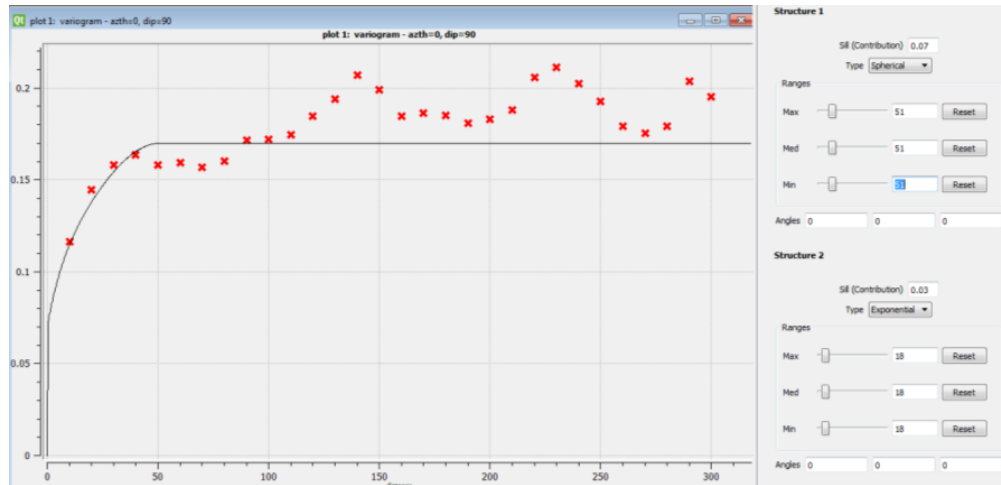


Fig 7. Variography in Vertical Direction (Azi:0, Dip:90)

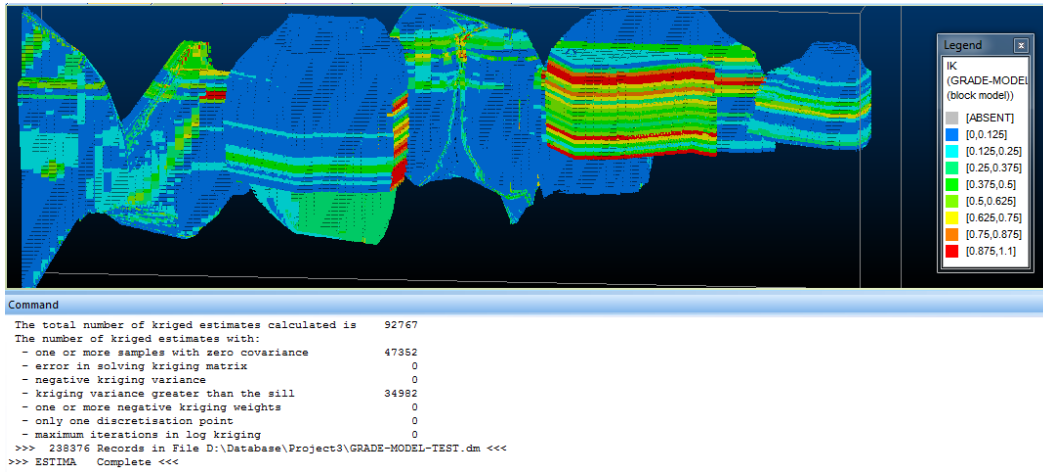


Fig 8. Result of Grade Estimation Using Ordinary Kriging Approach

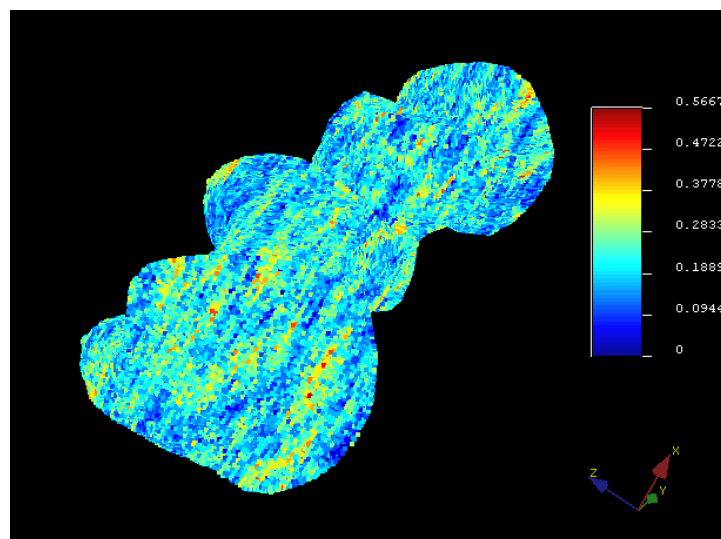


Fig 9. E-type Map after Simulation in SGeMS