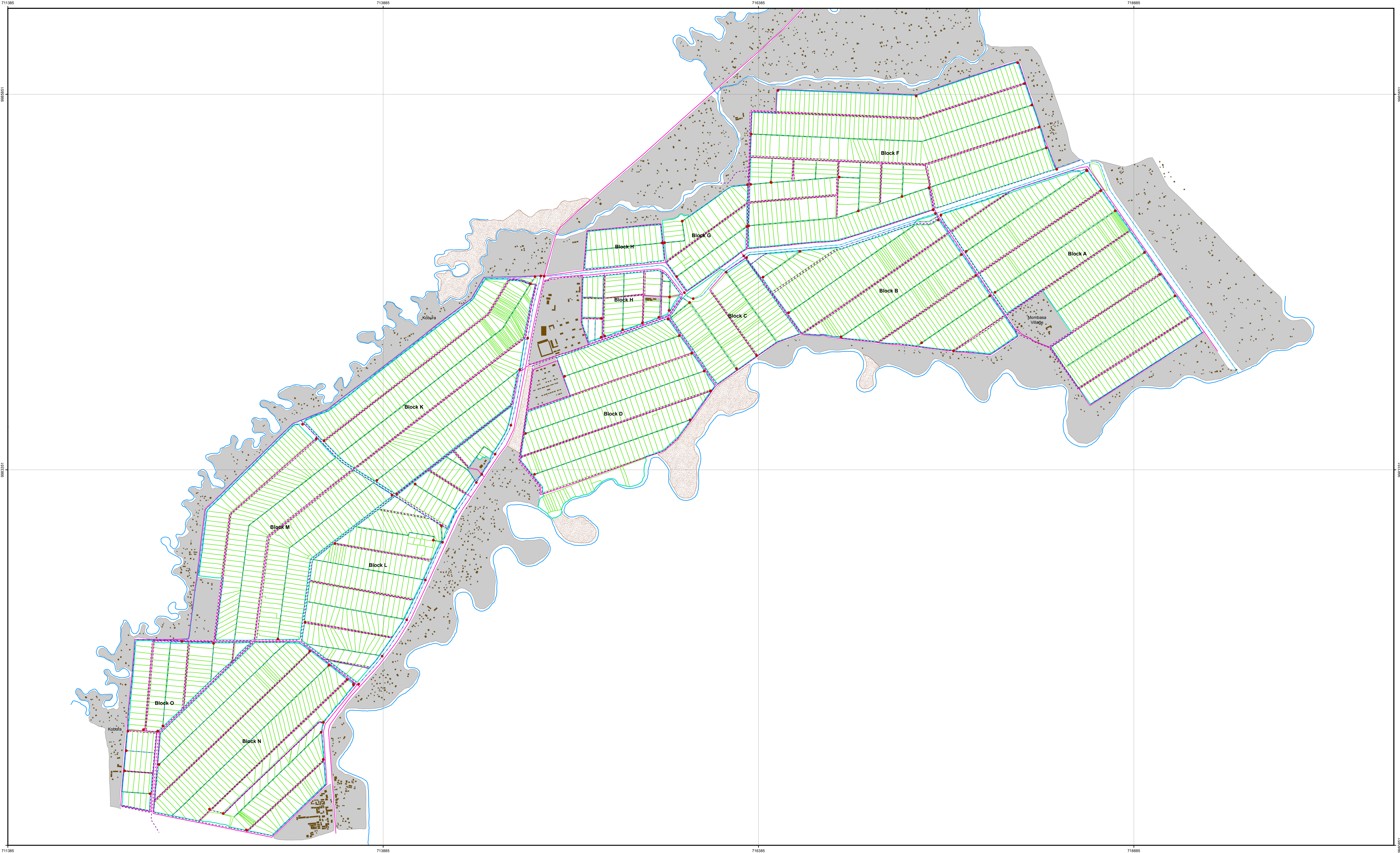
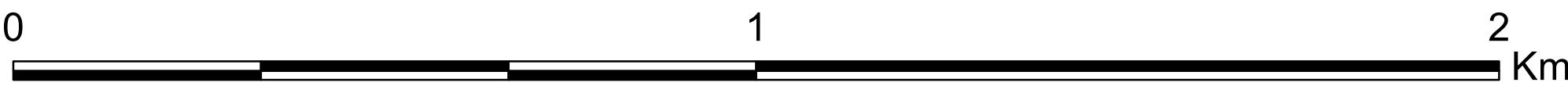


Ahero Irrigation Scheme

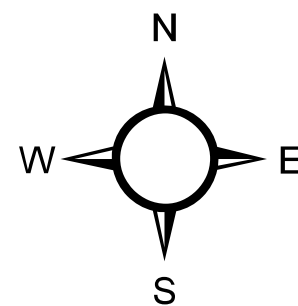


- | | |
|------------|------------------|
| Canal | Irrigation Block |
| Drain | Parcel |
| River | Road |
| Dam | Empty Parcel |
| Building | Swamp |
| Settlement | Outgrower |

Scale 1:8,000



Map Production: Oakar Services Ltd.
P.O. BOX 28644 - 00200 Nairobi.
www.osl.co.ke



MAP PROJECTION INFORMATION

Grid:	U.T.M Zone 37S
Projection:	Transverse Mercator
Spheroid:	WGS 84
Unit of Measurement:	Meters
Meridian of Origin:	39 East of Greenwich
Latitude of Origin:	Equator
Scale Factor at Origin:	0.9996
False Coordinates of Origin:	500,000 Eastings 10,000,000 Northing
Datum:	WGS 84



National Irrigation Board
Unyunyizi House
Lenana Road
P.O. Box 30372, 00100
Nairobi, Kenya.
Tel. No.: +254 0202711380, 2711468
Fax: +254 020 2722821, 2711347
Website: www.nib.or.ke