

# V.I.E.W.S

## Viewable Interactive Events and Weather Service

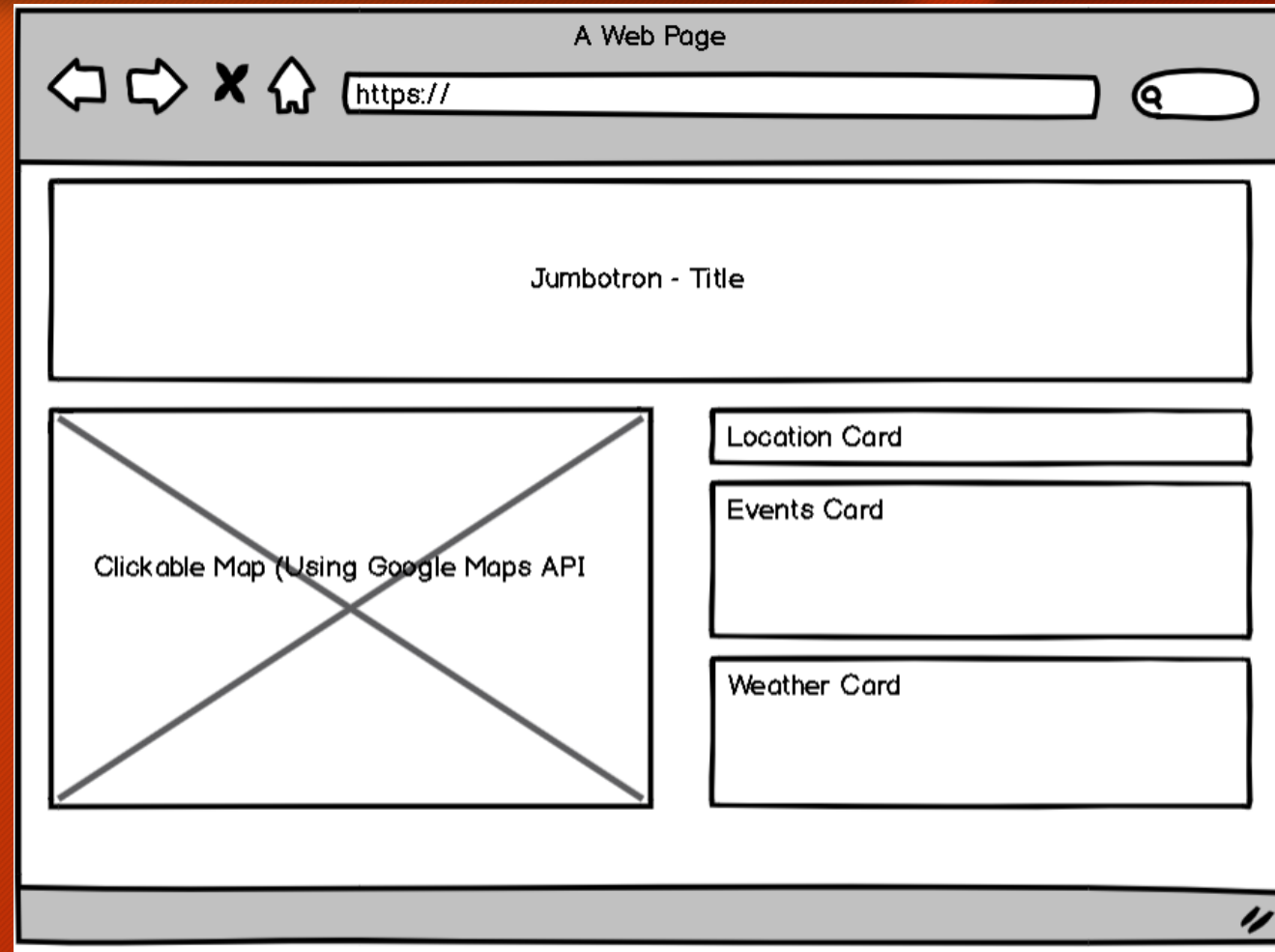
An Event Planner & Weather Service Application  
Thursday, December 5, 2019

### Project Team

- Brigid Woolery
- Eric Pinder
- Kiran Kesari
- Zachariah Thomas

# Concept & Design explained

- Discover events happening around with just a single click on a google map. And because attending for some events require you to check weather and plan properly...we have both events and weather information displayed.
- Website designed with a thoughtful Wireframe
- Big map display with polished UI
- Location card to capture location details including the city and coordinates
- Scrollable Events and Weather cards
- Easy to navigate around the page
- Included bootstrap, font awesome, moment js features
- Used AJAX calls to pull data





# Viewable Interactive Events & Weather Service

An application with

Cool Colors,  
Impressive Icons

&

Easy Access

## V.I.E.W.S

Viewable Interactive Events and Weather Service

Date: 12/04/2019 11:05:57 PM

catchy Acronym

Provides the city, coordinates and location details.

Anywhere on the google map, user click captures location coordinates

Events (Events within 25 mile radius from the location chosen)

Event Name	Event URL	Venue Name	Venue URL	Venue Address	Event Start at
FUSION FRIDAYS AT MARACAS HOSTED BY TEAMINNO	<a href="#">Gol</a>	Love Night Club	<a href="#">Location</a>	225 47th Street, New York	Ma 13th 202 10:0 PM

Weather at the Location

light rain 37°F

Lists all the events within 25 miles radius of the location listed

Accurate weather including Wind speeds

# V.I.E.W.S

## Functionality explained

[Live Demo](#)



# Technology explained - Jumbotron

## Jumbotron



A Bootstrap Jumbotron with

- Background image
- Formatted date from moment js
- Font Awesome CSS Icons
- Carefully picked colors

# Technology explained - Google Maps

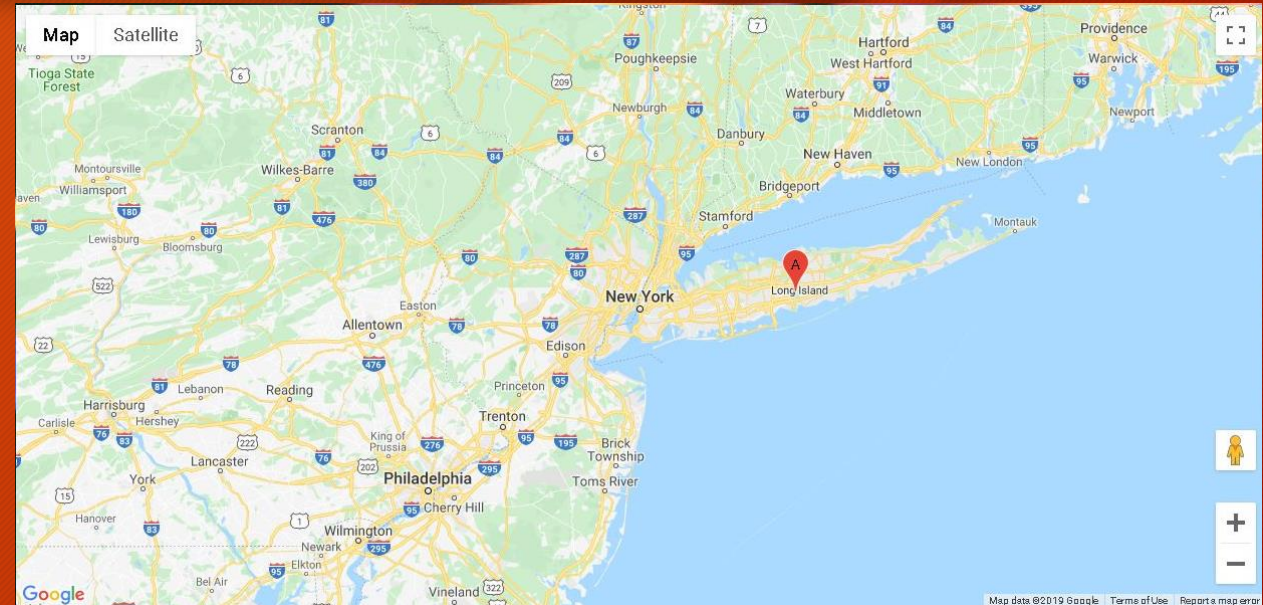


## Registered for Google Maps API for API Key

(<https://developers.google.com/maps/documentation/javascript/get-api-key>)

An interactive google map with

- Google maps event listener to capture user clicks anywhere on the map
- Decent display of the map with Zoom 8
- Adds custom markers for every user click (A - Z)
- Captures the coordinates even in the middle of the ocean 😊
- Passes the click coordinates to subsequent Events (`getEventsList(getPos)`) and Weather (`displayWeatherInfo(getPos)`) functions





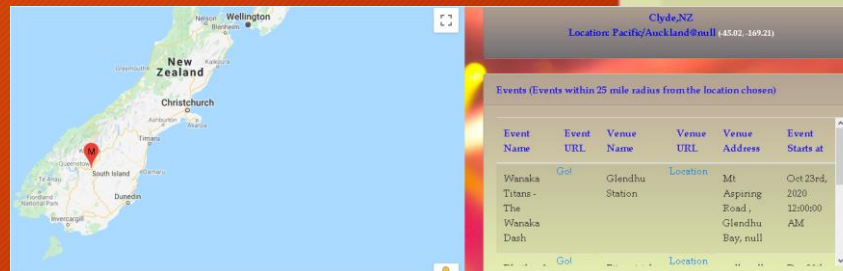
# Technology explained - Events

## Registered for Eventful API for API Key

(<https://api.eventful.com/keys>)

An interactive Events list which

- Captures the user's click on the google map
- Lists all the events at the specified coordinates with in 25 miles radius
- Gradient background color display with scrollable tabular window
- Specifies no events in case of no events at the provided location
- Absolutely no restriction on the selection of the location.



Islandia,US					
Location: America/New_York@New York (40.78, -73.15)					
Events (Events within 25 mile radius from the location chosen)					
Event Name	Event URL	Venue Name	Venue URL	Venue Address	Event Starts at
Driving Miss Daisy	Go!	Theatre Three	Location	412 East Main Street, New York	Jan 11th, 2020 08:00:00 PM

# Technology explained - Weather

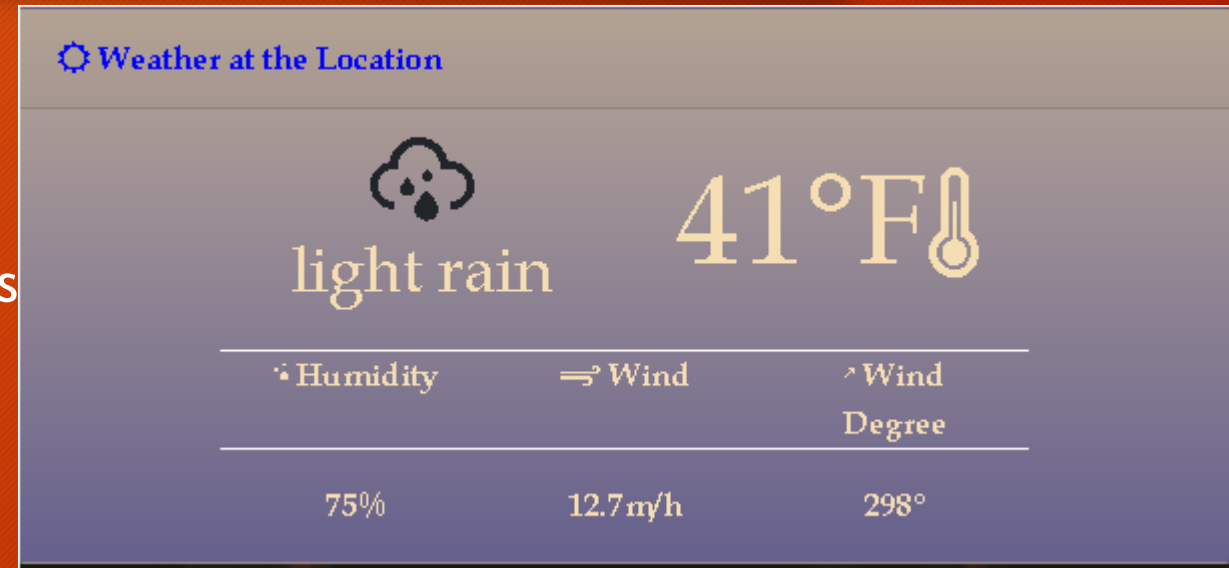


## Registered for Weather API for API Key

(<https://openweathermap.org/api>)

An interactive weather display which

- Captures the location coordinates from google maps
- Accurate weather display
- Big font display with weather icons
- Displays Humidity and Wind values
- Gradient background color display with scrollable window
- Yes, displays weather even if the user click is in the middle of the ocean 😊



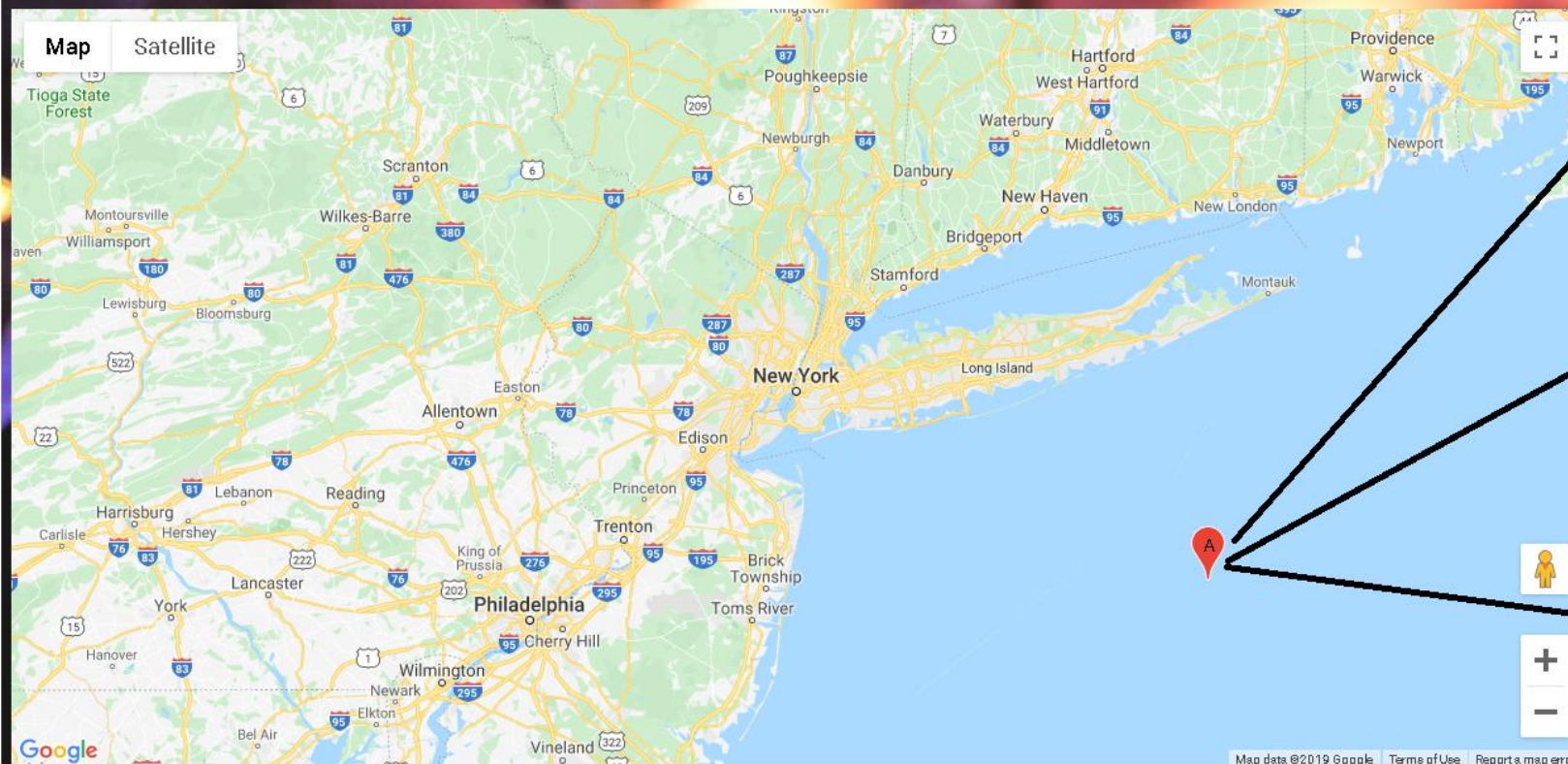


# Click anywhere ? Validates the user click ?

V.I.E.W.S

Viewable Interactive Events and Weather Service

Date: 12/05/2019 10:15:24 AM



Location: (40.09, -72.21)

Events (Events within 25 mile radius from the location chosen)

Event Name	Event URL	Venue Name	Venue URL	Venue Address	Event Starts at
------------	-----------	------------	-----------	---------------	-----------------

No events  
scheduled at this  
time in this location

Weather at the Location



light rain

41°F

Humidity

75%

Wind

12.7 m/h

Wind  
Degree

298°



# Challenges & Future enhancements

## Challenges

- Technical difficulty in using Google Maps Javascript API - Not able to separate out the Java Script / JQuery logic from the main html page, ended up including all the script logic within the html file
- Had issues in reducing the height of the Jumbotron; screen size adjustments for various screens
- Delay noticed in retrieving data from the Eventful API and Weather API

## Planned future enhancements

- Include a login page
- Add a calendar object
- Include events search -> Search by Date; Search by Artist at a provided location
- Provide feature to mark selected events as favorites
- Use database features to store, retrieve and display user selected favorites recognizing the login
- Include a new tab for address navigation / directions to the selected event venue