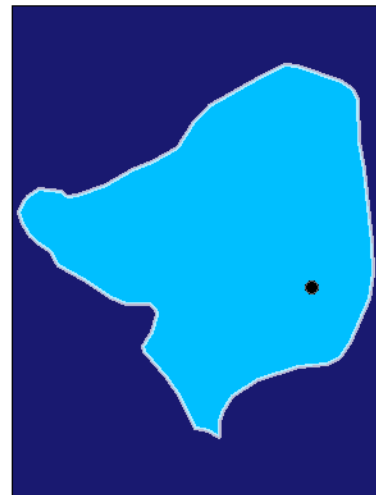
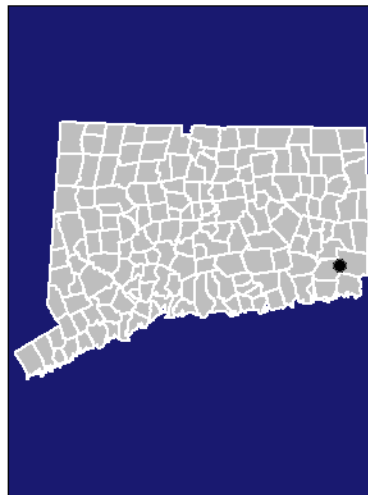


Lantern Hill Pond (SID 20178)

Sample Date: 5/13/2019

Secchi Depth (m): 2.40

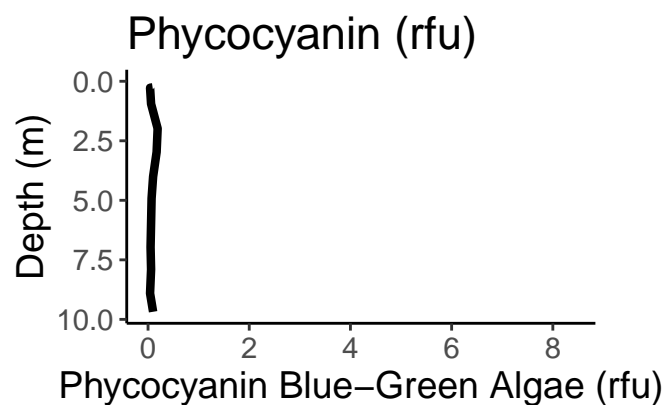
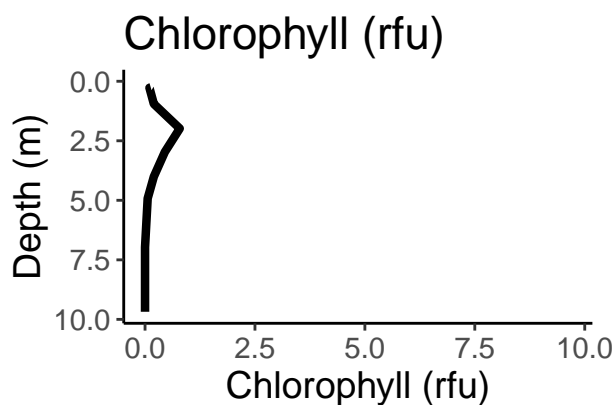
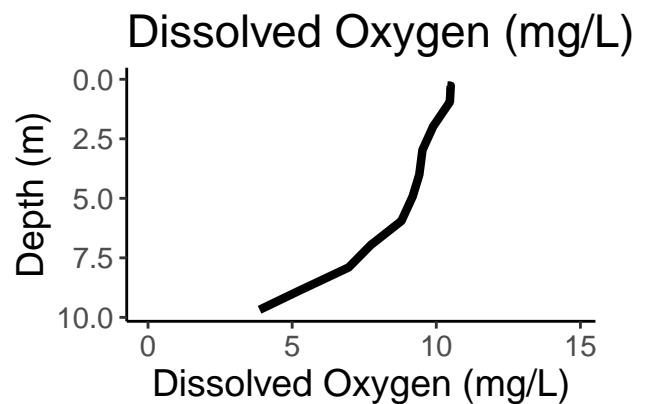
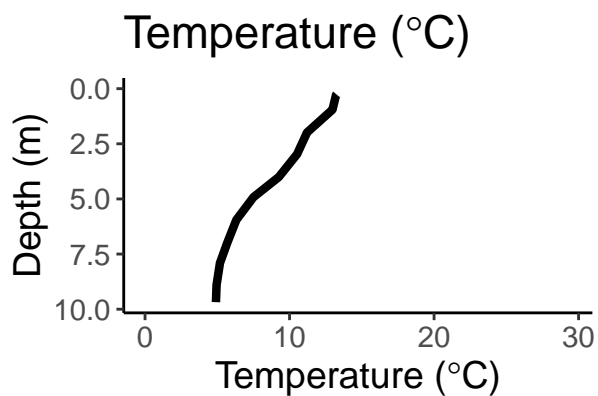
Total Depth (m): 9.90



Acres: 20

Town: NORTH STONINGTON

Drainage Basin: Whitford Brook

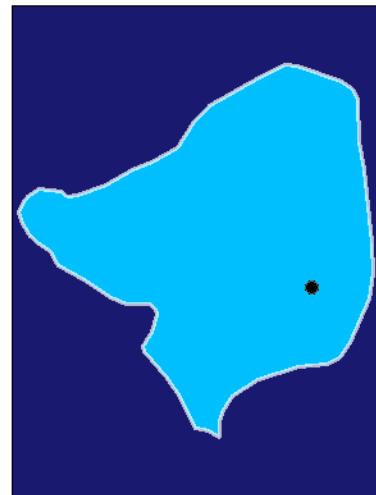
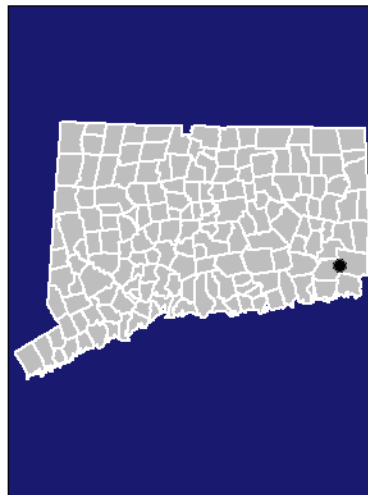


Lantern Hill Pond (SID 20178)

Sample Date: 7/9/2019

Secchi Depth (m): 1.50

Total Depth (m): 10.85



Acres: 20

Town: NORTH STONINGTON

Drainage Basin: Whitford Brook

