



0 -1 (1) map.1

2  
7




50 ft





0 0 (2) map.1




1 3  
8





0 1 (3) map.1




2 4  
9

50 ft



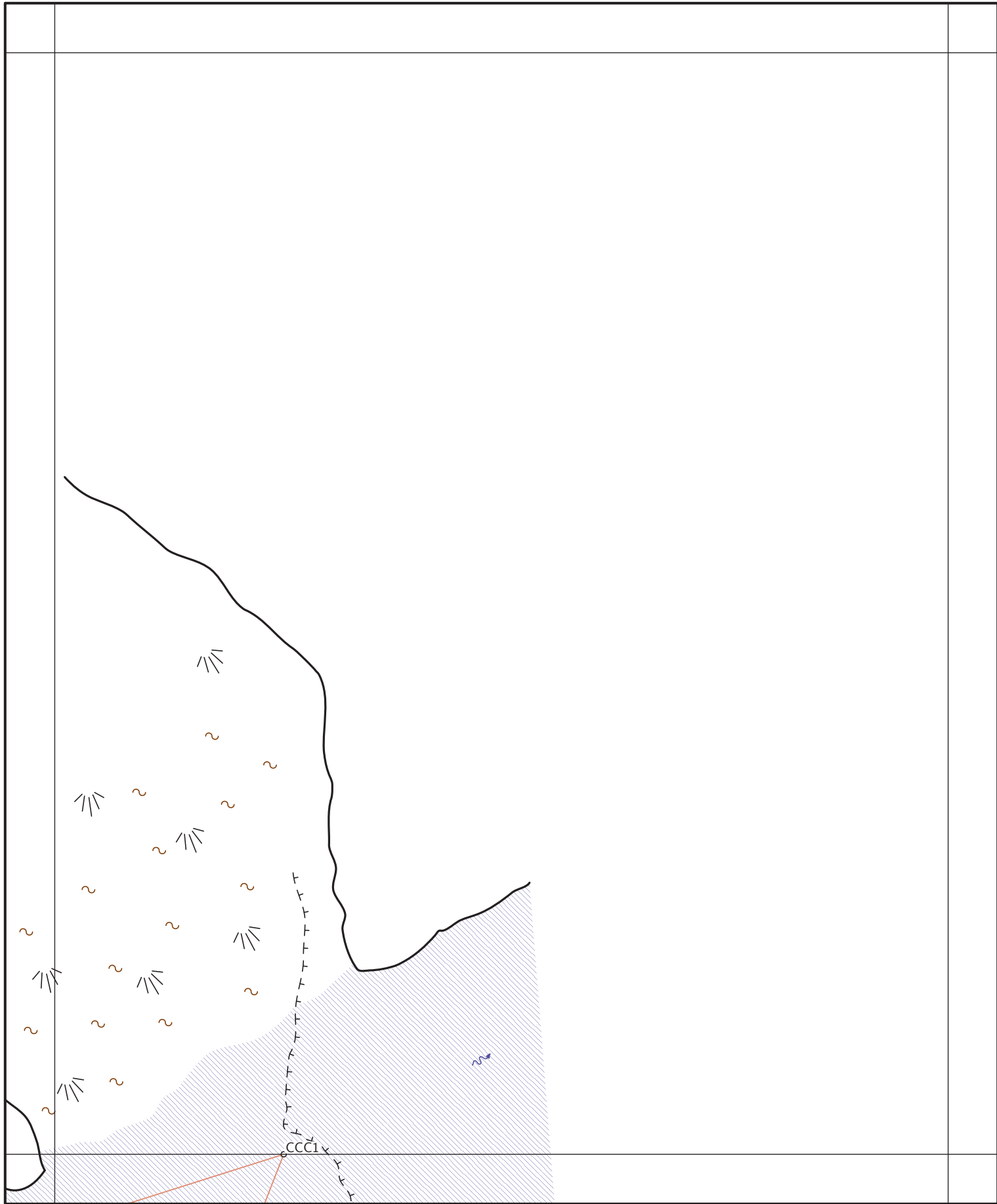
0 2 (4) map.1



3 5  
10









0 4 (6) map.1

5 12



50 ft







1 -1 (7) map.1

1  
8  
13



50 ft






1 0 (8) map.1

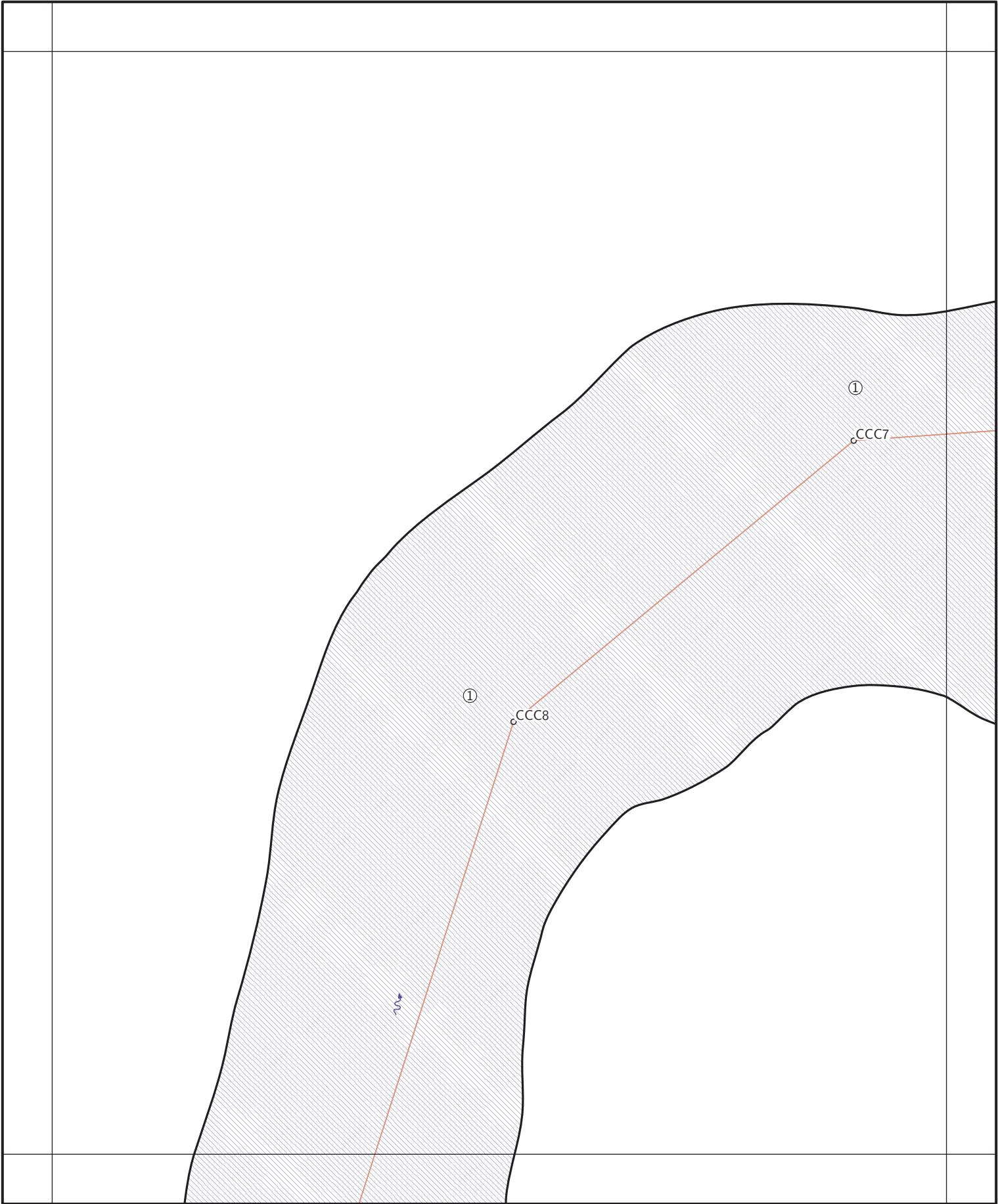
2  
7 9  
14



50 ft








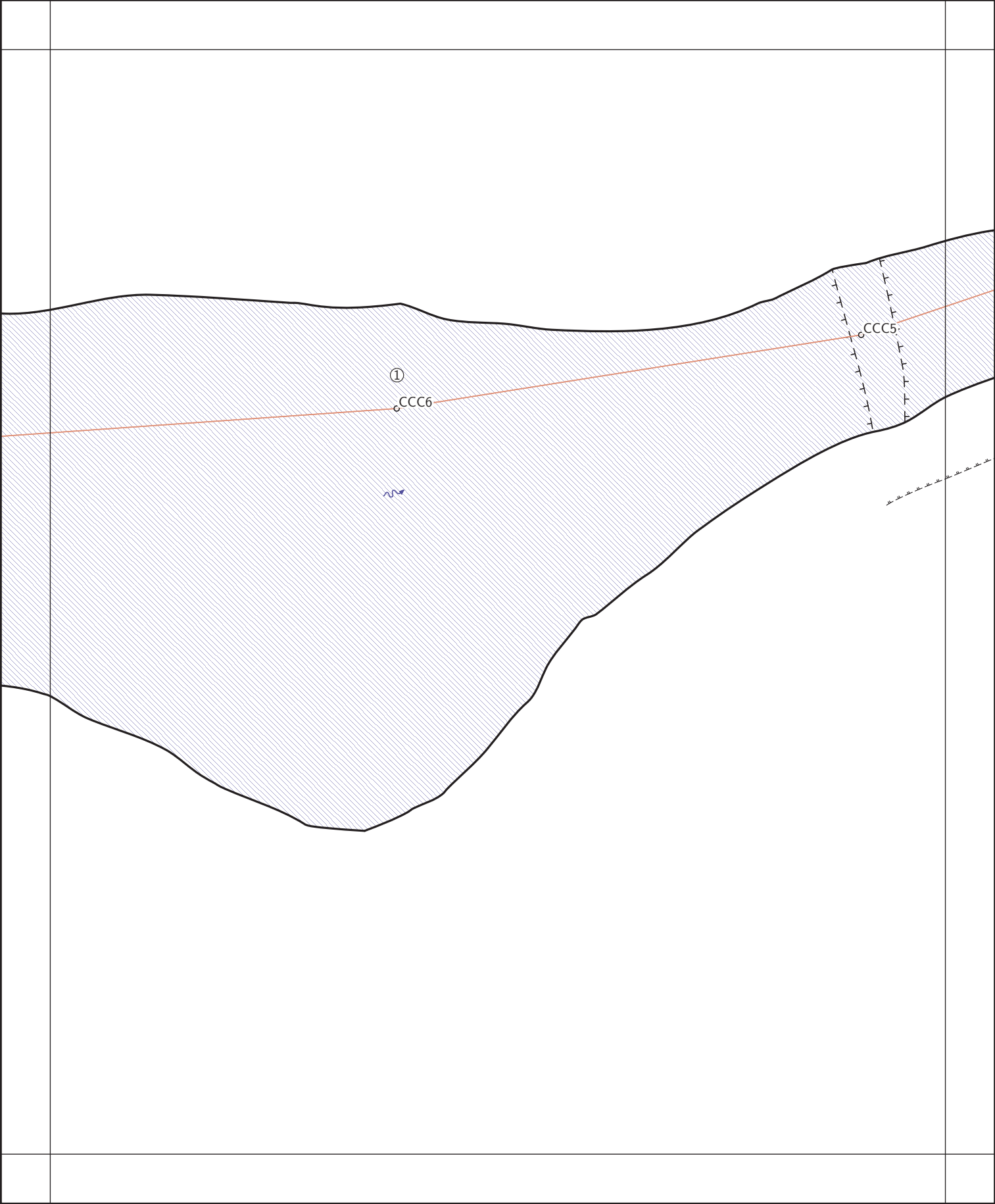
1 1 (9) map.1

3  
8 10  
15



50 ft






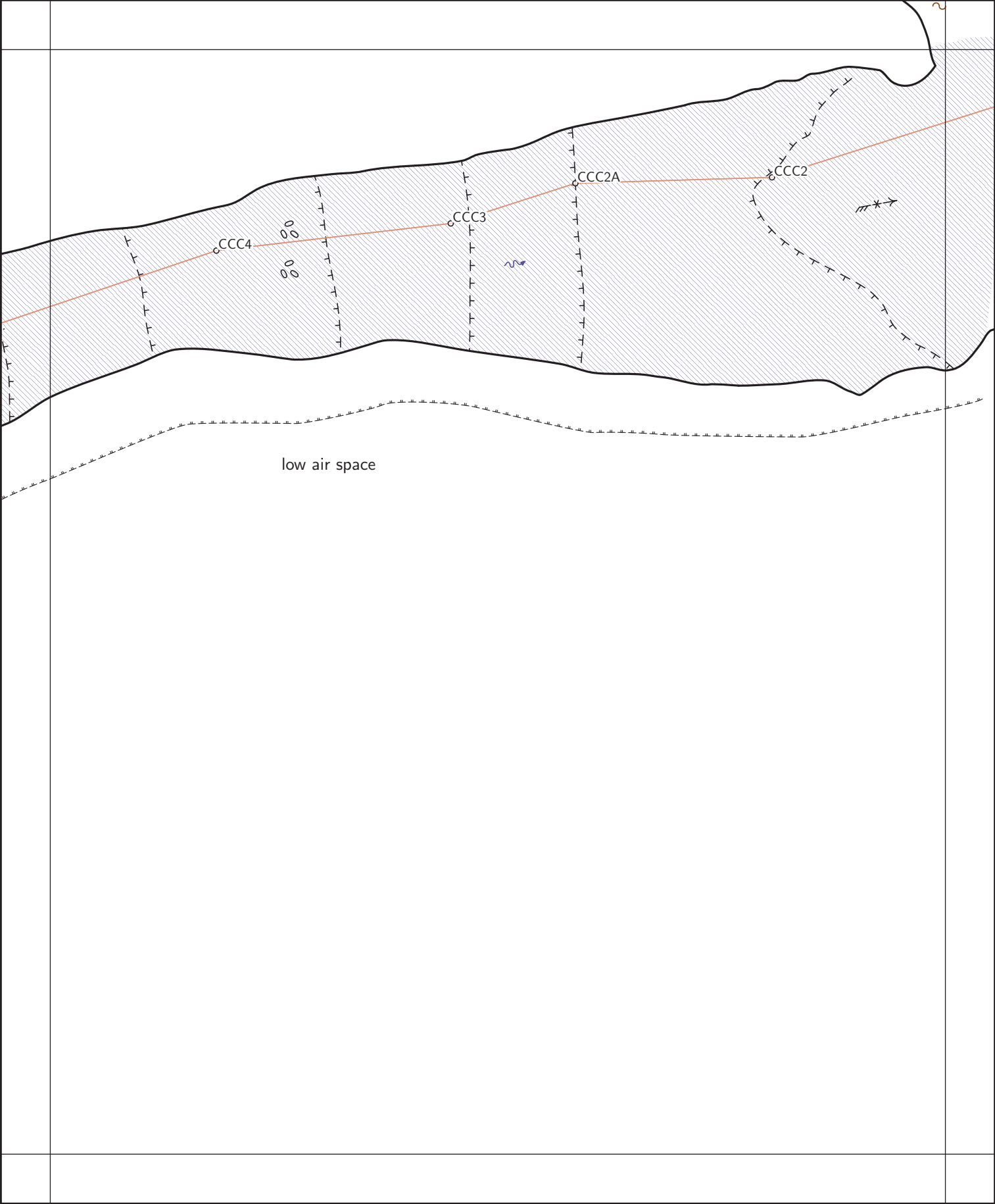
1 2 (10) map.1

4  
9 11  
16



50 ft




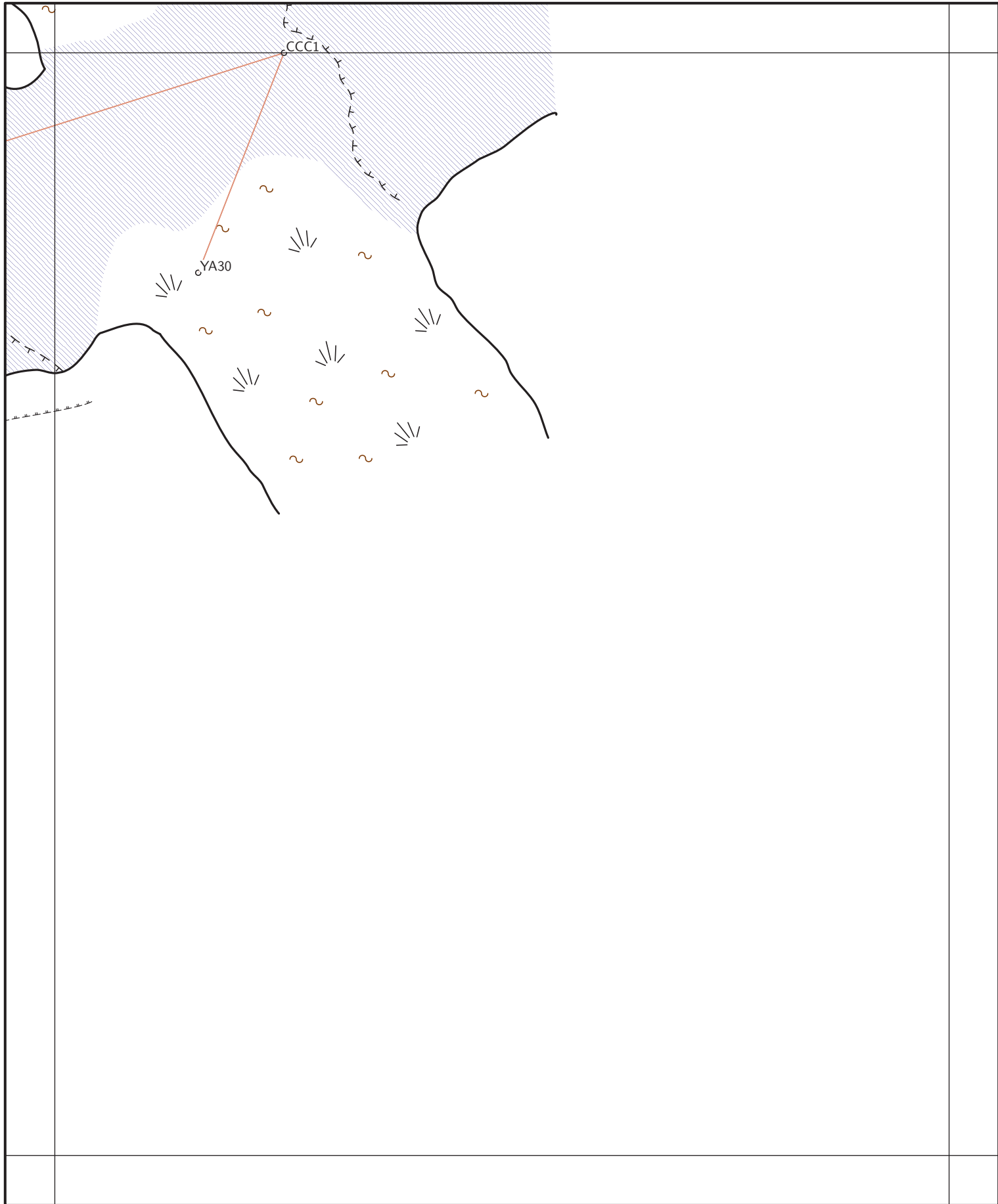


1 3 (11) map.1

5  
10 12  
17

50 ft







1 4 (12) map.1

6  
11  
18



50 ft







2 -1 (13) map.1

7  
14  
19



50 ft






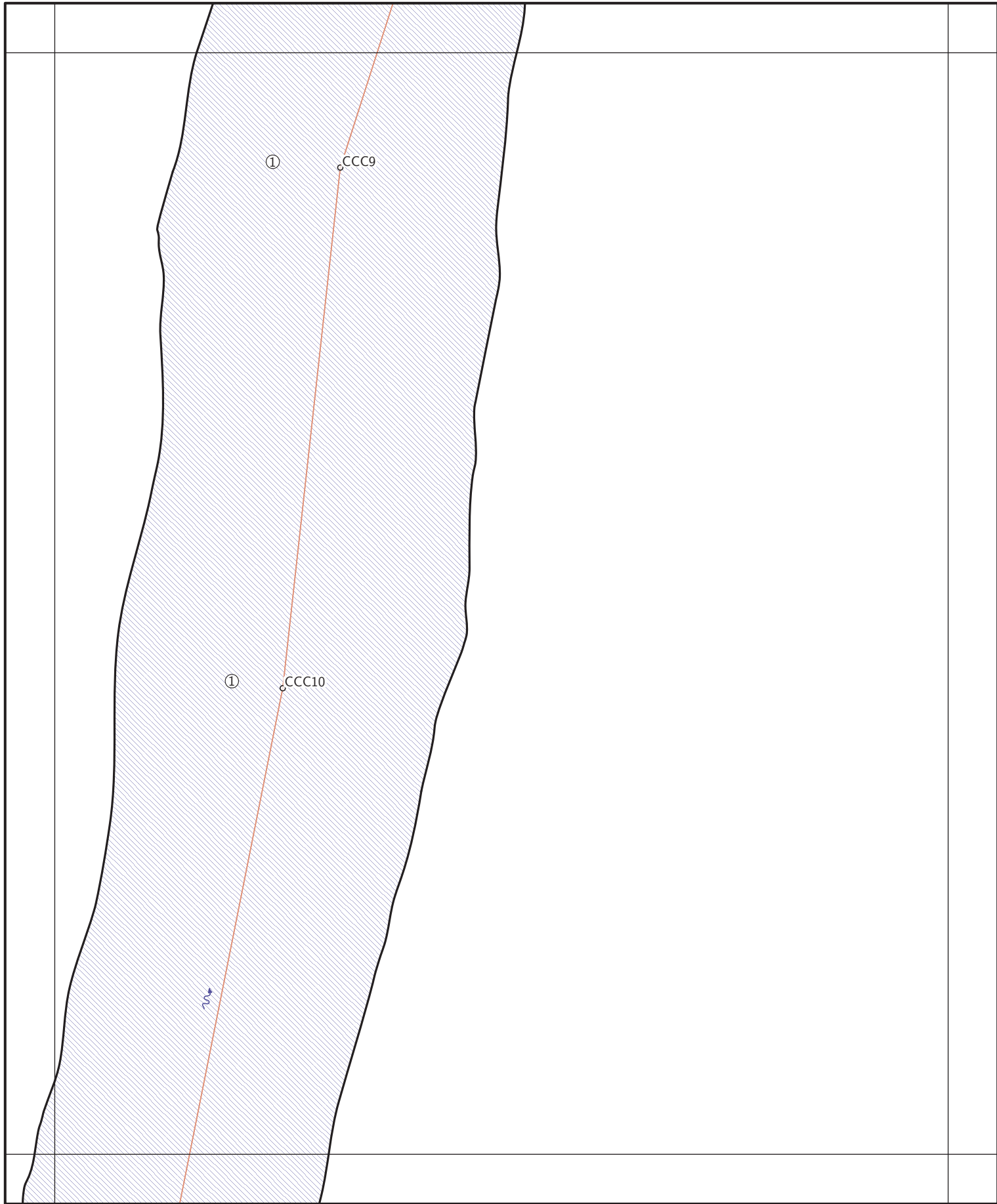
2 0 (14) map.1

8  
13 15  
20



50 ft







2 1 (15) map.1

9  
14 16  
21




50 ft






2 2 (16) map.1


10  
15  17  
22




50 ft









2 3 (17) map.1

11  
16  18  
23




50 ft






2 4 (18) map.1

12  
17   
24



50 ft






3 -1 (19) map.1

13  
20  
25



50 ft




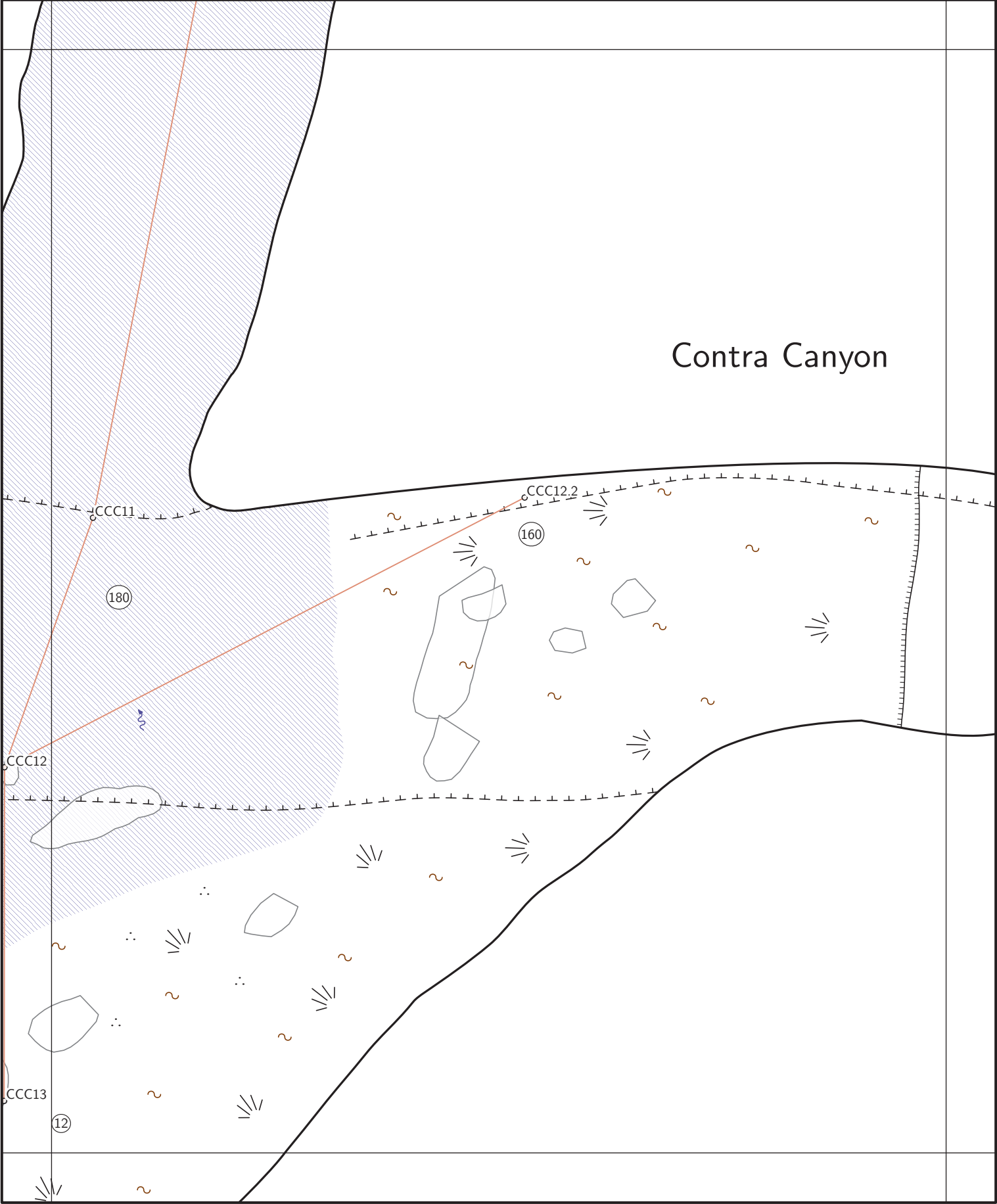


3 0 (20) map.1

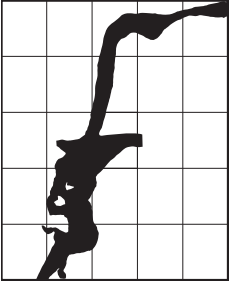
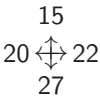
14  
19 21  
26


50 ft






3 1 (21) map.1







3 2 (22) map.1

16  
21  23  
28



50 ft







3 3 (23) map.1

17  
22  24  
29



50 ft



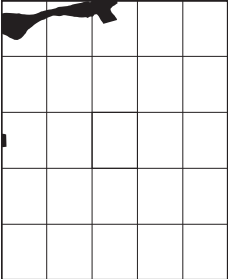


3 4 (24) map.1


18  
23  
30



50 ft





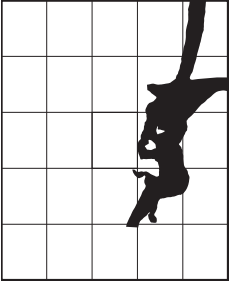


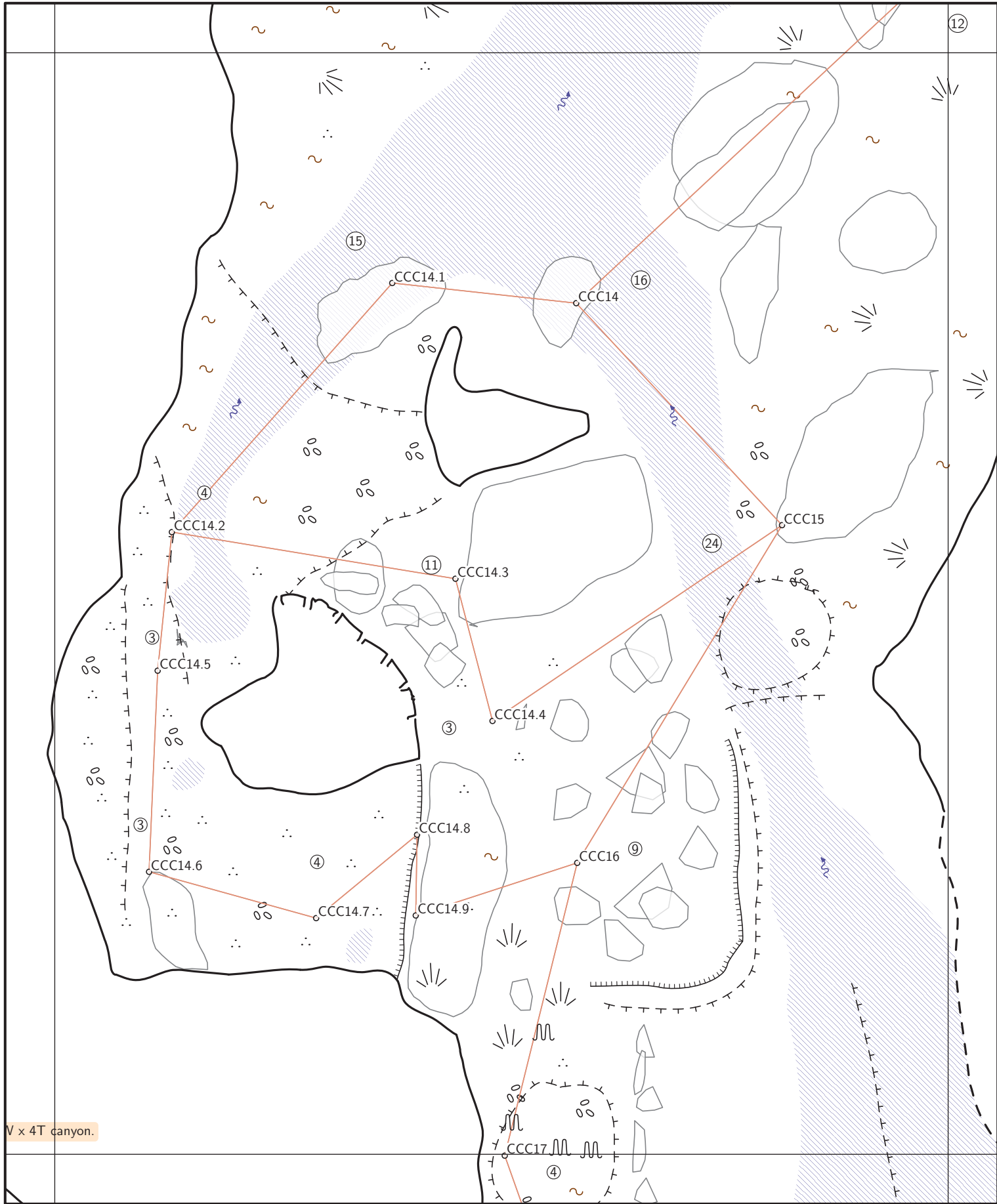
4 -1 (25) map.1

19  
26  
31



50 ft







V x 4T canyon.

4 0 (26) map.1

20  
25 + 27  
32



50 ft

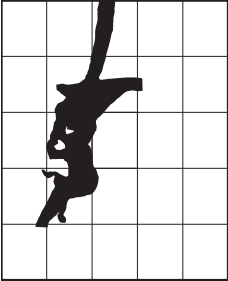


4 1 (27) map.1

21  
26 + 28  
33




50 ft







4 2 (28) map.1

22  
27  29  
34




50 ft







4 3 (29) map.1

23  
28  30  
35



50 ft






4 4 (30) map.1

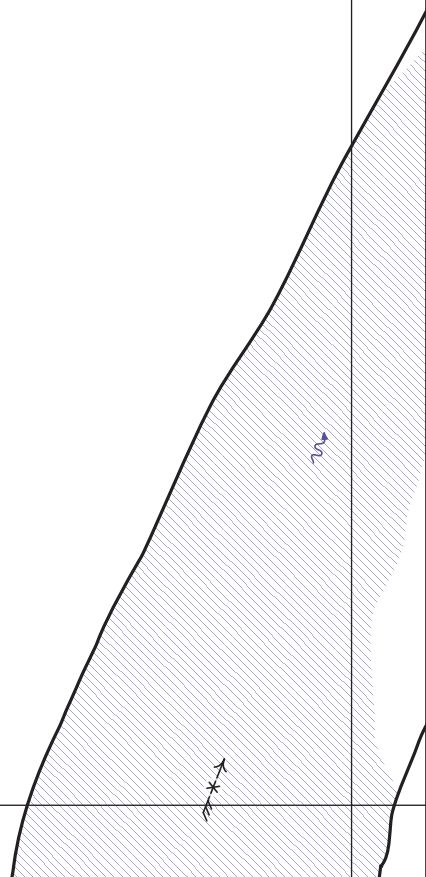
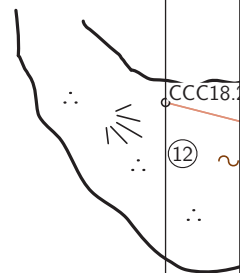
24  
29   
36



50 ft

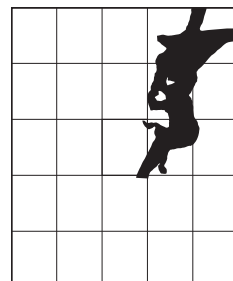


? 2W x 4T canyon.



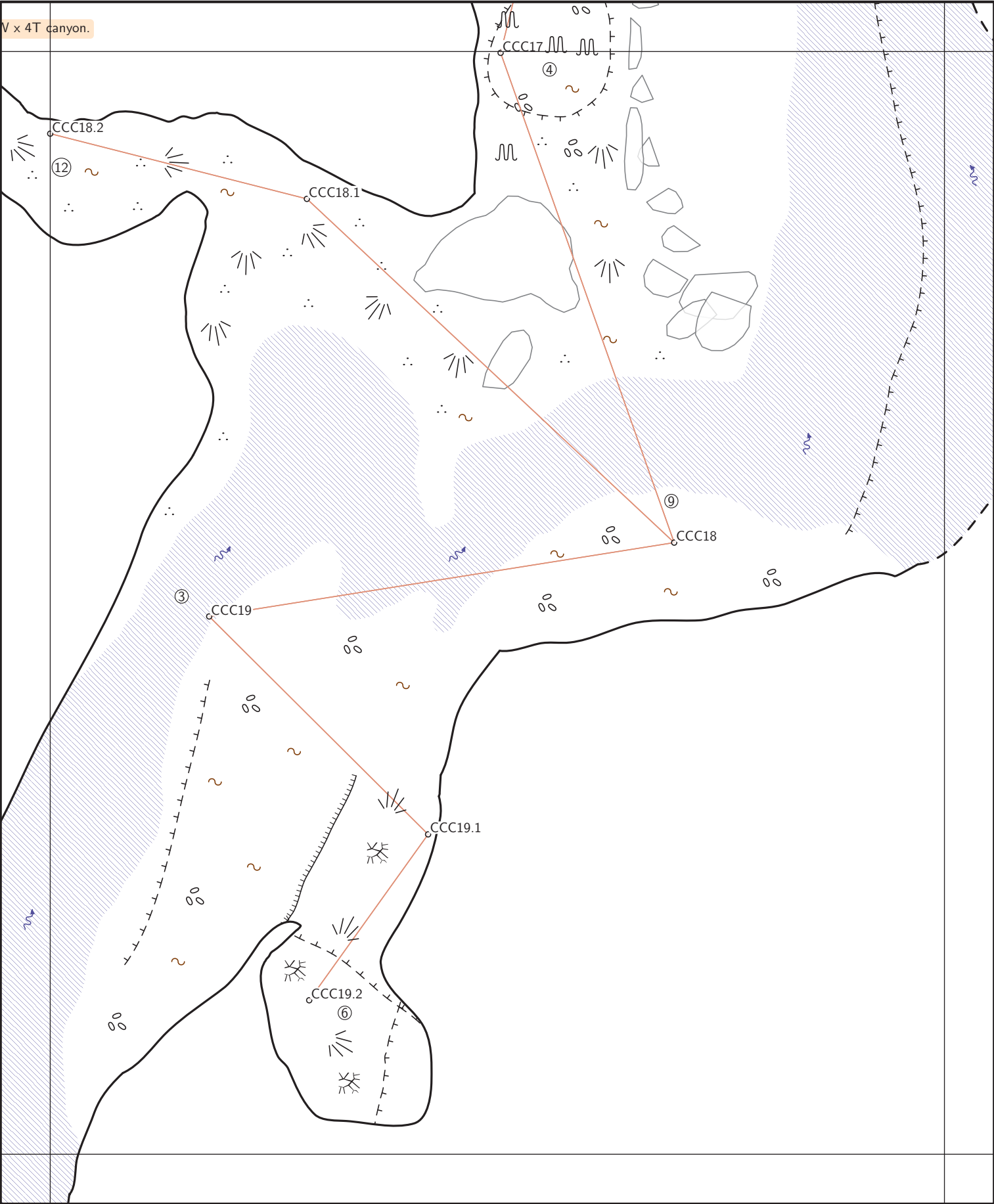
5 -1 (31) map.1

25  
32  
37



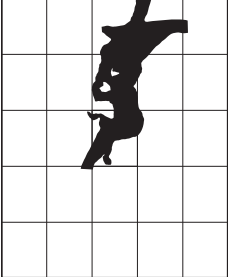
50 ft

V x 4T canyon.




5 0 (32) map.1

26  
31 33  
38




50 ft



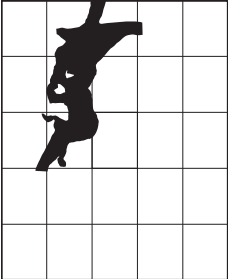



5 1 (33) map.1

27  
32  34  
39




50 ft






5 2 (34) map.1

28  
33  35  
40




50 ft





5 3 (35) map.1

29  
34  36  
41



50 ft

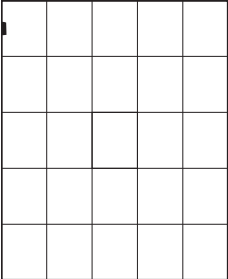



5 4 (36) map.1

30  
35  
42



50 ft






6 -1 (37) map.1

31  
38



50 ft







6 0 (38) map.1

32  
37 ↗ 39



50 ft







6 1 (39) map.1

33  
38 ↕ 40



50 ft






6 2 (40) map.1


34  
39 ↕ 41



50 ft









6 3 (41) map.1

35  
40 ↻ 42






6 4 (42) map.1





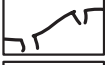





36  
41








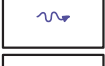




50 ft



Legend

	painting survey station
	survey lines
	wall
	presumed wall
	blocks, breakdown
	passage height
	winter air draught
	possible continuation
	pit
	ceiling step

	passage gradient
	rock border
	sand
	clay
	mudcrack
	pebbles
	water
	water flow
	anastomosis
	low-ceiling