

dcor = 0.934

HDI

Dimension 1

Region

- East Asia & Pacific
- Europe & Central Asia
- Latin America & Caribbean
- Middle East & North Africa
- North America
- Post-Soviet
- South Asia
- Sub-Saharan Africa

0.8

0.6

0.4

0.2

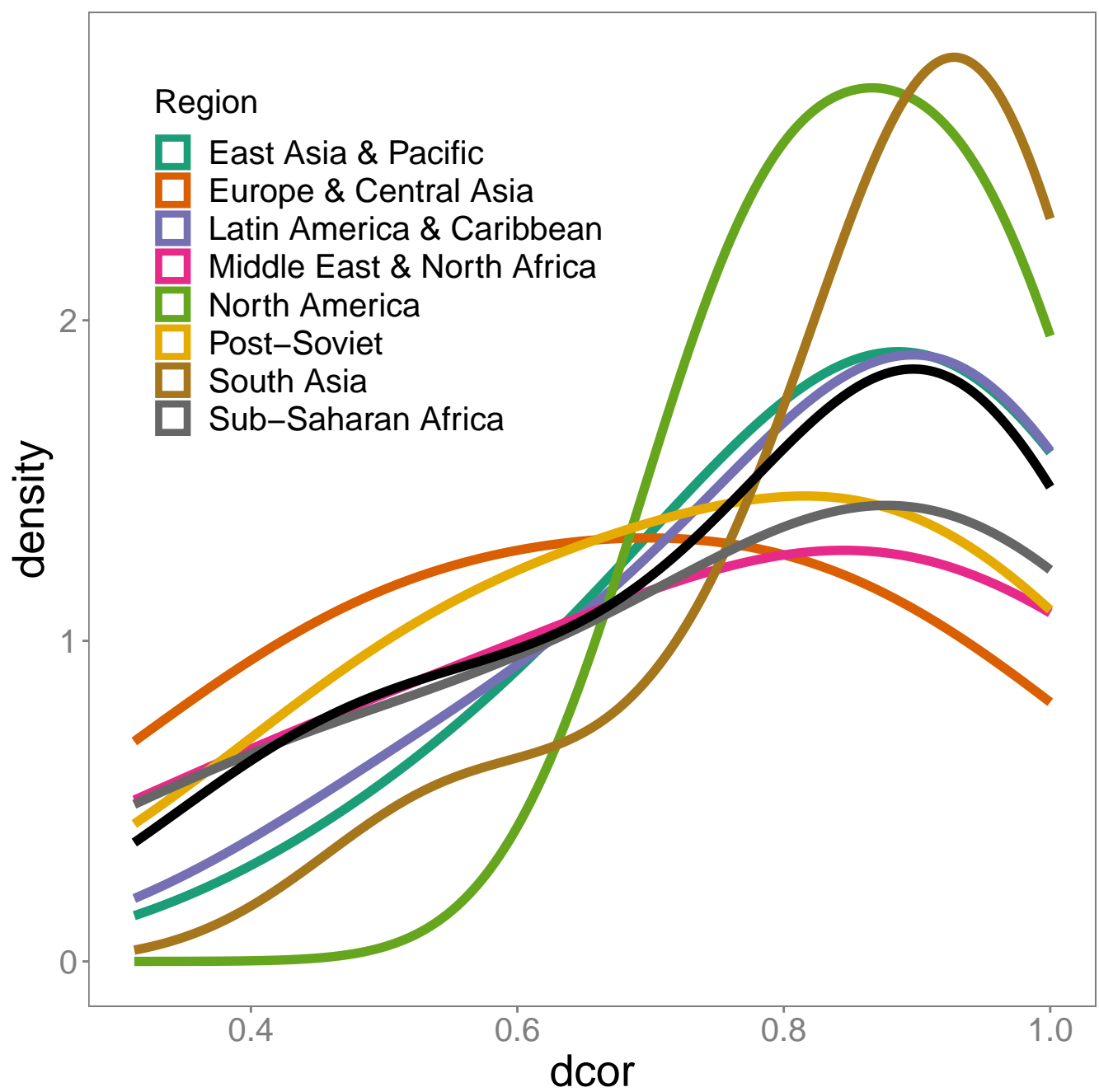
-2

-1

0

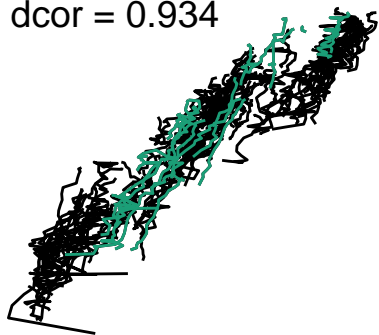
1

2




East Asia & Pacific

dcor = 0.934



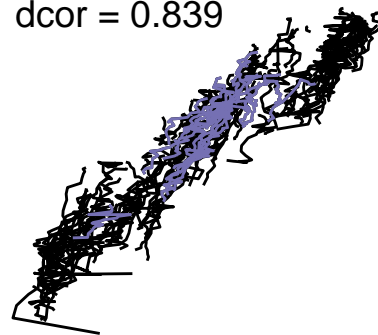
Europe & Central Asia

dcor = 0.684




Latin America & Caribbean

dcor = 0.839



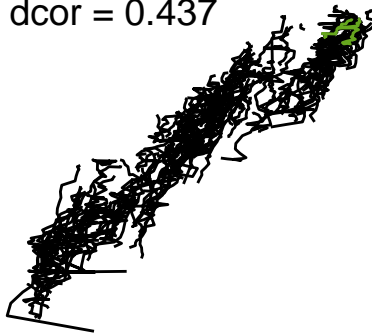
Middle East & North Africa

dcor = 0.912



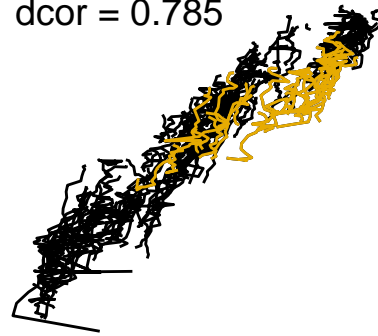
North America

dcor = 0.437



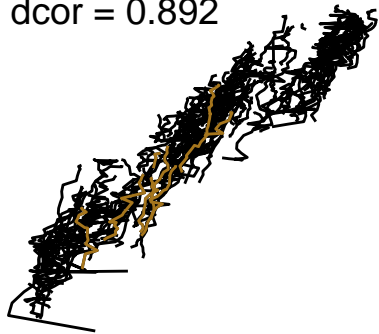
Post-Soviet

dcor = 0.785




South Asia

dcor = 0.892



Sub-Saharan Africa

dcor = 0.849



Dimension 1

HDI

dcor = 0.266

HDI

Region

- East Asia & Pacific
- Europe & Central Asia
- Latin America & Caribbean
- Middle East & North Africa
- North America
- Post-Soviet
- South Asia
- Sub-Saharan Africa

Dimension 2

0.8

0.6

0.4

0.2

-1.0

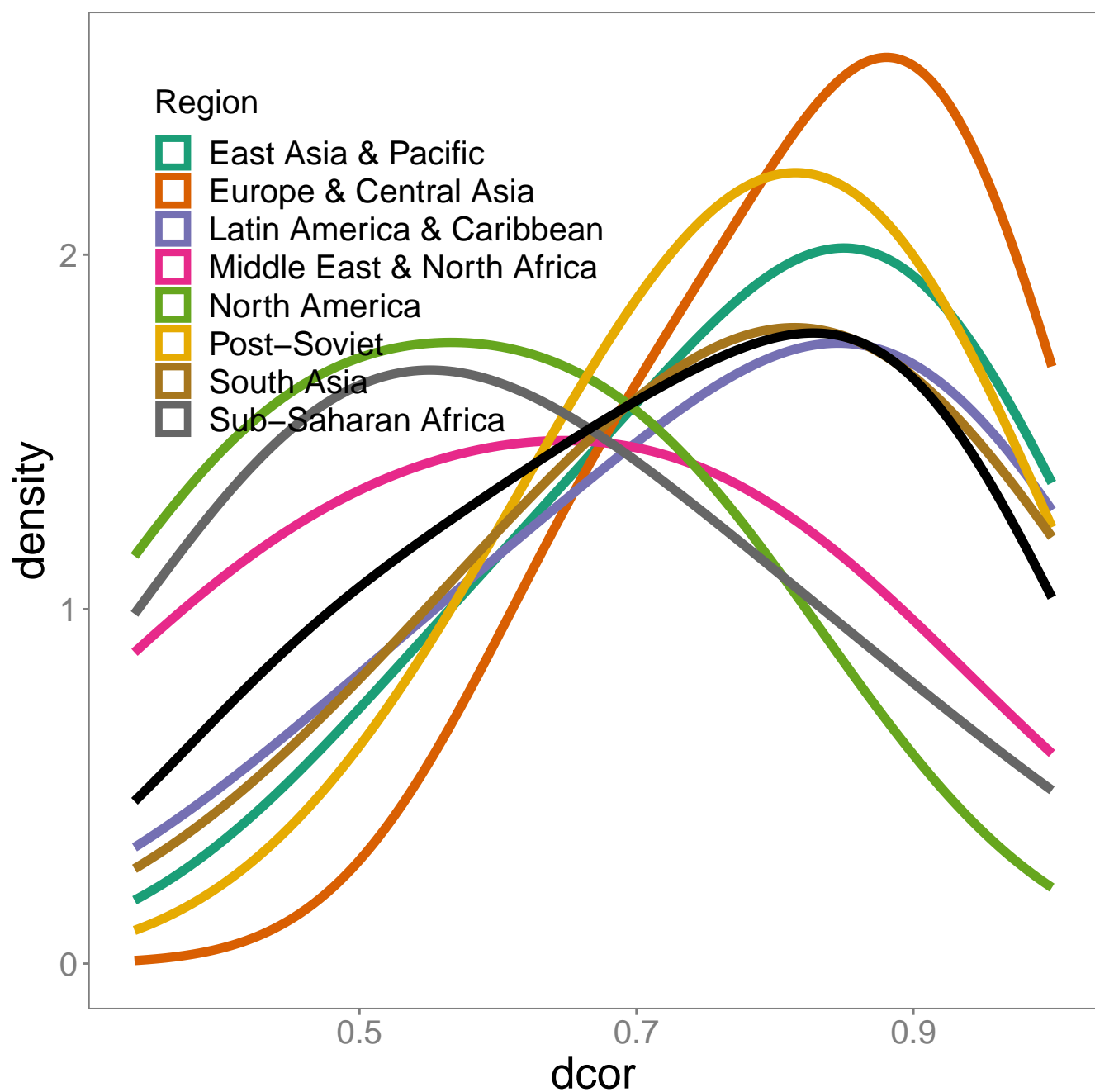
-0.5

0.0


0.5

1.0


1.5




East Asia & Pacific



Europe & Central Asia



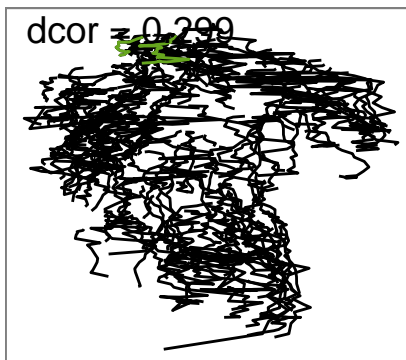
Latin America & Caribbean




Middle East & North Africa




North America




Post-Soviet



South Asia



Sub-Saharan Africa



Dimension 2

HDI

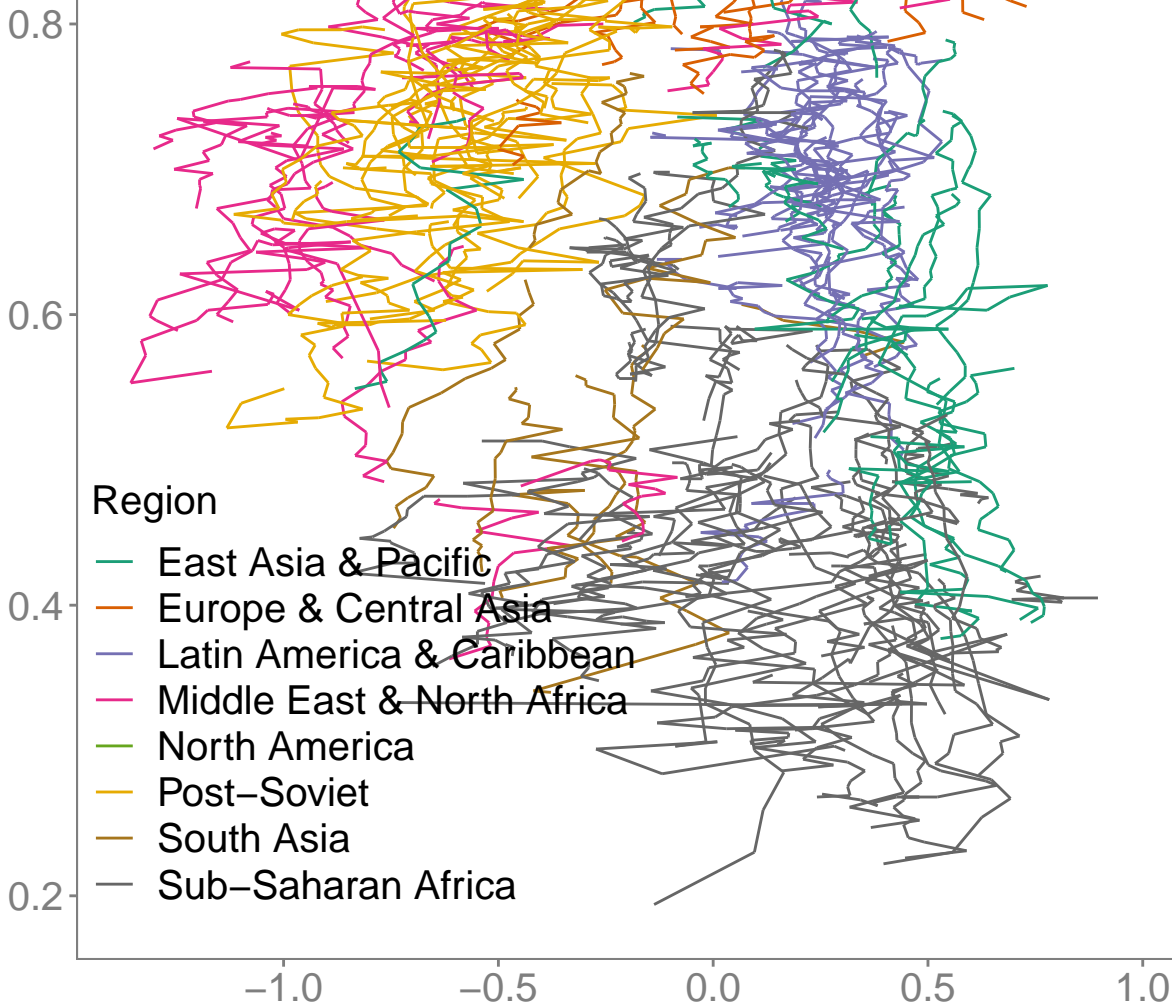
dcor = 0.214

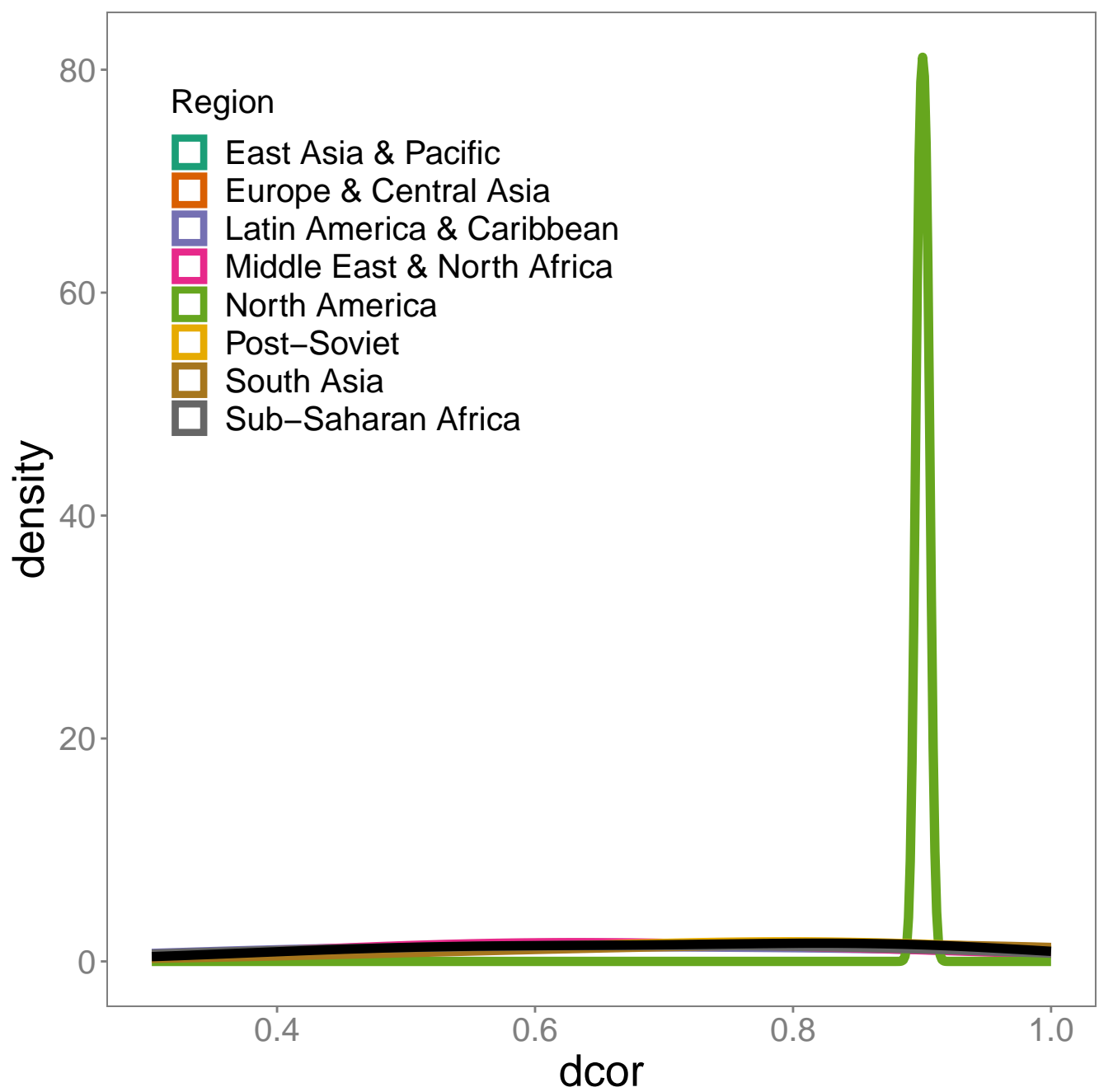
HDI

Region

- East Asia & Pacific
- Europe & Central Asia
- Latin America & Caribbean
- Middle East & North Africa
- North America
- Post-Soviet
- South Asia
- Sub-Saharan Africa

Dimension 3








East Asia & Pacific

dcor = 0.274




Europe & Central Asia

dcor = 0.587




Latin America & Caribbean

dcor = 0.130




Middle East & North Africa

dcor = 0.477




North America

dcor = 0.741




Post-Soviet

dcor = 0.532




South Asia

dcor = 0.351



Sub-Saharan Africa

dcor = 0.369



Dimension 3

HDI

dcor = 0.309

HDI

Region

- East Asia & Pacific
- Europe & Central Asia
- Latin America & Caribbean
- Middle East & North Africa
- North America
- Post-Soviet
- South Asia
- Sub-Saharan Africa

Dimension 4

0.8

0.6

0.4

0.2

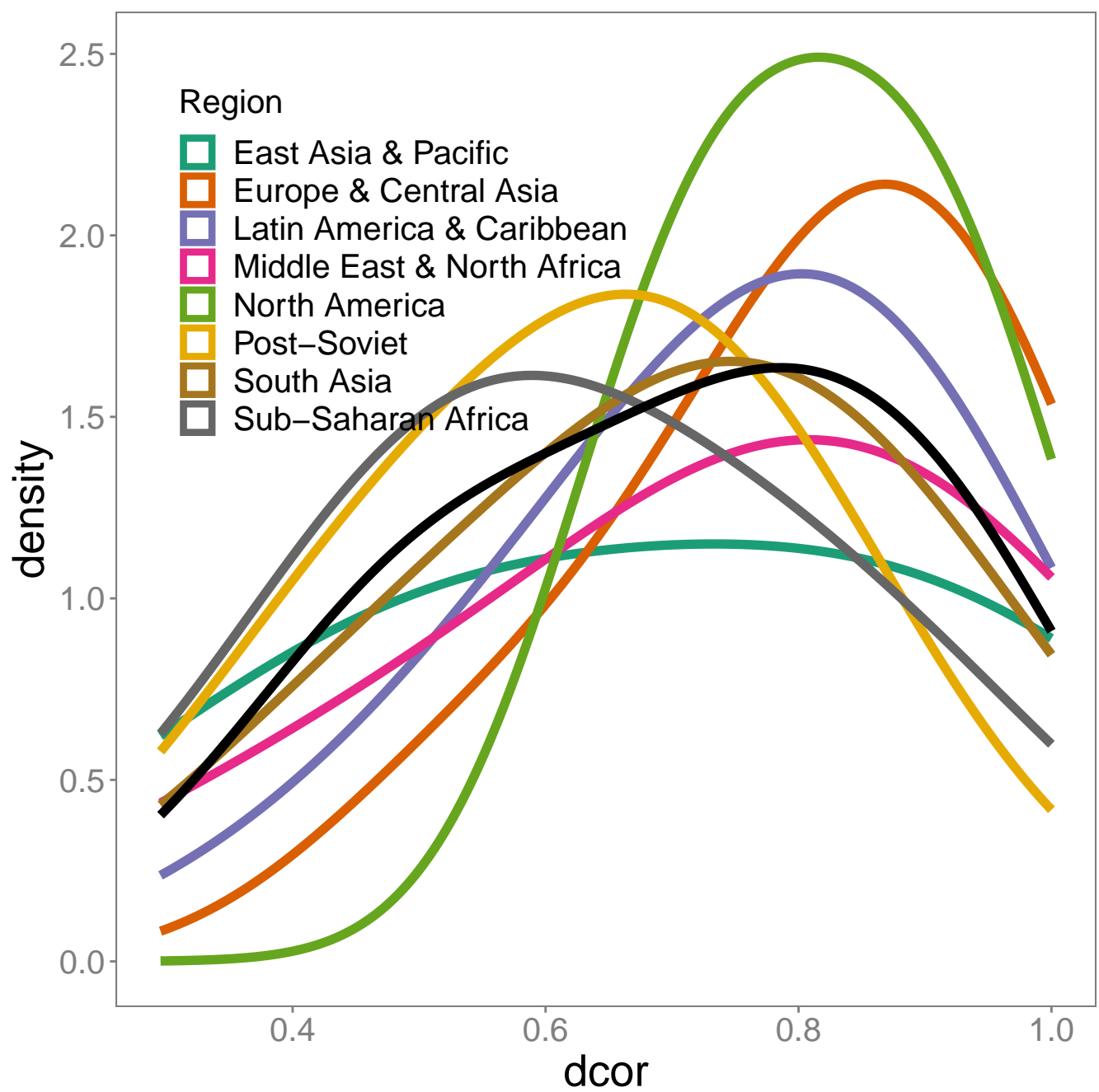
-1.0

-0.5

0.0


0.5

1.0




East Asia & Pacific

dcor = 0.583




Europe & Central Asia

dcor = 0.725




Latin America & Caribbean

dcor = 0.437




Middle East & North Africa

dcor = 0.519



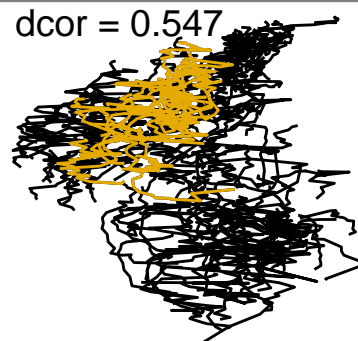
North America

dcor = 0.377




Post-Soviet

dcor = 0.547




South Asia

dcor = 0.648



Sub-Saharan Africa

dcor = 0.146



Dimension 4

HDI

dcor = 0.157

HDI

Region

- East Asia & Pacific
- Europe & Central Asia
- Latin America & Caribbean
- Middle East & North Africa
- North America
- Post-Soviet
- South Asia
- Sub-Saharan Africa

Dimension 5

0.8

0.6

0.4

0.2

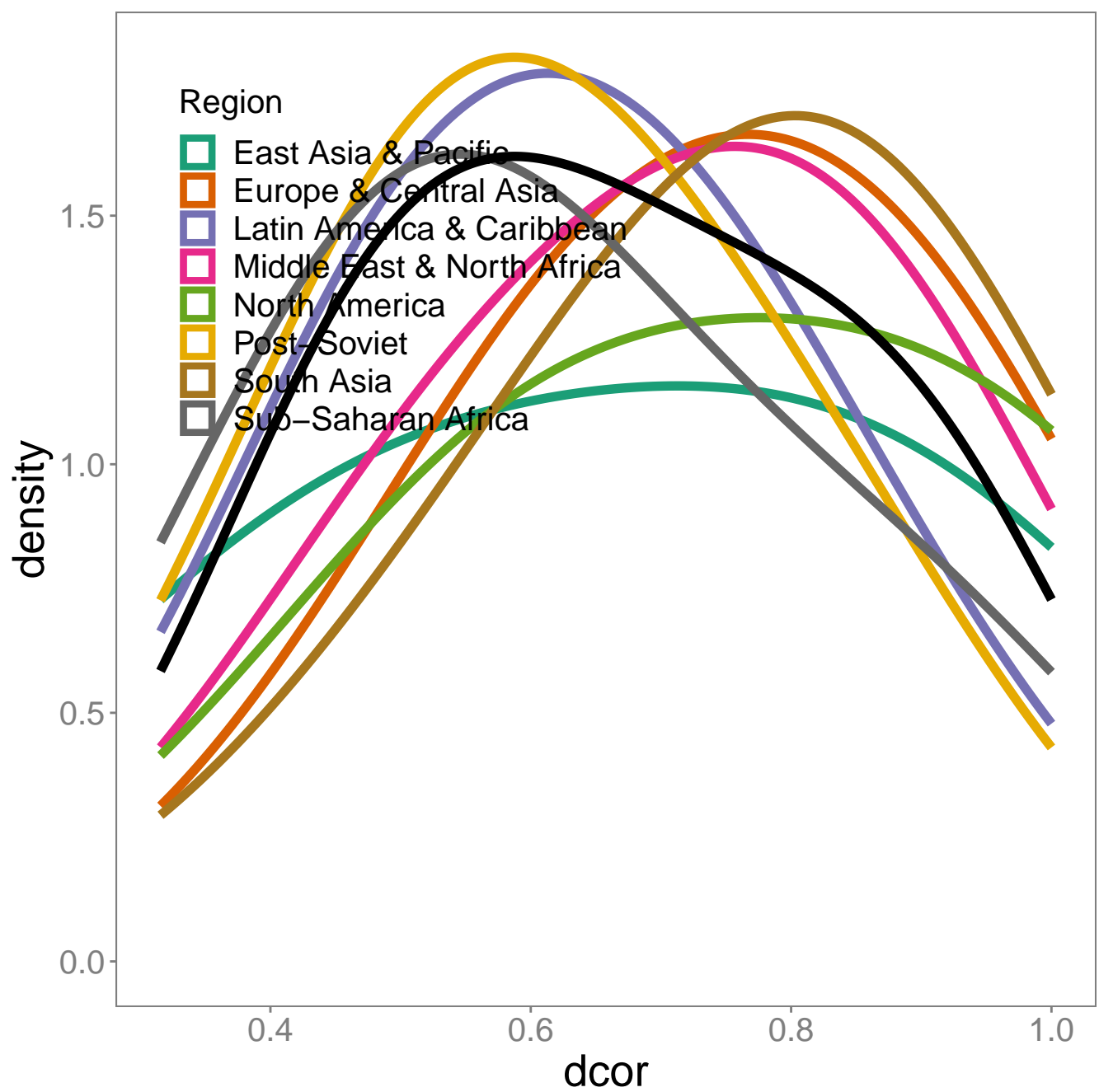
-1.0

-0.5


0.0

0.5


1.0




East Asia &amp; Pacific



Europe &amp; Central Asia




Latin America &amp; Caribbean



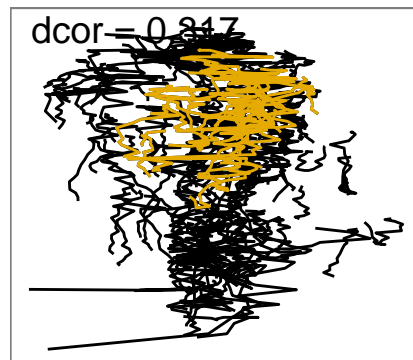
Middle East &amp; North Africa



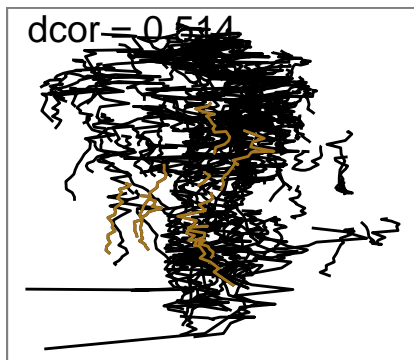
North America




Post-Soviet



South Asia



Sub-Saharan Africa



Dimension 5

$R^2 = 0.964$

- East Asia & Pacific
- Europe & Central Asia
- Latin America & Caribbean
- Middle East & North Africa
- North America
- Post-Soviet
- South Asia
- Sub-Saharan Africa

HDI

0.8

0.6

0.4

0.2

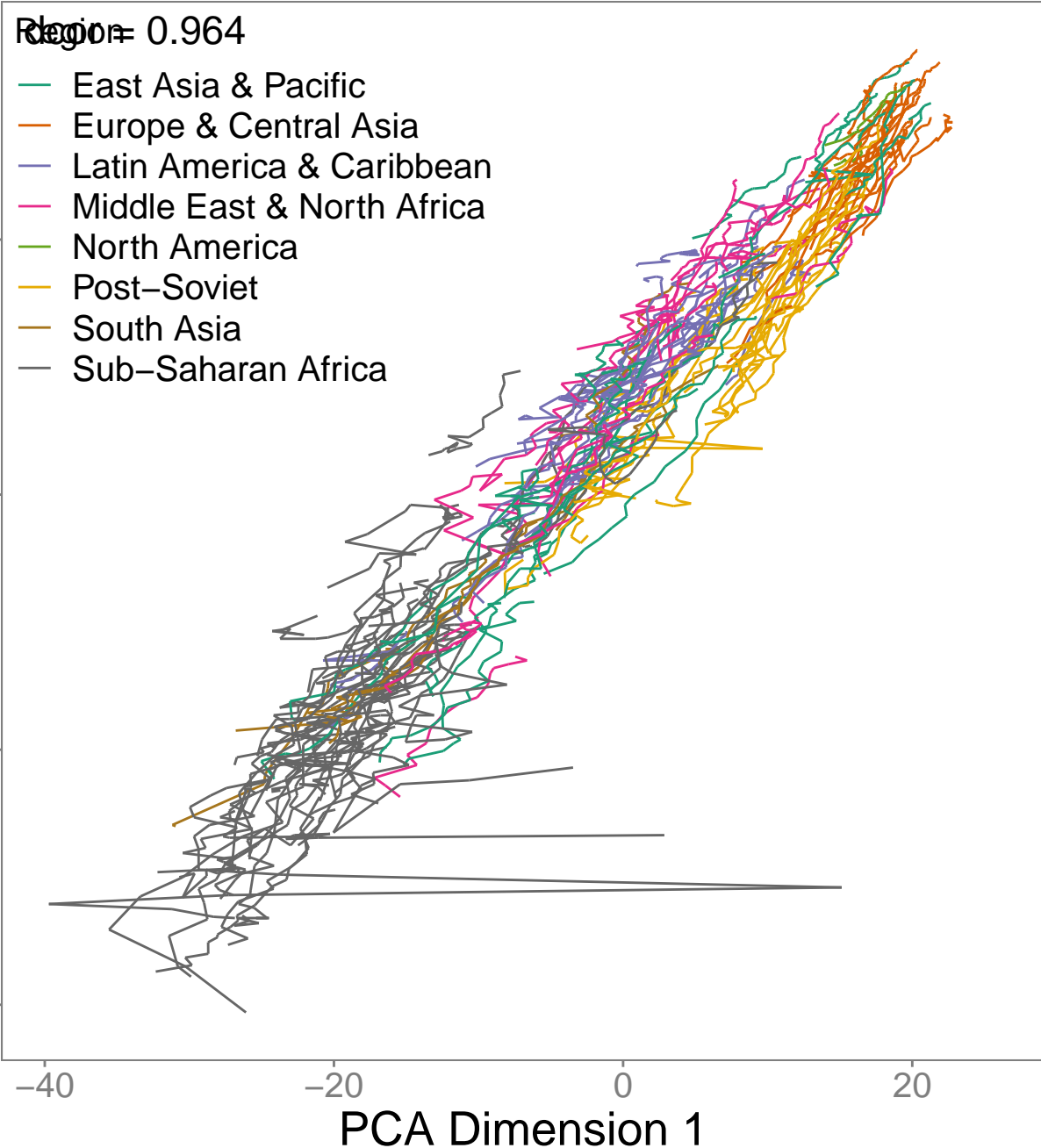
-40

-20

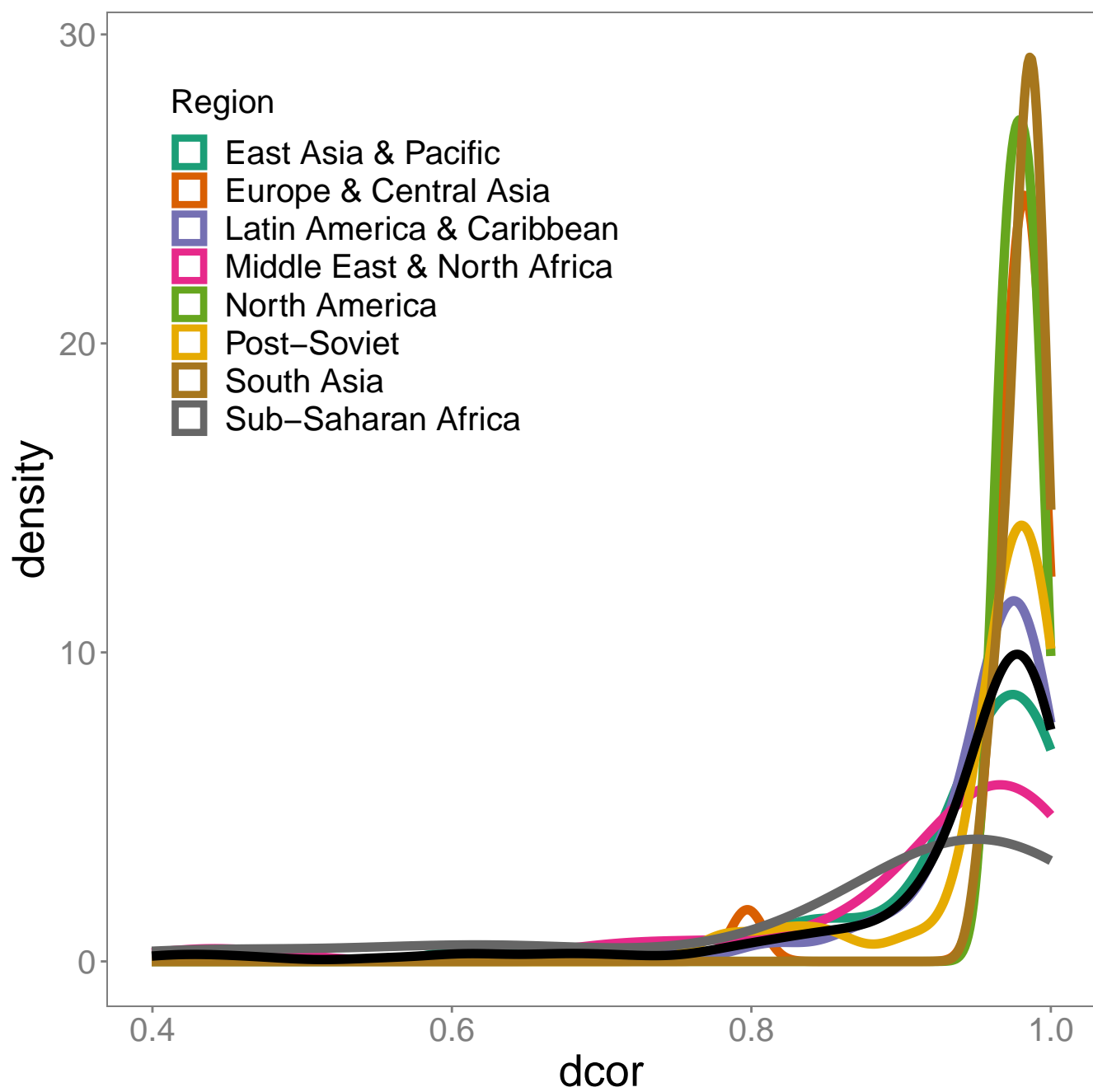
0

20

PCA Dimension 1








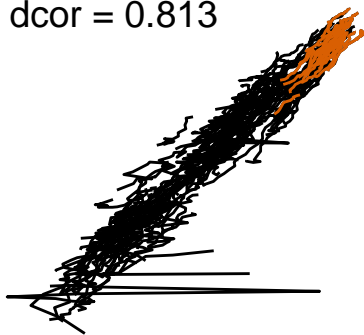
East Asia & Pacific

dcor = 0.960



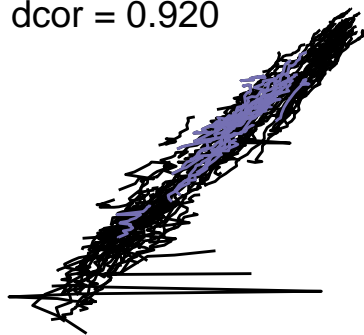
Europe & Central Asia

dcor = 0.813




Latin America & Caribbean

dcor = 0.920




Middle East & North Africa

dcor = 0.943



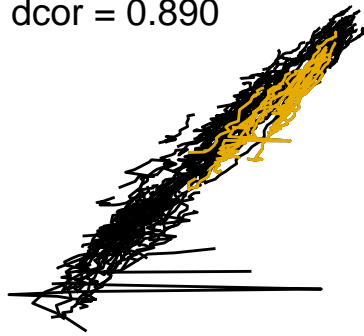
North America

dcor = 0.938



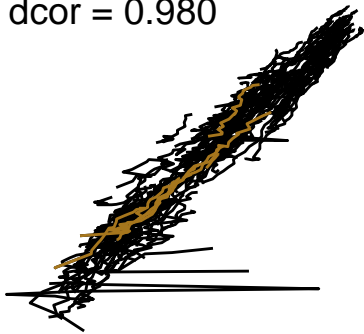
Post-Soviet

dcor = 0.890




South Asia

dcor = 0.980



Sub-Saharan Africa

dcor = 0.874



PCA Dimension 1

HDI

Region = 0.303

- East Asia & Pacific
- Europe & Central Asia
- Latin America & Caribbean
- Middle East & North Africa
- North America
- Post-Soviet
- South Asia
- Sub-Saharan Africa

HDI

0.8

0.6

0.4

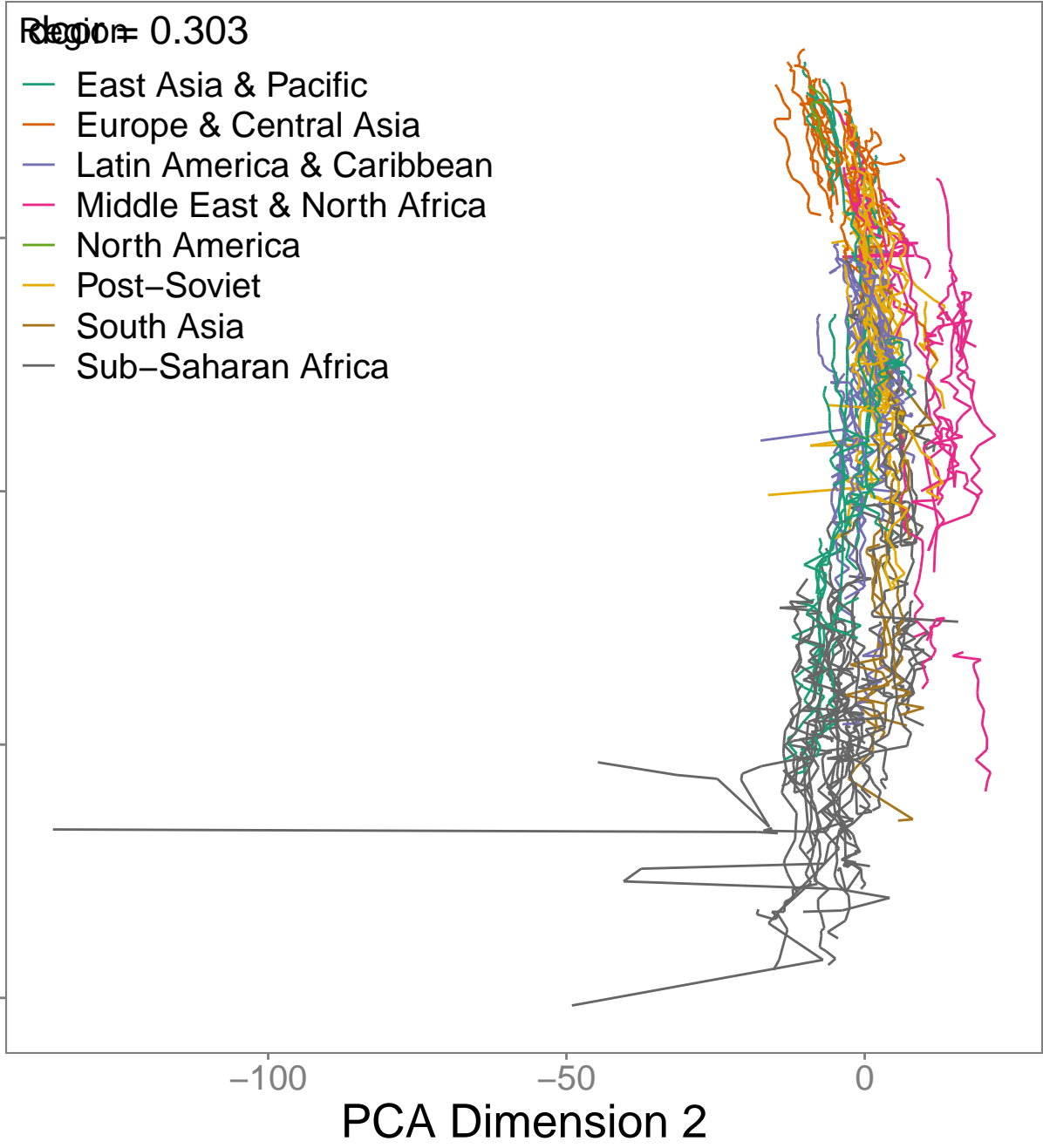
0.2

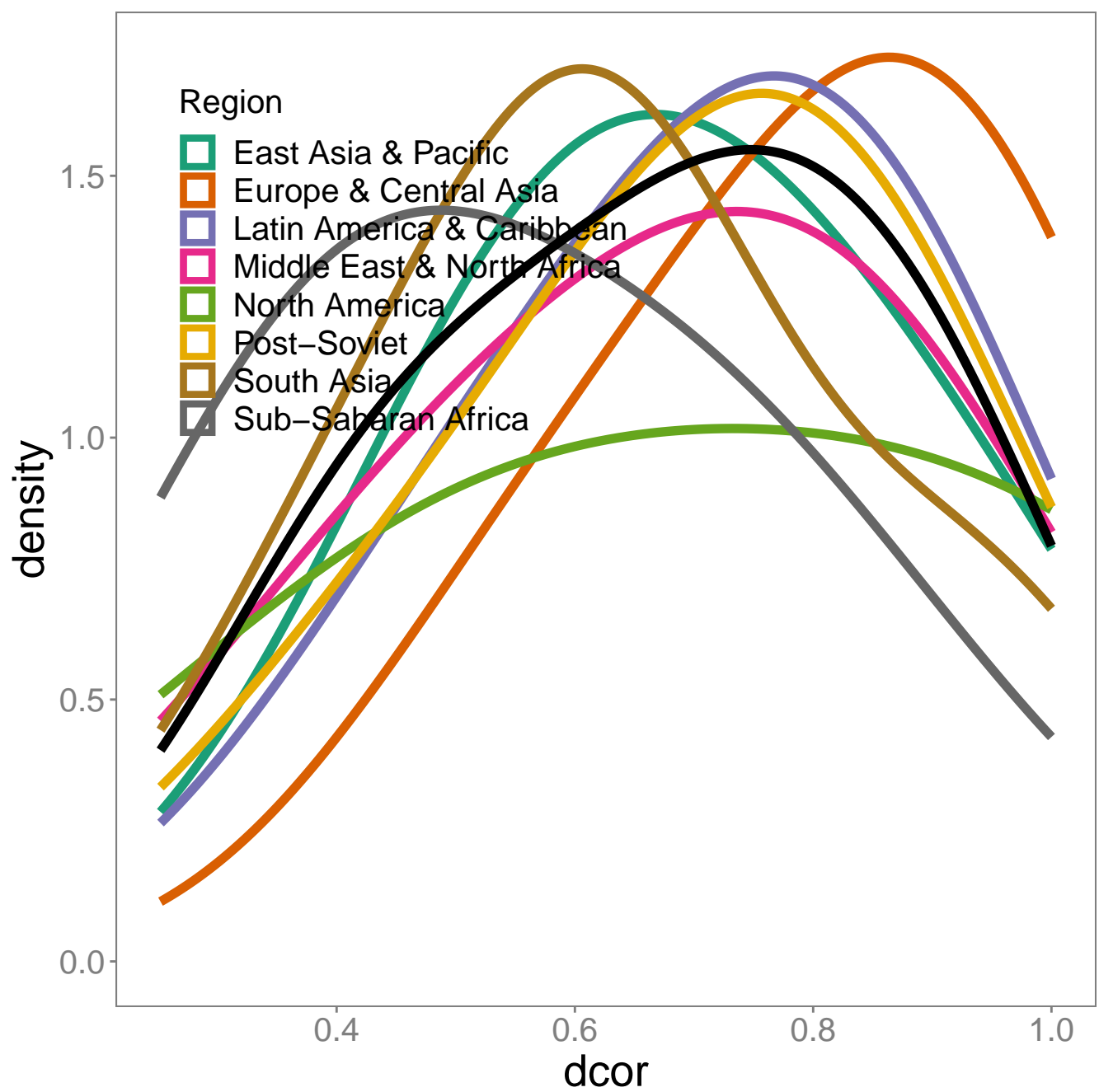
-100

-50

0

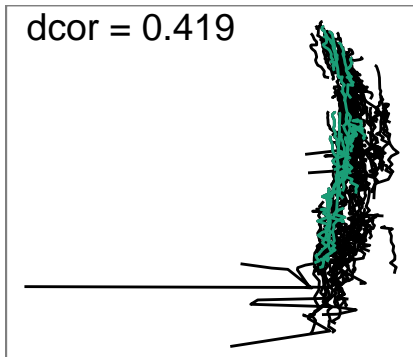
PCA Dimension 2





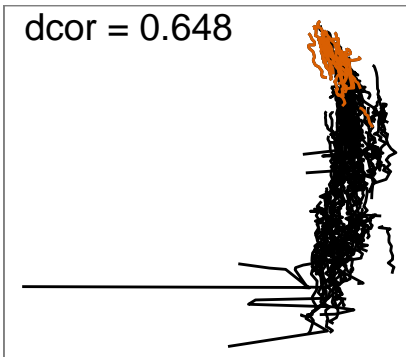
East Asia & Pacific

dcor = 0.419



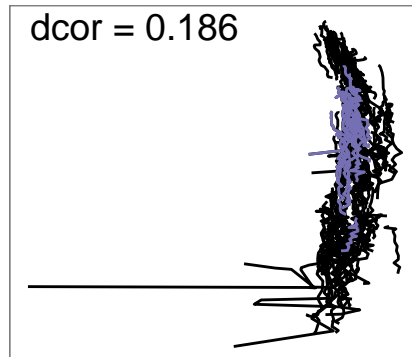
Europe & Central Asia

dcor = 0.648



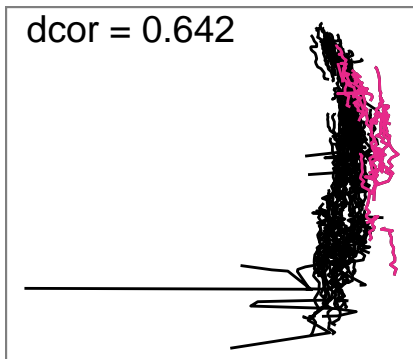
Latin America & Caribbean

dcor = 0.186



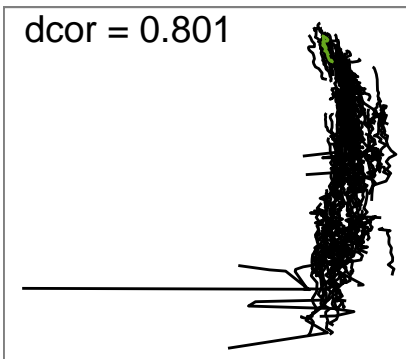
Middle East & North Africa

dcor = 0.642



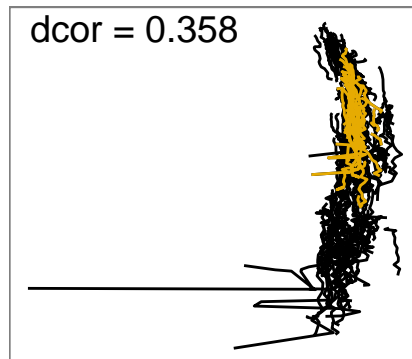
North America

dcor = 0.801



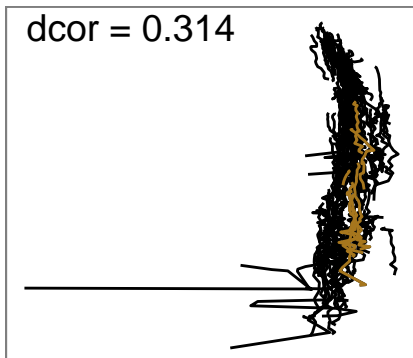
Post-Soviet

dcor = 0.358



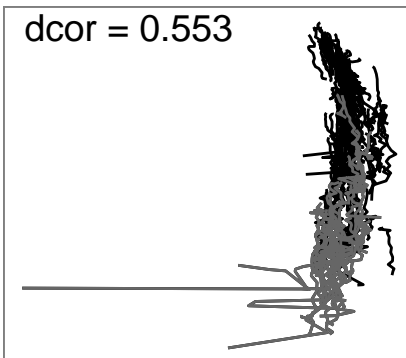
South Asia

dcor = 0.314



Sub-Saharan Africa

dcor = 0.553



PCA Dimension 2

dcor = 0.148

Region

- East Asia & Pacific
- Europe & Central Asia
- Latin America & Caribbean
- Middle East & North Africa
- North America
- Post-Soviet
- South Asia
- Sub-Saharan Africa

HDI

0.8

0.6

0.4

0.2

-100

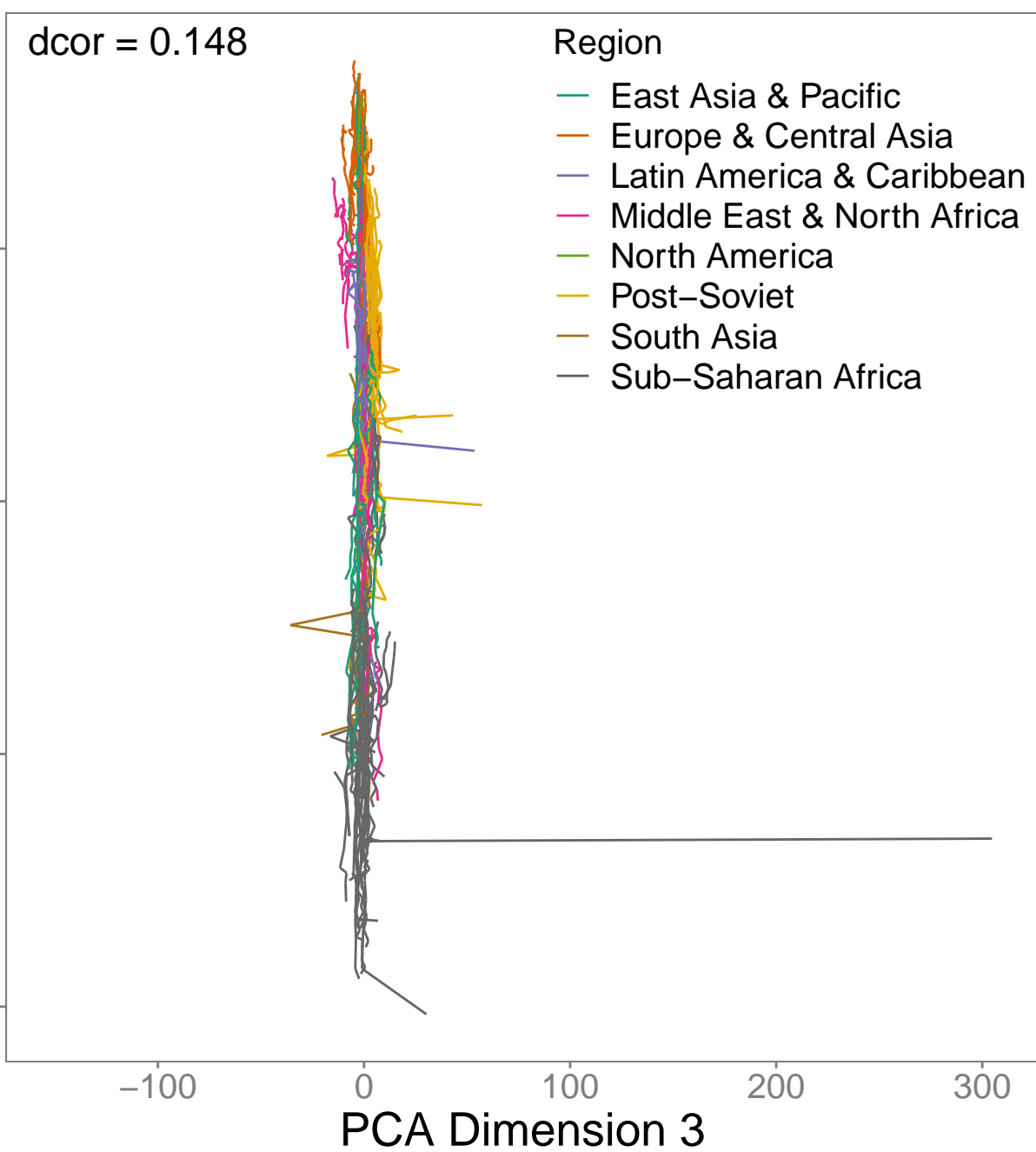
0

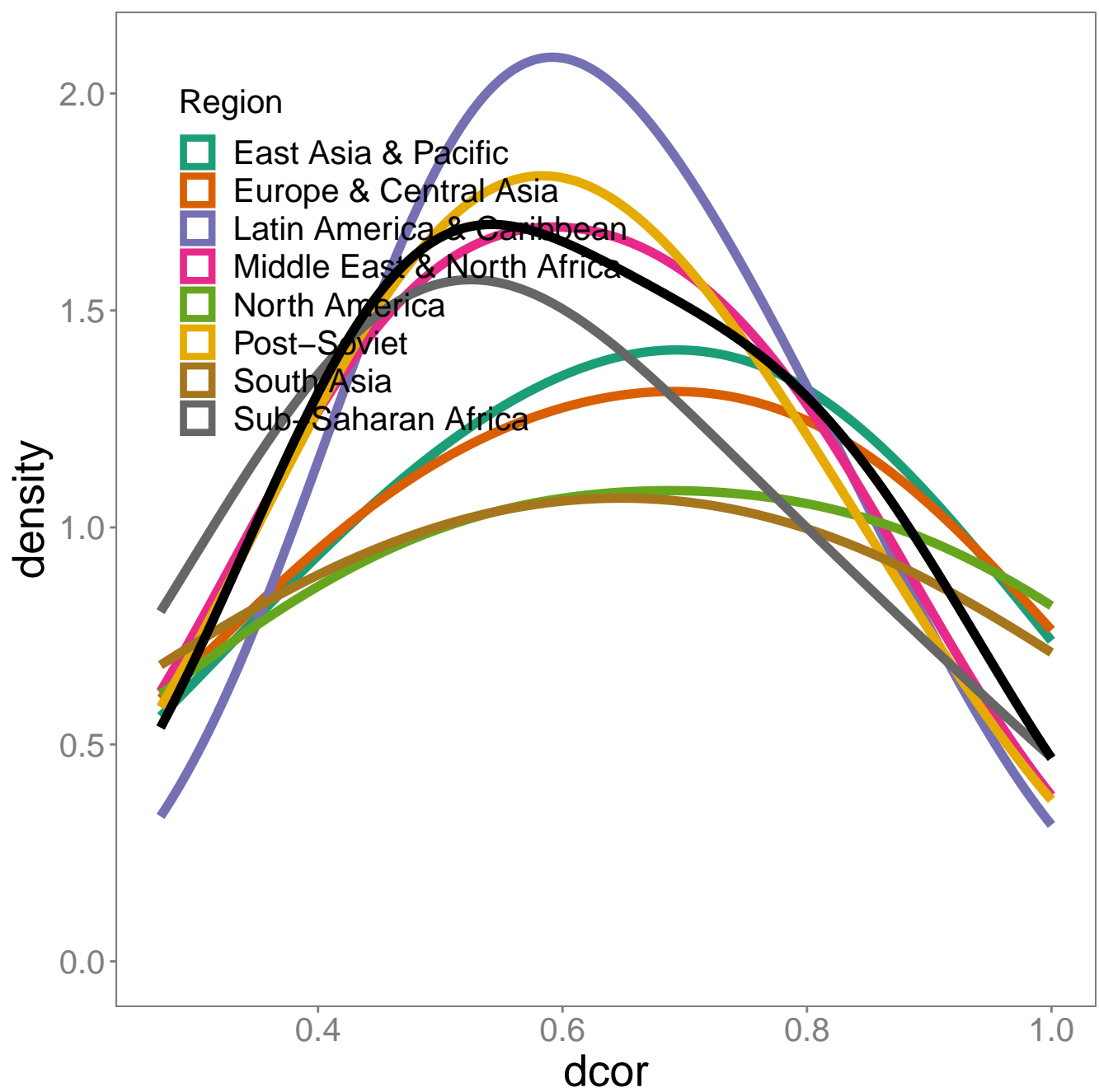
100

200

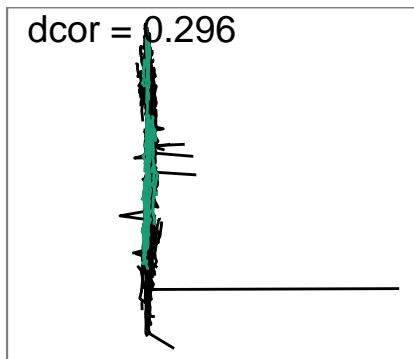
300

PCA Dimension 3

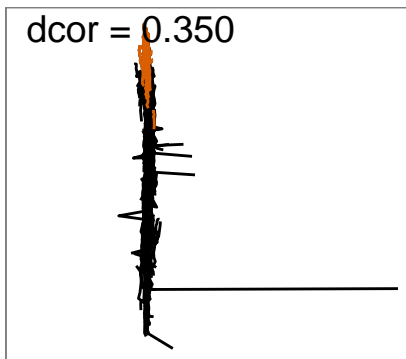




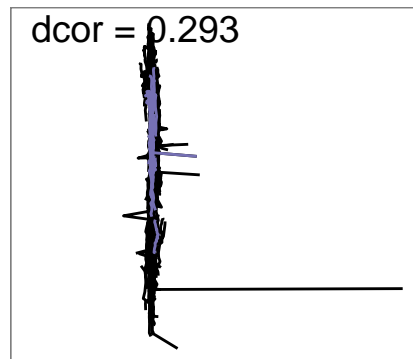
East Asia & Pacific



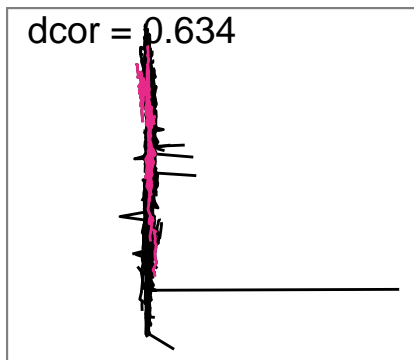
Europe & Central Asia



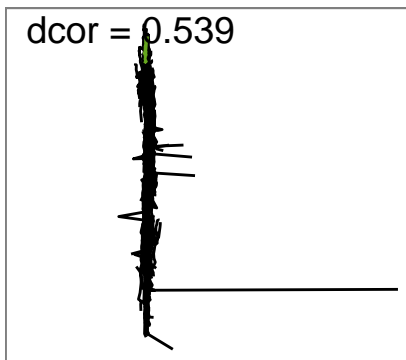
Latin America & Caribbean



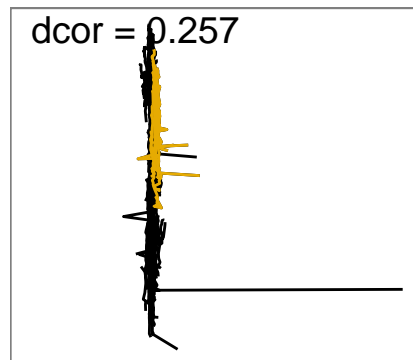
Middle East & North Africa



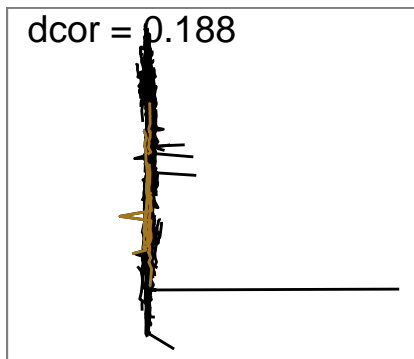
North America



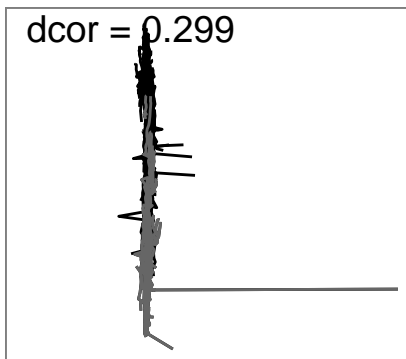
Post-Soviet



South Asia



Sub-Saharan Africa



PCA Dimension 3

HDI



dcor = 0.201

Region

- East Asia & Pacific
- Europe & Central Asia
- Latin America & Caribbean
- Middle East & North Africa
- North America
- Post-Soviet
- South Asia
- Sub-Saharan Africa

HDI

0.8

0.6

0.4

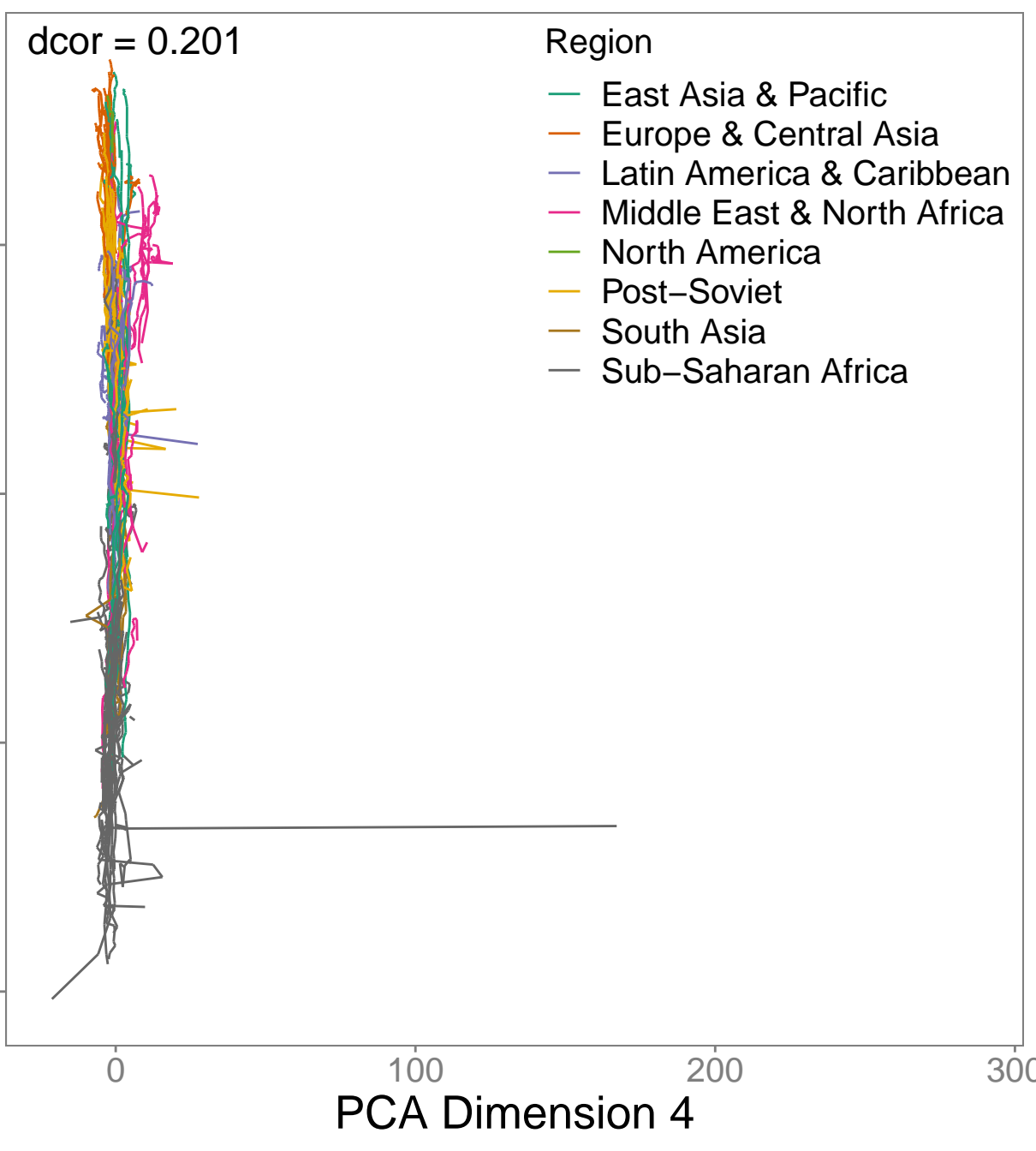
0.2

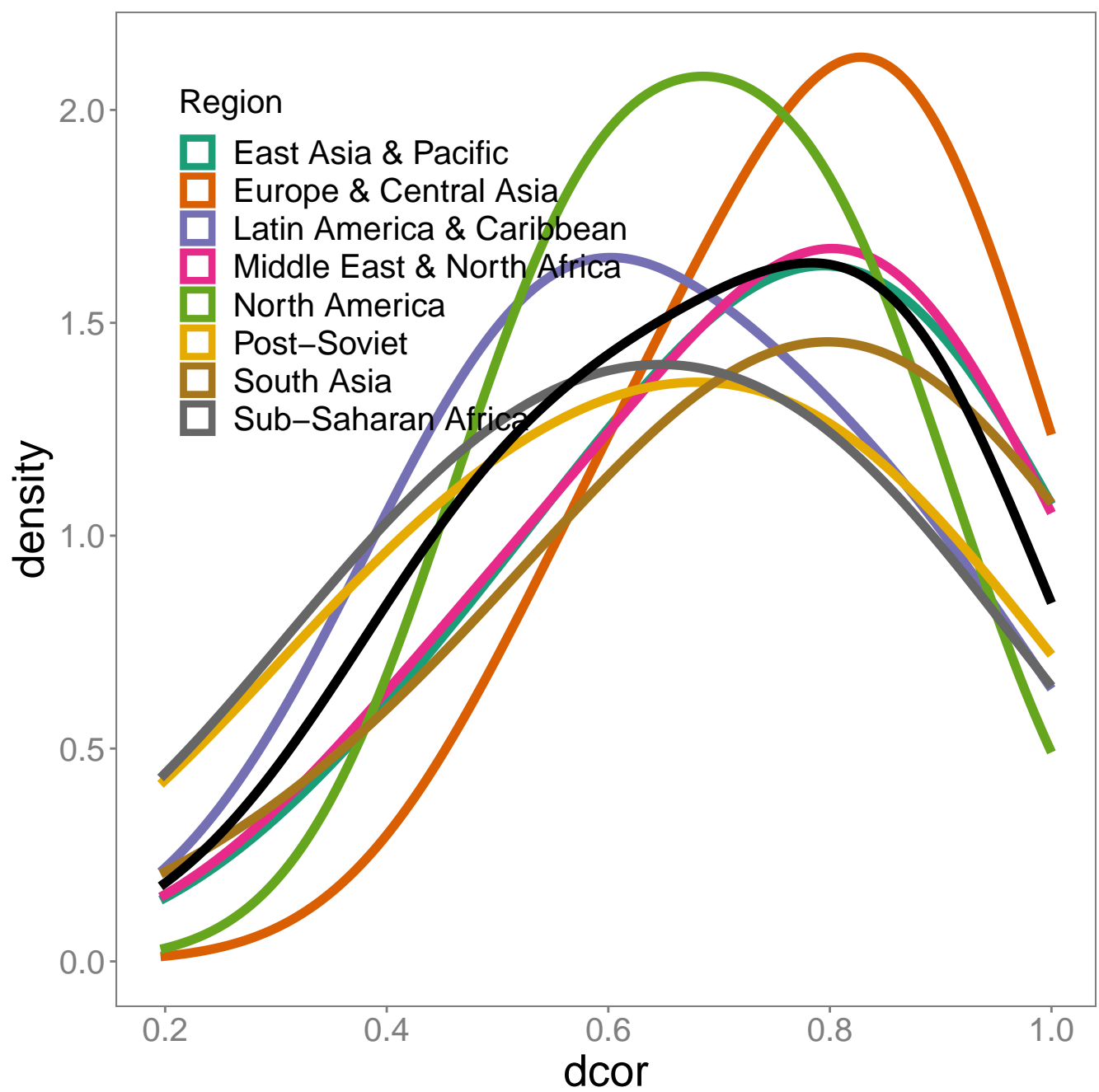
100

200

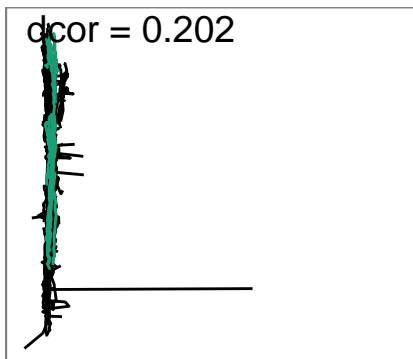
300

PCA Dimension 4

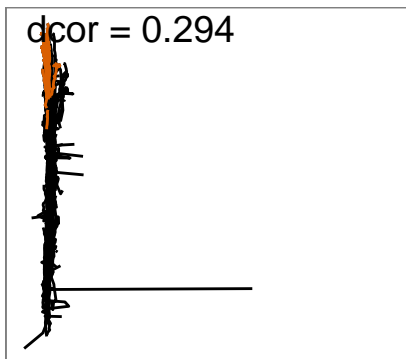




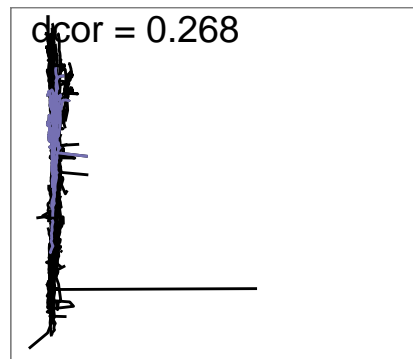
East Asia & Pacific



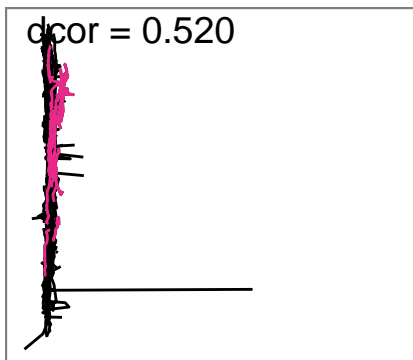
Europe & Central Asia



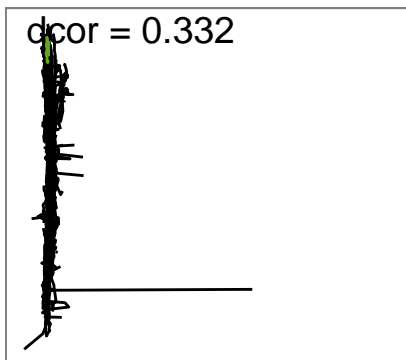
Latin America & Caribbean



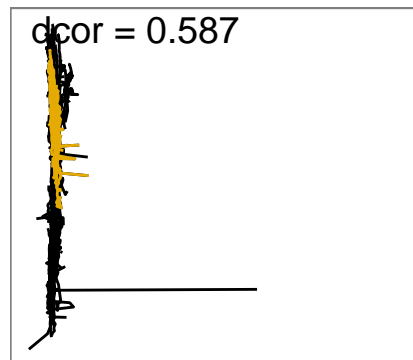
Middle East & North Africa



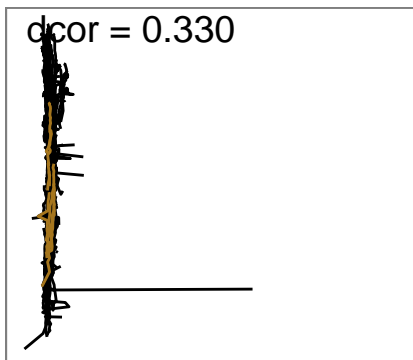
North America



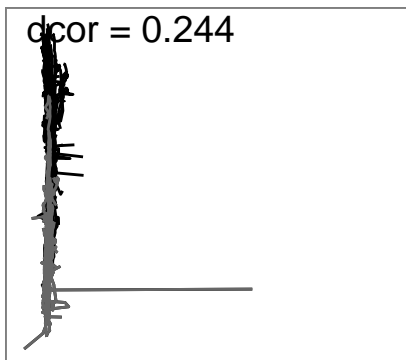
Post-Soviet



South Asia



Sub-Saharan Africa



PCA Dimension 4

HDI

dcor = 0.18

Region

- East Asia & Pacific
- Europe & Central Asia
- Latin America & Caribbean
- Middle East & North Africa
- North America
- Post-Soviet
- South Asia
- Sub-Saharan Africa

HDI

0.8

0.6

0.4

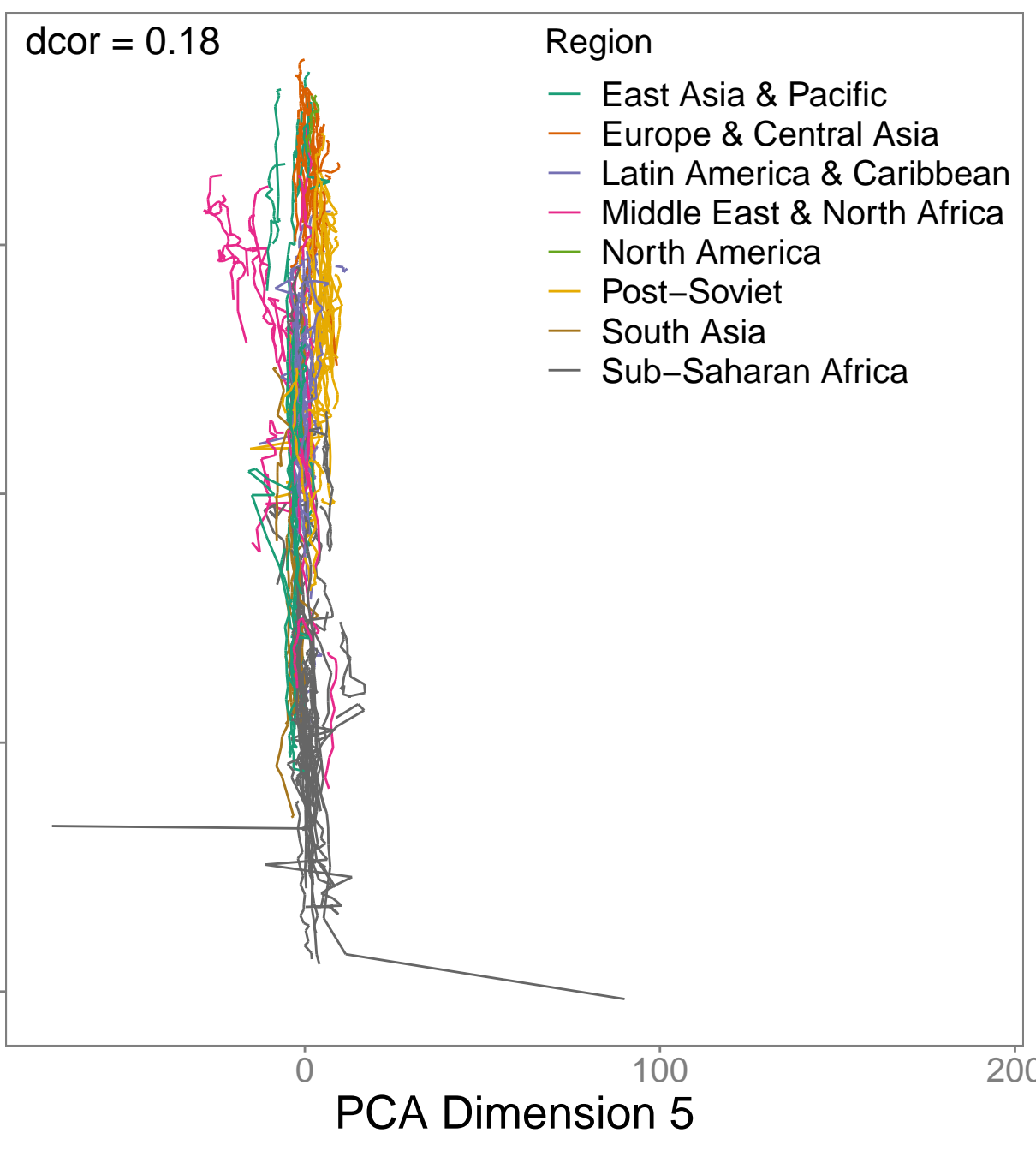
0.2

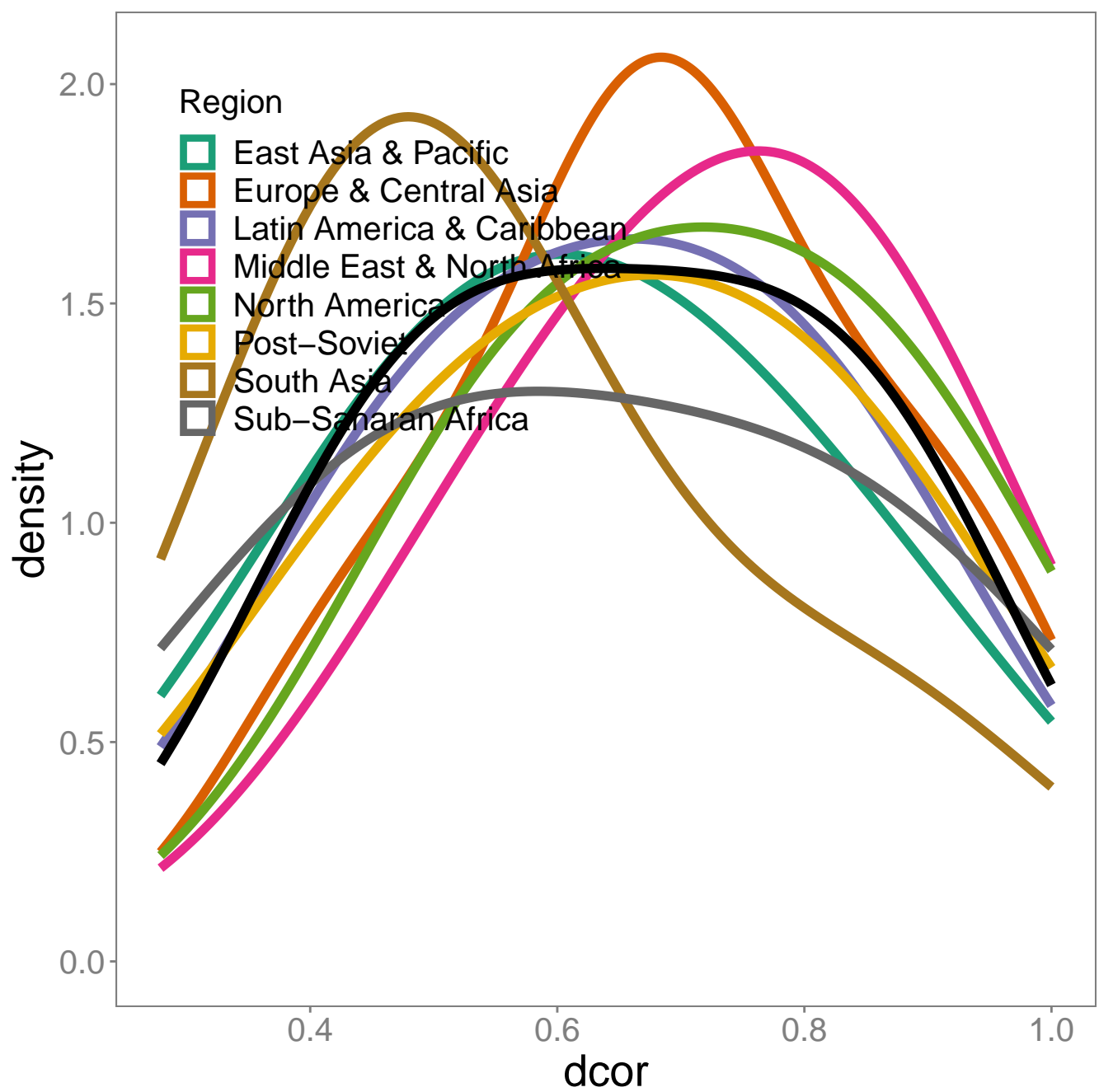
0

100

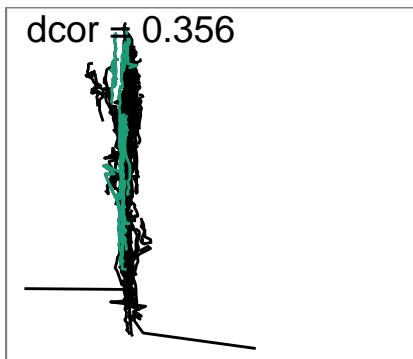
200

PCA Dimension 5

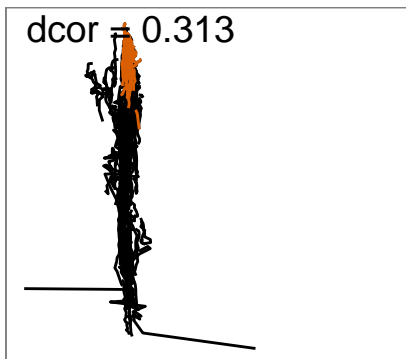




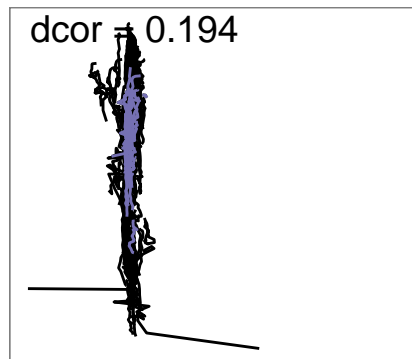
East Asia & Pacific



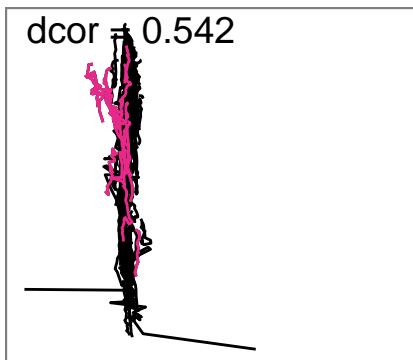
Europe & Central Asia



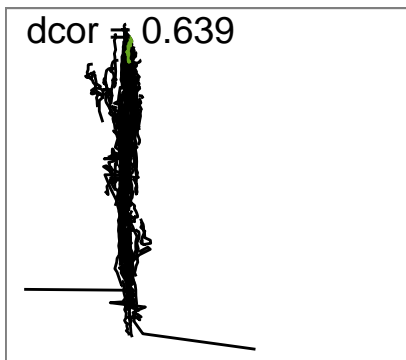
Latin America & Caribbean



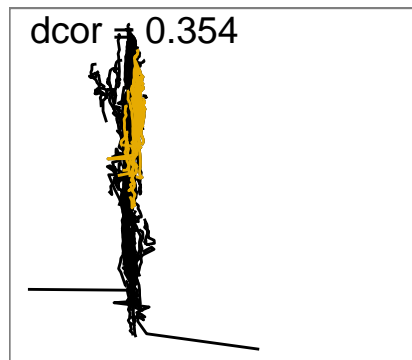
Middle East & North Africa



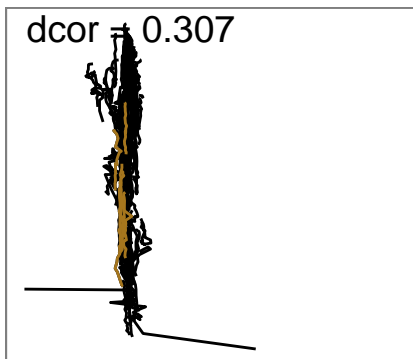
North America



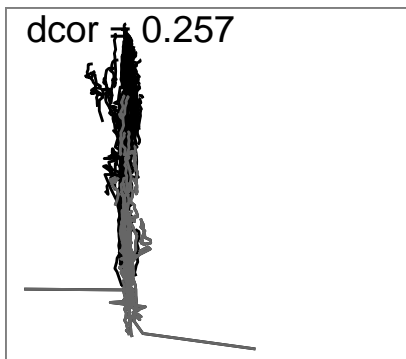
Post-Soviet



South Asia



Sub-Saharan Africa



PCA Dimension 5

HDI

year = 0.934

- 1995
- 2000
- 2005
- 2010
- 2015
- 2020

HDI

Dimension 1

0.8

0.6

0.4

0.2


-2

-1

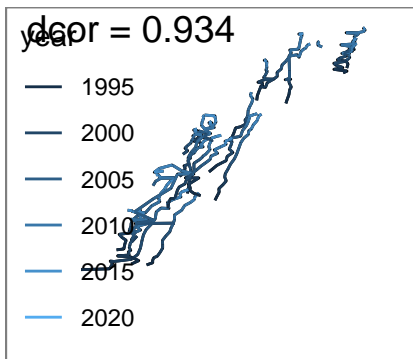
0

1

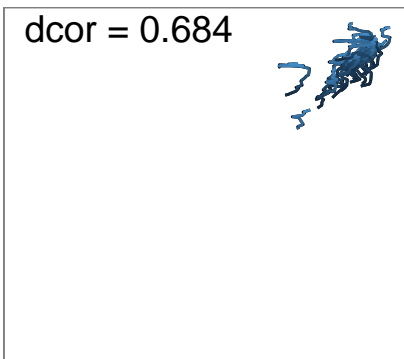
2



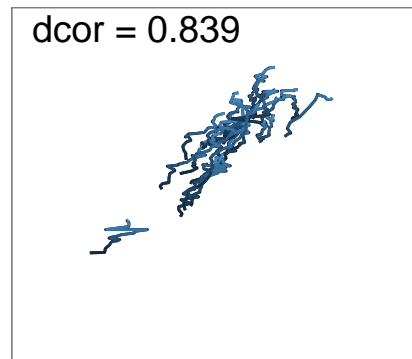
East Asia & Pacific



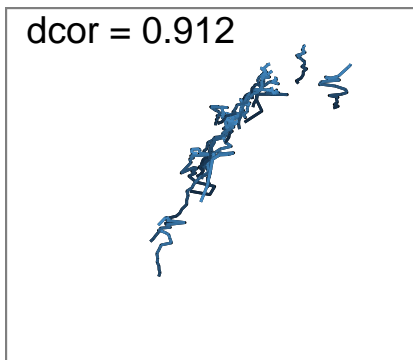
Europe & Central Asia



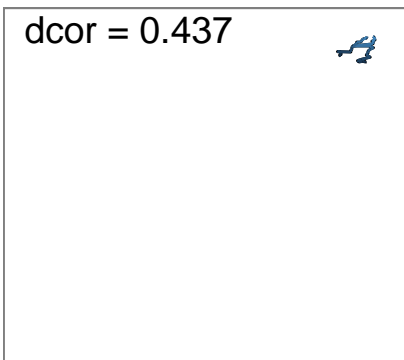
Latin America & Caribbean




Middle East & North Africa



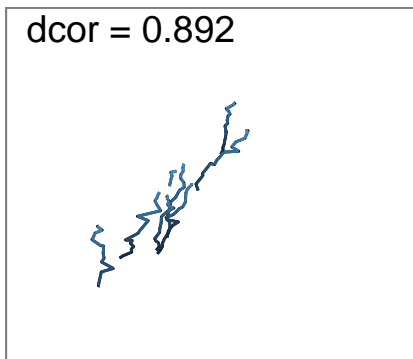
North America



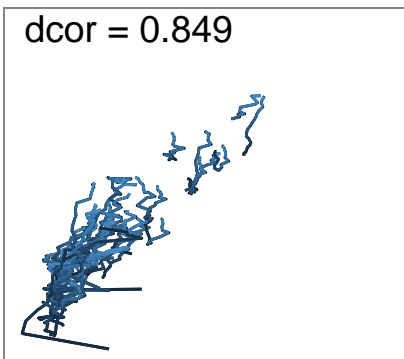
Post-Soviet



South Asia



Sub-Saharan Africa



Dimension 1

HDI



dcor = 0.266

HDI

Dimension 2

year

— 1995  
— 2000  
— 2005  
— 2010  
— 2015  
— 2020

0.8

0.6

0.4

0.2

-1.0

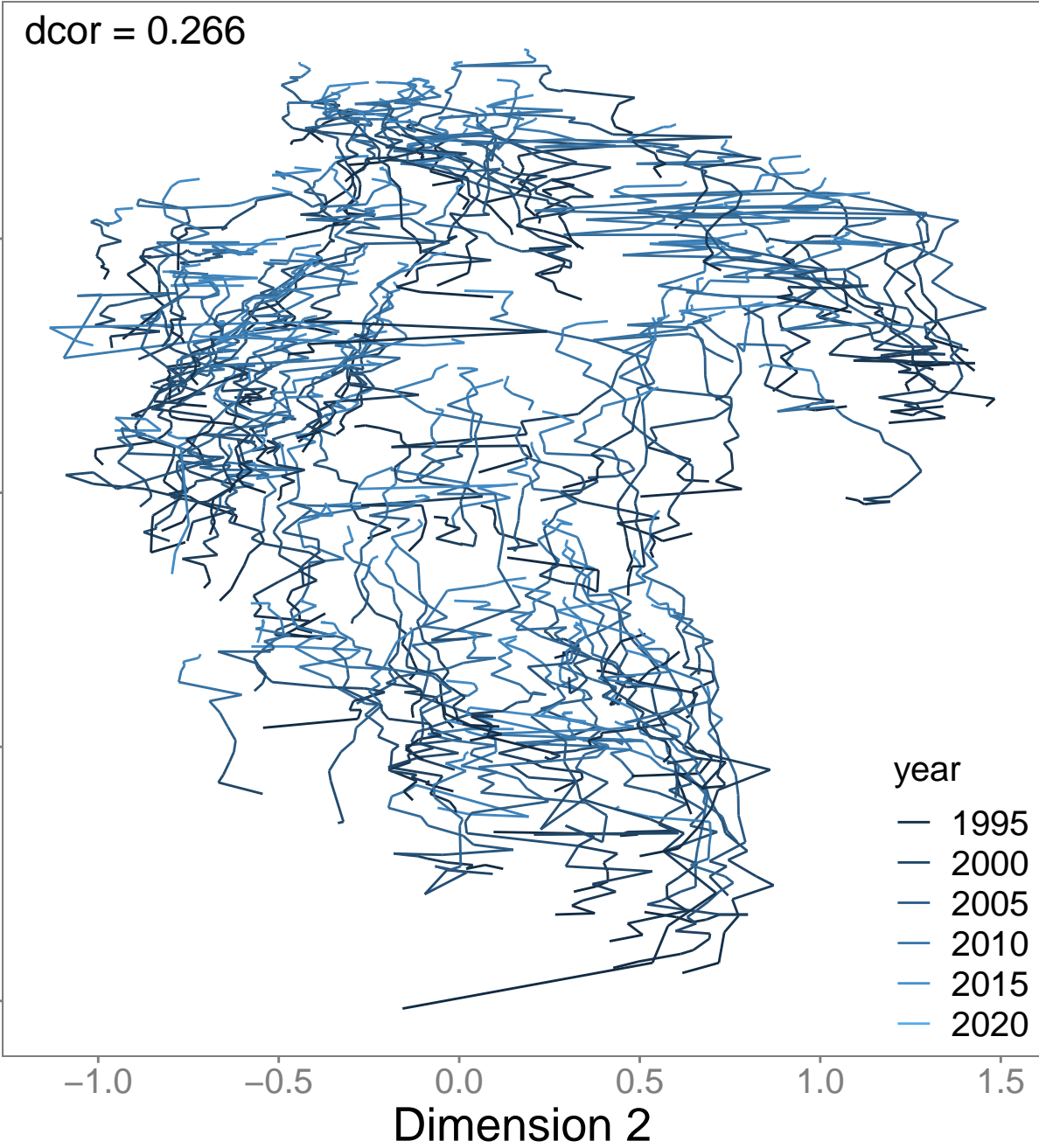
-0.5

0.0

0.5

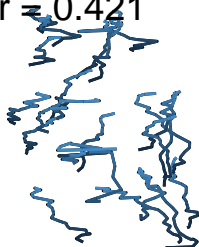
1.0

1.5



East Asia & Pacific

dcor = 0.421




Europe & Central Asia

dcor = 0.368




Latin America & Caribbean

dcor = 0.279



Middle East & North Africa

dcor = 0.328



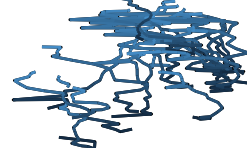
North America

dcor = 0.299



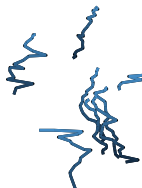
Post-Soviet

dcor = 0.356




South Asia

dcor = 0.442



Sub-Saharan Africa

dcor = 0.535



year



Dimension 2

HDI

dcor = 0.214

HDI

0.8

0.6

0.4

0.2

year

— 1995  
— 2000  
— 2005  
— 2010  
— 2015  
— 2020

-1.0

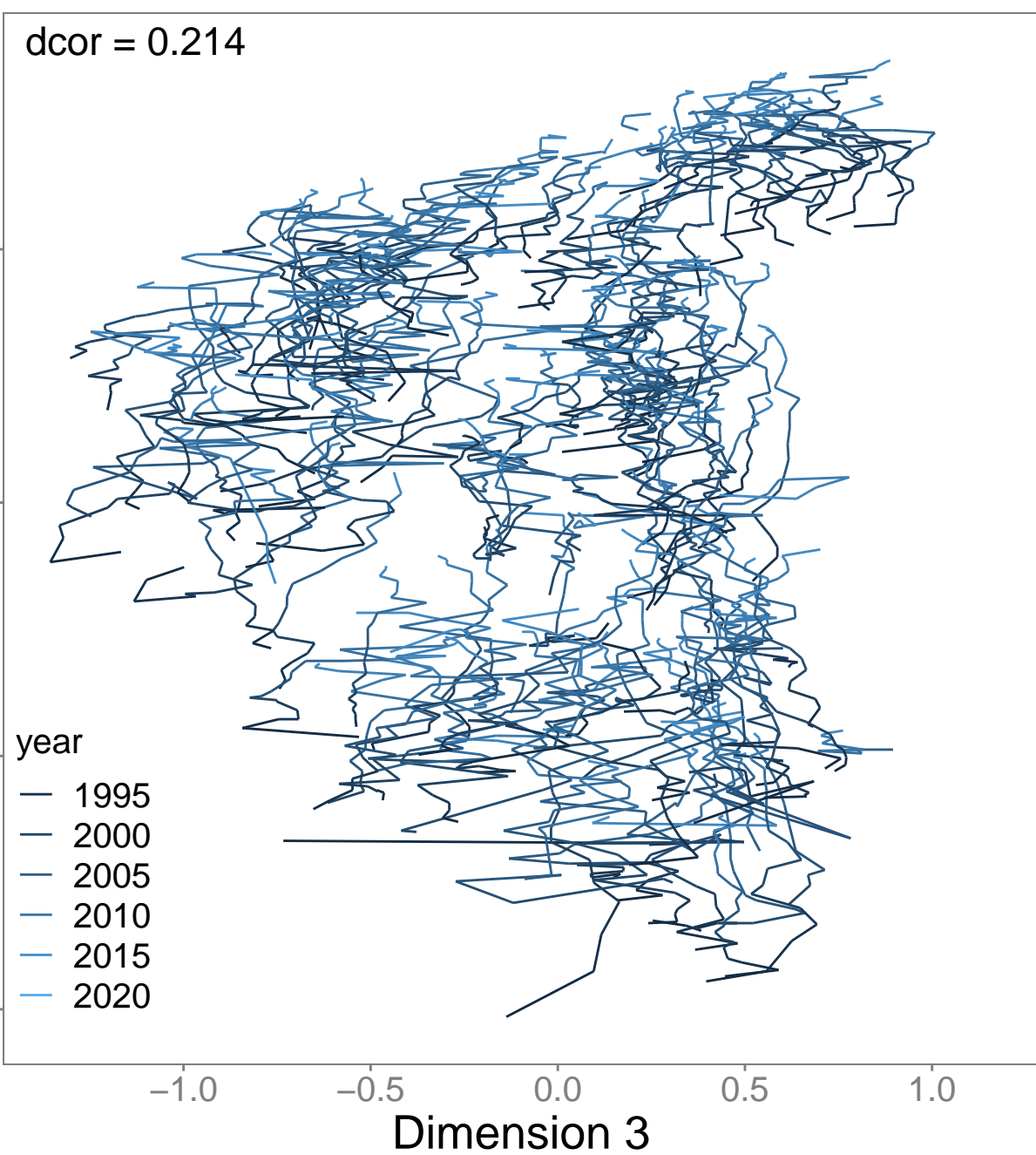
-0.5

0.0

0.5

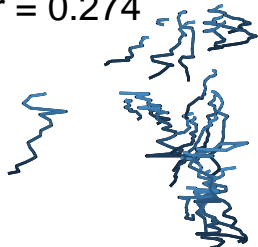
1.0

Dimension 3




East Asia & Pacific

dcor = 0.274



Europe & Central Asia

dcor = 0.587



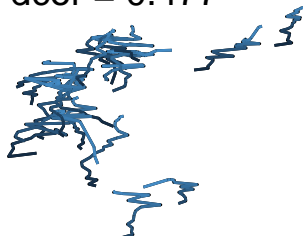
Latin America & Caribbean

dcor = 0.130



Middle East & North Africa

dcor = 0.477



North America

dcor = 0.741




Post-Soviet

dcor = 0.532



South Asia

dcor = 0.351



Sub-Saharan Africa

dcor = 0.369



Dimension 3

HDI

year

1995  
2000  
2005  
2010  
2015  
2020

dcor = 0.309

HDI

0.8

0.6

0.4

0.2

year

- 1995
- 2000
- 2005
- 2010
- 2015
- 2020

-1.0

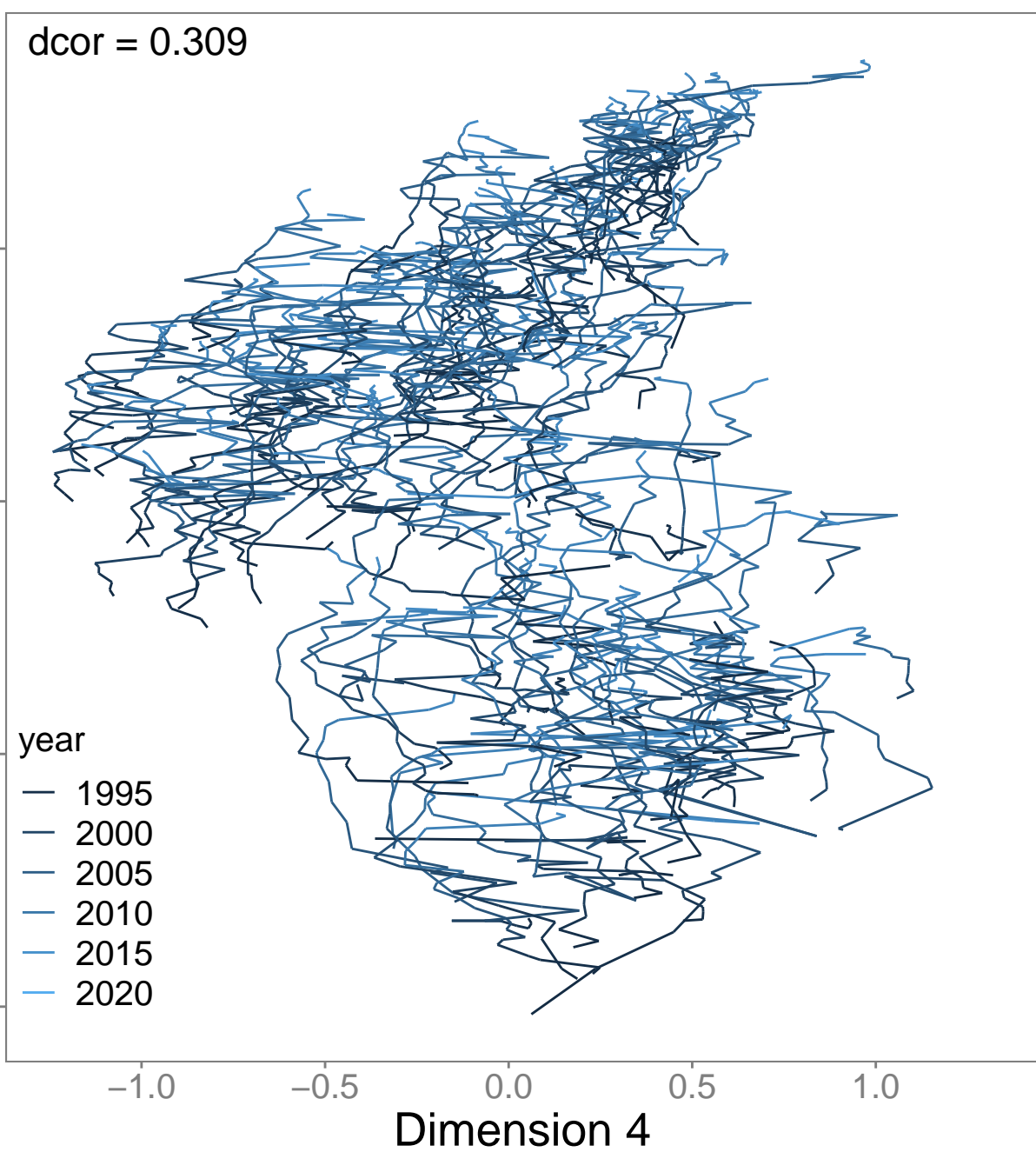
-0.5

0.0

0.5

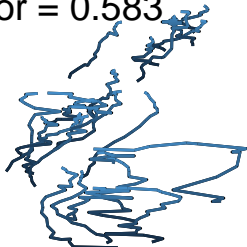
1.0

Dimension 4



East Asia & Pacific

dcor = 0.583




Europe & Central Asia

dcor = 0.725



Latin America & Caribbean

dcor = 0.437



Middle East & North Africa

dcor = 0.519




North America

dcor = 0.377




Post-Soviet

dcor = 0.547



South Asia

dcor = 0.648



Sub-Saharan Africa

dcor = 0.146



Dimension 4

HDI

year

— 1995  
— 2000  
— 2005  
— 2010  
— 2015  
— 2020

dcor = 0.157

HDI

0.8

0.6

0.4

0.2

-1.0

-0.5

0.0

0.5

1.0

Dimension 5

year

— 1995

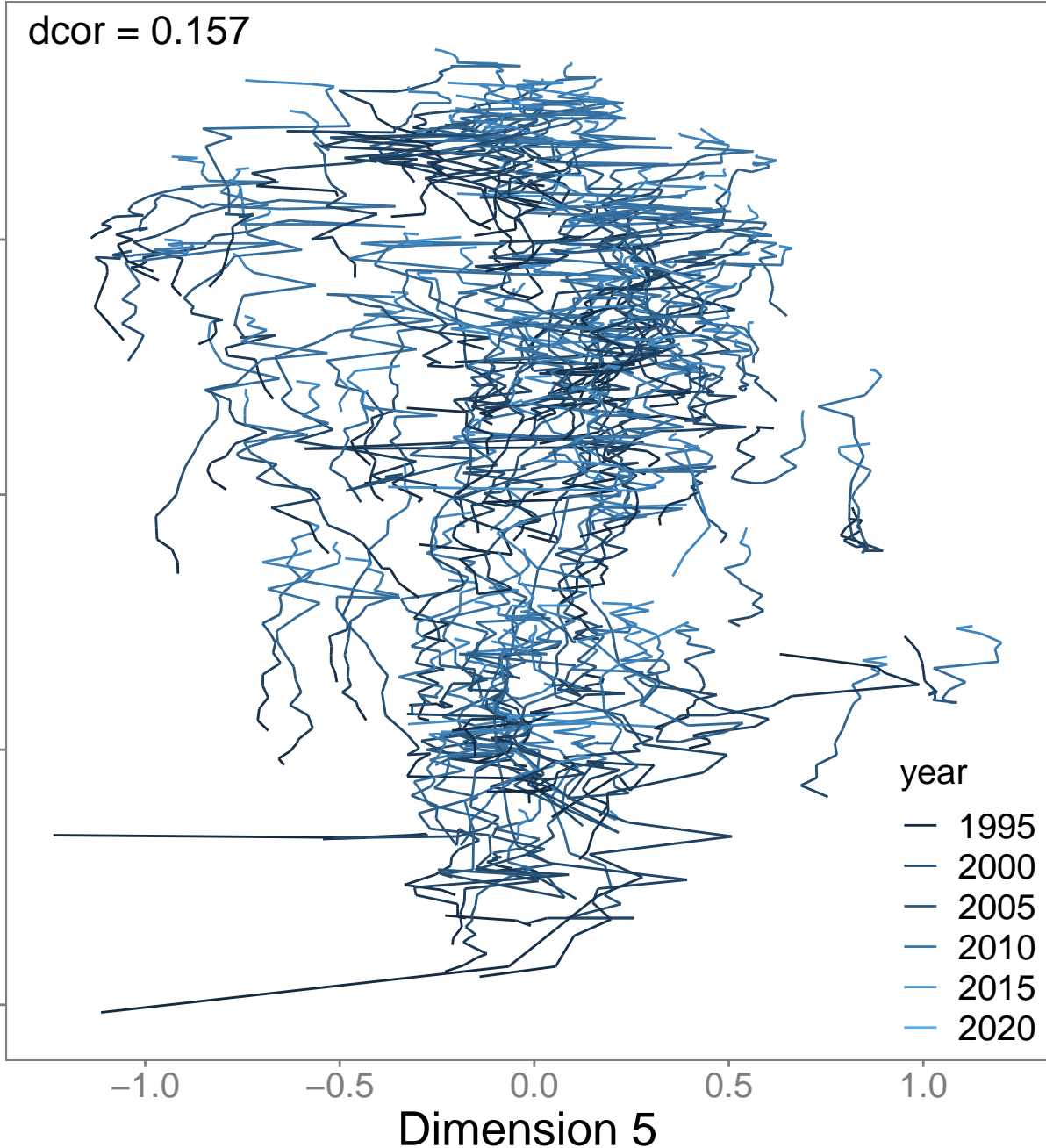
— 2000

— 2005

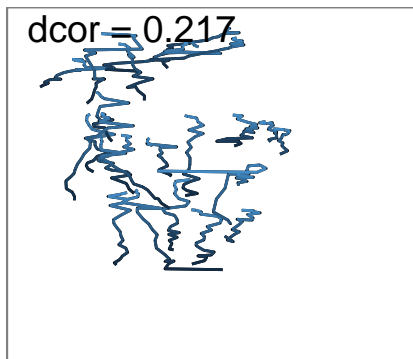
— 2010

— 2015

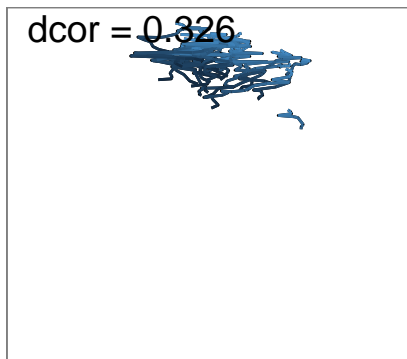
— 2020



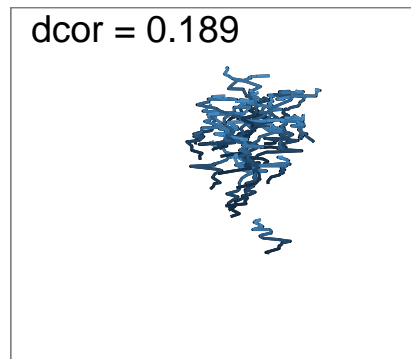
East Asia &amp; Pacific



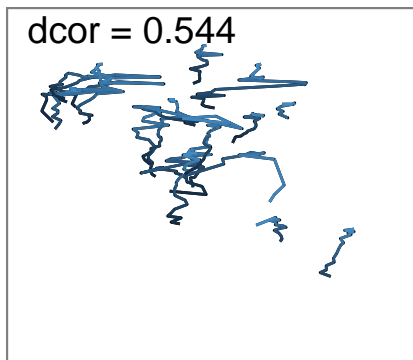
Europe &amp; Central Asia



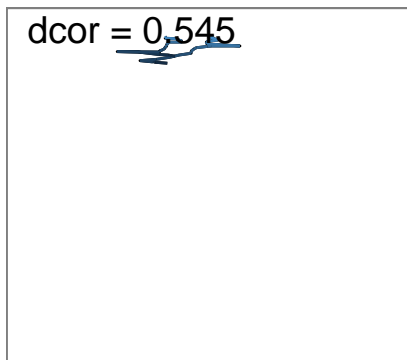
Latin America &amp; Caribbean



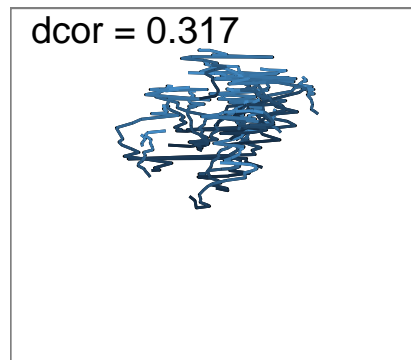
Middle East &amp; North Africa



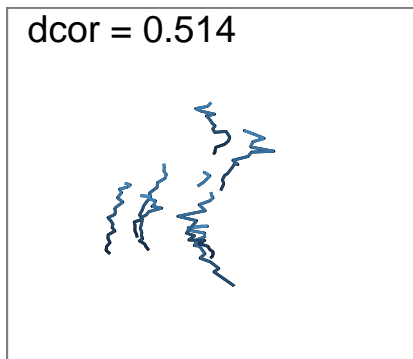
North America



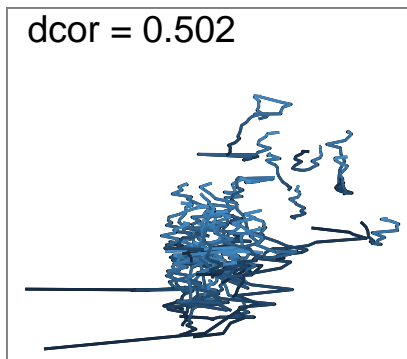
Post-Soviet



South Asia



Sub-Saharan Africa



year

— 1995

— 2000

— 2005

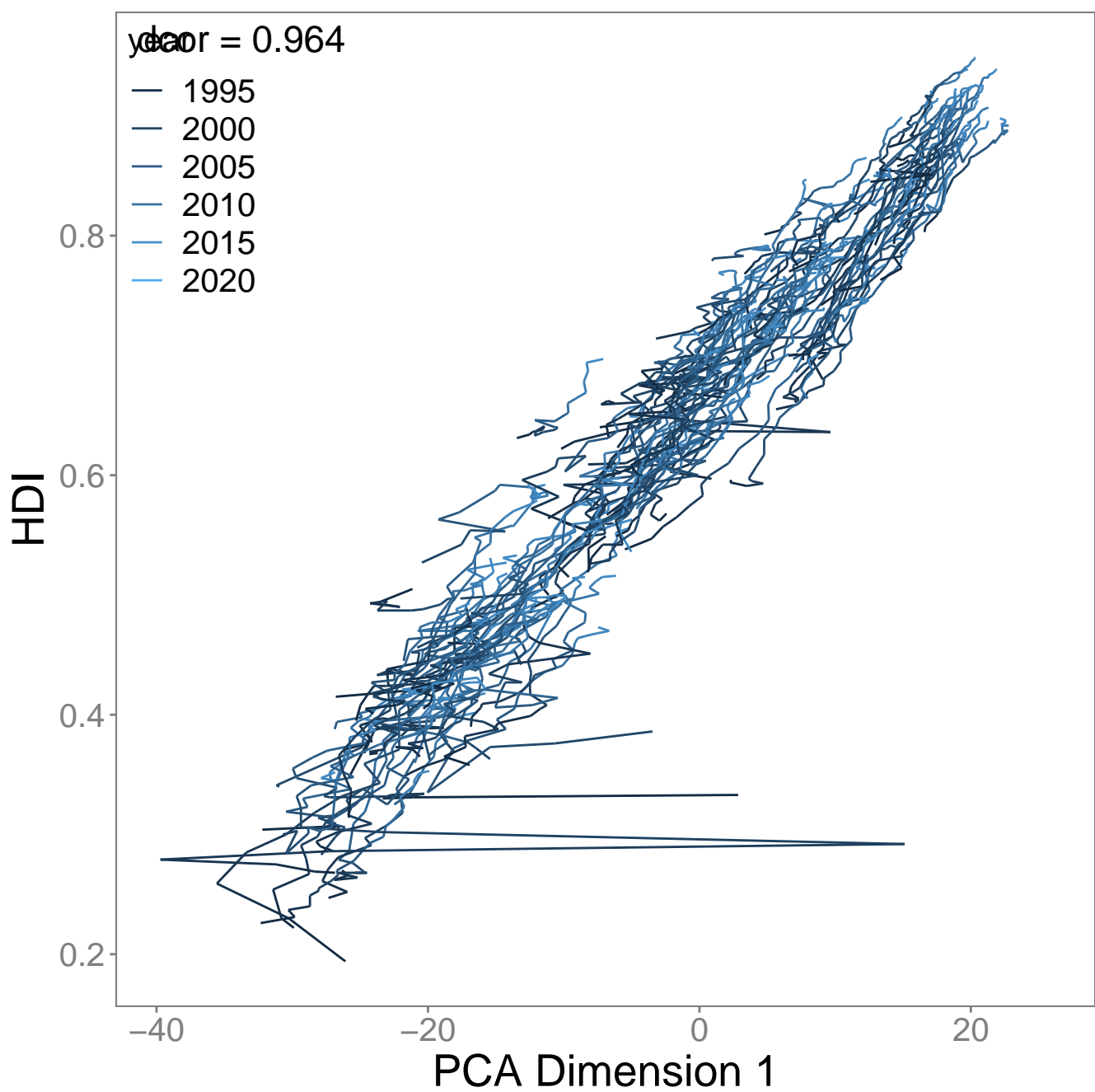
— 2010

— 2015

— 2020

Dimension 5





East Asia & Pacific

dcor = 0.960

year  
 — 1995  
 — 2000  
 — 2005  
 — 2010  
 — 2015  
 — 2020

Europe & Central Asia

dcor = 0.813

Latin America & Caribbean

dcor = 0.920

Middle East & North Africa

dcor = 0.943

North America

dcor = 0.938

Post-Soviet

dcor = 0.890

South Asia

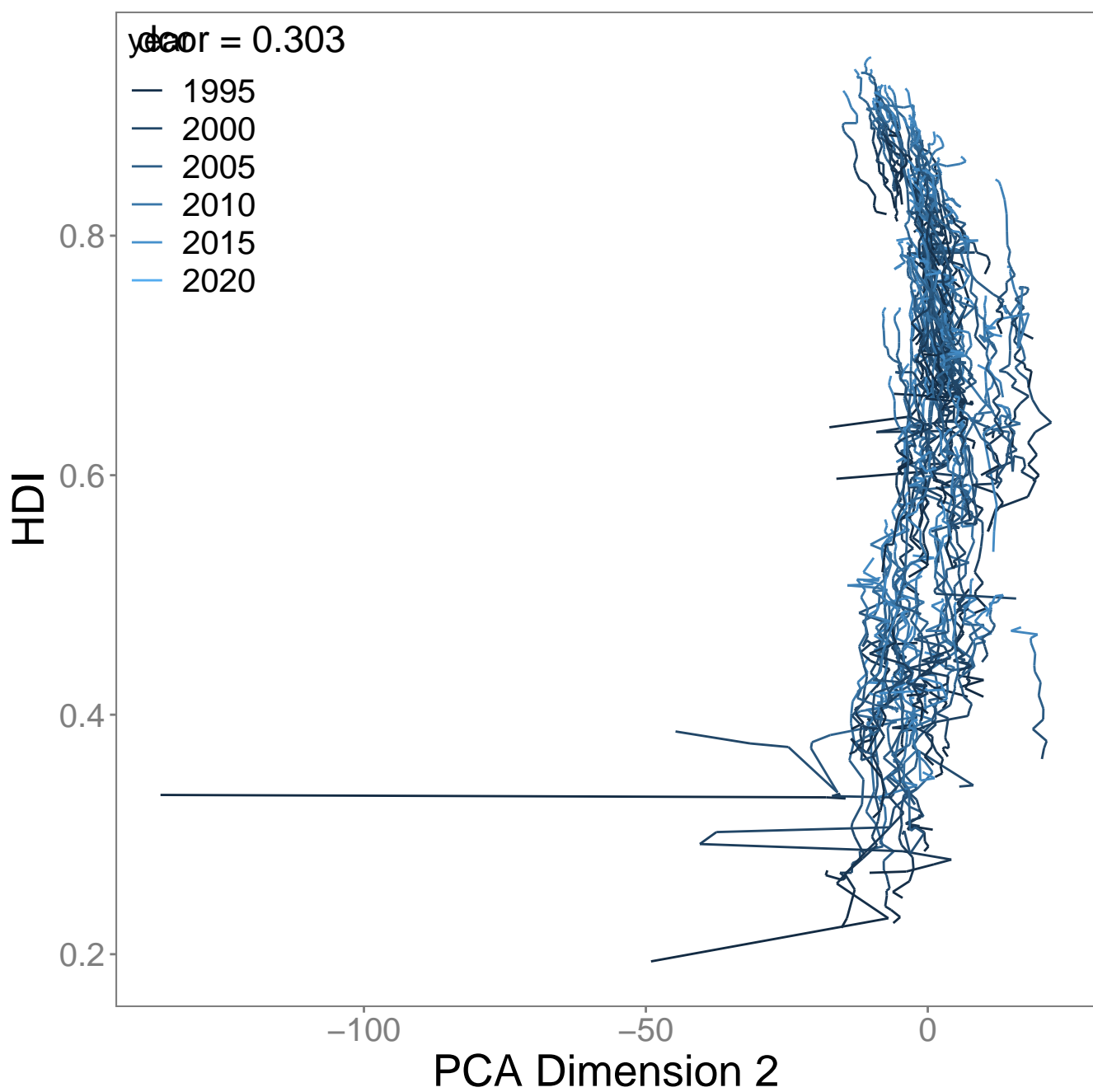
dcor = 0.980

Sub-Saharan Africa

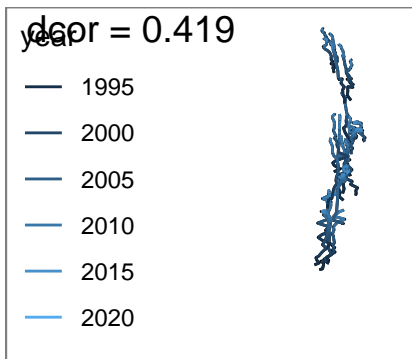
dcor = 0.874

PCA Dimension 1

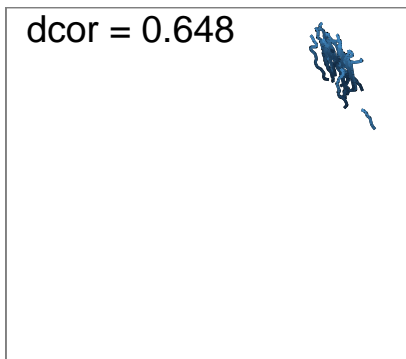
HDI



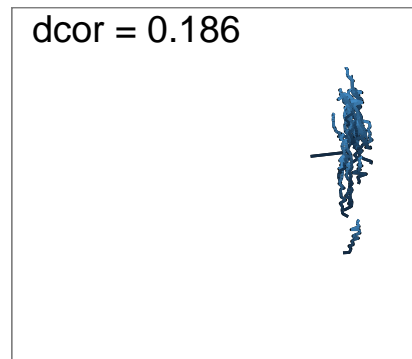
East Asia &amp; Pacific



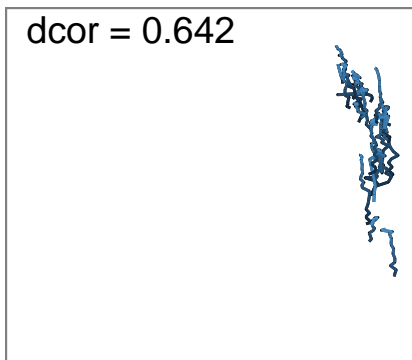
Europe &amp; Central Asia



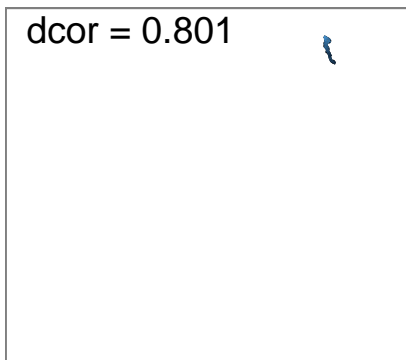
Latin America &amp; Caribbean



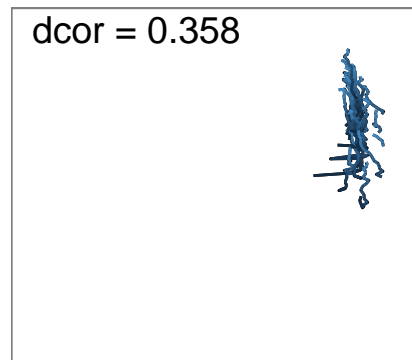
Middle East &amp; North Africa



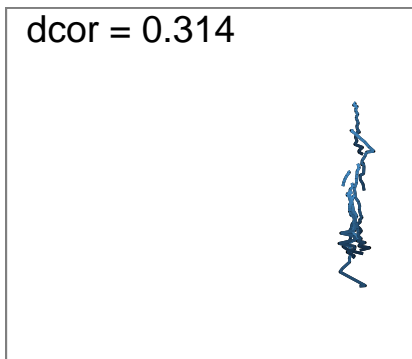
North America



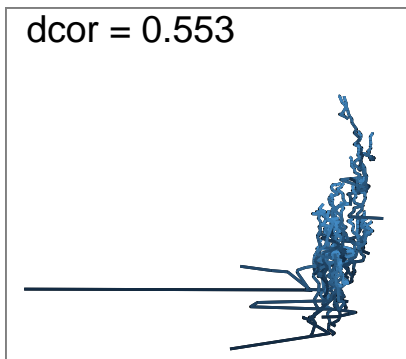
Post-Soviet



South Asia



Sub-Saharan Africa



PCA Dimension 2

dcor = 0.148

year

— 1995  
— 2000  
— 2005  
— 2010  
— 2015  
— 2020

HDI

0.8

0.6

0.4

0.2

-100

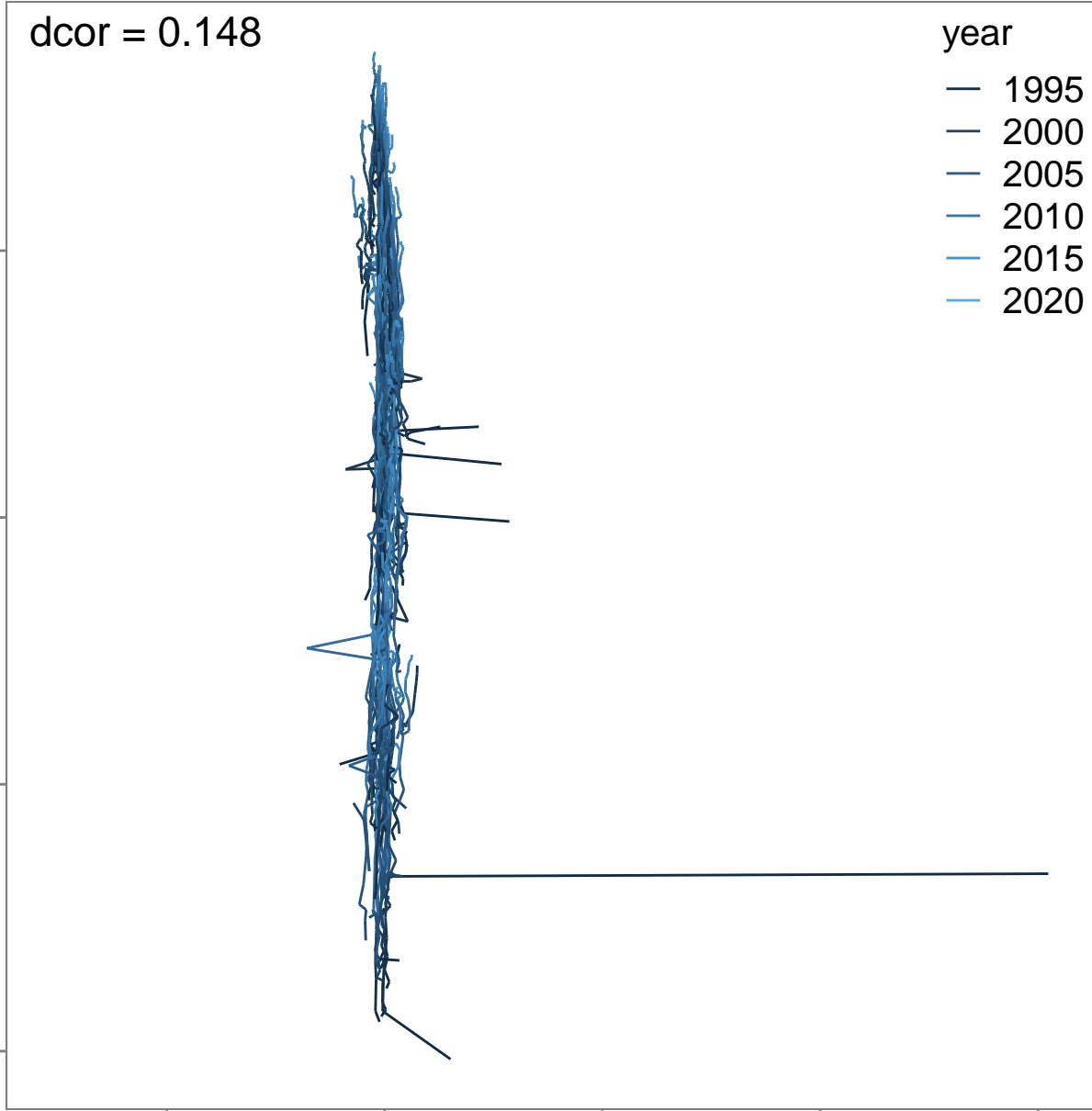
0

100

200

300

PCA Dimension 3



East Asia &amp; Pacific

dcor = 0.296



Europe &amp; Central Asia

dcor = 0.350



Latin America &amp; Caribbean

dcor = 0.293



Middle East &amp; North Africa

dcor = 0.634



North America

dcor = 0.539



Post-Soviet

dcor = 0.257




South Asia

dcor = 0.188



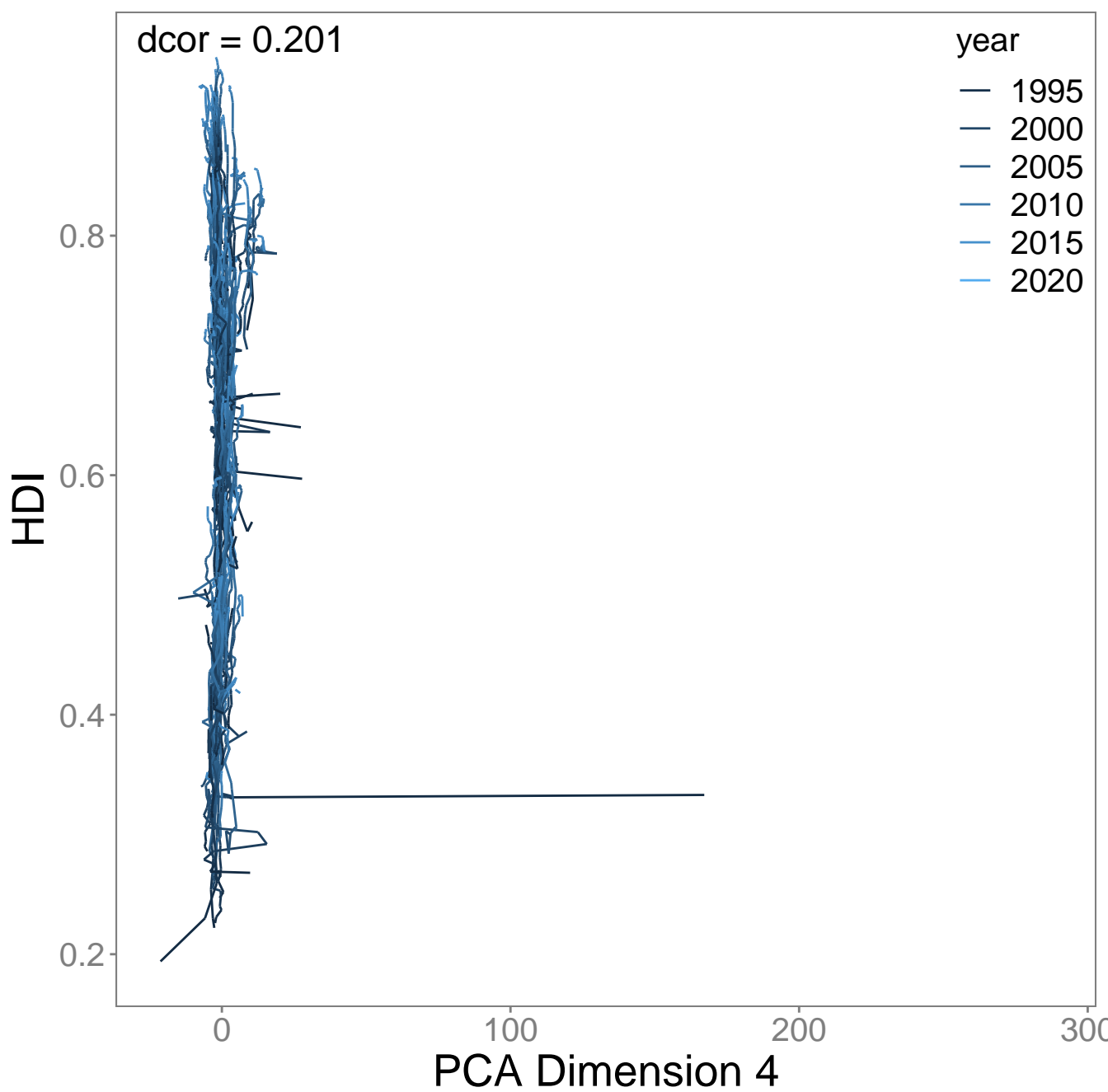
Sub-Saharan Africa

dcor = 0.299




PCA Dimension 3

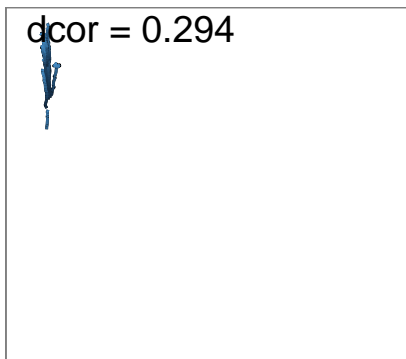
HDI



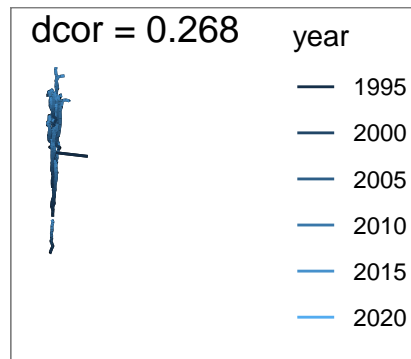
East Asia &amp; Pacific



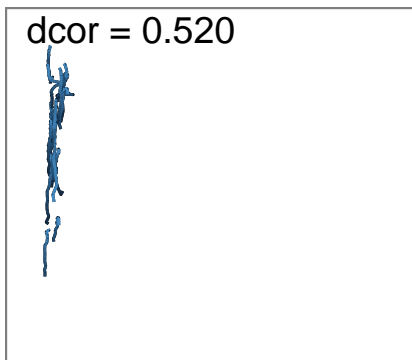
Europe &amp; Central Asia



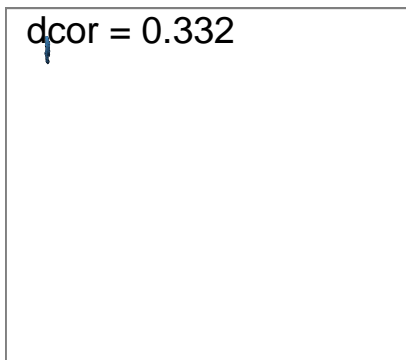
Latin America &amp; Caribbean



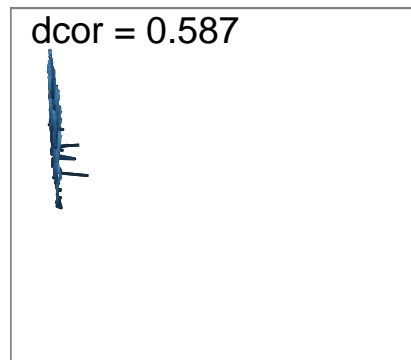
Middle East &amp; North Africa



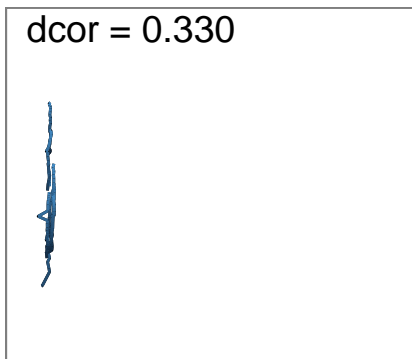
North America



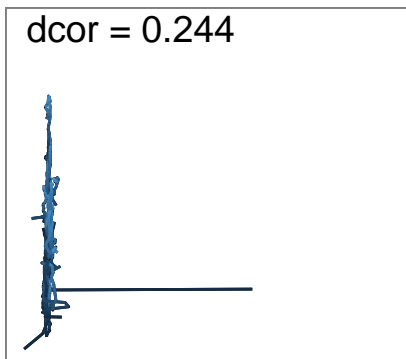
Post-Soviet



South Asia



Sub-Saharan Africa



PCA Dimension 4

HDI



dcor = 0.18

year

— 1995  
— 2000  
— 2005  
— 2010  
— 2015  
— 2020

HDI

0.8

0.6

0.4

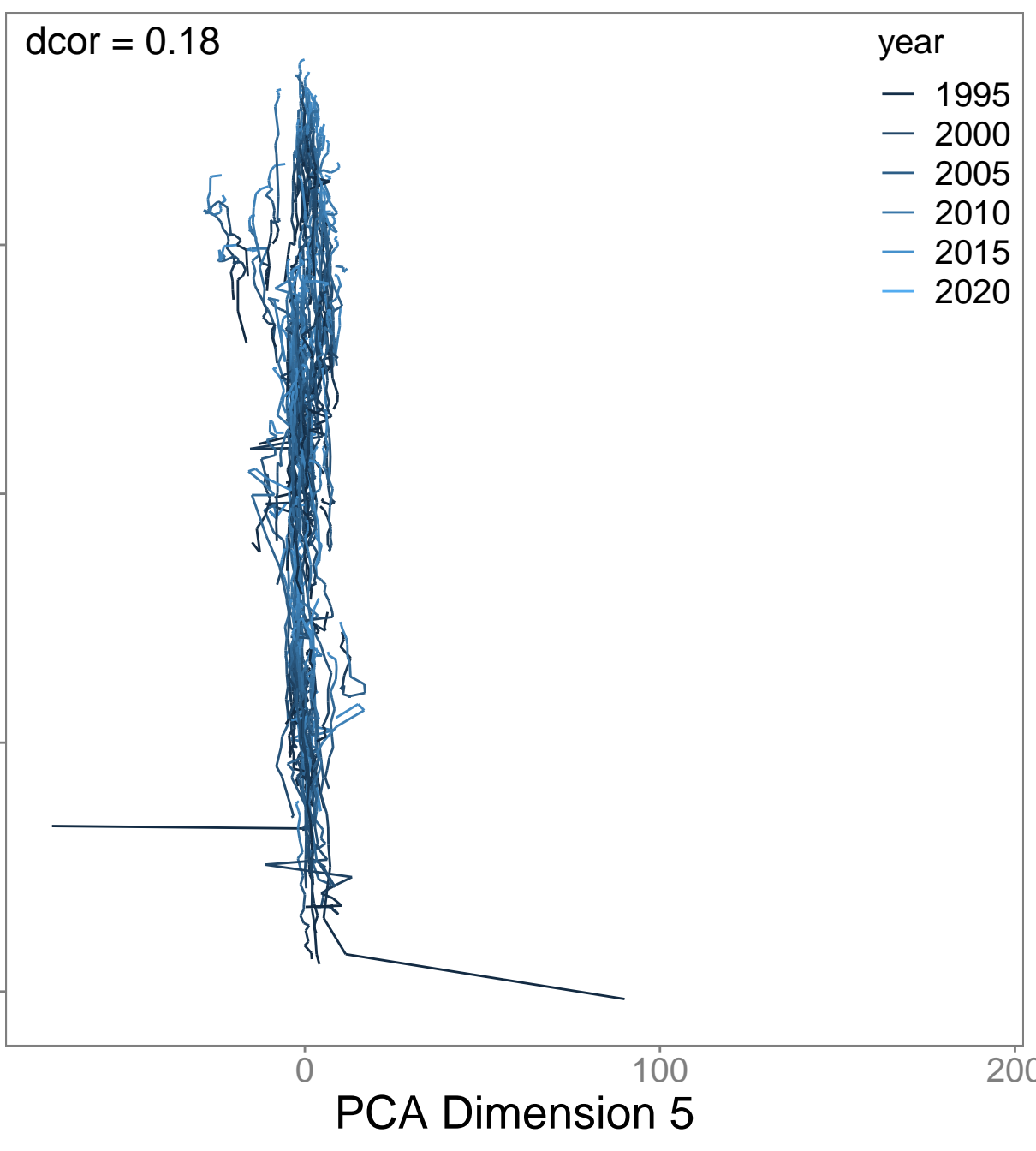
0.2

0

100

200

PCA Dimension 5



East Asia &amp; Pacific

dcor = 0.356



Europe &amp; Central Asia

dcor = 0.313



Latin America &amp; Caribbean

dcor = 0.194



Middle East &amp; North Africa

dcor = 0.542



North America

dcor = 0.639



Post-Soviet

dcor = 0.354



South Asia

dcor = 0.307



Sub-Saharan Africa

dcor = 0.257



PCA Dimension 5

HDI