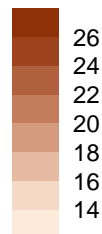


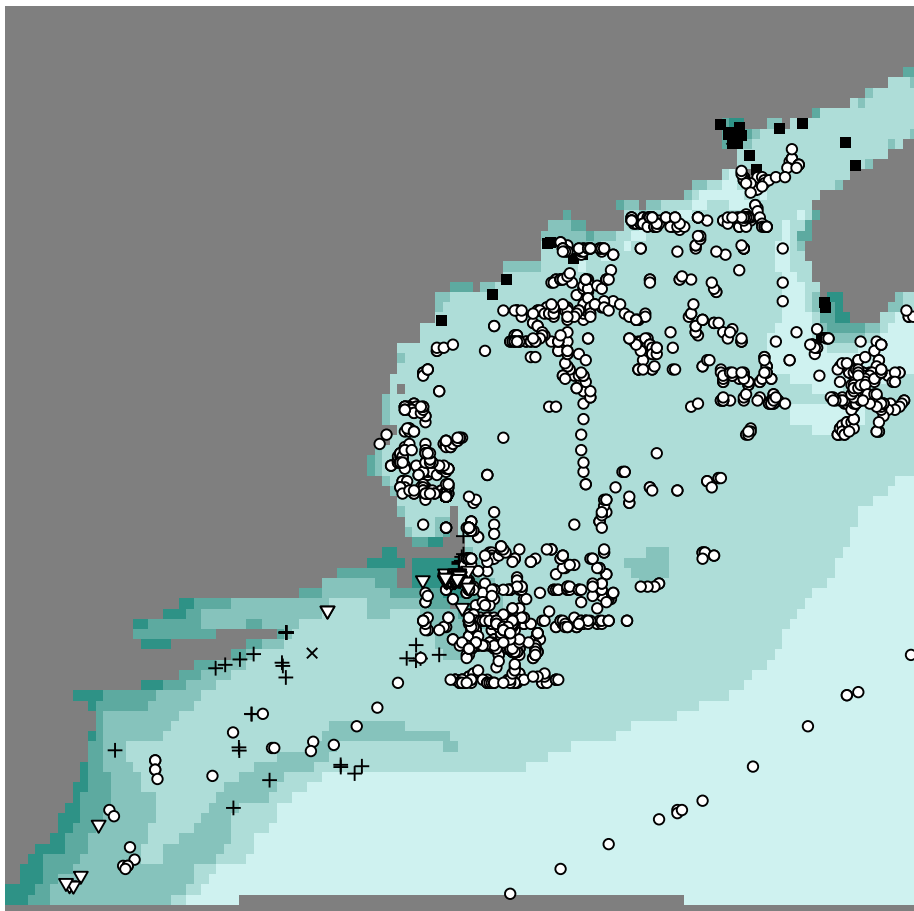
Method

- curated
- + HumanObservation
- × PreservedSpecimen
- PSAT
- ▽ SPOT

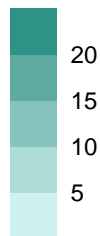
Sea Surface Temperature (°C)



v01.0108



Bottom Temperature (°C)



20

15

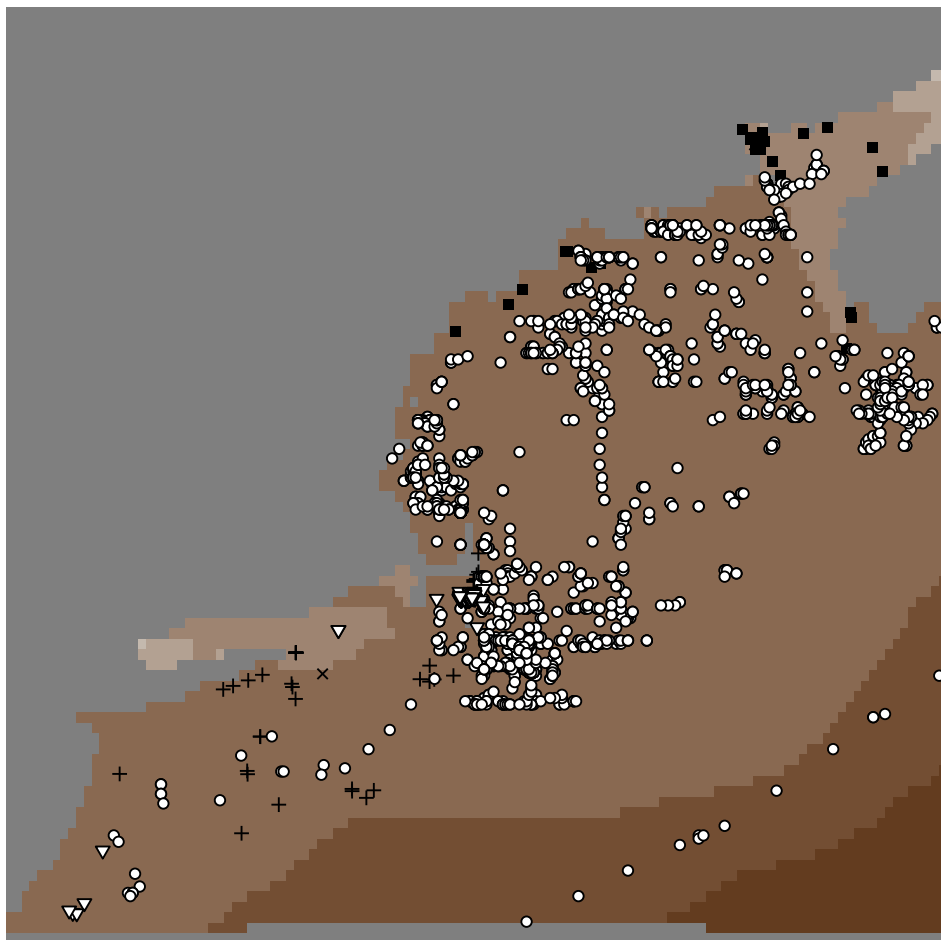
10

5

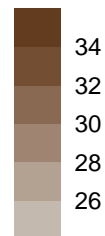
Method

- curated
- + HumanObservation
- × PreservedSpecimen
- PSAT
- ▽ SPOT

v01.0108



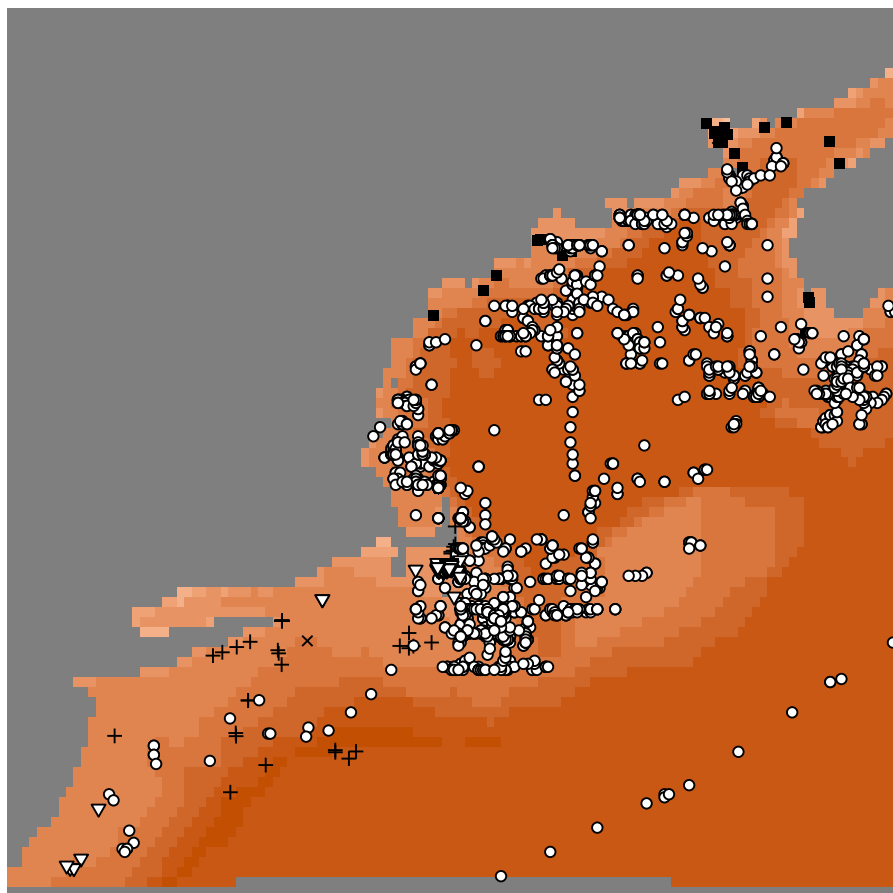
Mixed Layer Depth (m)



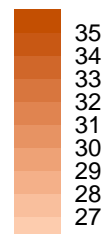
Method

- curated
- + HumanObservation
- × PreservedSpecimen
- PSAT
- ▽ SPOT

v01.0108



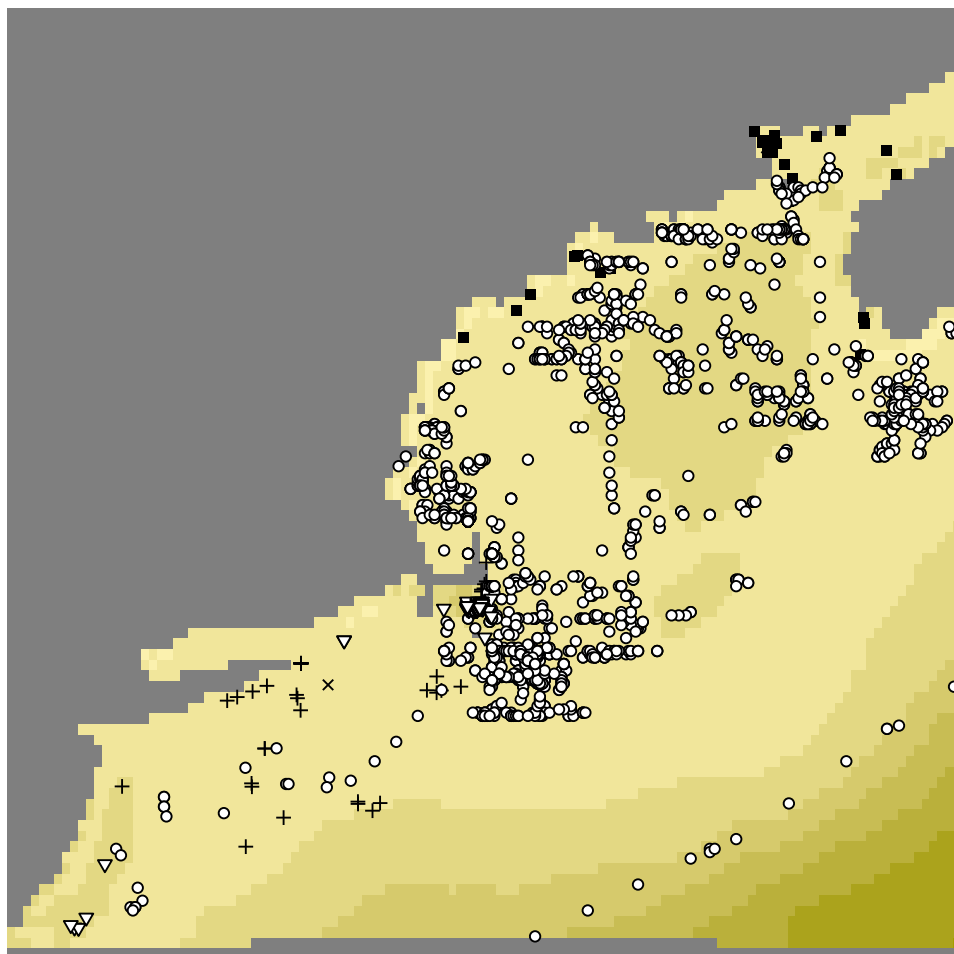
Sea Surface Salinity (ppm)



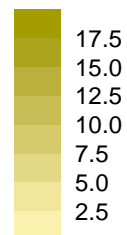
Method

- curated
- + HumanObservation
- × PreservedSpecimen
- PSAT
- ▽ SPOT

v01.0108



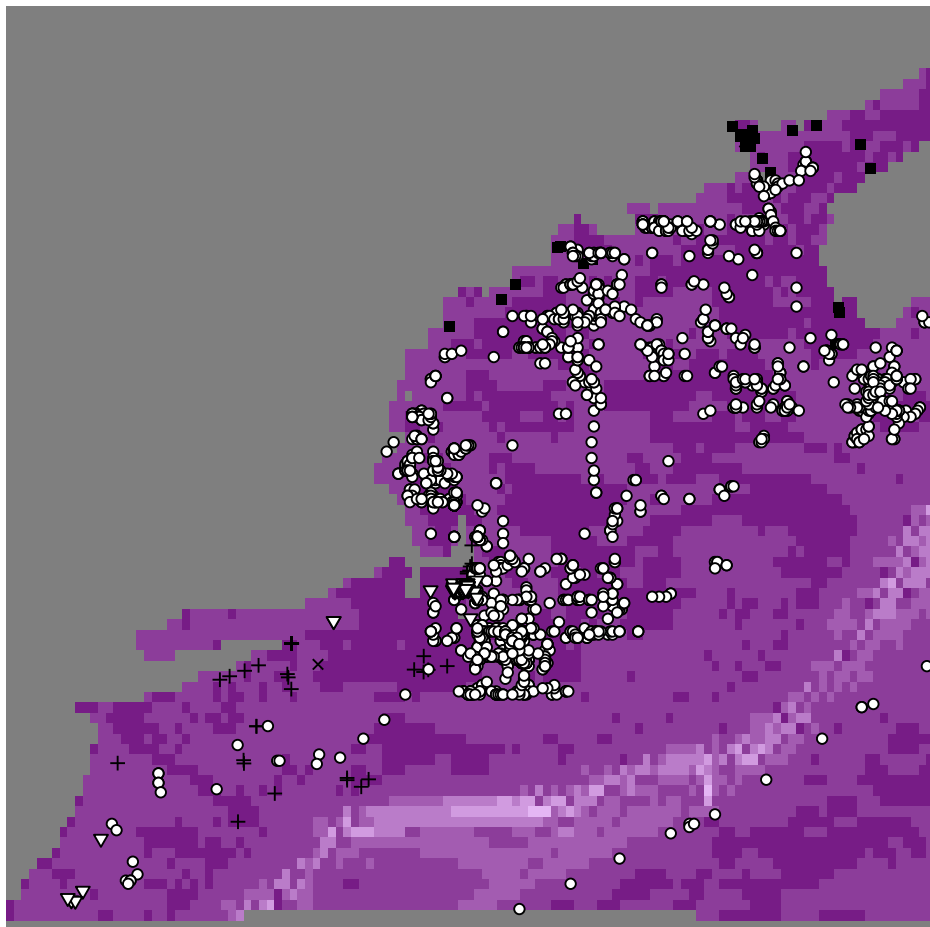
Bottom Salinity (ppm)



Method

- curated
- + HumanObservation
- × PreservedSpecimen
- PSAT
- ▽ SPOT

v01.0108



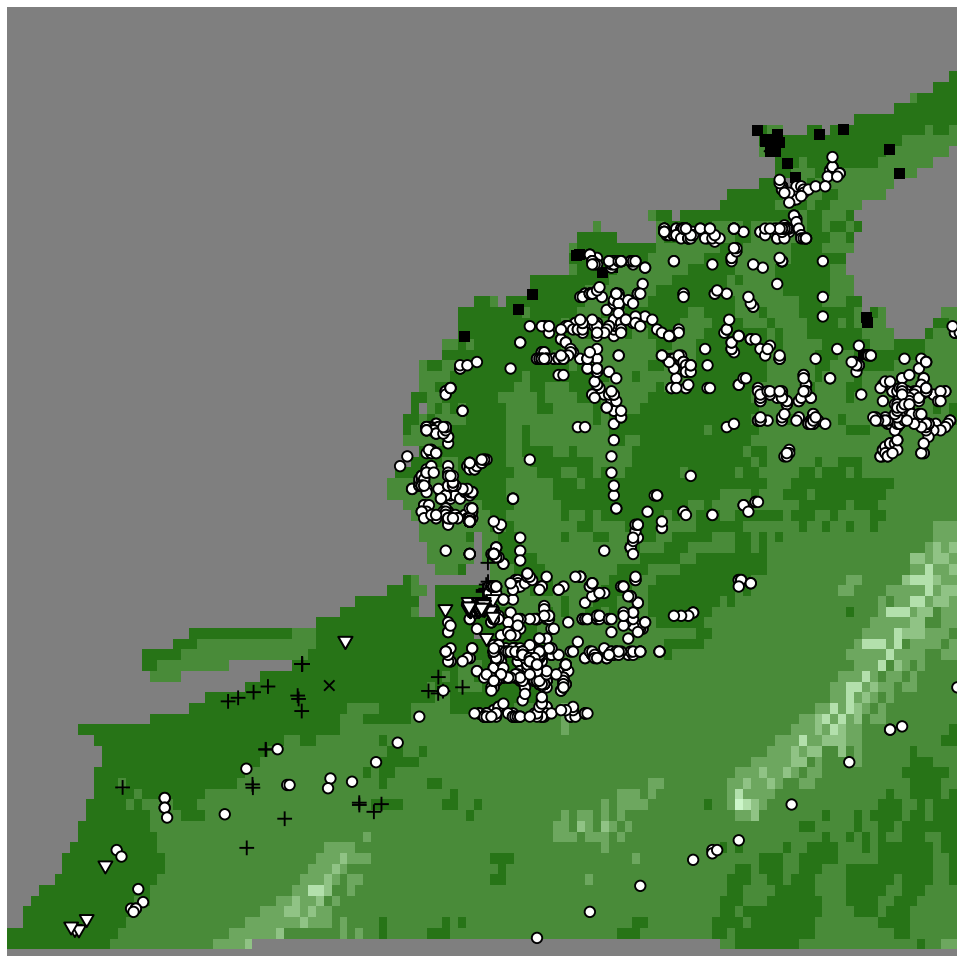
Horizontal advection (?)

0.00
-0.04
-0.08
-0.12
-0.16

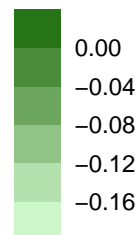
Method

- curated
- + HumanObservation
- × PreservedSpecimen
- PSAT
- ▽ SPOT

v01.0108



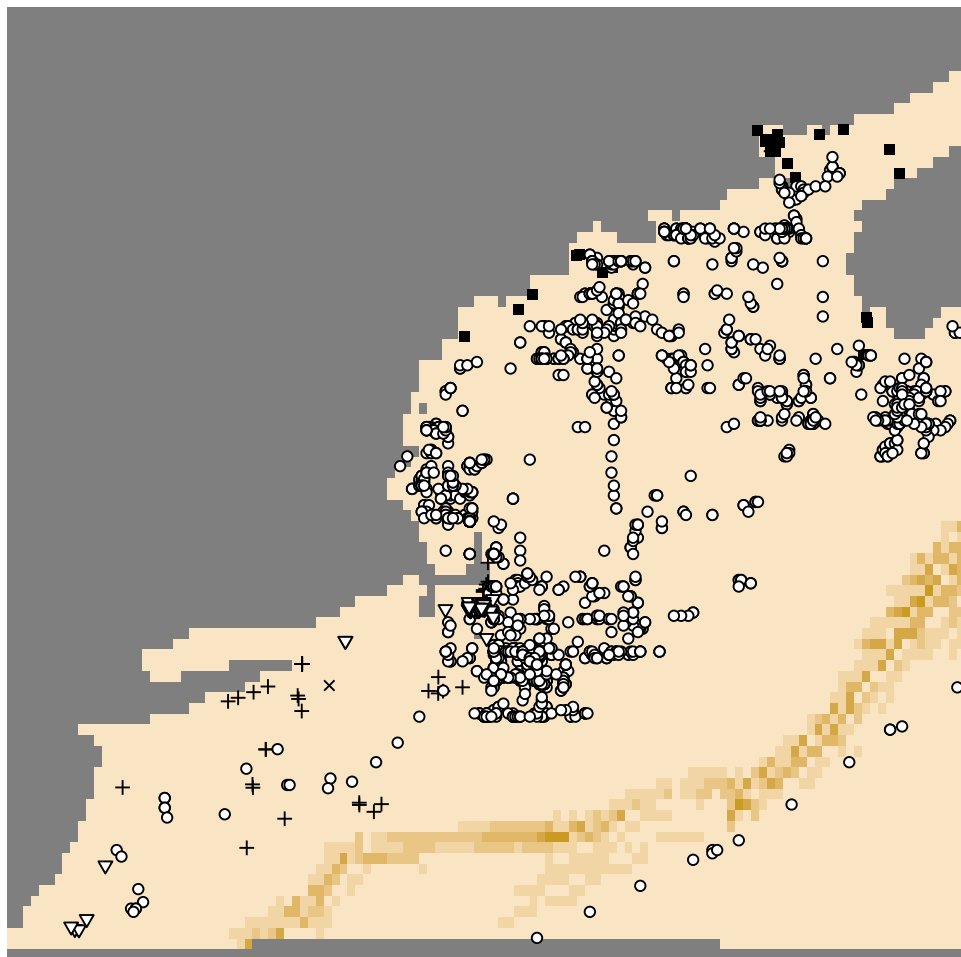
Vertical advection (?)



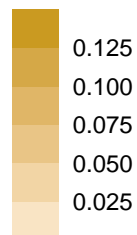
Method

- curated
- + HumanObservation
- × PreservedSpecimen
- PSAT
- ▽ SPOT

v01.0108



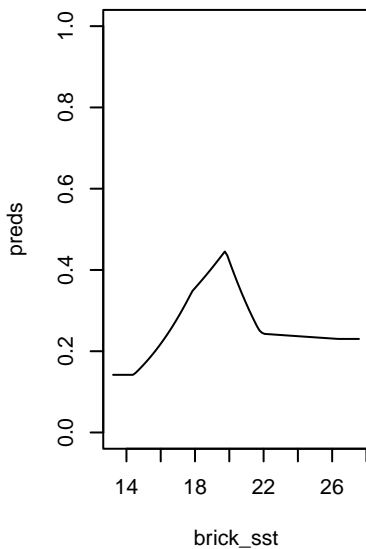
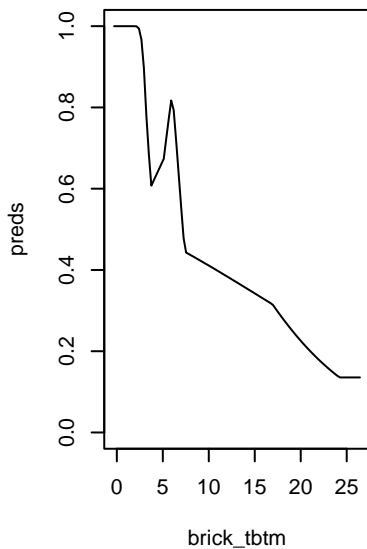
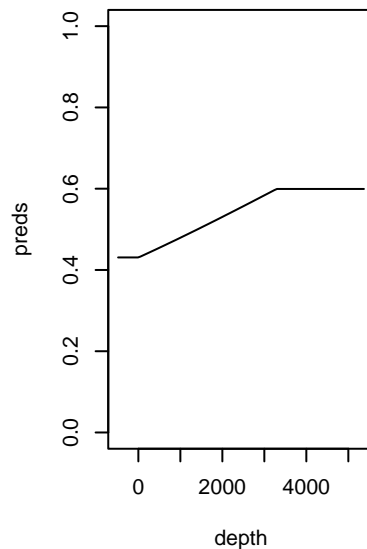
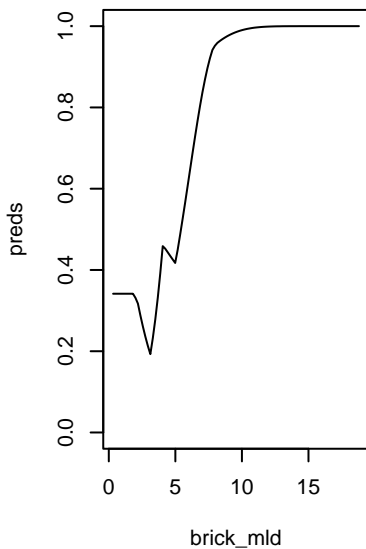
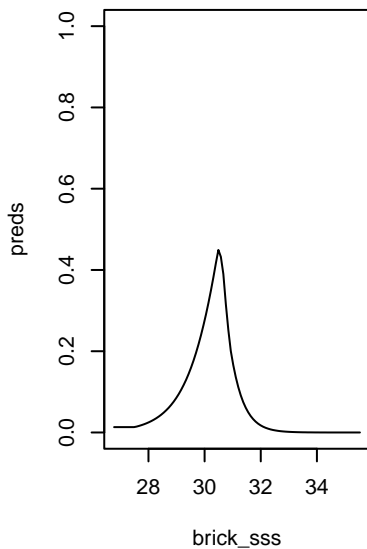
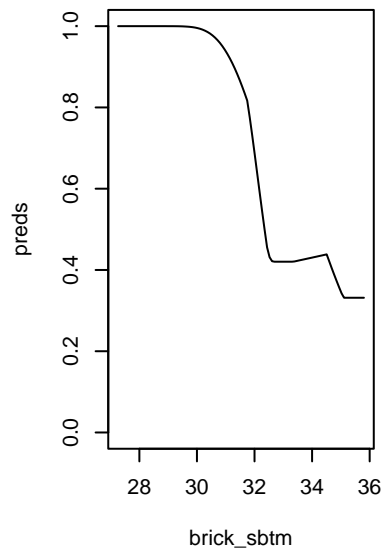
Bottom Advection (?)



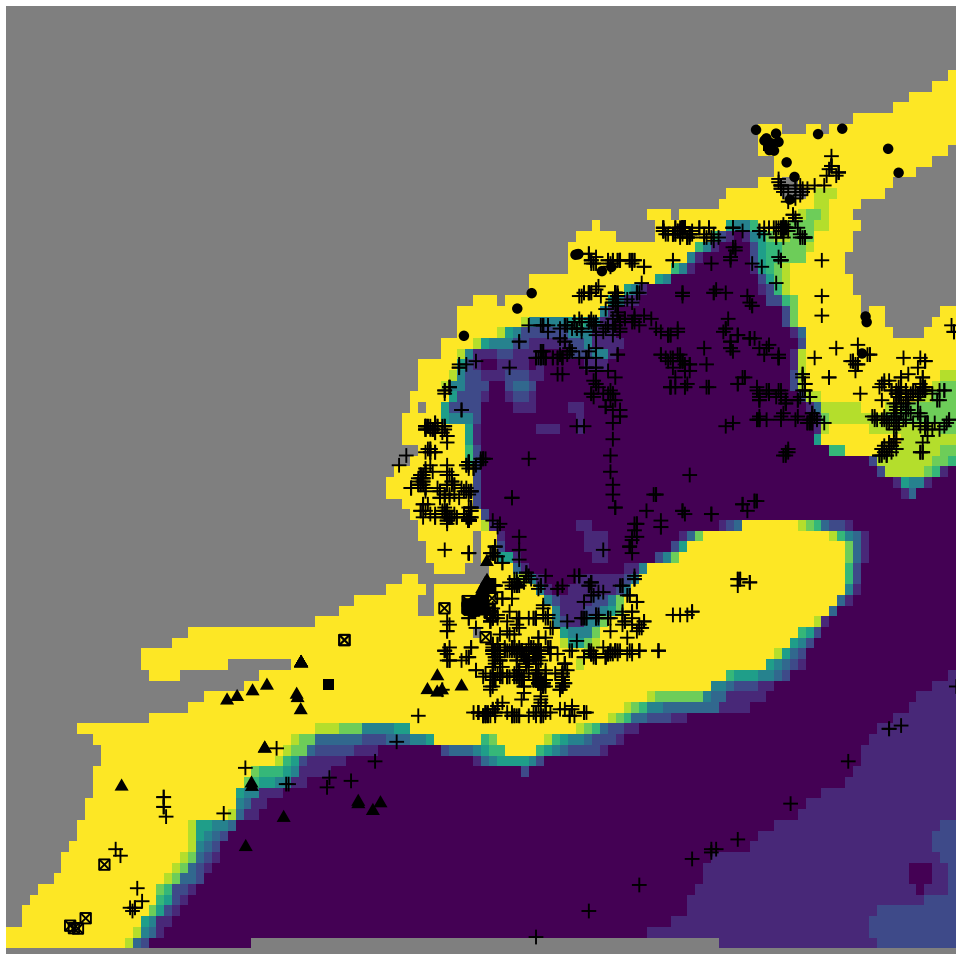
Method

- curated
- + HumanObservation
- x PreservedSpecimen
- o PSAT
- ▽ SPOT

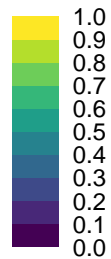
v01.0108

brick_sst**brick_tbtm****depth****brick_mld****brick_sss****brick_sbtm**

August Nowcast



Habitat Suitability



basisOfRecord

- curated
- ▲ HumanObservation
- PreservedSpecimen
- + PSAT
- ⊠ SPOT