









Events

New event ▾ CREATE

Watching

Weather closure	US 50 Eastbound/Westbound Monarch Pass (Mile Marker 190-210)	
Snow chains	US 550 Southbound / Northbound Coalbank / South Molas ...	  
Road work	I-70 Westbound / Eastbound Dowd Junction to East Avon (Milemarker 170-168)	
Incident - Traffic accident	CO 133 Southbound / Northbound 12 miles East of Somerset (McClure Pass) (Mile Marker 19...	

All Events




Weather closure	US 50 Eastbound/Westbound Monarch Pass (Mile Marker 190-210)	
Snow chains	US 550 Southbound / Northbound Coalbank / South Molas ...	  
Road work	I-70 Westbound / Eastbound Dowd Junction to East Avon (Milemarker 170-168)	
Incident - Traffic accident	CO 133 Southbound / Northbound 12 miles East of Somerset (McClure Pass) (Mile Marker 19...	



Events

New event  CREATE

Watching

Weather closure	US 50 Eastbound/Westbound Monarch Pass (Mile Marker 190-210)	
Snow chains	US 550 Southbound / Northbound Coalbank / South Molas ...	  
Road work	I-70 Westbound / Eastbound Dowd Junction to East Avon (Milemarker 170-168)	
Incident - Traffic accident	CO 133 Southbound / Northbound 12 miles East of Somerset (McClure Pass) (Mile Marker 19...	

All Events

Weather closure	US 50 Eastbound/Westbound Monarch Pass (Mile Marker 190-210)	
Snow chains	US 550 Southbound / Northbound Coalbank / South Molas Pass	
Road work	I-70 Westbound / Eastbound Dowd Junction to East Avon (Milemarker 170-168)	
Incident - Traffic accident	CO 133 Southbound / Northbound 12 miles East of Somerset (McClure Pass) (Mile Marker 19...	
Snow chains	US 550 Southbound / Northbound Coalbank / South Molas Pass	
Road work	I-70 Westbound / Eastbound Dowd Junction to East Avon (Milemarker 170-168)	

×

Events

Tasks

2

Accidents & Incidents

Weather closure

Snow chains

Road work

Incident - Traffic acco

All Events

Weather closure

Snow chains

Road work

Incident - Traffic accident

Weather closure

Snow chains

Road work

Incident - Traffic accident

Weather closure

- Accident
- Serious accident
- Injury accident
- Minor accident
- Multi vehicle accident
- Numerous accidents
- Accident involving a bicycle
- Accident involving a bus
- Accident involving a motorcycle
- Accident involving a pedestrian

CREATE AD-HOC

ound Monarch Pass (Mile Marker 190-210)

orthbound Coalbank / South Molas ...

und Dowd Junction to East Avon (Milemarker 170-168)

orthbound 12 miles East of Somerset (McClure Pass) (Mile Marker 19...

US 50 Eastbound/Westbound Monarch Pass (Mile Marker 190-210)

US 550 Southbound / Northbound Coalbank / South Molas Pass

I-70 Westbound / Eastbound Dowd Junction to East Avon (Milemarker 170-168)

CO 133 Southbound / Northbound 12 miles East of Somerset (McClure Pass) (Mile Marker 19...

US 50 Eastbound/Westbound Monarch Pass (Mile Marker 190-210)

US 550 Southbound / Northbound Coalbank / South Molas Pass

I-70 Westbound / Eastbound Dowd Junction to East Avon (Milemarker 170-168)

CO 133 Southbound / Northbound 12 miles East of Somerset (McClure Pass) (Mile Marker 19...

US 50 Eastbound/Westbound Monarch Pass (Mile Marker 190-210)

×

Events

Accidents & Incidents

Accident involving a moto...

CREATE

Weather closure

US 50 Eastbound/Westbound Monarch Pass (

Snow chains

US 550 Southbound / Northbound Coalbank /

Road work

I-70 Westbound / Eastbound Dowd Junction to

Incident - Traffic accident

CO 133 Southbound / Northbound 12 miles Ea

All Events

Weather closure

US 50 Eastbound/Westbound Monarch Pass (

Snow chains

US 550 Southbound / Northbound Coalbank /

Road work

I-70 Westbound / Eastbound Dowd Junction to

Incident - Traffic accident

CO 133 Southbound / Northbound 12 miles Ea

Weather closure

US 50 Eastbound/Westbound Monarch Pass (

Snow chains

US 550 Southbound / Northbound Coalbank /

Road work

I-70 Westbound / Eastbound Dowd Junction to

Incident - Traffic accident

CO 133 Southbound / Northbound 12 miles Ea

Weather closure

US 50 Eastbound/Westbound Monarch Pass (

New Event

Accidents & Incidents

Accident involving a motorcycle


Narrow lanes, lower speed limit, possible delays
Incident began November 7th, 2015 at 9:45am.


Info


LocationMy files

CreatedJan 20, 2014

Who has access

Private
people listed can access

Sandra Adams
Owner

Scott Masterson
Can edit

SAVE

CANCEL