




MASSACHUSETTS BAY TRANSPORTATION AUTHORITY

SYSTEM MAP



GOVDOC

BRA
4844

97104-312

XG700



COMMUTER RAIL

Montachusett Regional
Transit Authority
617-345-7376

Lowell Regional
Transit Authority
617-459-0164

Merrimack Valley
Regional Transit Authority
617-373-1184

Cape Ann
Transportation
Authority
617-283-7916
617-283-1886



COMMUTER RAIL PASSES

Zone Fares - Zone Fares apply to all travel within the commuter rail network beginning or ending at terminal stations. Terminal stations are North Station, South Station, Back Bay/South End Station, Ruggles Station, Forest Hills, Porter Square, West Medford, Malden Center, Chelsea, Uphams Corner and Morton Street.

Zone	One Way	Children (5-11) Students with I.D. Badges			
		Spec. Needs	12 Ride	Monthly Pass	Family Fare*
1A	\$.60	\$.30	\$ 6.50	\$ 22.00	\$ 2.50
1B	.75	.35	8.25	22.00	3.00
2	1.25	.60	13.75	40.00	5.00
3	1.50	.75	16.50	48.00	6.00
4	1.75	.85	19.25	56.00	7.00
5	2.00	1.00	22.00	65.00	8.00
6	2.25	1.10	24.75	74.00	9.00
7	2.50	1.25	27.50	79.00	10.00
8	2.75	1.35	30.25	84.00	11.00
9	3.00	1.50	33.00	89.00	12.00
10	3.50	1.75	35.75	94.00	13.00
11	4.00	2.00	38.50	99.00	14.00
12	4.50	2.25	41.25	104.00	15.00

*Not valid during peak hours

INTERZONE FARES - Interzone Fares apply to travel between all stations except terminal stations. (See Zone Fares).

Number of Zones Travelled	One Way (Available on train)	Children (5-11) Students With Pass Sr. Citizens Spec. needs			
		Spec. needs	Monthly Interzone Pass	Family Fare*	
1	\$.75	\$.35	\$ 24.00	\$ 3.00	
2	1.00	.50	30.00	4.00	
3	1.25	.60	36.00	5.00	
4	1.50	.75	42.00	6.00	
5	1.75	.85	48.00	7.00	
6	2.00	1.00	54.00	8.00	
7	2.25	1.10	60.00	9.00	
8	2.50	1.25	66.00	10.00	
9	2.75	1.35	72.00	11.00	
10	3.00	1.50	78.00	12.00	
11	3.25	1.60	84.00	13.00	

Not valid during peak hours

COMMUTER RAIL PASSES

Monthly T Commuter Rail passes are sold at North and South Stations and Back Bay and at ticket outlets along each Commuter Rail line. Monthly passes are also available by mail and through the MBTA Employer Pass Program.

At North and South Stations and Back Bay patrons may purchase passes with cash, personal checks (with proper identification), MasterCard and VISA. Downtown Crossing (formerly Washington Station) accepts cash only; each ticket outlet has its own policy regarding personal checks.

T Commuter Rail passes go on sale the 20th day of the month prior to the ridership month at North and South Stations and Back Bay and at all ticket outlets, and are sold until the 15th day of the ridership month. Commuter Rail pass prices are as follows:

Zone	Monthly Pass	Zone	Monthly Pass
1A	B \$ 22.00	5	H \$ 74.00
1B	B 22.00	6	J 79.00
1	D 40.00	7	K 84.00
2	E 48.00	8	L 89.00
3	F 56.00	9	M 94.00
4	G 65.00	11	P 104.00

Pricing applies to trips from outlying points to and from Boston. T passholders may transfer free to T, rapid transit and bus lines and are eligible for discounts on auto insurance, entertainment and special offers.

COMMUTER RAIL

POINTS OF INTEREST

Danforth Museum
DeCordova Museum
Drumlin Farm
Emerson Memorial
Essex Institute
Hammond Castle
House of Seven Gables
Kendall Whaling Mus.
Peabody Museum
Witch House

COLLEGES AND UNIVERSITIES

Babson College
Bentley College
Brandeis University
Dean Junior College
Endicott College
Fitchburg State
Framingham State
Lowell State
Salem State
University of Lowell
Wellesley College
Wellesley

PRIVATE TRANSPORTATION SERVICES

Bus Service

The MBTA contracts with private bus operators and other transit authorities to provide services to supplement its own extensive network of bus, rail and commuter rail services. This network of private bus operators now provides over 20 separate services, both local and express to Boston. (See base map on the reverse side for specific routings and telephone numbers.) The chart below provides a brief summary of these services.

Operator	Service Provided
American Eagle Motor Coach	New Bedford to Boston
Andre Coachline	Quincy Center and Point Pemberton Hull
Big W, Inc.	Northborough to Boston and Milford to Framingham
Bloom Bus Lines	Fall River to Boston
Bonanza Bus Lines	Fall River to Logan Airport
Brookline Area Transit Auth.	Brookline to Ashmont Station (Red Line)
Canton Blue Hills	Canton to Mattapan Station (Red Line)
Carey's Motor Transportation	Hingham, Whitman, Weymouth, and Rockland to Boston
Hudson Bus	Fulton Street to Meadow Glen Mall and limited service in Dedham
Interstate Coach	Middleboro to Boston
Merrimack Transportation	North Andover/Lawrence to Boston
Michaud	Local service in Salem and Peabody
Plymouth & Brockton Street Railway Company	Plymouth, Hyannis and Brockton to Boston Plymouth to Quincy Adams Sta. (Red Line) Plymouth to Braintree Station (Red Line) via Marshfield
Rapid Transit, Inc.	Local services in Winthrop to Orient Heights Station (Blue Line)
Smith Company	Amesbury, Haverhill, Newburyport
Town of Framingham (L.I.F.T. #5)	Ashland and Hopkinton to Framingham

OTHER PRIVATE CARRIERS IN MASSACHUSETTS

Service Area	Tel. No.
Bedford	275-9524
Englehard	Western & Central MA (413) 862-2016
Greyhound Bus Lines	Inter-city and state 423-5810
Gulbarkian Bus Lines	Southborough (508) 485-8979
Hub Bus Lines	Cambridge 661-6565
LEXPRESS	Local Lexington 861-1210
McGregor Smith	Haverhill, Newburyport 1-800-874-3377
Mission Hill Link	Mission Hill, Boston area only 445-1657
Peter Pan Bus Lines, Inc.	Springfield, Worcester (413) 781-3200
Smith Company	Amesbury, Haverhill (603) 382-9225
Vermont Transit Lines	Monadnock Region, Merrimack Valley and N.H. 1-800-451-3292
Yankee Bus Lines	Littleton, Acton 268-8690

Commuter Boat Services

The MBTA contracts with 2 private commuter boat operators (Boston Harbor Commuter Services and Massachusetts Bay Lines) to provide service between Hewitts Cove Marina in Hingham and Rowes Wharf in Boston. This service operates year round, Monday through Friday, providing 35 minute dock to dock service. Either operator can be contacted for a complete service schedule and information. (See Telephone Numbers in legend on other side.)



Michael S. Dukakis
Governor

Frederick P. Salucci
Chairman

James F. O'Leary
General Manager

© MBTA 1988



POINTS OF INTEREST

Red Line (R) stations and transfer points:

- Alewife (R) - Transfer to Green Line (G)
- Davis (R) - Transfer to Green Line (G)
- Porter (R) - Transfer to Green Line (G)
- Harvard (R) - Transfer to Green Line (G)
- Kendall (R) - Transfer to Green Line (G)
- Charles/MGH (R) - Transfer to Green Line (G)
- North Station (R) - Transfer to Green Line (G)
- Haymarket (R) - Transfer to Green Line (G)
- Government Ctr (R) - Transfer to Green Line (G)
- Park Street (R) - Transfer to Green Line (G)
- Boylston (R) - Transfer to Green Line (G)
- Arlington (R) - Transfer to Green Line (G)
- Copley (R) - Transfer to Green Line (G)
- Auditorium (R) - Transfer to Green Line (G)
- Prudential (R) - Transfer to Green Line (G)
- Symphony (R) - Transfer to Green Line (G)
- Northeastern (R) - Transfer to Green Line (G)
- Museum (R) - Transfer to Green Line (G)
- Brigham Circle (R) - Transfer to Green Line (G)
- Heath (R) - Transfer to Green Line (G)
- Forest Hills (R) - Transfer to Green Line (G)
- South Station (R) - Transfer to Green Line (G)
- Downtown Crossing (R) - Transfer to Green Line (G)
- Chinatown (R) - Transfer to Green Line (G)
- Ne Medical Center (R) - Transfer to Green Line (G)
- Back Bay/South End (R) - Transfer to Green Line (G)
- Andrew (R) - Transfer to Green Line (G)
- Massachusetts Ave (R) - Transfer to Green Line (G)
- Ruggles (R) - Transfer to Green Line (G)
- Roxbury Crossing (R) - Transfer to Green Line (G)
- JFK/UMass (R) - Transfer to Green Line (G)
- Savin Hill (R) - Transfer to Green Line (G)
- North Quincy (R) - Transfer to Green Line (G)
- Fields Corner (R) - Transfer to Green Line (G)
- Shawmut (R) - Transfer to Green Line (G)
- Wollaston (R) - Transfer to Green Line (G)
- Quincy Center (R) - Transfer to Green Line (G)
- Quincy Adams (R) - Transfer to Green Line (G)
- Braintree (R) - Transfer to Green Line (G)

Blue Line (B) stations and transfer points:

- South Station (B) - Transfer to Green Line (G)
- Downtown Crossing (B) - Transfer to Green Line (G)
- Chinatown (B) - Transfer to Green Line (G)
- Ne Medical Center (B) - Transfer to Green Line (G)
- Back Bay/South End (B) - Transfer to Green Line (G)
- Andrew (B) - Transfer to Green Line (G)
- Massachusetts Ave (B) - Transfer to Green Line (G)
- Ruggles (B) - Transfer to Green Line (G)
- Roxbury Crossing (B) - Transfer to Green Line (G)
- JFK/UMass (B) - Transfer to Green Line (G)
- Savin Hill (B) - Transfer to Green Line (G)
- North Quincy (B) - Transfer to Green Line (G)
- Fields Corner (B) - Transfer to Green Line (G)
- Shawmut (B) - Transfer to Green Line (G)
- Wollaston (B) - Transfer to Green Line (G)
- Quincy Center (B) - Transfer to Green Line (G)
- Quincy Adams (B) - Transfer to Green Line (G)
- Braintree (B) - Transfer to Green Line (G)

SUBWAY

SUBWAY - BUS

SCHEDULES AND FARES SUBJECT TO CHANGE WITHOUT NOTICE.

Table with 4 columns: Line, Station, Time, and Fare. Rows include Red Line, Orange Line, and Blue Line stations.

BUS

APPROXIMATE HEADWAY (minutes)

Table with 4 columns: Line, Station, Time, and Fare. Rows include Red Line, Orange Line, and Blue Line stations.

Table with 4 columns: Line, Station, Time, and Fare. Rows include Red Line, Orange Line, and Blue Line stations.

Table with 4 columns: Line, Station, Time, and Fare. Rows include Red Line, Orange Line, and Blue Line stations.

Table with 4 columns: Line, Station, Time, and Fare. Rows include Red Line, Orange Line, and Blue Line stations.

Table with 4 columns: Line, Station, Time, and Fare. Rows include Red Line, Orange Line, and Blue Line stations.

Table with 4 columns: Line, Station, Time, and Fare. Rows include Red Line, Orange Line, and Blue Line stations.

Table with 4 columns: Line, Station, Time, and Fare. Rows include Red Line, Orange Line, and Blue Line stations.



Digitized by the Internet Archive
in 2011 with funding from
Boston Public Library

WELCOME ABOARD

The Massachusetts Bay Transportation Authority (MBTA) operates the commuter rail service in the Boston area. The system is the largest in the Northeast, serving more than 150 stations and over 100,000 passengers daily. The system is the largest in the Northeast, serving more than 150 stations and over 100,000 passengers daily.

The MBTA, known to most people as the "T", is the oldest subway system in the United States. But thanks to an investment of more than \$2 billion in new equipment and technology, the system is now the most modern in the Northeast. The system is the largest in the Northeast, serving more than 150 stations and over 100,000 passengers daily.

Significant investment in the system is rapidly becoming more evident. More and more passengers are finding themselves riding on new, modernized and expanded commuter rail lines. The system is the largest in the Northeast, serving more than 150 stations and over 100,000 passengers daily.

The newest addition to the public transit system in the Orange Line is the new Orange Line Extension. The new Orange Line Extension is the newest addition to the public transit system in the Orange Line. The new Orange Line Extension is the newest addition to the public transit system in the Orange Line.

The former Orange Line stations along Washington Street and are now now serving Washington Street and the new Orange Line stations.

LOGAN INTERNATIONAL AIRPORT

You can get to Logan Airport taking the Blue Line to Airport Station. At Airport Station, free shuttle buses or taxis take you to all airline terminals every 12 minutes or less. Bus 22 stops at Terminal A and B and the Airport Tower and Bus 33 stops at Terminal C. For more information call 1-800-33-LOGAN 24 hours a day.

Also, the Logan Airport-Rowes Wharf Water Shuttle is a convenient way to travel between Logan Airport and Rowes Wharf in Downtown Boston. For more information on schedules, fares or bulk discounts call 439-3131.

COMMUTER RAIL SERVICE

Commuter Rail is the MBTA's suburban transportation service carrying almost 12 million riders a year to and from Boston. The MBTA, which owns the Commuter Rail system, contracts with private railroads to operate the lines. North of Boston, Commuter Rail extends to Framingham, Needham Heights, and Lynn. South of Boston, it extends to Haverhill, Lowell, and Rockport. South of the city, it reaches Salem, Andover, Franklin, Needham, Framingham, Needham, and Framingham. Service to Providence resumed in early 1988.

Commuter Rail service starts early in the morning and continues until midnight. Trains leave North and South Stations about every 20 to 30 minutes during peak service hours and every 30 minutes during off-peak hours. Most trains are operated on Saturdays and Sundays. Most trains are operated on Saturdays and Sundays. Most trains are operated on Saturdays and Sundays.

ACCESSIBLE SERVICES

The MBTA provides transportation to thousands of disabled riders on its commuter rail system. The MBTA provides transportation to thousands of disabled riders on its commuter rail system. The MBTA provides transportation to thousands of disabled riders on its commuter rail system.

LEGEND

- Commuter Rail
- Bus Routes
- Private Bus Routes
- Bus Terminal
- Express Bus
- Subway & Trolley
- Inter-City Rail
- Boat Line
- Parking
- The Ride

Scale: 0 to 10 miles

Scale: 0 to 10 miles

Scale: 0 to 10 miles

Scale: 0 to 10 miles

Scale: 0 to 10 miles

Scale: 0 to 10 miles

Scale: 0 to 10 miles

Scale: 0 to 10 miles

Scale: 0 to 10 miles

Scale: 0 to 10 miles

Scale: 0 to 10 miles

Scale: 0 to 10 miles

Scale: 0 to 10 miles

Scale: 0 to 10 miles

Scale: 0 to 10 miles

Scale: 0 to 10 miles

Scale: 0 to 10 miles

Scale: 0 to 10 miles

Scale: 0 to 10 miles

Scale: 0 to 10 miles

Scale: 0 to 10 miles

Scale: 0 to 10 miles

Scale: 0 to 10 miles

Scale: 0 to 10 miles

Scale: 0 to 10 miles

Scale: 0 to 10 miles

Scale: 0 to 10 miles

Scale: 0 to 10 miles

Scale: 0 to 10 miles

Scale: 0 to 10 miles

Scale: 0 to 10 miles

Scale: 0 to 10 miles

Scale: 0 to 10 miles

Scale: 0 to 10 miles

Scale: 0 to 10 miles

Scale: 0 to 10 miles

Scale: 0 to 10 miles

Scale: 0 to 10 miles

Scale: 0 to 10 miles

Scale: 0 to 10 miles

Scale: 0 to 10 miles

Scale: 0 to 10 miles

Scale: 0 to 10 miles

Scale: 0 to 10 miles

Scale: 0 to 10 miles

Scale: 0 to 10 miles

Scale: 0 to 10 miles

Scale: 0 to 10 miles

Scale: 0 to 10 miles

Scale: 0 to 10 miles

Scale: 0 to 10 miles

Scale: 0 to 10 miles

Scale: 0 to 10 miles

Scale: 0 to 10 miles

Scale: 0 to 10 miles

Scale: 0 to 10 miles

Scale: 0 to 10 miles

Scale: 0 to 10 miles

Scale: 0 to 10 miles

Scale: 0 to 10 miles

Scale: 0 to 10 miles

Scale: 0 to 10 miles

Scale: 0 to 10 miles

Scale: 0 to 10 miles

Scale: 0 to 10 miles

Scale: 0 to 10 miles

Scale: 0 to 10 miles

Scale: 0 to 10 miles

**MASSACHUSETTS
BAY
TRANSPORTATION
AUTHORITY**

Transportation Building
Ten Park Plaza
Boston, Massachusetts 02116



ENJOY YOUR RIDE.

BOSTON
PUBLIC
LIBRARY

