

Urban HEART  
@Toronto

## Parking & Infractions Dashboard

---





▼



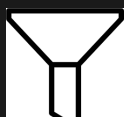
▼



▼



▼



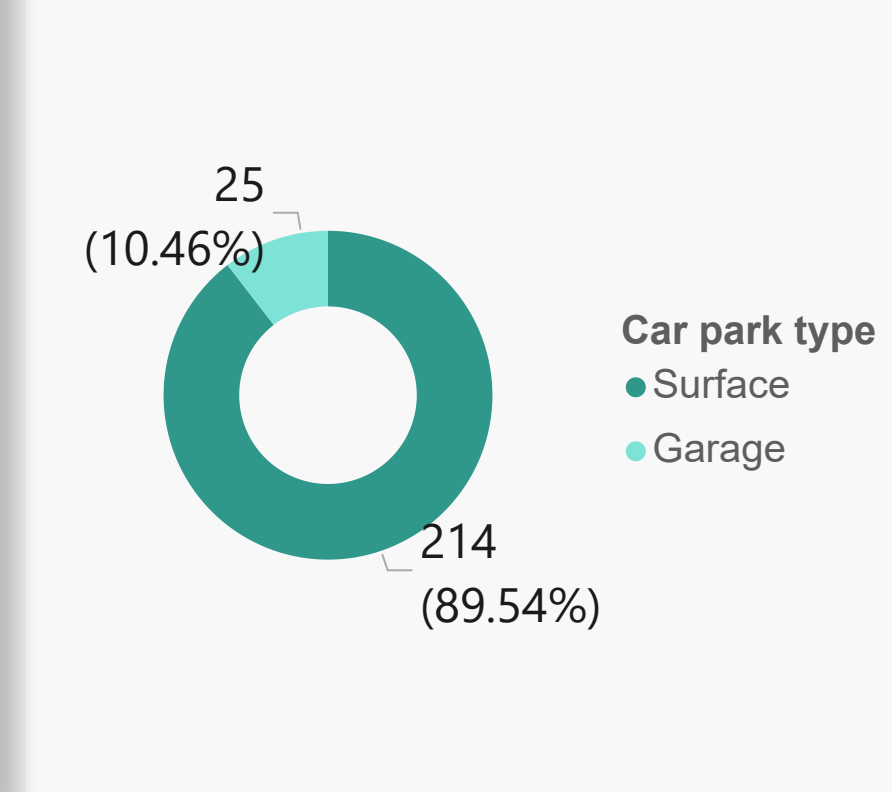
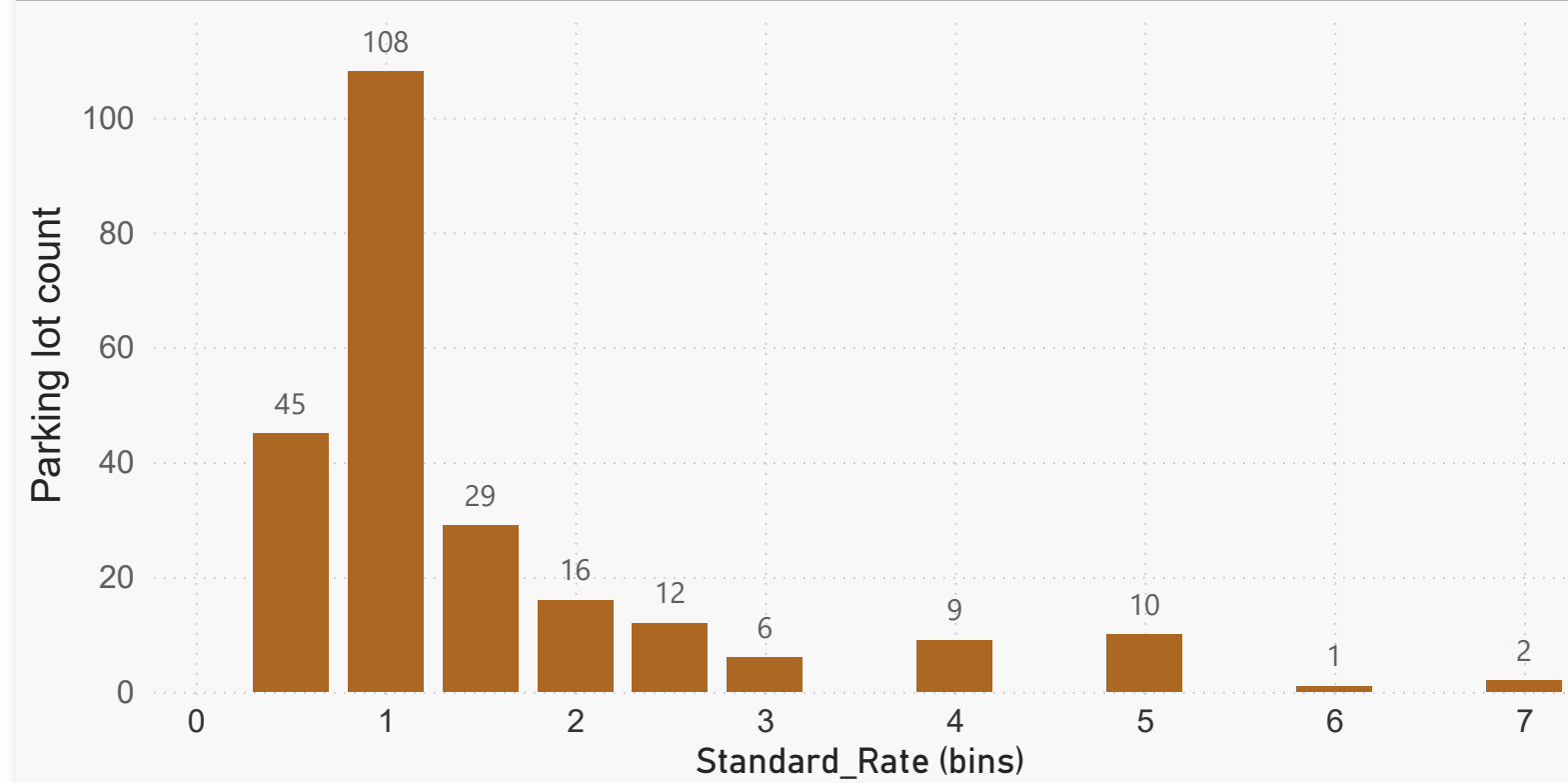
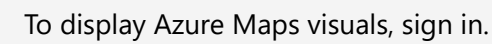
## #Parking lots

## #Neighborhoods

Average rate (half hr)

Average capacity per lot

Average height per lot(m)



Neighborhood	Address
Cliffcrest (123)	1 Brimley Road
New Toronto (18)	1 Colonel Sam
Briar Hill-Belgravia (108)	1 Shortt Street
Willowdale East (51)	10 Empress Avenue
Lansing-Westgate (38)	10 Harlandale
Willowdale East (51)	10 Kingsdale
Waterfront Communities-The Island (77)	10 Portland Street
Woburn (137)	100 Grangeview
East End-Danforth (62)	101 Cedarvale
Woburn (137)	101 Grangeview
Annex (95)	1010 Yonge Street
Waterfront Communities-The Island (77)	105 Spadina
South Parkdale (85)	1095 Lakeshore
Willowdale West (37)	11 Finch West

←

Urban HEART  
@Toronto

Select the Filter

Province

All

Neighborhood

All

Infraction Type

All

Tag number

All

Infraction date

All

Set fine amount

All

Quick Links

# Parking Infractions Dashboard

1.41M

#Infractions

\$48.72

Average of set\_fine\_amount

\$68.47M

Sum of set\_fine\_amount

Waterfront Communities-The Island (77)

Top Neighborhood

PARK-SIGNED HWY-PROHIBIT DY/TM

Top Infraction Type

### Infraction Frequency vs. Fine Amount – Top 10 Violations

● Total Infractions ● Average of set\_fine\_amount

Infraction Description	Total Infractions	Average of set_fine_amount
PARK-SIGNED HWY-PROHIBIT DY/TM	243,460.00	\$46.62
PARK ON PRIVATE PROPERTY	222,292.00	\$30.00
PARK PROHIBITED TIME NO PERMIT	218,281.00	\$30.00
PARK FAIL TO DISPLAY RECEIPT	153,558.00	\$30.00
PARK MACHINE-REQD FEE NOT PAID	79,253.00	\$30.00
STOP-SIGNED HWY-PROHIBIT TM/DY	68,385.00	\$60.00
PARK - LONGER THAN 3 HOURS	58,526.00	\$15.00
STOP-SIGNED HIGHWAY-RUSH HOUR	48,212.00	\$150.00
STAND VEH.-PROHIBIT TIME/DAY	47,153.00	\$60.00
PARK-VEH. W/O VALID ONT PLATE	43,358.00	\$40.00

### Parking Infractions pattern over time

DayType ● Weekday ● Weekend

Month	Weekday	Weekend	Total
January	91K	39K	130K
February	103K	38K	140K
March	97K	36K	132K
April	95K	43K	138K
May	97K	40K	137K
June	100K	35K	136K
July	81K	40K	121K
August	72K	25K	98K
September	71K	23K	94K
October	59K	34K	93K
November	73K	22K	95K
December	67K	23K	90K

### Infraction count by Neighbourhood

Neighbourhood	Infraction Count
Waterfront Communities-The Island (77)	108K
Church-Yonge Corridor (75)	81K
Bay Street Corridor (76)	97K
Annex (95)	70K
Kensington-Chinatown ...	65K
Trinity-Bellw...	38K
Niagara (82)	35K
Moss Park (73)	30K
South Riverdale (70)	30K
Mount Pleasan...	29K



Select the Filter

Neighborhood

All

Address

All

Carpark type

All

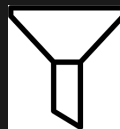
Day Type

All

Set fine amount

All

Quick Links



# Correlation Dashboard: Parking Supply vs. Infractions

239

#Parking lots

\$1.61

Avg parking rate (half hr)

1.41M

#Infractions

\$48.72

Average of set fine amount

\$68.47M

Sum of set fine amount

## Detailed View

Neighborhood Area	Address	Carpark Type	#Parking Lots	Parking rate(half hr)	Infraction tag number	#Infractions	Infraction Type	Infraction date
Agincourt South-Malvern West (128)	1530 Markham Road	Surface	1	\$2.00	***01036	5206	FAIL TO PARK/STOP PARALL. CURB	03 October 2016
Agincourt South-Malvern West (128)	1530 Markham Road	Surface	1	\$2.00	***10122	5206	FAIL TO PARK/STOP PARALL. CURB	03 November 2016
Agincourt South-Malvern West (128)	1530 Markham Road	Surface	1	\$2.00	***11397	5206	FAIL TO PARK/STOP PARALL. CURB	07 August 2016
Agincourt South-Malvern West (128)	1530 Markham Road	Surface	1	\$2.00	***19428	5206	FAIL TO PARK/STOP PARALL. CURB	02 October 2017
Agincourt South-Malvern West (128)	1530 Markham Road	Surface	1	\$2.00	***23590	5206	FAIL TO PARK/STOP PARALL. CURB	07 November 2016
Agincourt South-Malvern West (128)	1530 Markham Road	Surface	1	\$2.00	***39946	5206	FAIL TO PARK/STOP PARALL. CURB	06 June 2016
Agincourt South-Malvern West (128)	1530 Markham Road	Surface	1	\$2.00	***39947	5206	FAIL TO PARK/STOP PARALL. CURB	06 June 2016
Agincourt South-Malvern West (128)	1530 Markham Road	Surface	1	\$2.00	***39948	5206	FAIL TO PARK/STOP PARALL. CURB	06 June 2016
Agincourt South-Malvern West (128)	1530 Markham Road	Surface	1	\$2.00	***39949	5206	FAIL TO PARK/STOP PARALL. CURB	06 June 2016
Agincourt South-Malvern West (128)	1530 Markham Road	Surface	1	\$2.00	***44659	5206	FAIL TO PARK/STOP PARALL. CURB	08 August 2016
Agincourt South-Malvern West (128)	1530 Markham Road	Surface	1	\$2.00	***45090	5206	FAIL TO PARK/STOP PARALL. CURB	03 August 2016
Agincourt South-Malvern West (128)	1530 Markham Road	Surface	1	\$2.00	***50916	5206	FAIL TO PARK/STOP PARALL. CURB	01 February 2017
Agincourt South-Malvern West (128)	1530 Markham Road	Surface	1	\$2.00	***50917	5206	FAIL TO PARK/STOP PARALL. CURB	01 February 2017
Agincourt South-Malvern West (128)	1530 Markham Road	Surface	1	\$2.00	***55769	5206	FAIL TO PARK/STOP PARALL. CURB	08 March 2016
Agincourt South-Malvern West (128)	1530 Markham Road	Surface	1	\$2.00	***63073	5206	FAIL TO PARK/STOP PARALL. CURB	05 October 2016
Agincourt South-Malvern West (128)	1530 Markham Road	Surface	1	\$2.00	***85155	5206	FAIL TO PARK/STOP PARALL. CURB	07 October 2017
Total			239					

## Parking Lot Availability vs. Parking Infractions by Neighborhood

carpark type ● Garage ● Surface

