

# VPN Privacy & Security Report (Using Windscribe)

For this task, I used Windscribe VPN (Free Tier) to explore how VPNs protect privacy and secure communication online.

## Step-by-step Process:

1. I signed up for a free account on Windscribe and installed the VPN client on my computer.
2. Once installed, I connected using the 'Autopilot' mode, which automatically chose the best server.
3. After connecting, I visited [whatismyipaddress.com](https://whatismyipaddress.com) to verify that my IP address had changed.
4. The website showed that my IP address now appeared to be from Hong Kong (IP: 146.70.250.22), instead of my actual location in Noida, India.
5. This confirmed that my traffic was being routed through an encrypted VPN tunnel, masking my real location.
6. I then disconnected the VPN and checked again-the IP reverted to my original Indian IP (27.56.159.139).

## Benefits of Using a VPN:

- Encrypts your internet traffic to prevent tracking and spying.
- Masks your real IP address, protecting your identity online.
- Allows secure browsing, even on public Wi-Fi.

## Limitations:

- Free VPNs usually offer limited data and fewer server choices.
- Speeds can be slower due to encryption and rerouting.
- Some websites may block VPN traffic.

Below are the screenshots that prove the successful connection and IP change.

MY IP

IP LOOKUP

HIDE MY IP

VPNS

TOOLS

LEARN

IP Details For: 146.70.250.22

Decimal: 2454125078

Hostname: 146.70.250.22

ASN: 9009

ISP: M247 Europe SRL

Services: [VPN Server](#)


Country: Hong Kong

State/Region: Hong Kong

City: Hong Kong

Latitude: 22.2855 (22° 17' 7.88" N)

Longitude: 114.1577 (114° 9' 27.69" E)



CLICK TO CHECK BLACKLIST STATUS

Latitude and Longitude are often near the center of population. These values are not precise enough to be used to identify a specific address, individual, or for legal purposes. IP data from [IP2Location](#).

4


windscribe

1


1

ON 146.70.250.22

Autopilot



whatismyipaddress.com



2GB Left


UPGRADE

SUPPORT

task\_8[1].pdf IP Address Lookup for 146.70.250.22

https://whatismyipaddress.com/ip/146.70.250.22


Skip to content

 Search for:  Enter Keywords or IP Ad [Q Search](#)

[MY IP](#) [IP LOOKUP](#) [HIDE MY IP](#) [VPNS](#)



**IP Details For: 146.70.250.22**

Decimal:	2454125078
Hostname:	146.70.250.22
ASN:	9009
ISP:	M247 Europe SRL
Services:	<a href="#">VPN Server</a>
Country:	Hong Kong
State/Region:	Hong Kong
City:	Hong Kong
Latitude:	22.2855 (22° 17' 7.88" N)
Longitude:	114.1577 (114° 9' 27.69" E)



[CLICK TO CHECK BLACKLIST STATUS](#)

Latitude and Longitude are often near the center of population. These values are not precise enough to be used to identify a specific address, individual, or for legal purposes. IP data from [IP2Location](#).


**windscribe**  **ON** 146.70.250.22  **Autopilot**

whatismyipaddress.com

2GB Left [UPGRADE](#)

task\_8[1].pdf IP Address Lookup for 27.56.159.139


https://whatismyipaddress.com/ip/27.56.159.139

 Enter Keywords or IP Address... [Q Search](#) [ABOUT](#) [PRESS](#) [BLOG](#) [SUPPORT](#)

[MY IP](#) [IP LOOKUP](#) [HIDE MY IP](#) [VPNS](#) [TOOLS](#) [LEARN](#)

**IP Details For: 27.56.159.139**

Decimal:	456695691
Hostname:	abts-north-dynamic-139.159.56.27.airtelbroadband.in
ASN:	24560
ISP:	Bharti Airtel Ltd.
Services:	None detected
Country:	India
State/Region:	Uttar Pradesh
City:	Noida
Latitude:	28.5799 (28° 34' 47.61" N)
Longitude:	77.3299 (77° 19' 47.51" E)



[CLICK TO CHECK BLACKLIST STATUS](#)