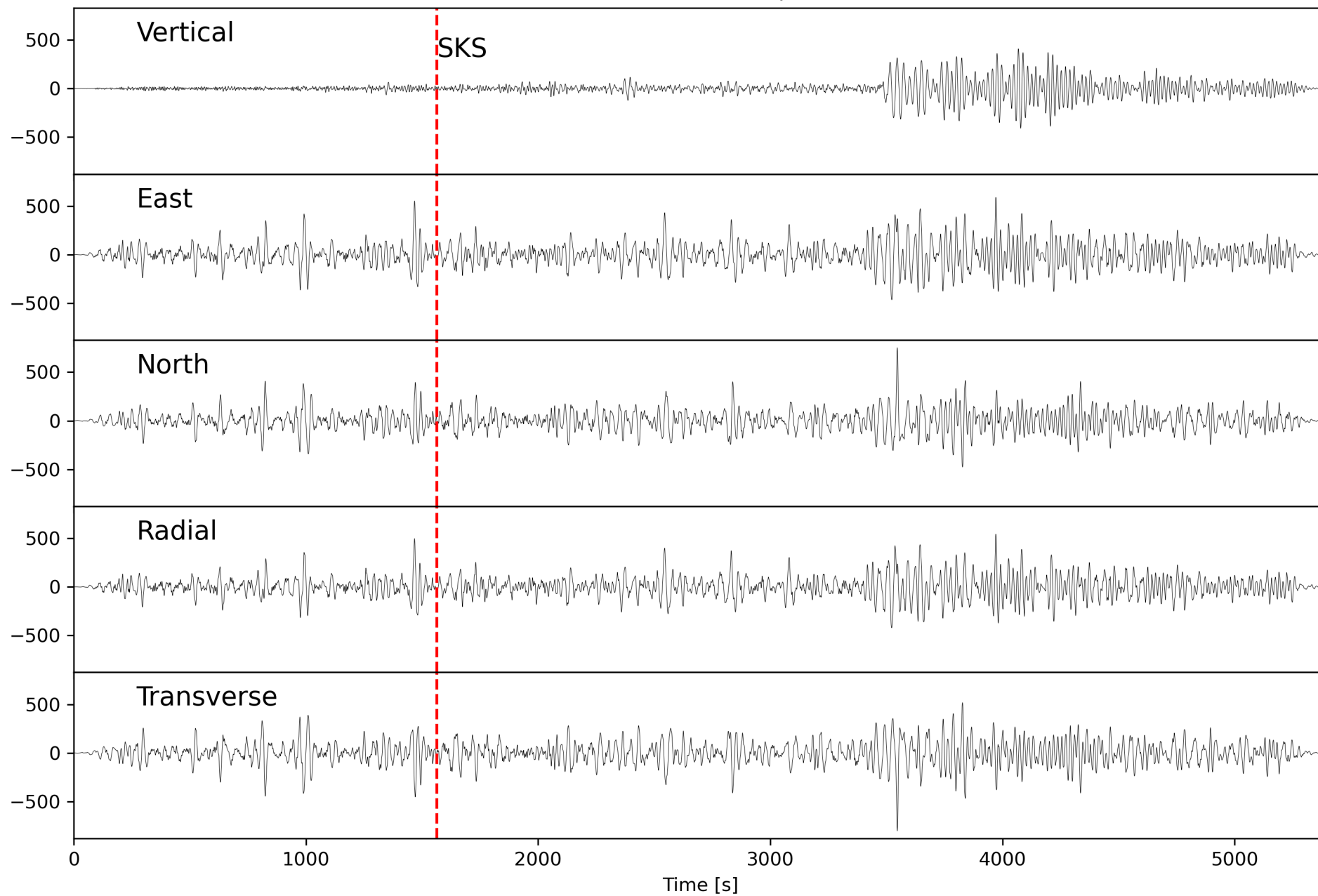
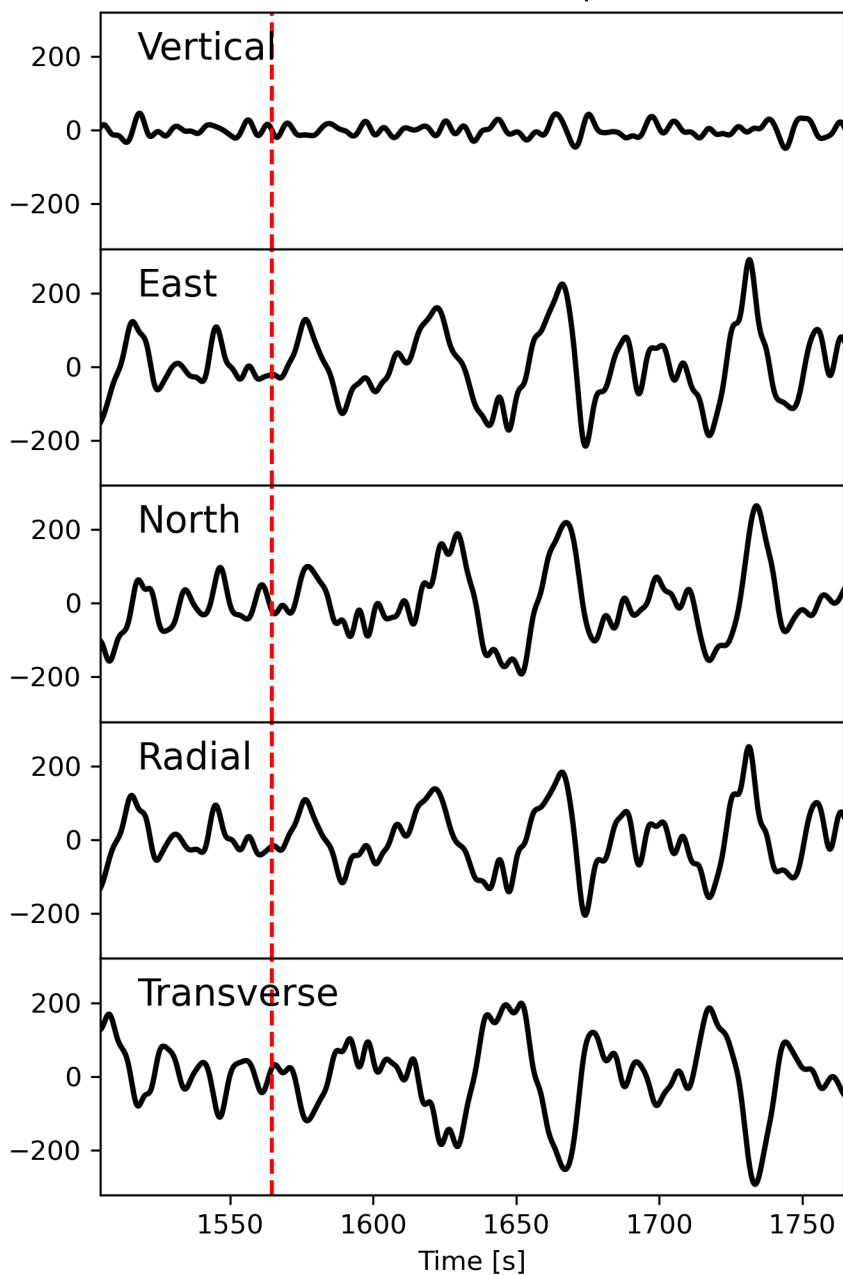


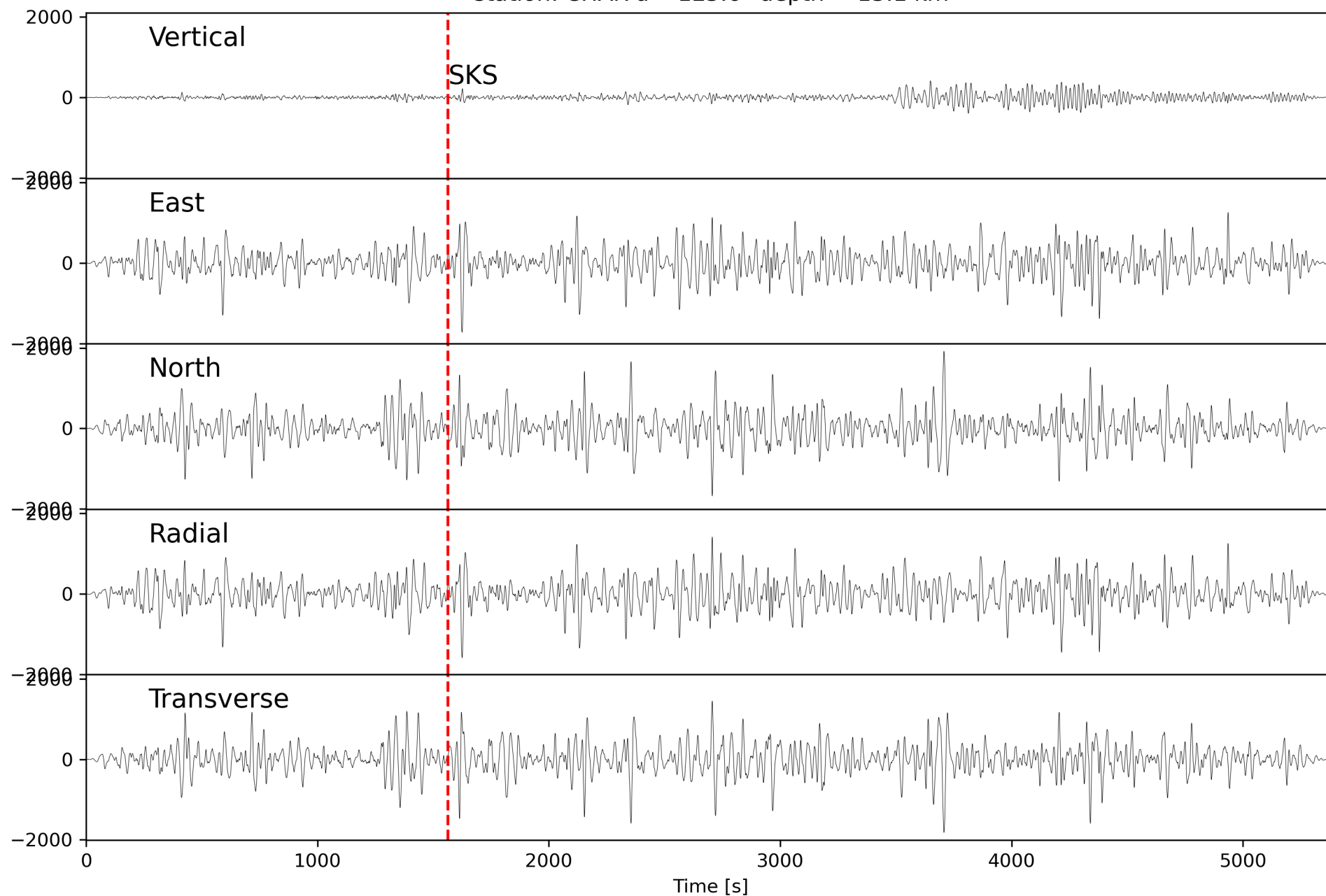
2024-05-05T18:33:10.550000Z Banda Sea Mw6.1  
station: ANGA  $d = 125.7^\circ$  depth = 13.1 km



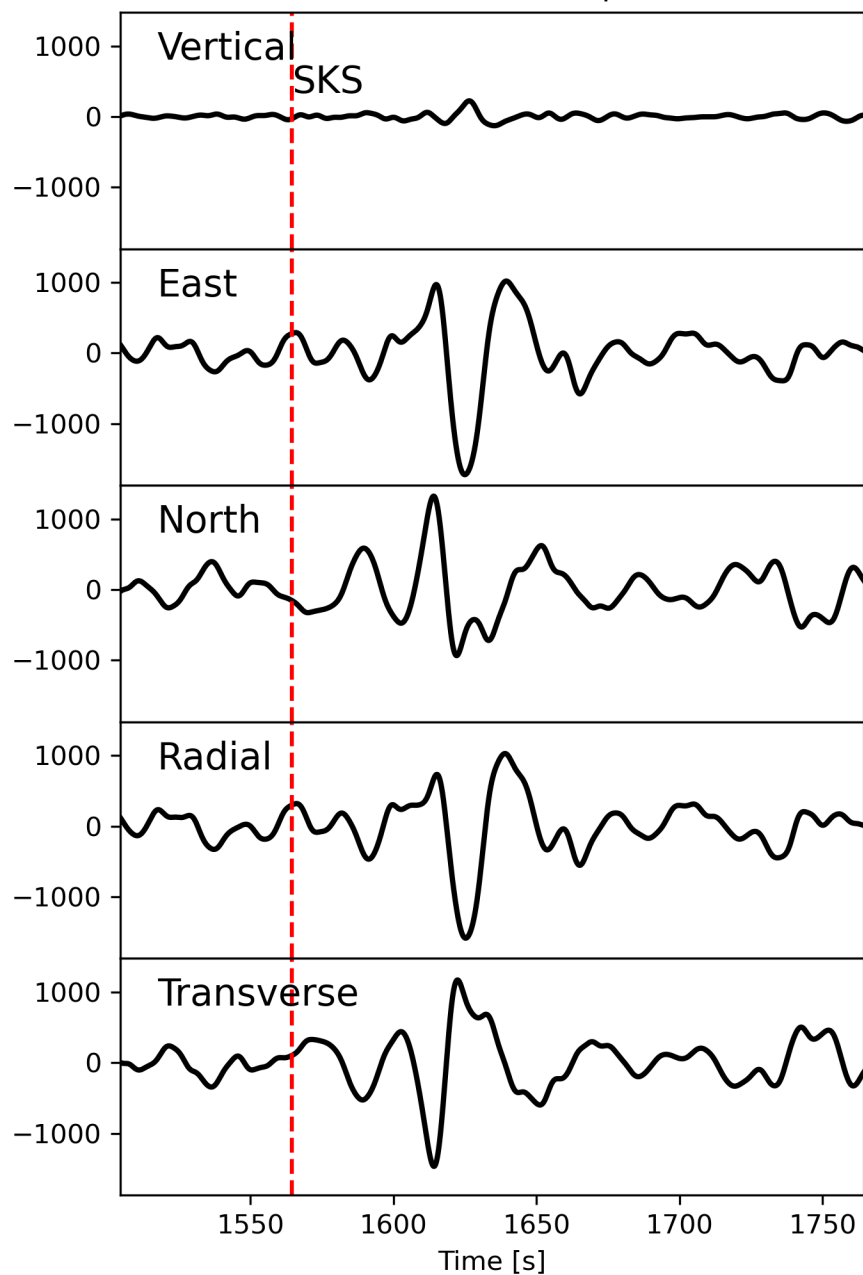
2024-05-05T18:33:10.550000Z Banda Sea Mw6.1  
station: ANGA  $d = 125.7^\circ$  depth = 13.1 km



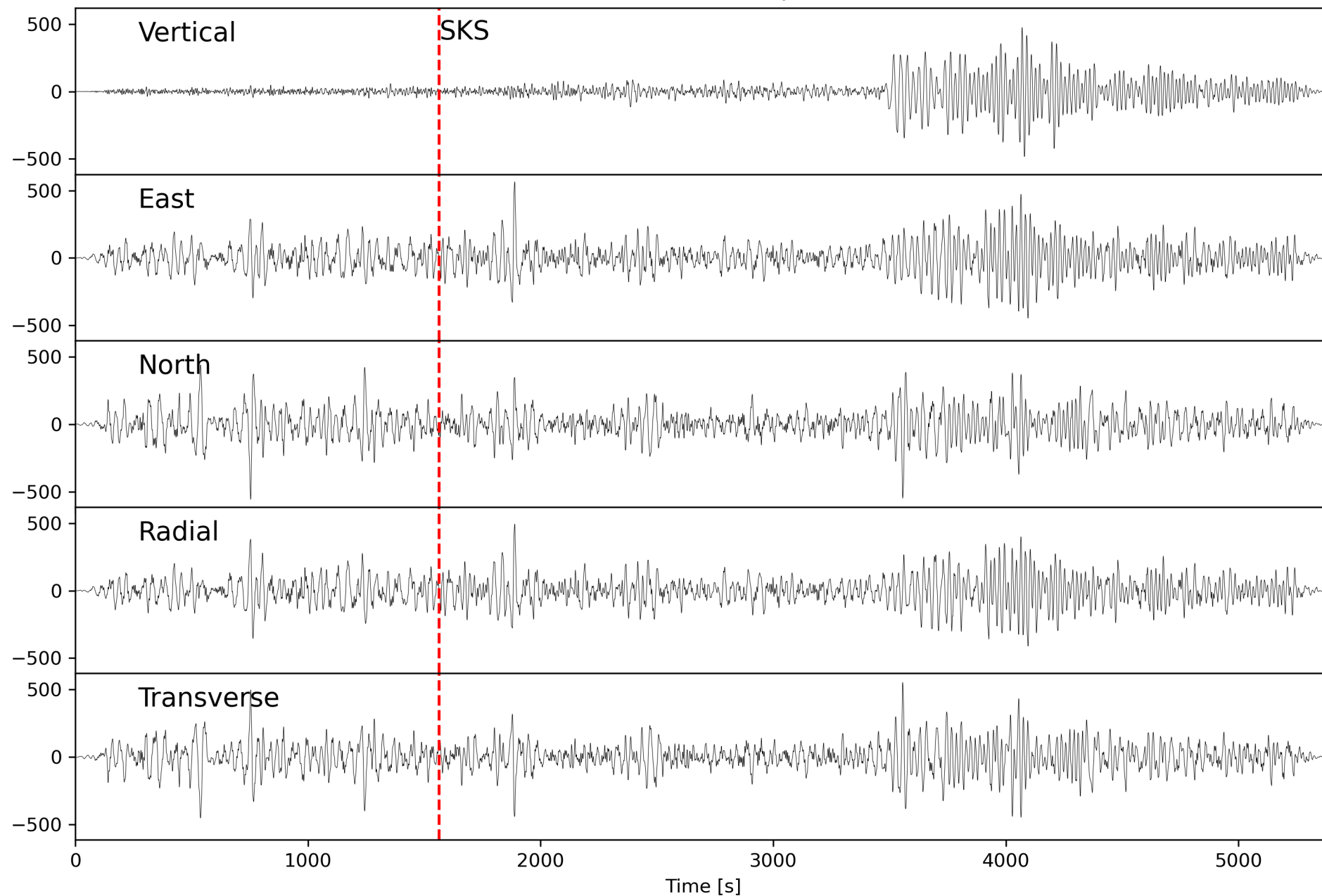
2024-05-05T18:33:10.550000Z Banda Sea Mw6.1  
station: CHAR  $d = 125.6^\circ$  depth = 13.1 km



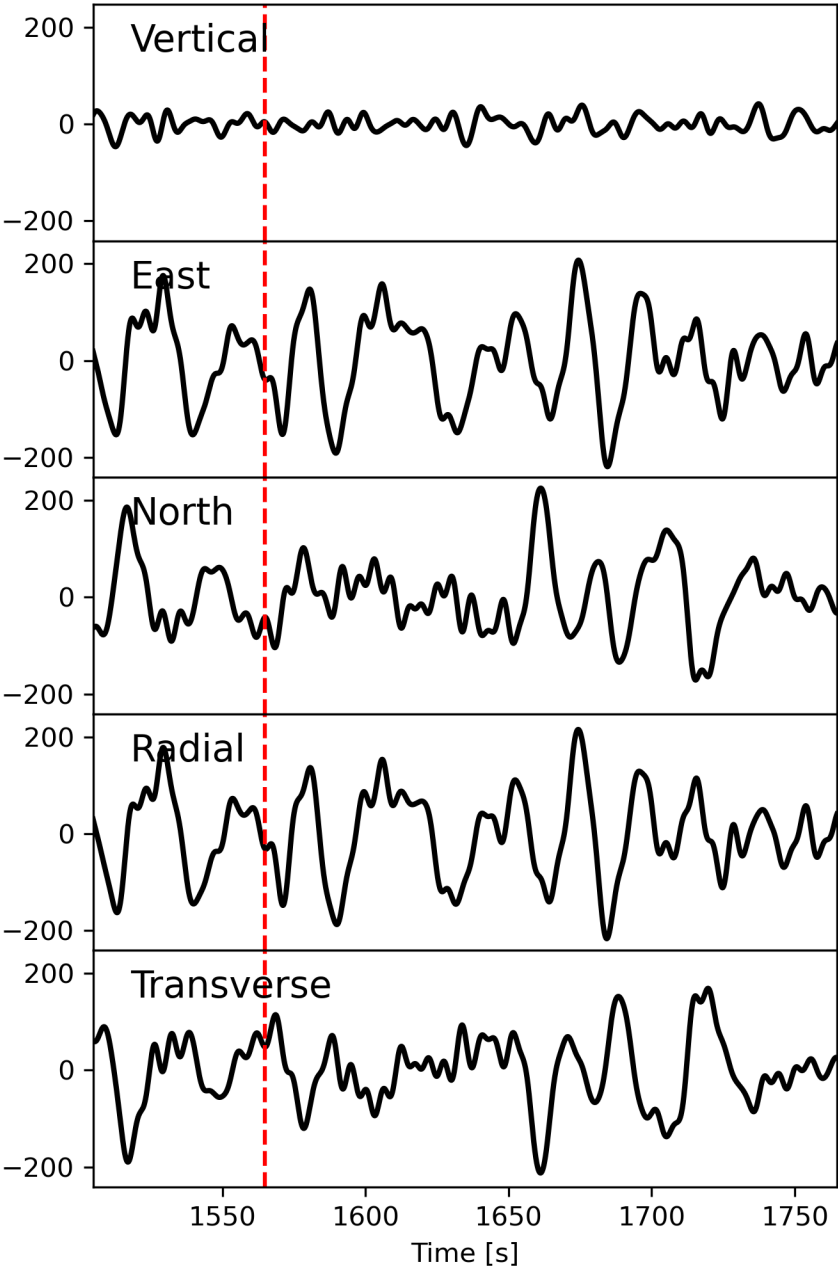
2024-05-05T18:33:10.550000Z Banda Sea Mw6.1  
station: CHAR  $d = 125.6^\circ$  depth = 13.1 km



2024-05-05T18:33:10.550000Z Banda Sea Mw6.1  
station: CUCH  $d = 125.7^\circ$  depth = 13.1 km



2024-05-05T18:33:10.550000Z Banda Sea Mw6.1  
station: CUCH  $d = 125.7^\circ$  depth = 13.1 km



# Banda Sea Mw6.1

2024-05-05T18:33:10 depth = 13.1 km

