
















Camp Greenough, Yarmouth Port, MA 02675 to Crosby Landing Beach

Bicycle 16.5 miles, 1 hr 34 min

 Use caution—bicycling directions may not always reflect real-world conditions

Camp Greenough

Yarmouth Port, MA 02675

-  1. Head east on Boy Scout Camp
0.2 mi
-  2. Turn right to stay on Boy Scout Camp
141 ft
-  3. Turn right onto Pine St
0.1 mi
-  4. Turn right onto W Yarmouth Rd
0.6 mi
-  5. Turn left onto Cape Cod Rail Trail
5.1 mi
-  6. Slight right to stay on Cape Cod Rail Trail
2.5 mi
-  7. Slight left to stay on Cape Cod Rail Trail
0.9 mi
-  8. Continue straight to stay on Cape Cod Rail Trail
1.5 mi
-  9. Slight left to stay on Cape Cod Rail Trail
4.5 mi
-  10. Turn left onto Deer Rd/Ober Rd
354 ft
-  11. Turn right onto MA-6A E
0.3 mi
-  12. Turn left onto Crosby Ln
0.5 mi

Crosby Landing Beach

276 Crosby Ln, Brewster, MA 02631

These directions are for planning purposes only. You may find that construction projects, traffic, weather, or other events may cause conditions to differ from the map results, and you should plan your route accordingly. You must obey all signs or notices regarding your route.