

# List of islands / harbors

Ägnö		
4 miles	7 m/s	
<island name>		
<distance>	<Wind speed>	


Direction of island +  
direction of wind

Vertical  
detailed  
activity


Ägnö

**4** miles

**7** m/s



direction to island +  
wind direction



Wind during night





Map (click to open  
the map)

Ägnö

4 miles

7 m/s



Horizontal detailed activity