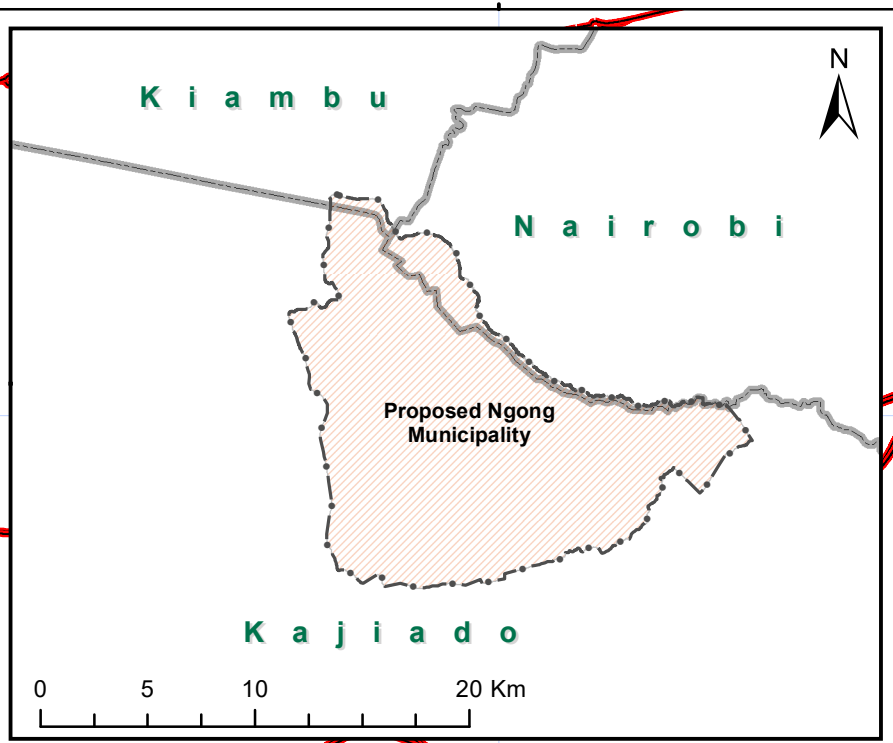
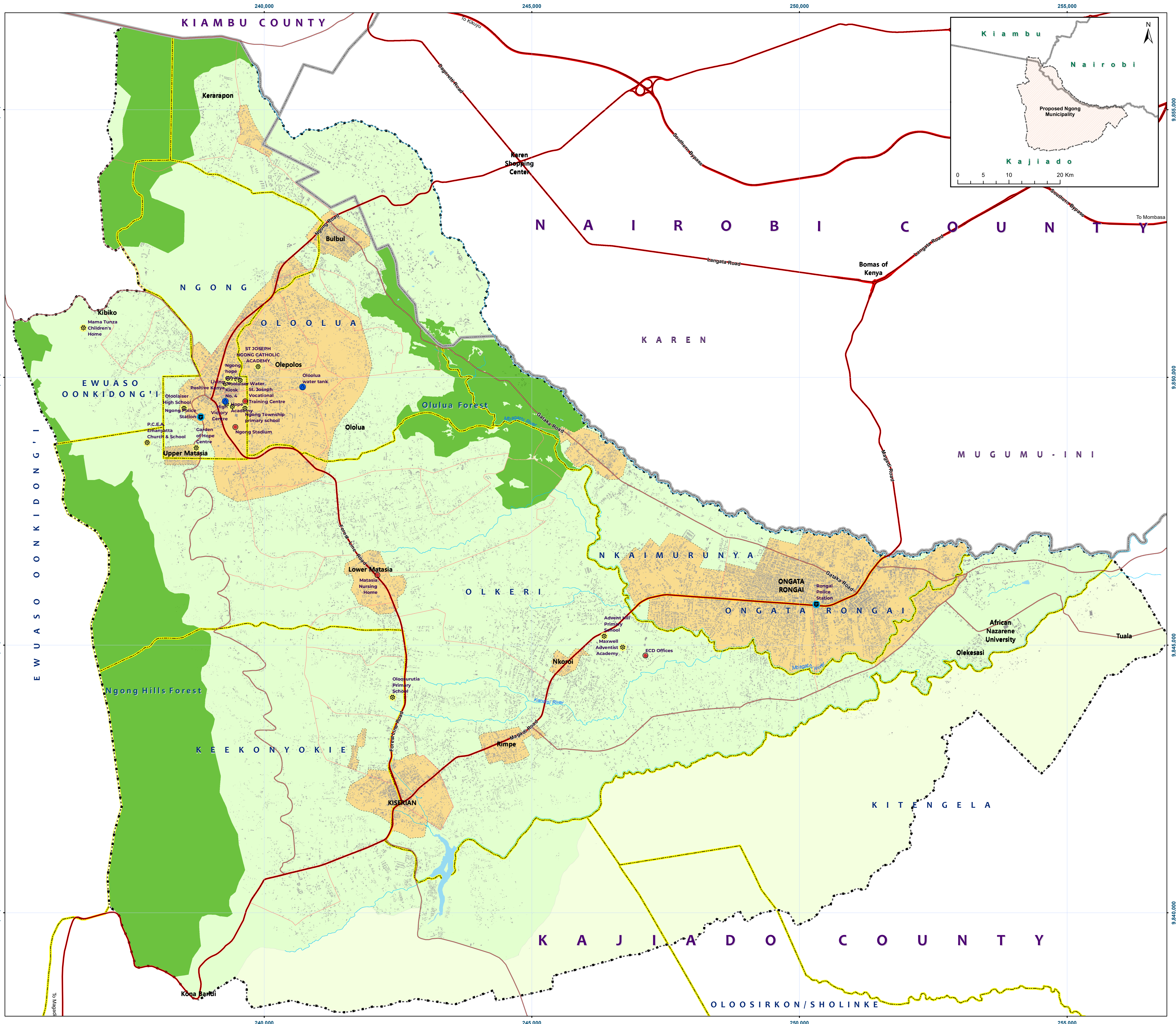
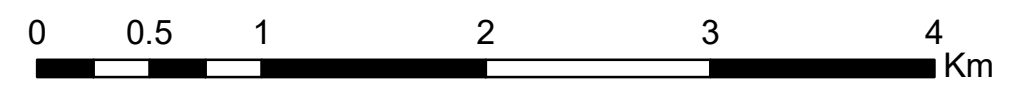


PROPOSED NGONG MUNICIPALITY



ORIENTATION AND SCALE



MAPPING SPECIFICATIONS

Coordinate System:	Arc1960 UTM Zone 37S
Projection:	Transverse Mercator
Datum:	ARC 1960
False Easting:	500,000
False Northing:	0.00
Central Meridian:	39
Scale Factor:	0.9996
Latitude of Origin:	0.00
Unit:	Meter

Date of Imagery: June 2017
Map Date: Jan 2018

LEGEND

- Primary Road
- Secondary Road
- Feeder Road
- Water Area
- River
- County Boundary
- Municipal Boundary
- Ward Boundary
- Forest
- Building
- Urban Settlement
- Initial Proposed Municipal
- Proposed Municipality Extension

AREAL COVERAGE

AREAL EXTENT	AREA (SqKm)
Total Municipality extent	92.9 Km ²
Portion within Ewaso Oonkidong ward	31.8 Km ²
Portion within Keekonyokie ward	10.3 Km ²

MAP PREPARATION

MAP PREPARED BY:



COUNTY GOVERNMENT OF KAJIADO
PHYSICAL PLANNING DEPARTMENT