








# Land With Unused Zoning Capacity

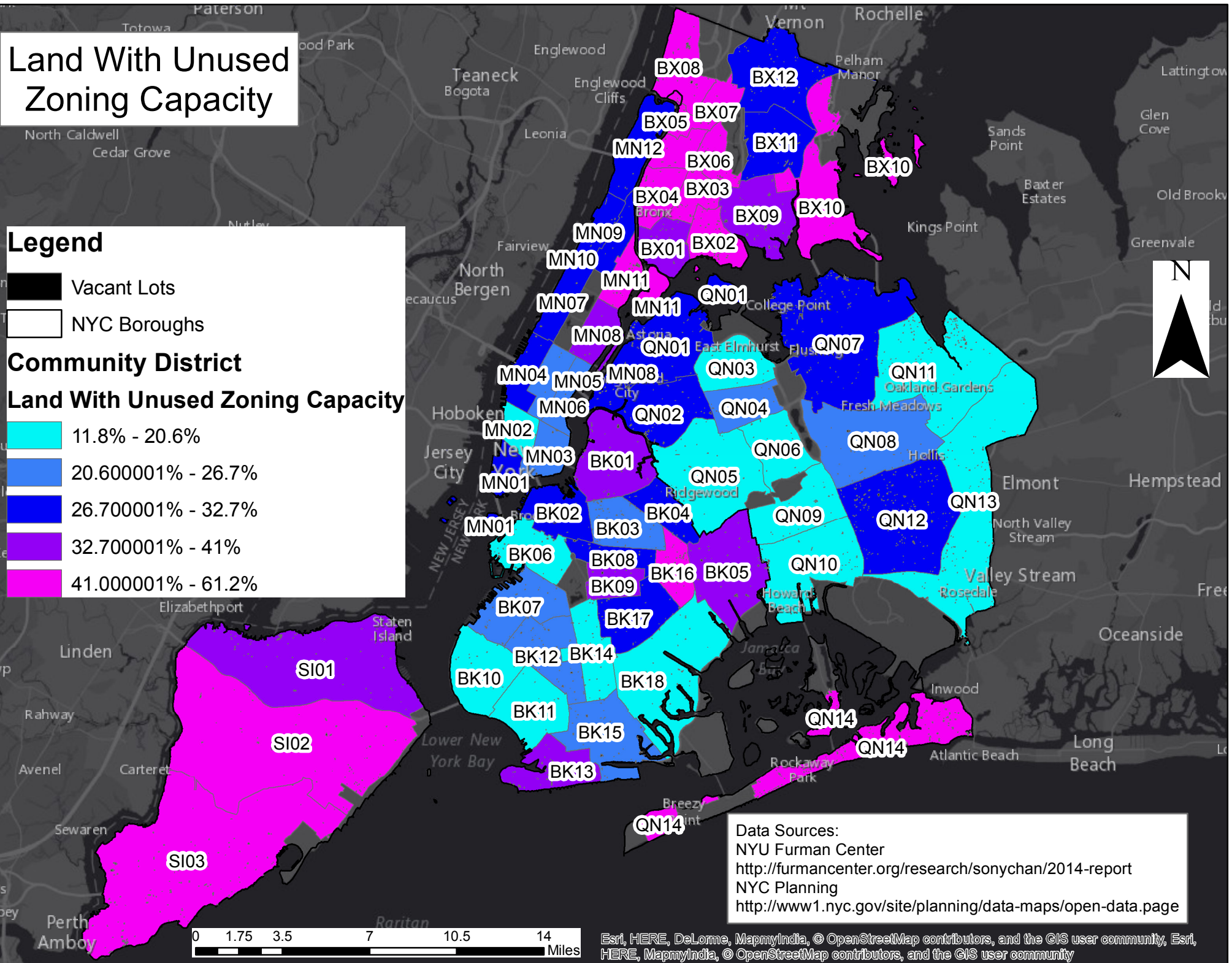
## Legend

-  Vacant Lots
-  NYC Boroughs

## Community District

## Land With Unused Zoning Capacity

-  11.8% - 20.6%
-  20.600001% - 26.7%
-  26.700001% - 32.7%
-  32.700001% - 41%
-  41.000001% - 61.2%



Data Sources:  
 NYU Furman Center  
<http://furmancenter.org/research/sonychan/2014-report>  
 NYC Planning  
<http://www1.nyc.gov/site/planning/data-maps/open-data.page>

Esri, HERE, DeLorme, MapmyIndia, © OpenStreetMap contributors, and the GIS user community, Esri, HERE, MapmyIndia, © OpenStreetMap contributors, and the GIS user community