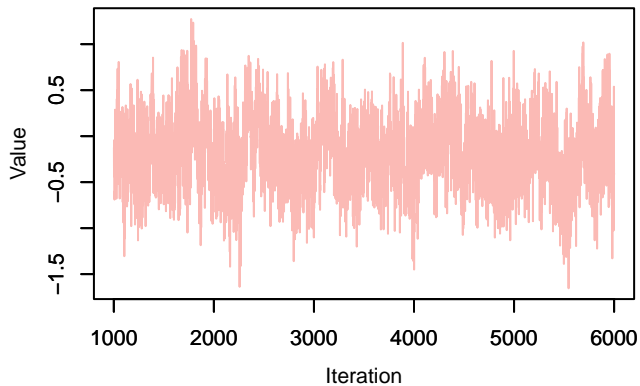
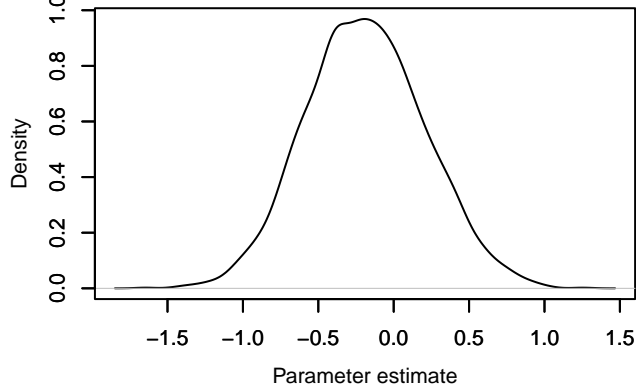


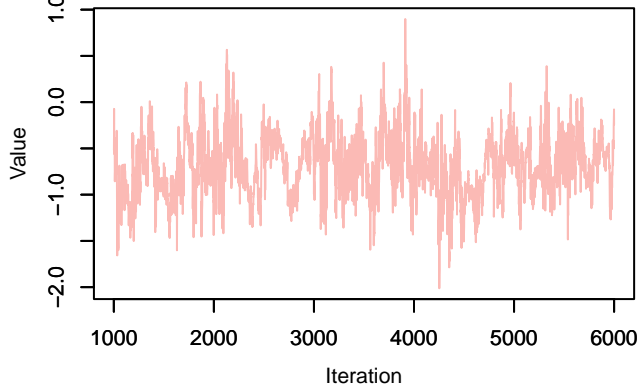
**Trace – (Intercept)**



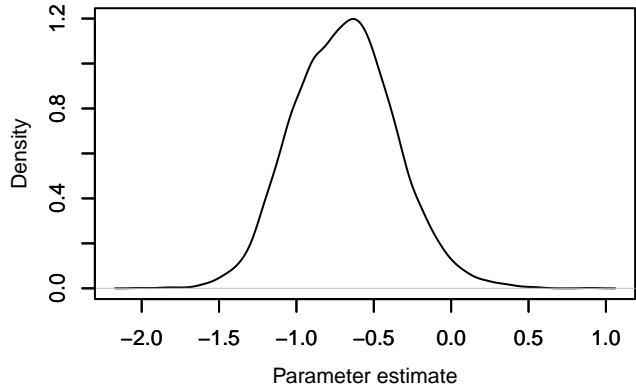
**Density – (Intercept)**



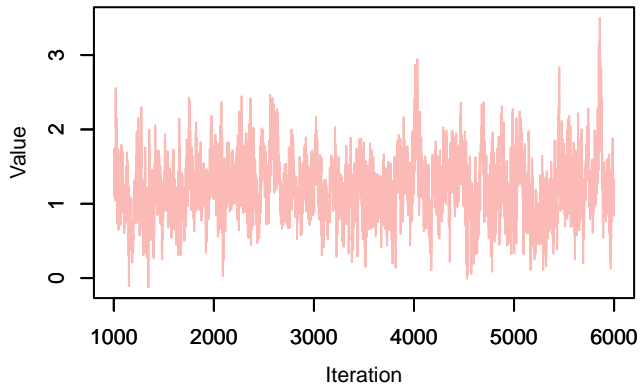
**Trace – as.factor(habitat)kelp**



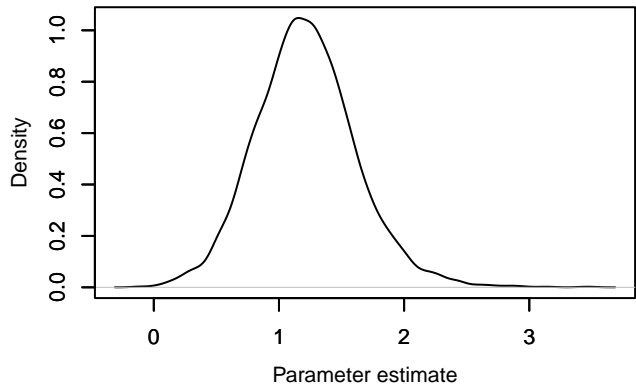
**Density – as.factor(habitat)kelp**



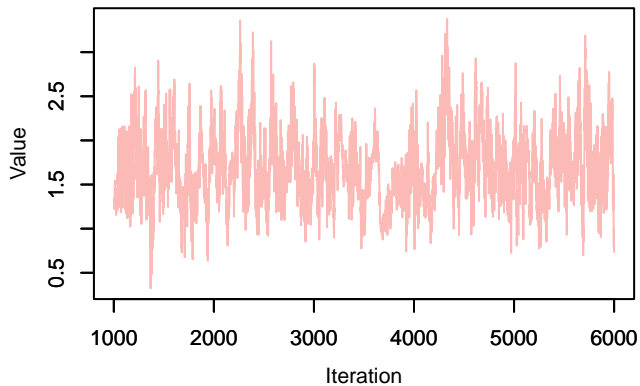
**Trace – as.factor(habitat)mixed**



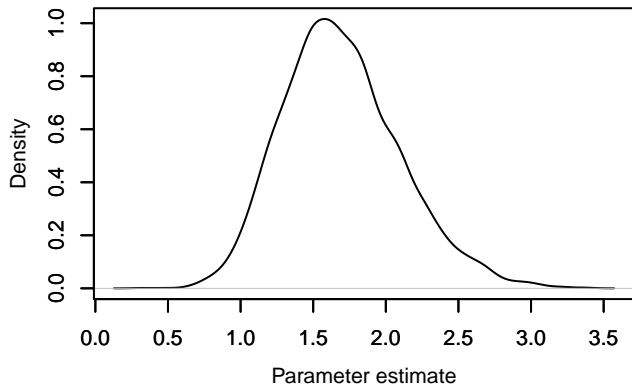
**Density – as.factor(habitat)mixed**



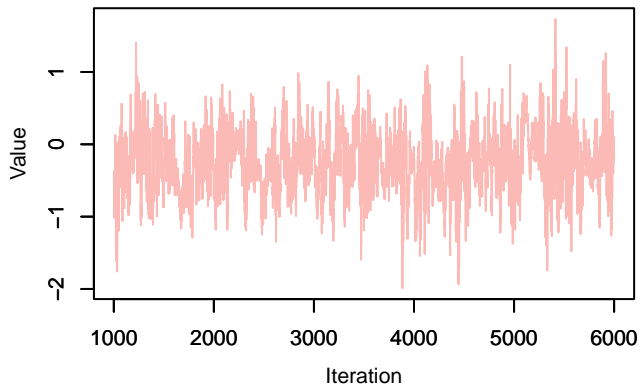
**Trace – as.factor(region)Ktn**



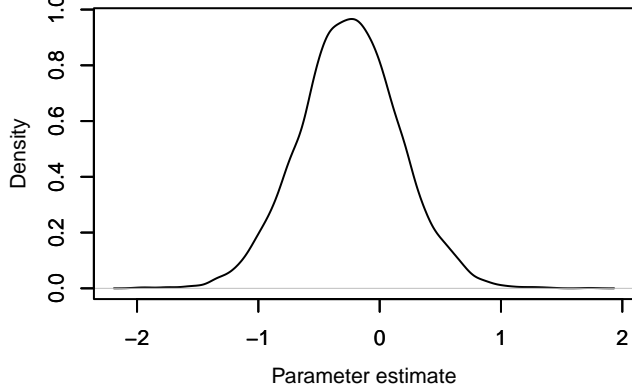
**Density – as.factor(region)Ktn**



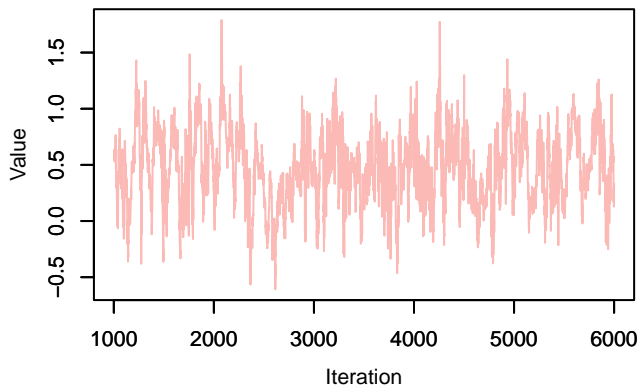
**Trace – as.factor(region)Mid**



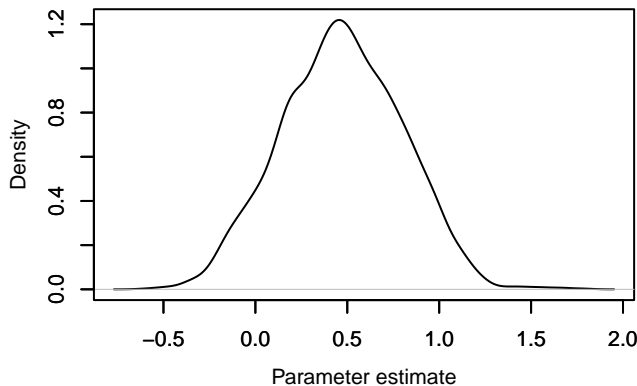
**Density – as.factor(region)Mid**



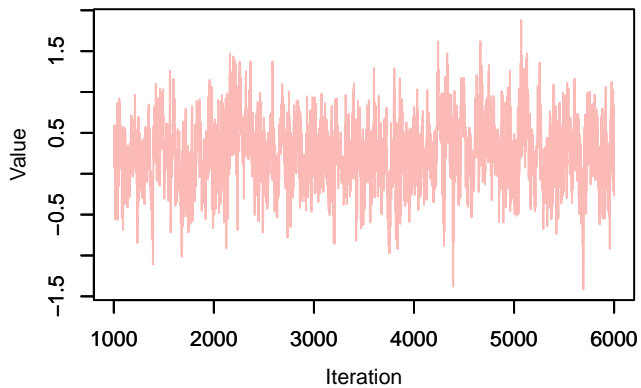
**Trace – as.factor(region)North**



**Density – as.factor(region)North**



**Trace – as.factor(region)South**



**Density – as.factor(region)South**

