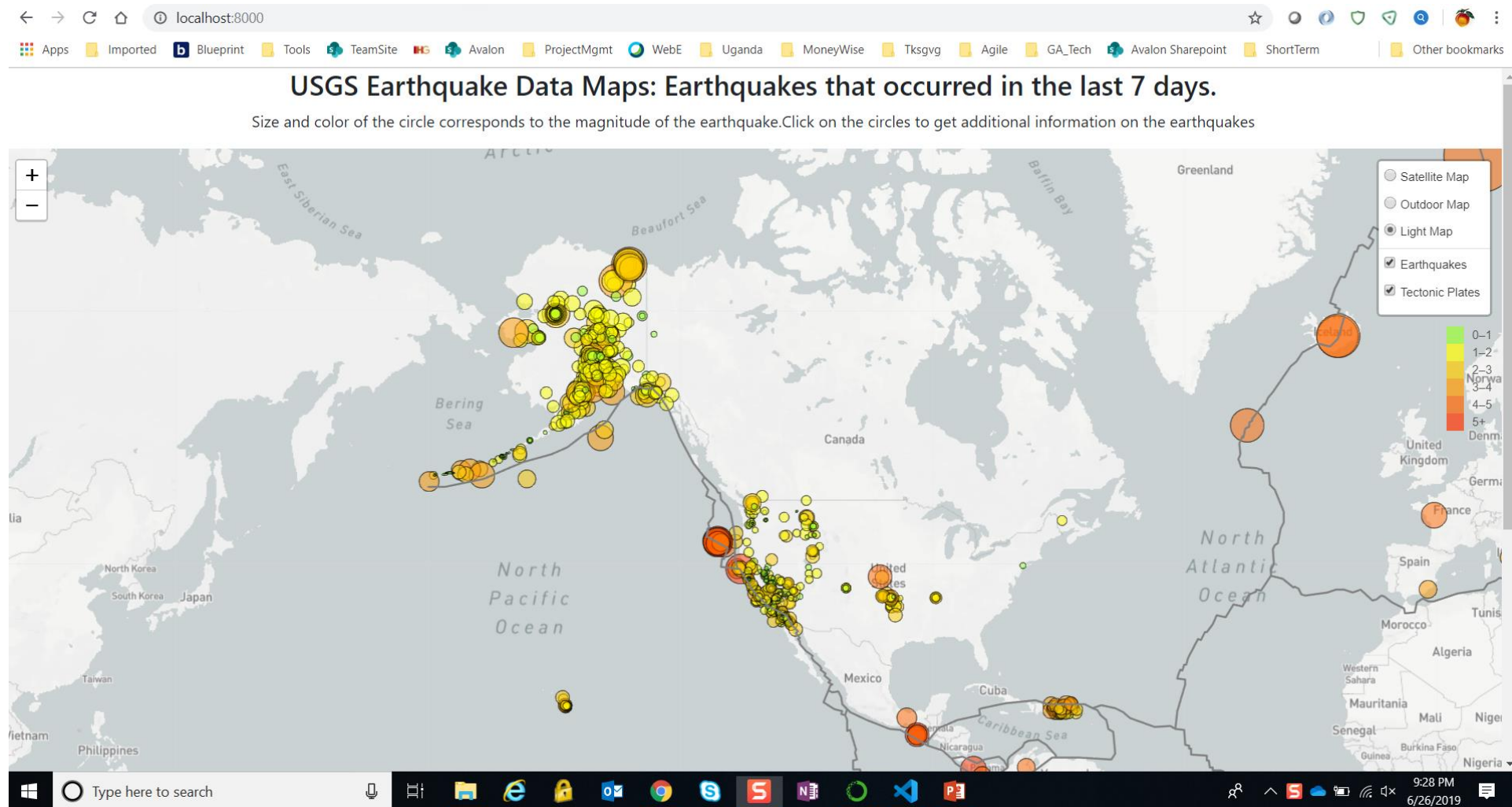


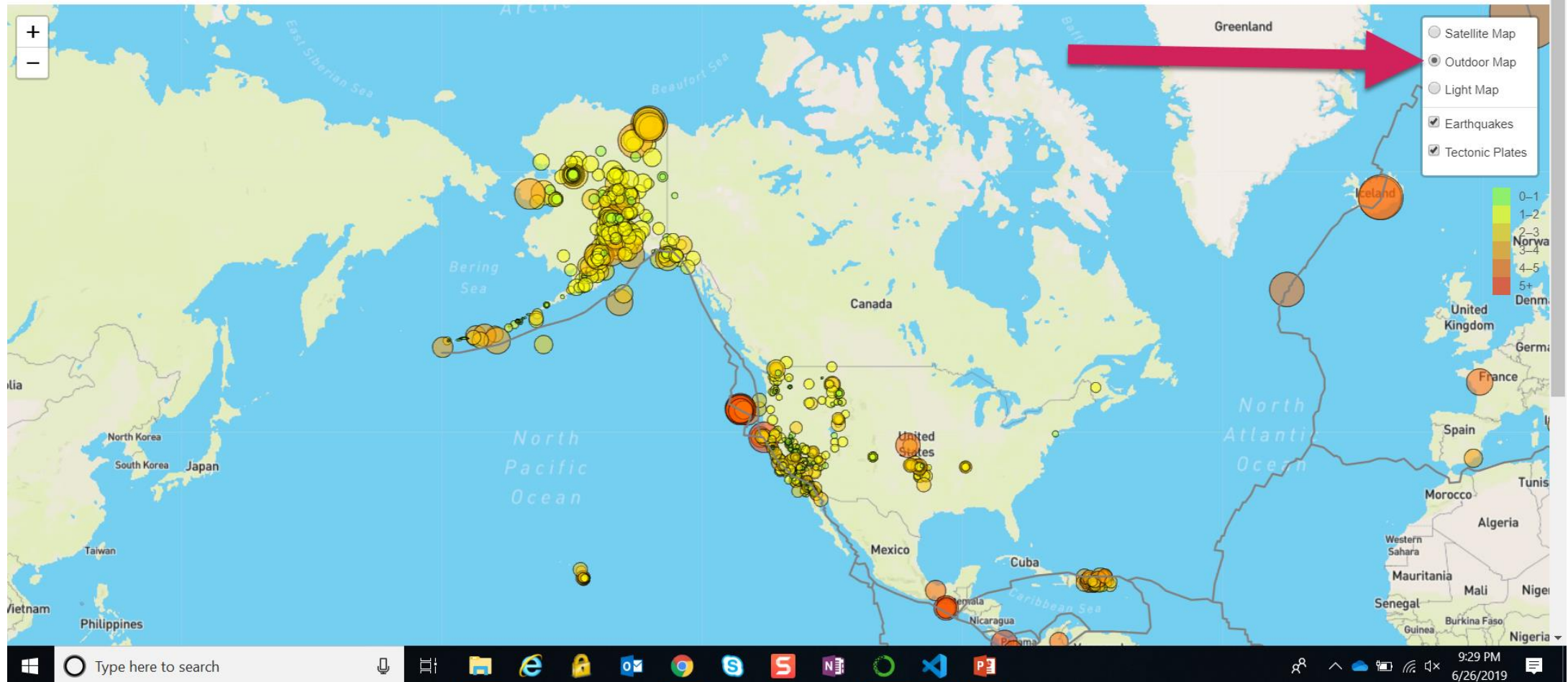
Screen At Initial Launch – localhost



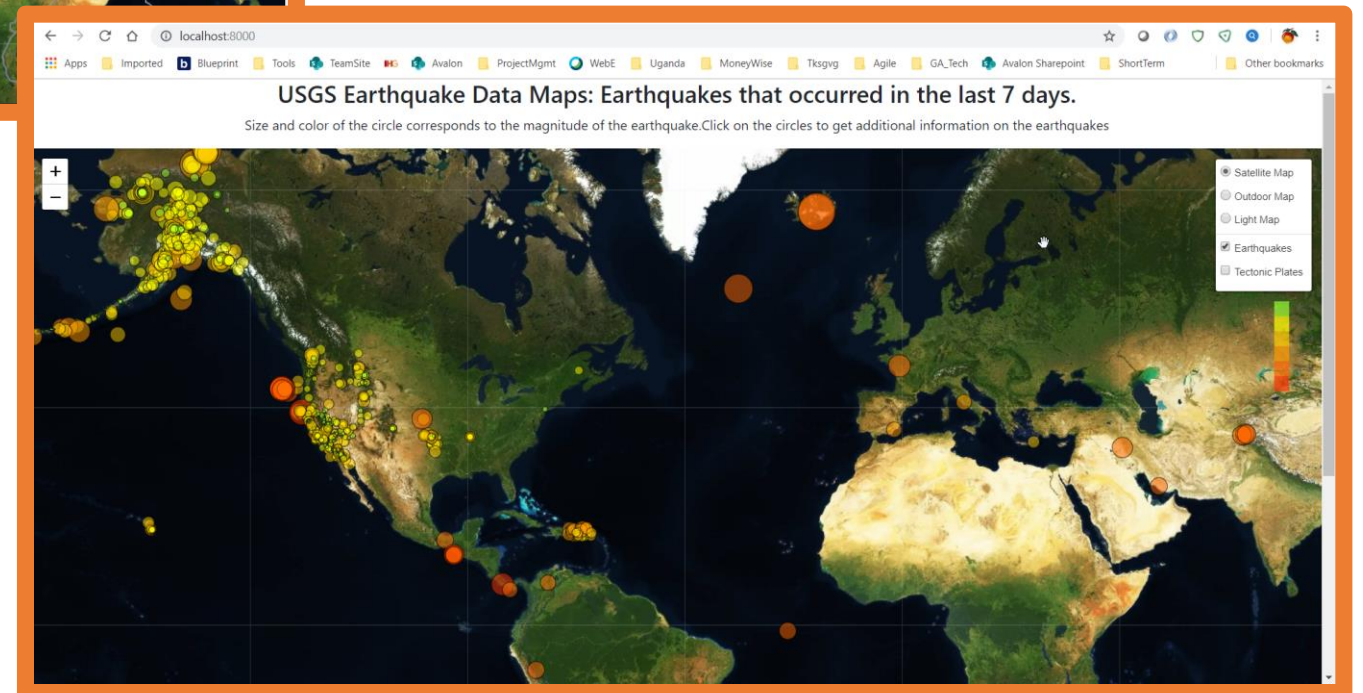
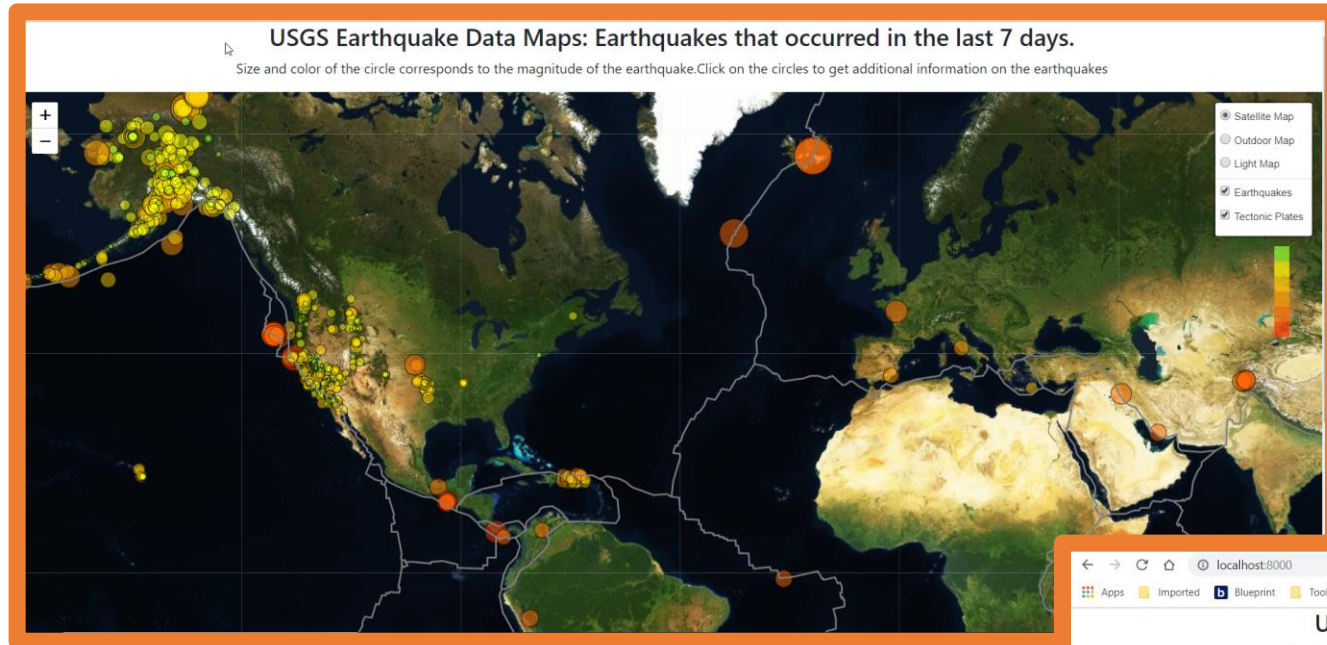
Localhost—Change Map Style to Outdoor

USGS Earthquake Data Maps: Earthquakes that occurred in the last 7 days.

Size and color of the circle corresponds to the magnitude of the earthquake. Click on the circles to get additional information on the earthquakes



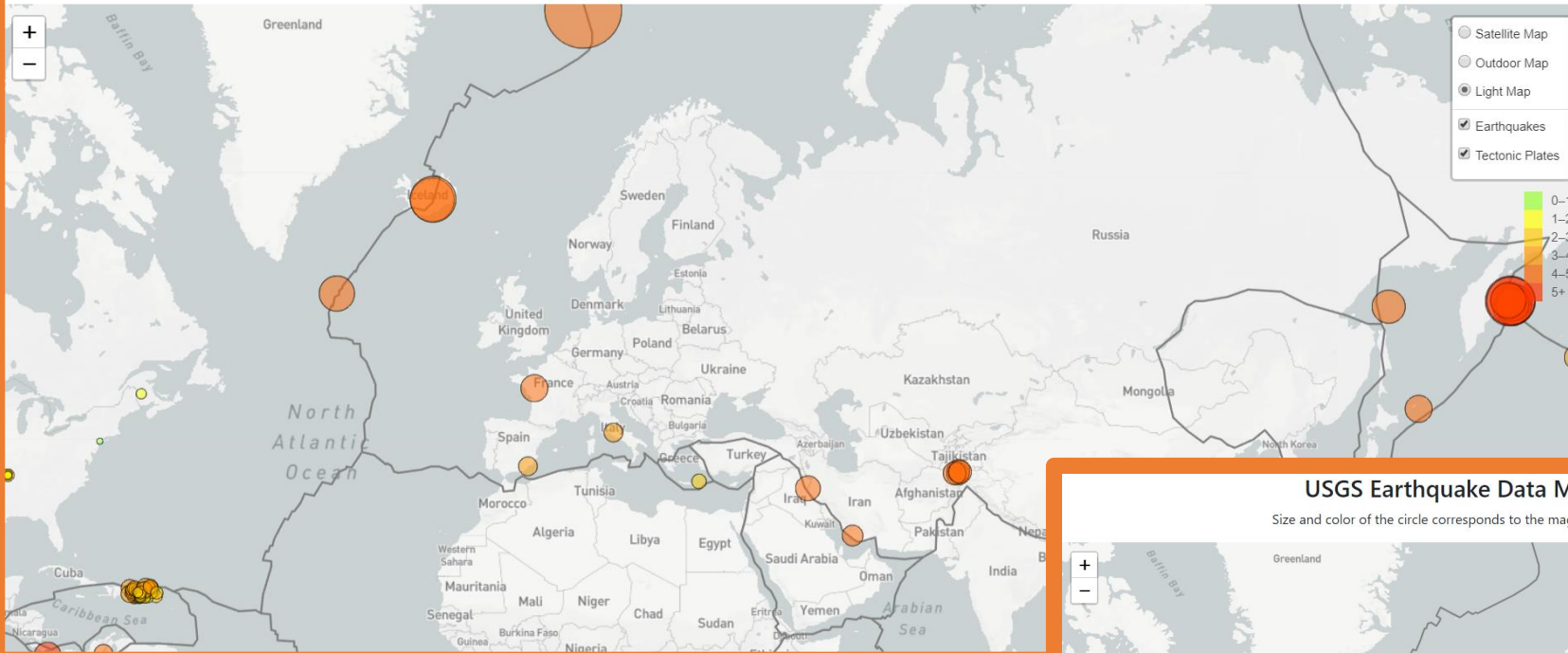
Localhost—With and without Tectonic Plates



Localhost–With and without Earthquakes

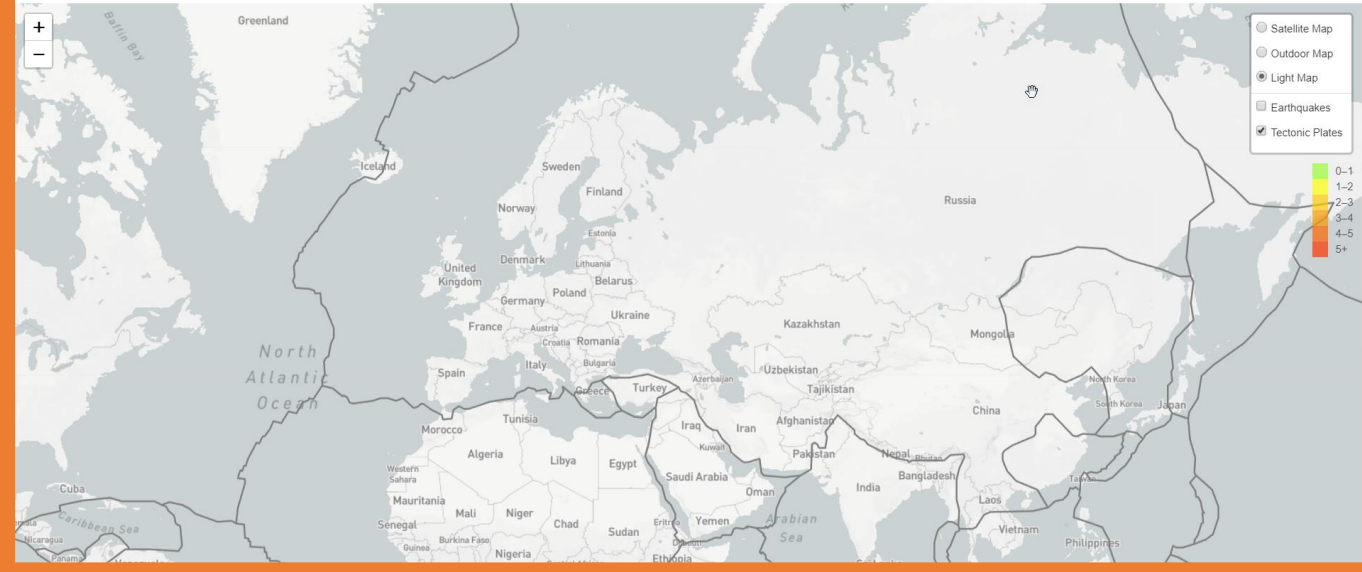
USGS Earthquake Data Maps: Earthquakes that occurred in the last 7 days.

Size and color of the circle corresponds to the magnitude of the earthquake. Click on the circles to get additional information on the earthquakes



USGS Earthquake Data Maps: Earthquakes that occurred in the last 7 days.

Size and color of the circle corresponds to the magnitude of the earthquake. Click on the circles to get additional information on the earthquakes



Localhost–On Click, Earthquake Details

