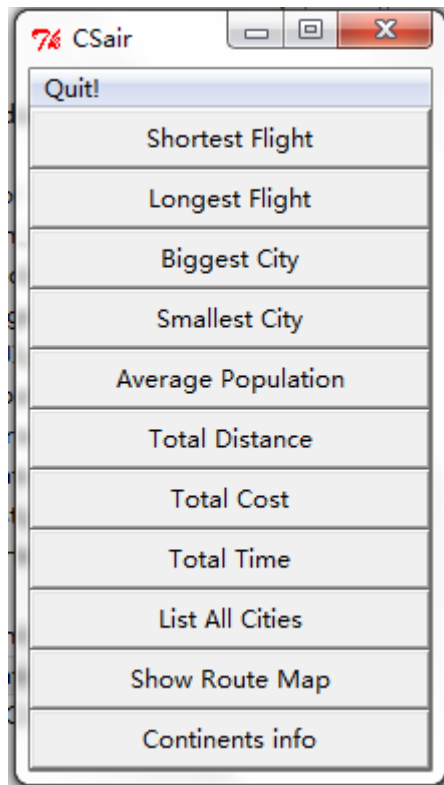


CS AIR GUI MANUAL TEST

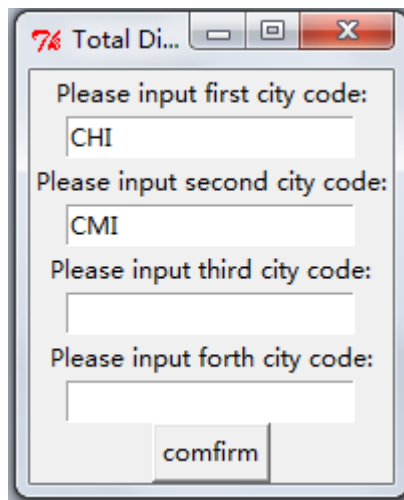
1. Run GUI.py in eclipse will show this window with buttons



2. Click shortest flight will pop put a message box with shortest info

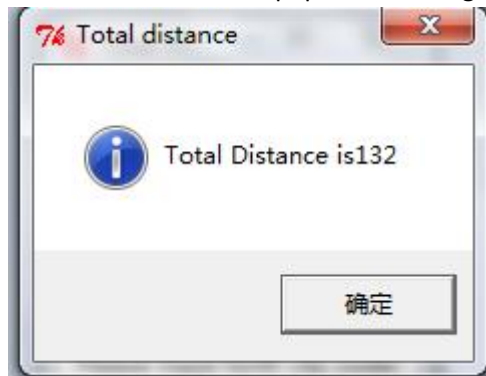


3. Same for longest flight, biggest city, smallest city, average population
4. Click total distance will show you a window with for entry box. Entry the city code.

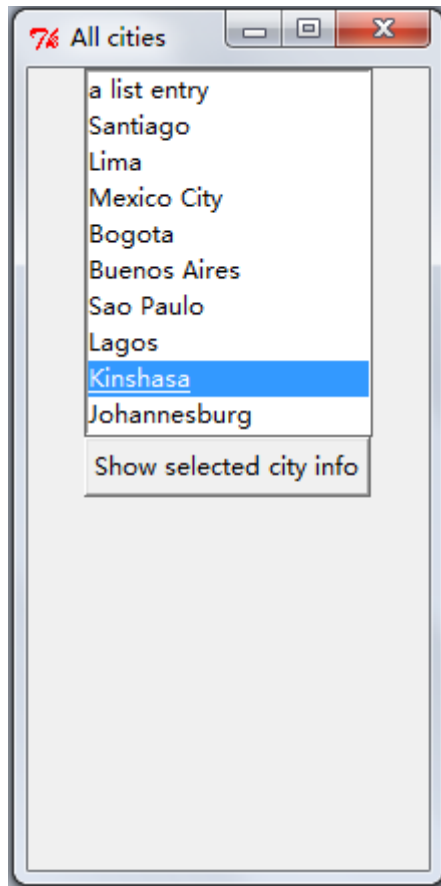


A screenshot of a Windows-style dialog box titled "Total Di...". It contains four text input fields with labels: "Please input first city code:", "Please input second city code:", "Please input third city code:", and "Please input forth city code:". The first two fields contain the text "CHI". The third and fourth fields are empty. At the bottom right, there is a button labeled "confirm".

5. Then click confirm will pop out a message box with total distance info:



6. Click list all cities will give you a list that you can select, after select it will pops out the city info for you:



6. click show map will pops out a window show you the map:

