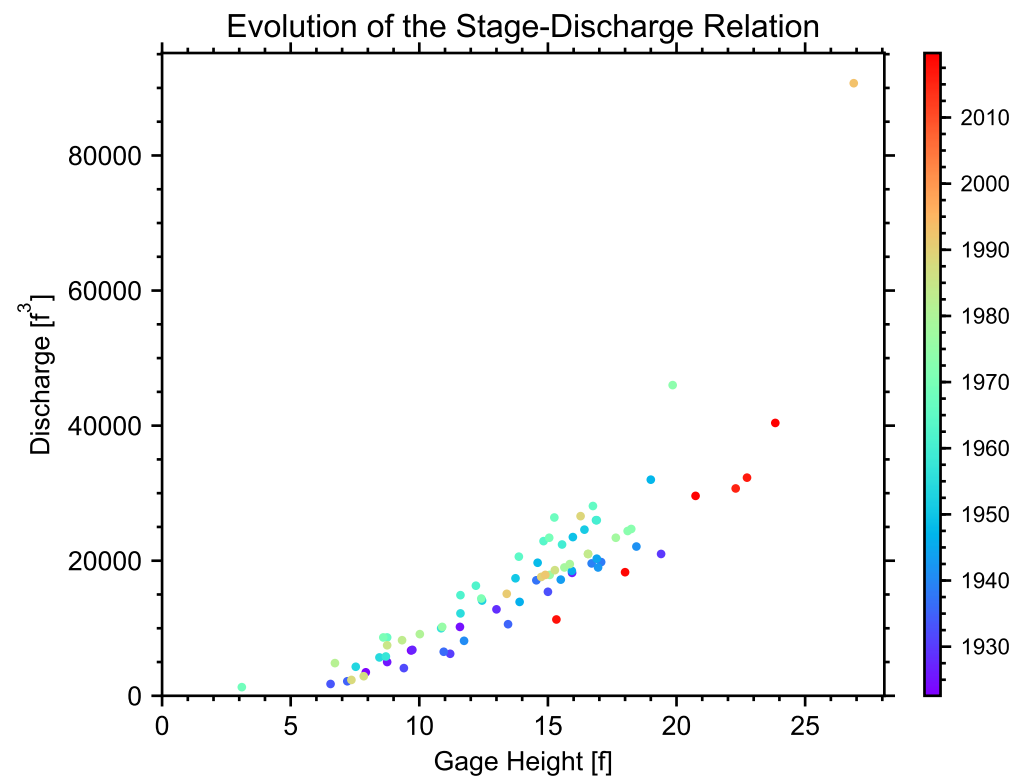
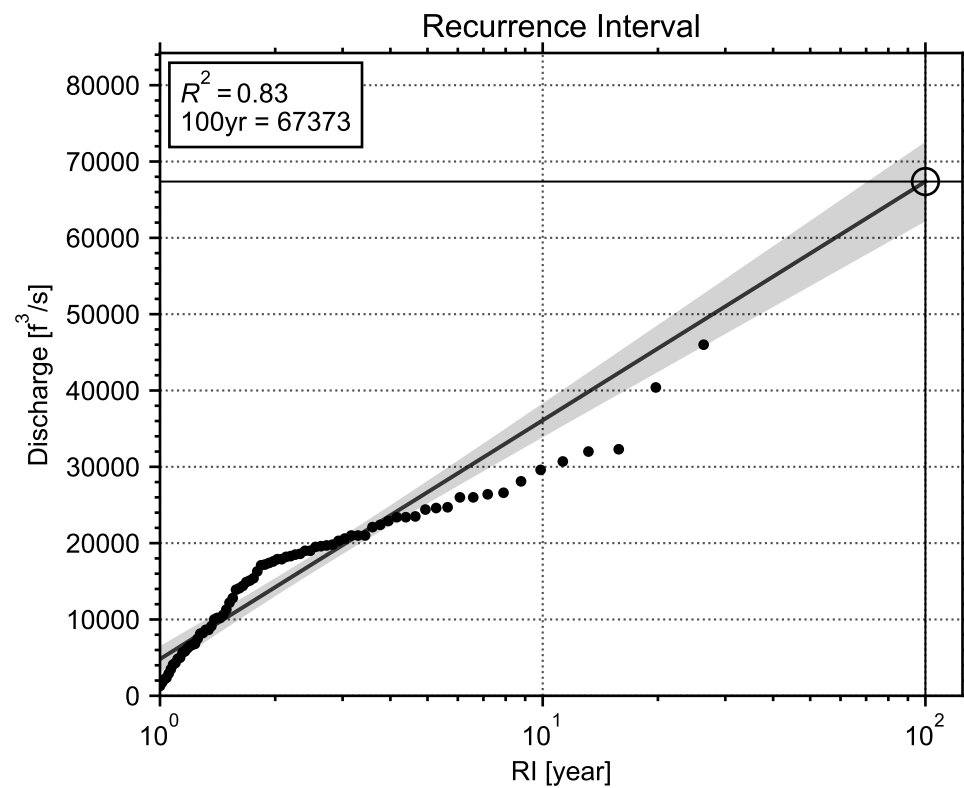
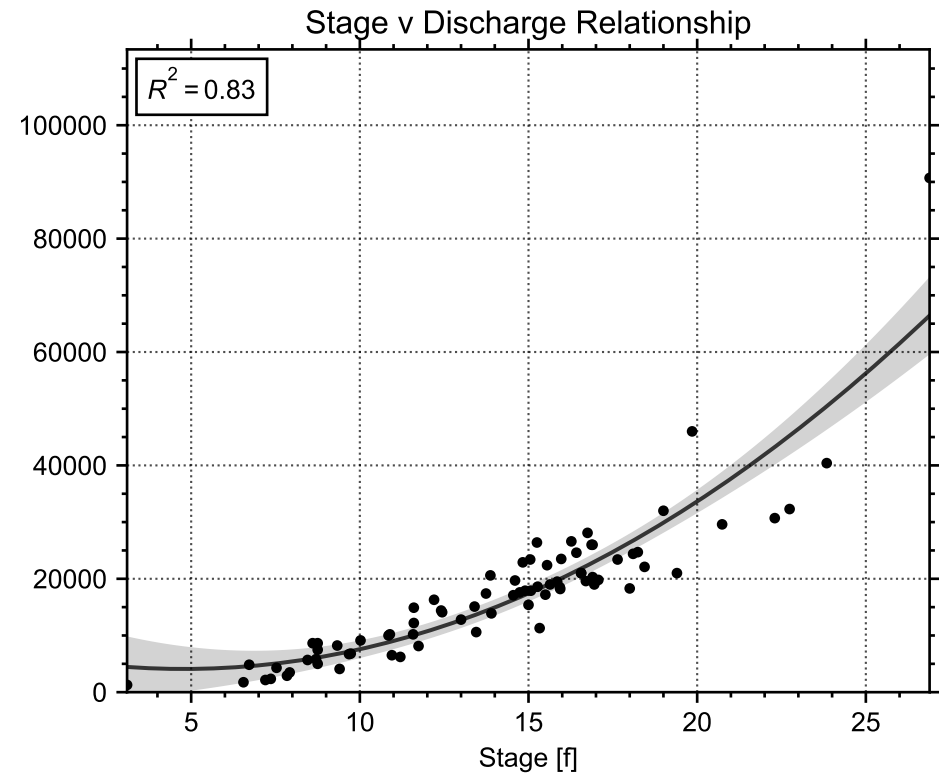
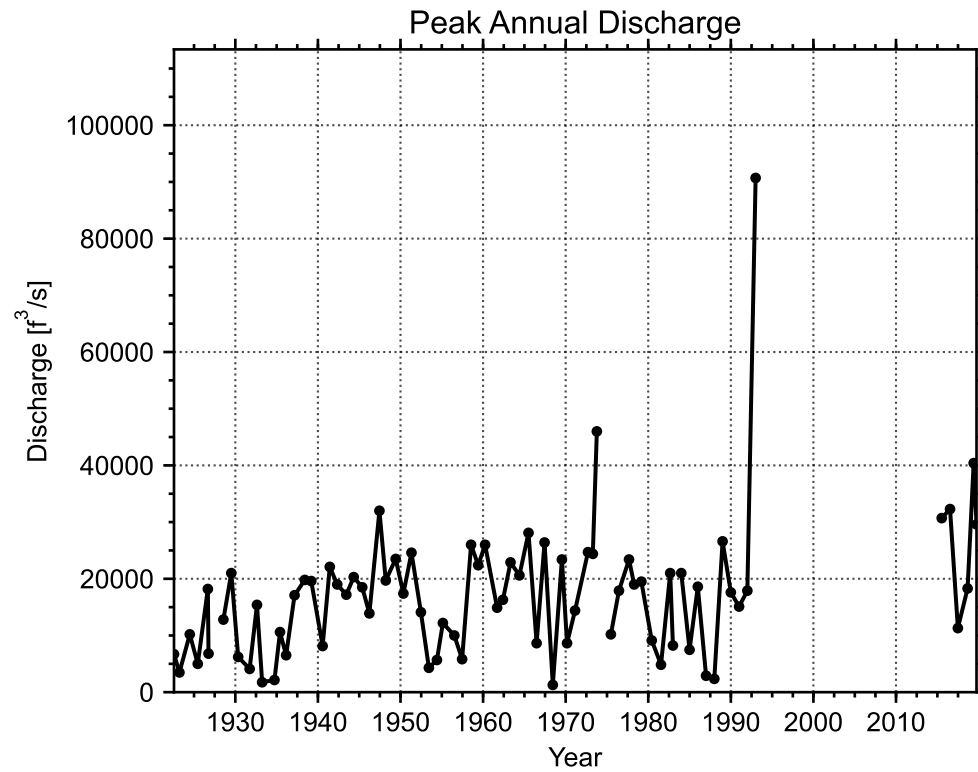
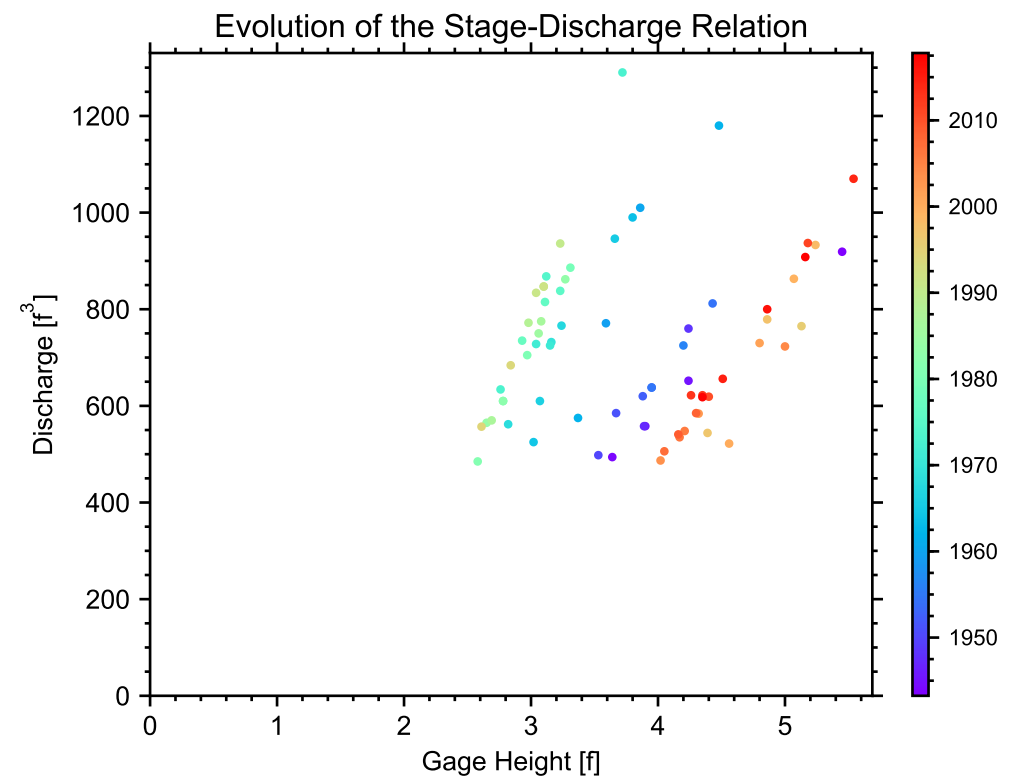
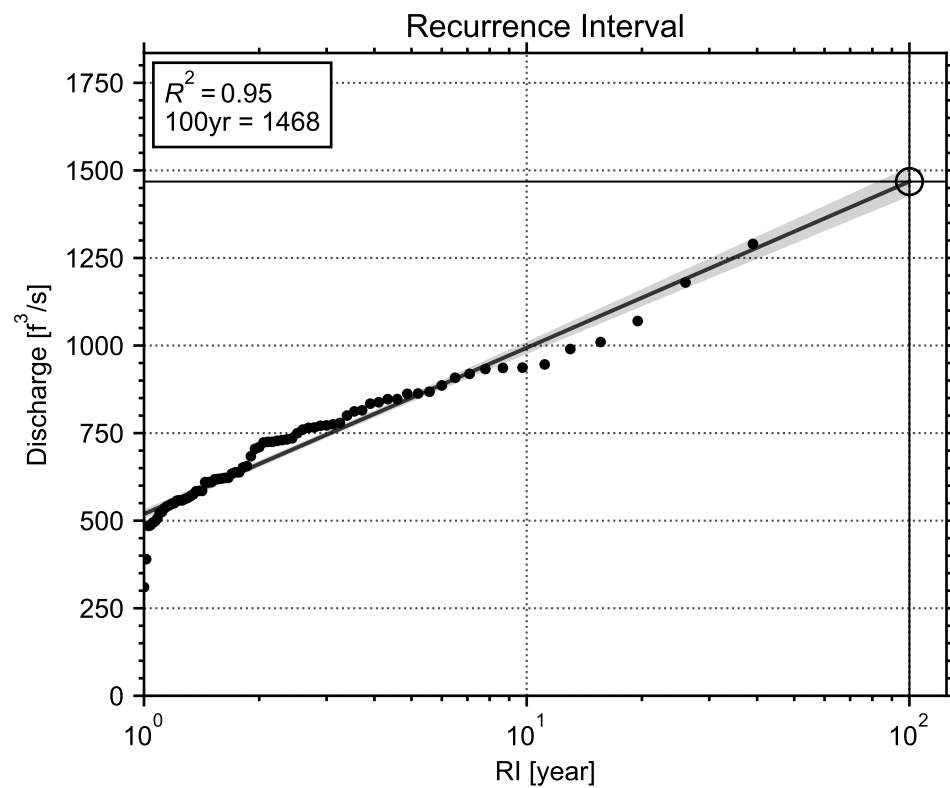
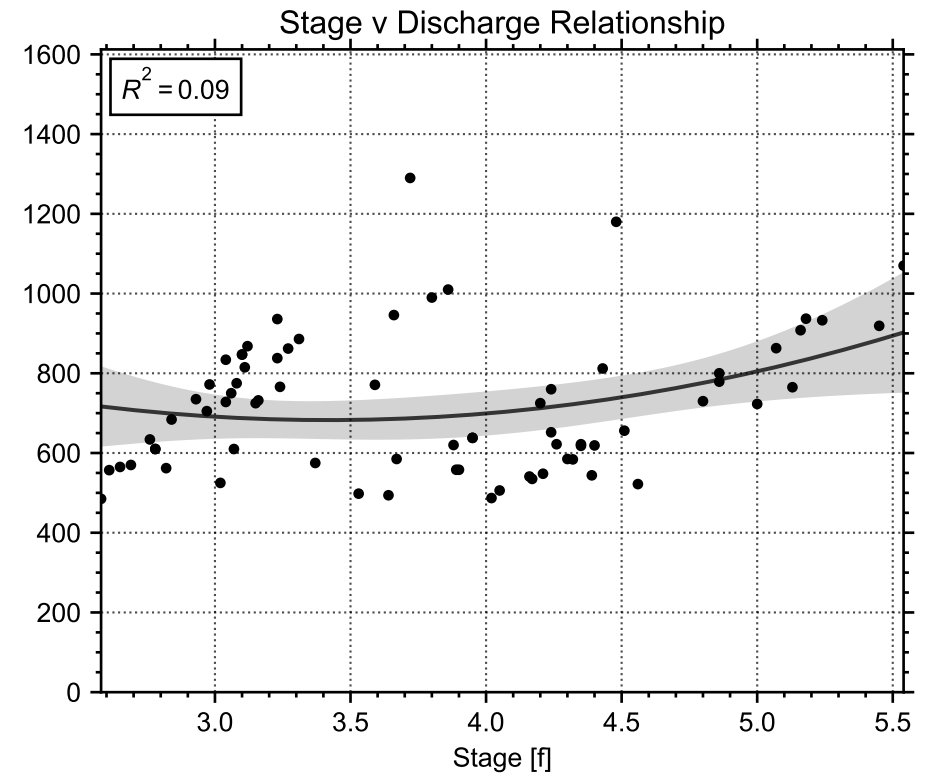
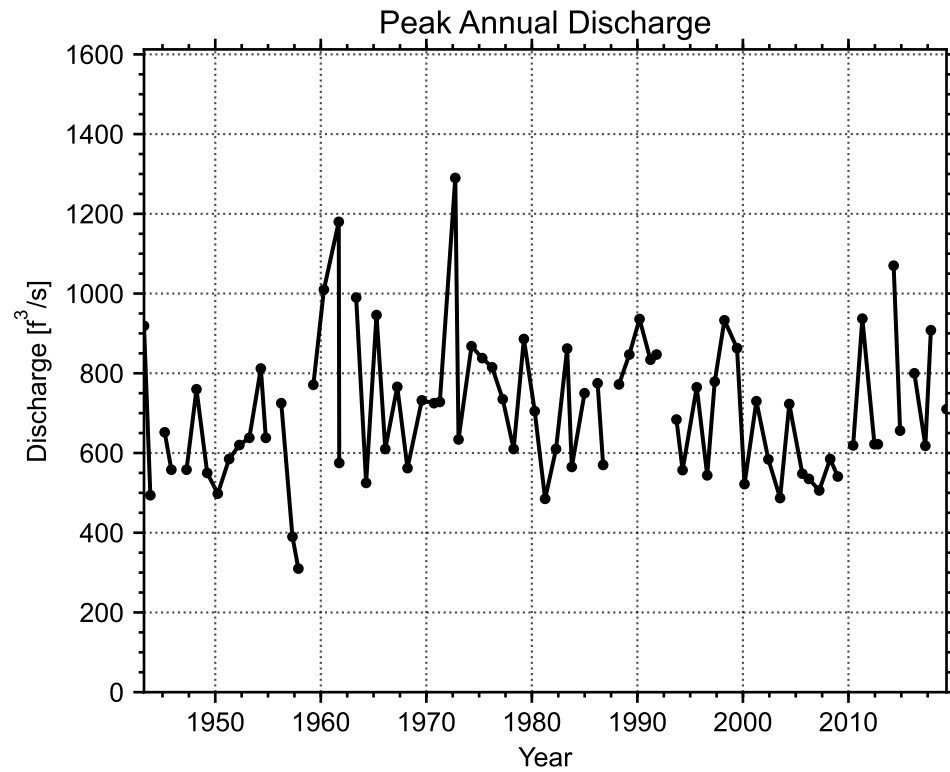


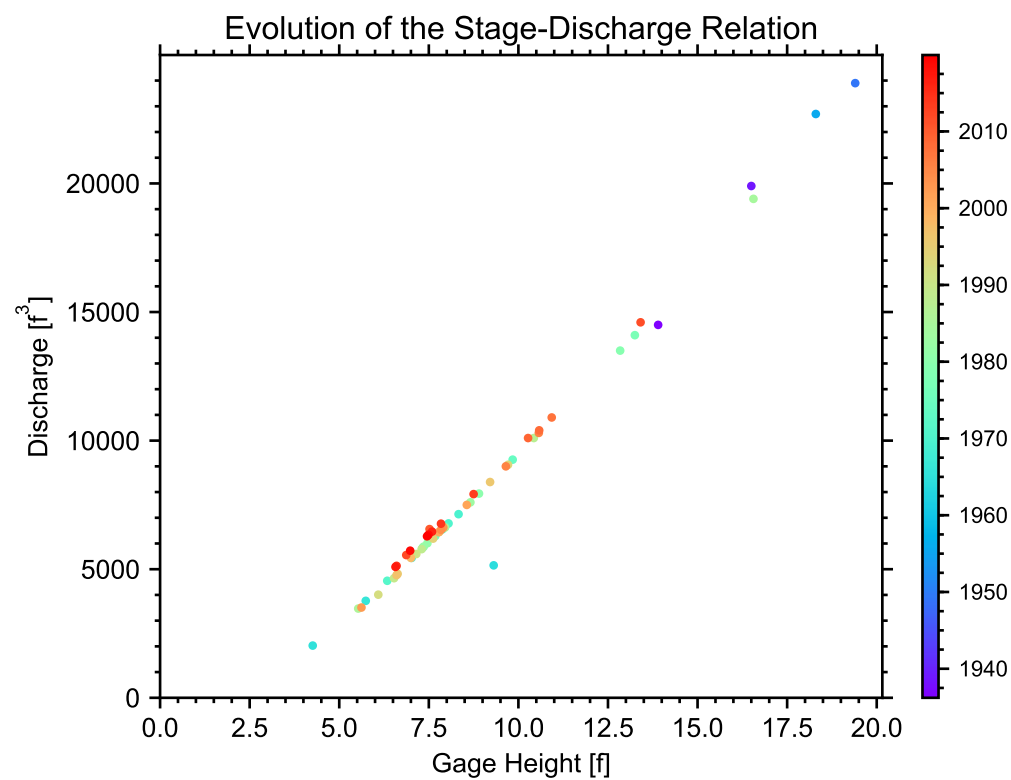
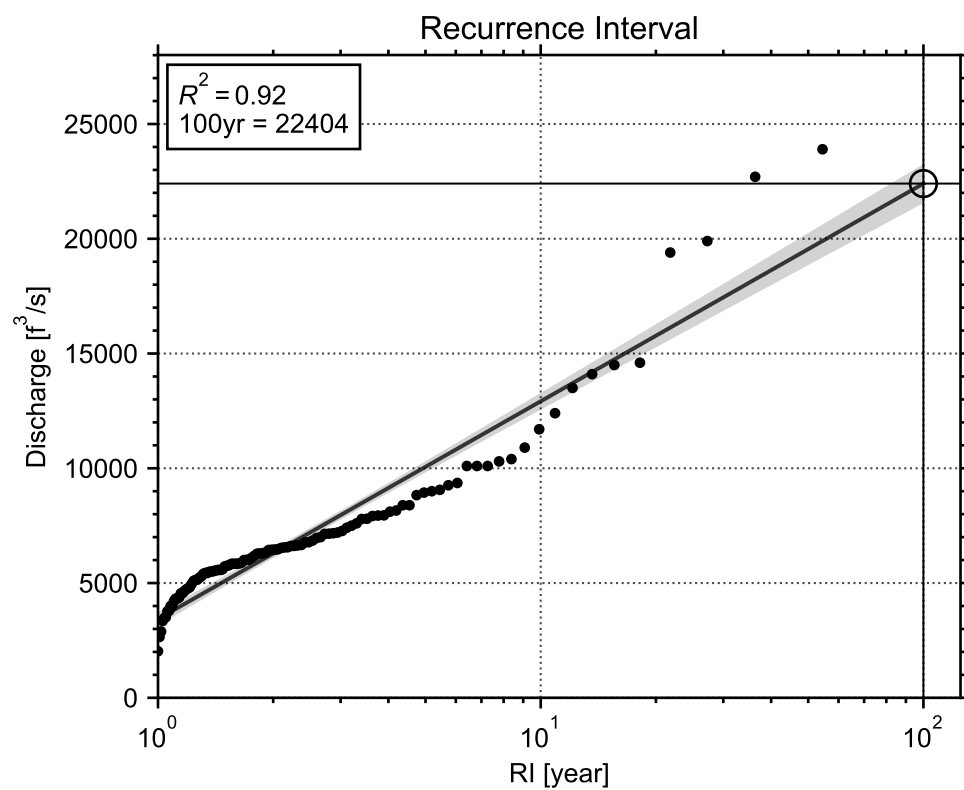
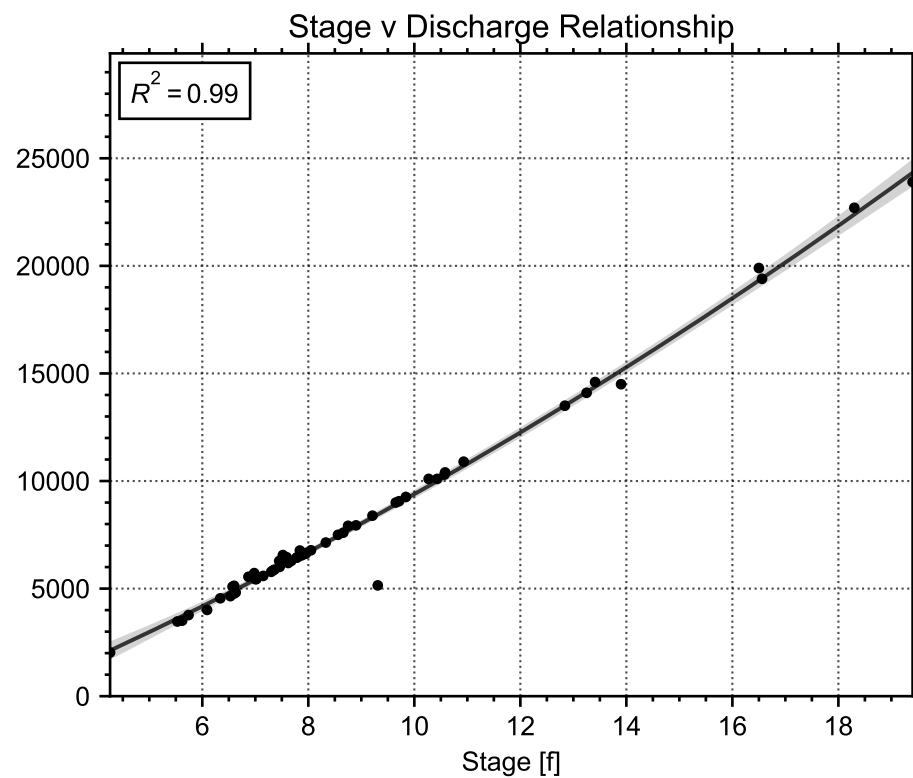
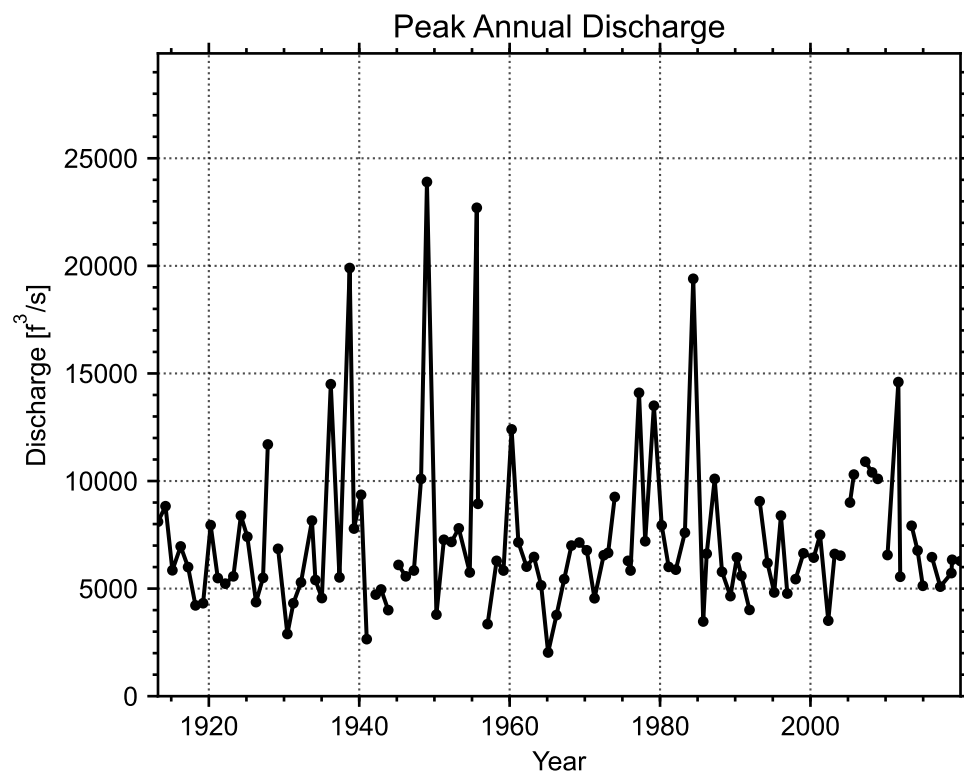
LucasSawade: USGS 06817500 Nodaway River near Burlington Junction, MO



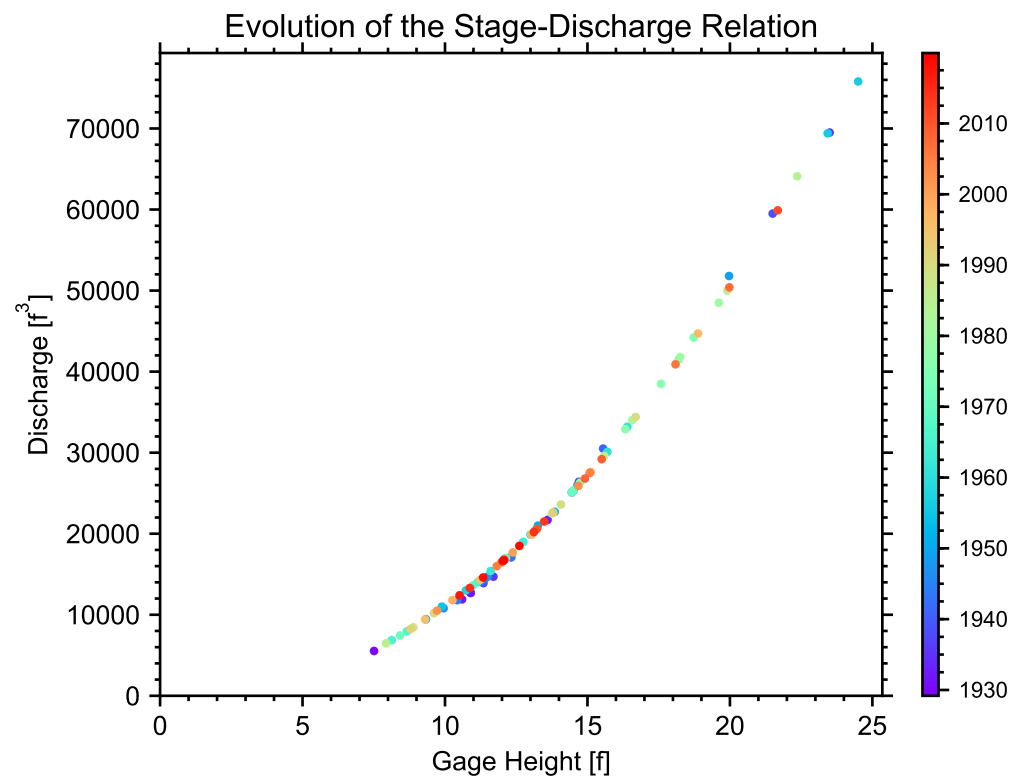
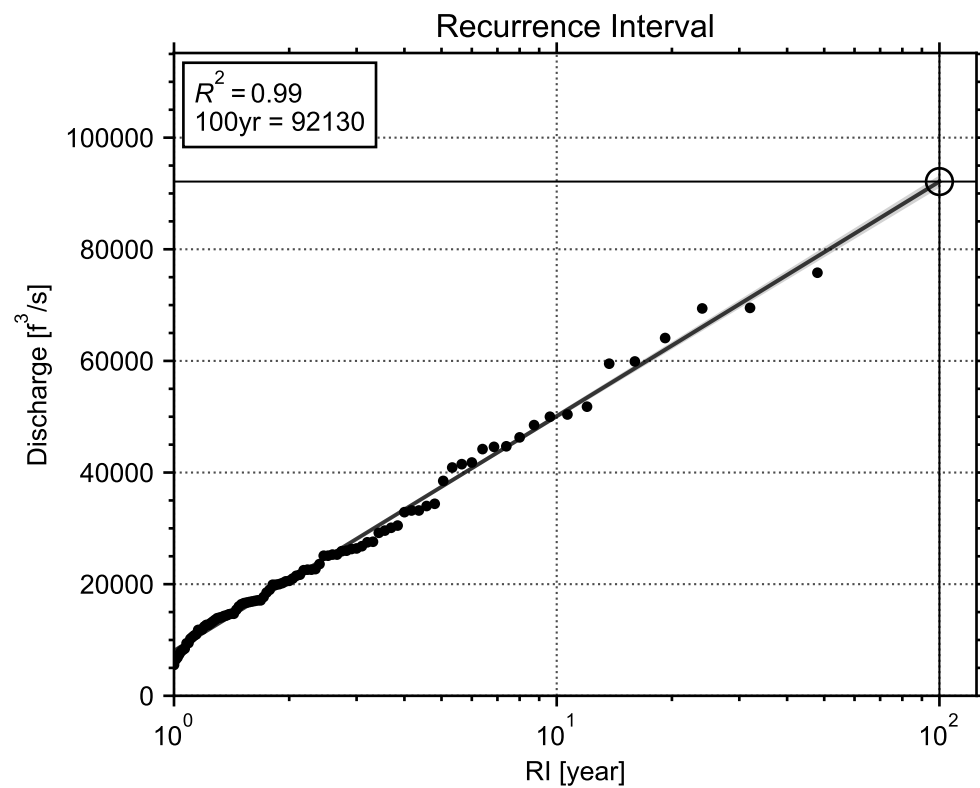
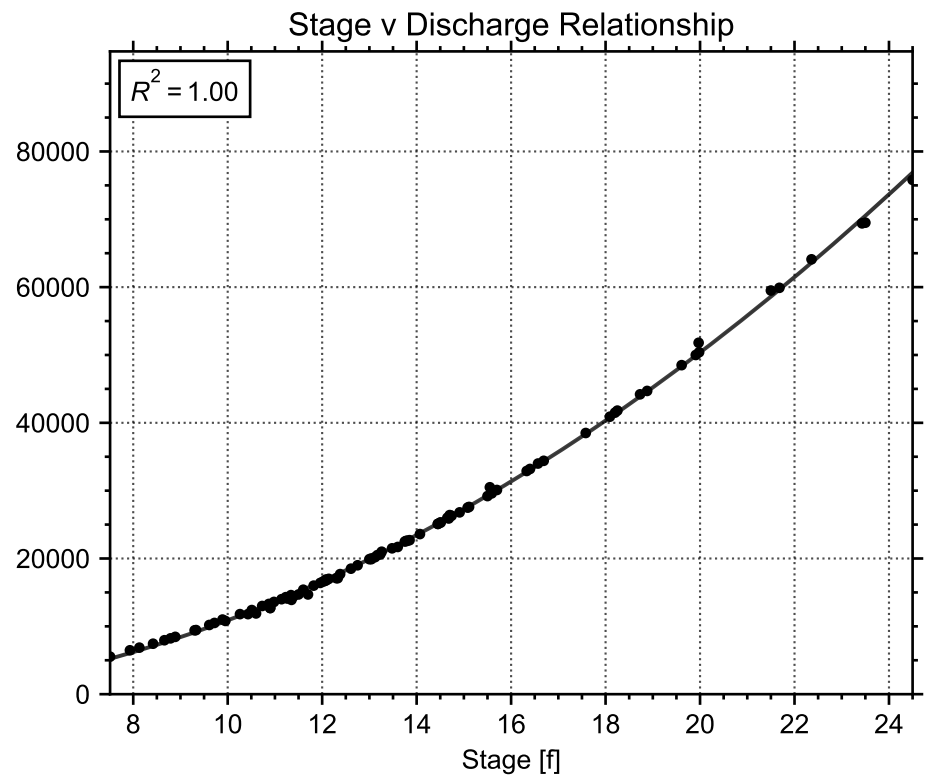
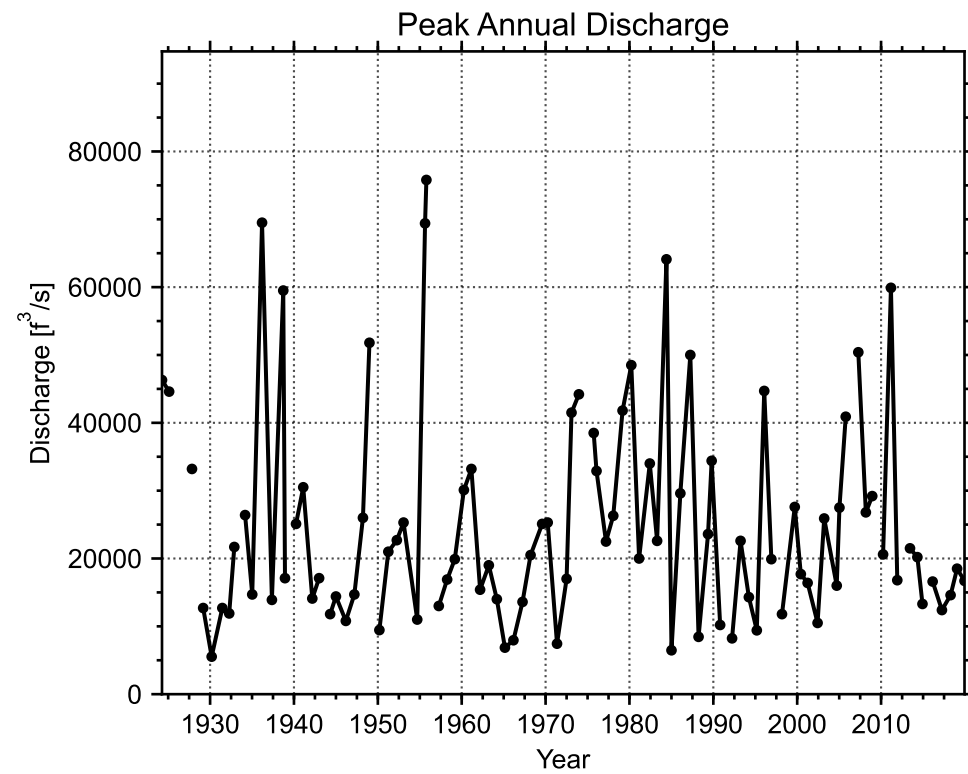
MatthewButler: USGS 04127997 STURGEON RIVER AT WOLVERINE, MI



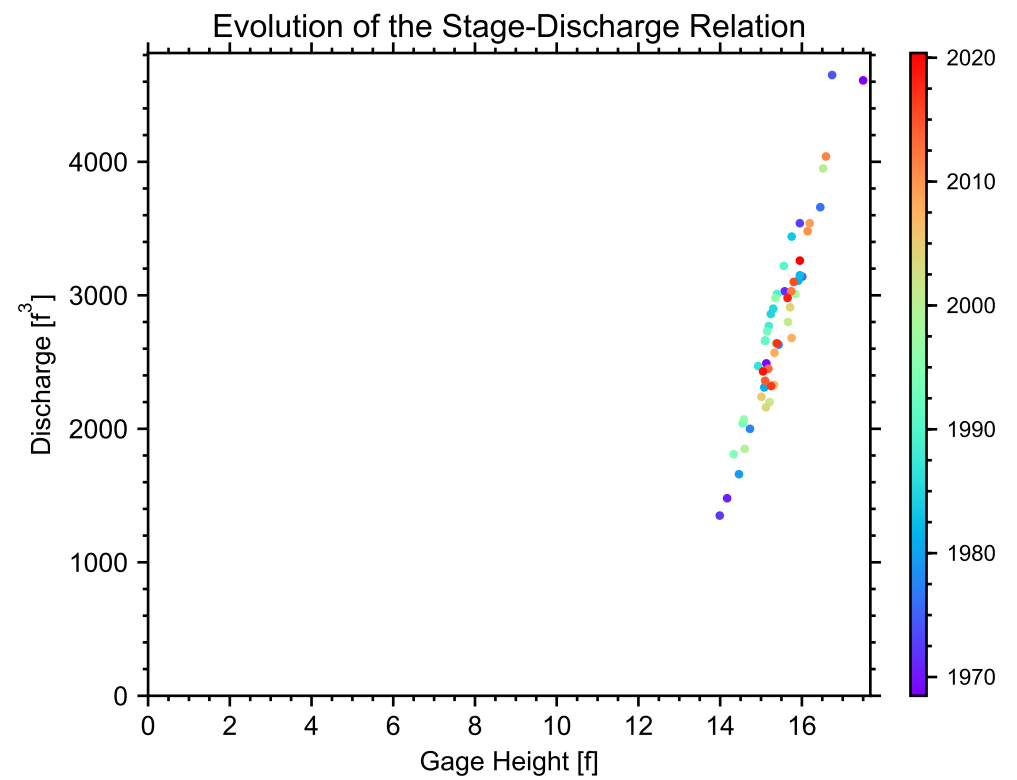
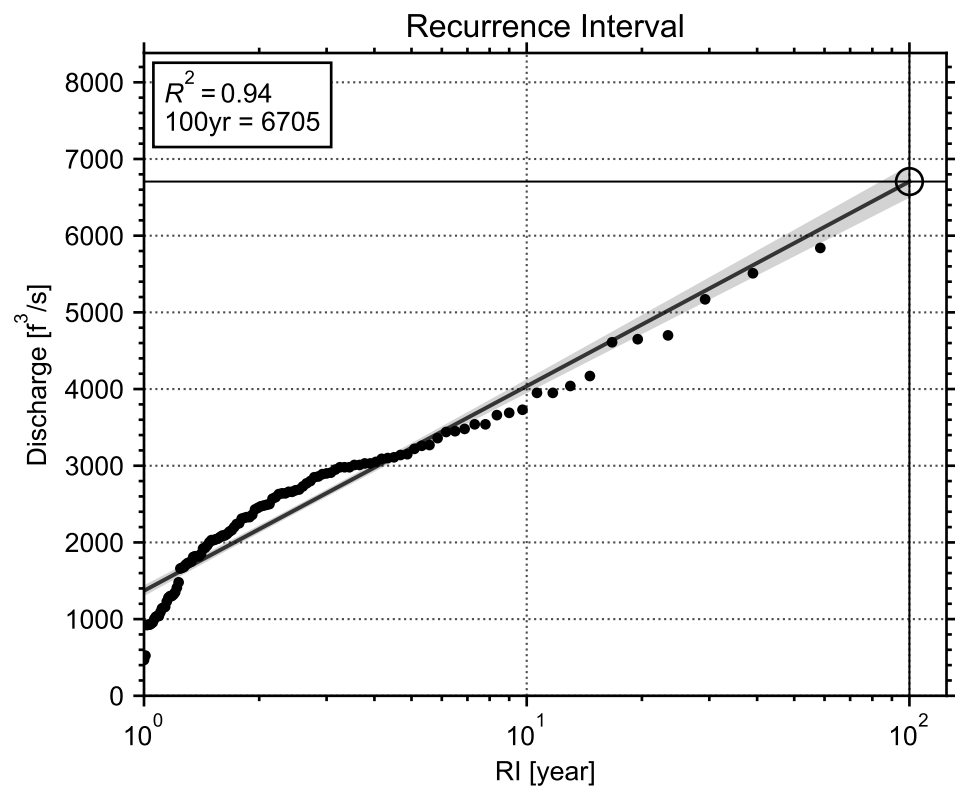
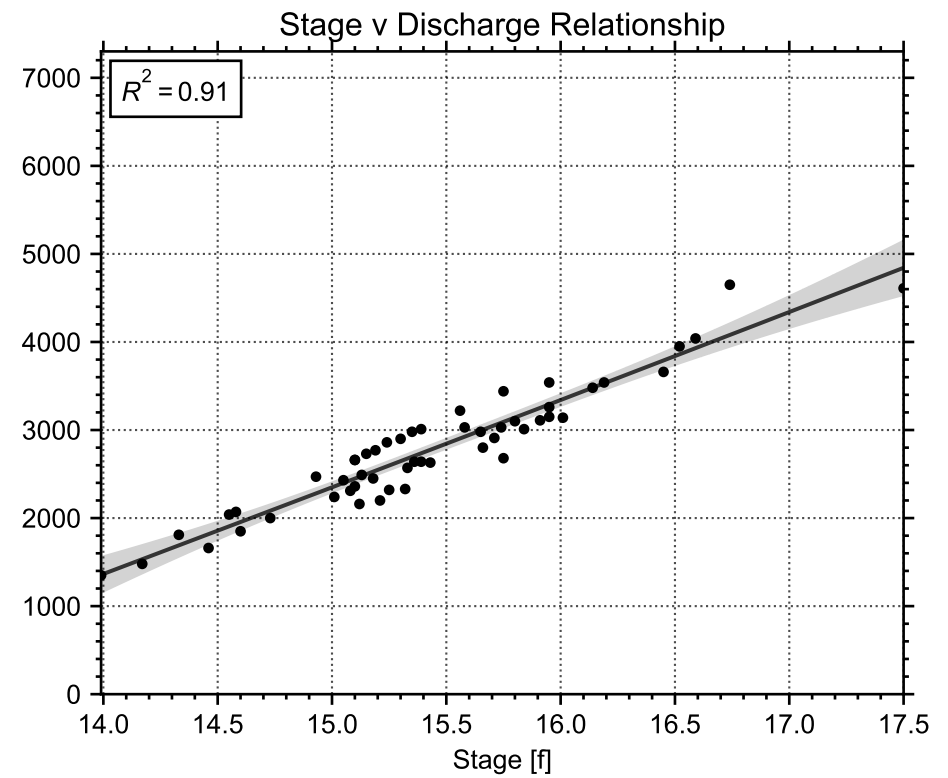
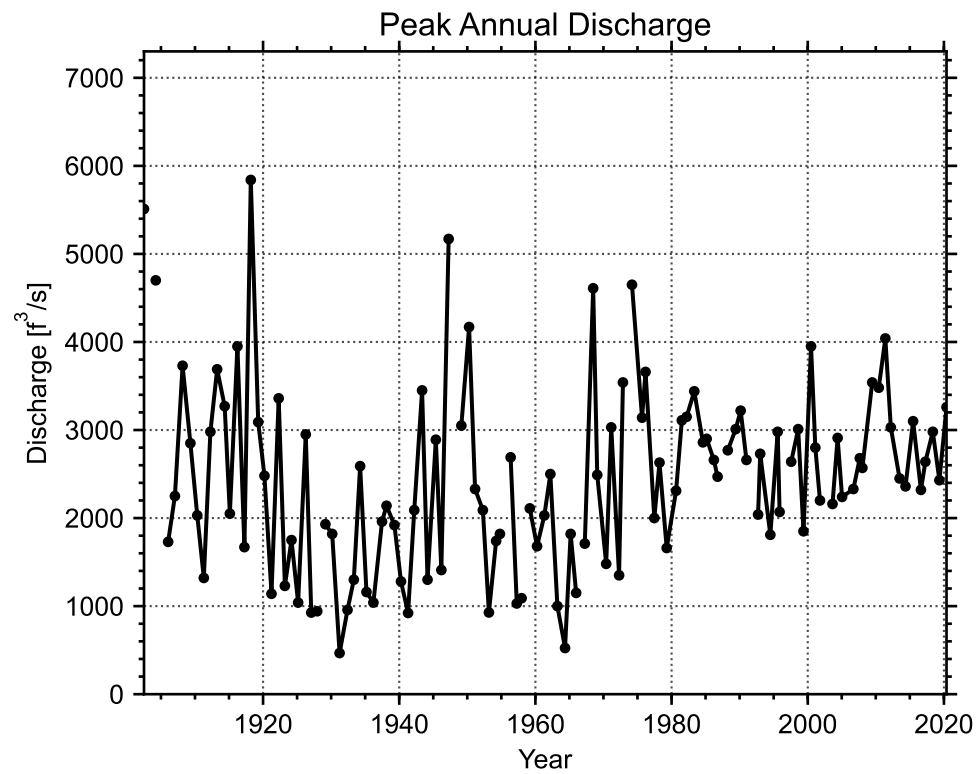
WilliamCarpenter: USGS 01199000 HOUSATONIC RIVER AT FALLS VILLAGE, CT



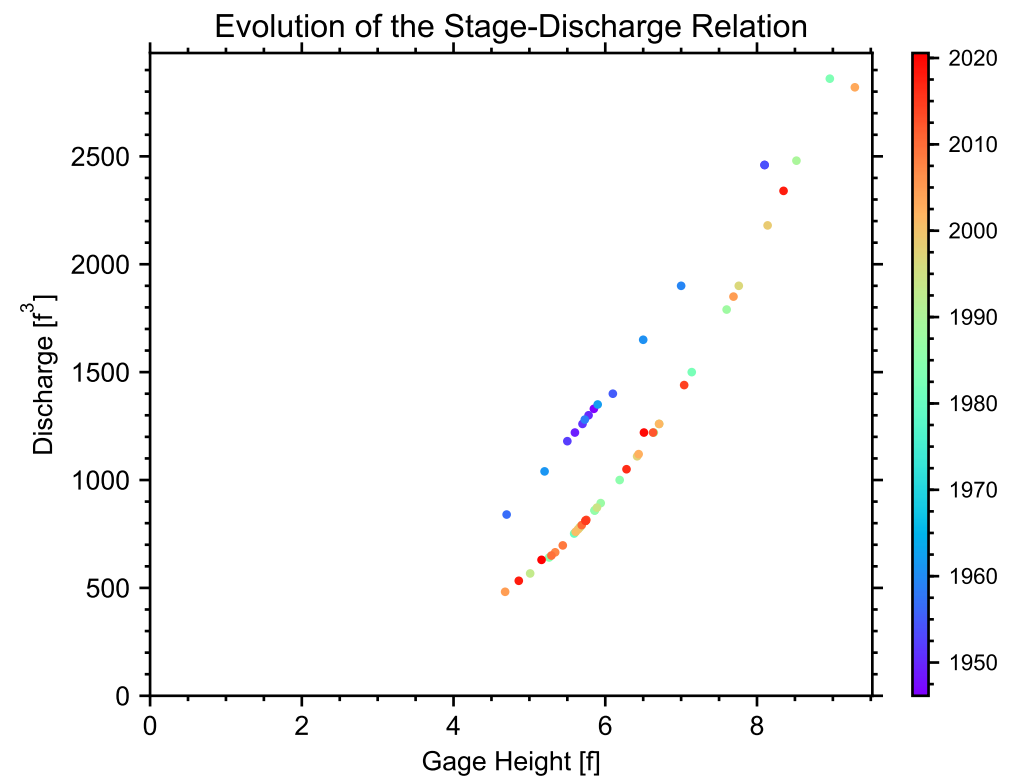
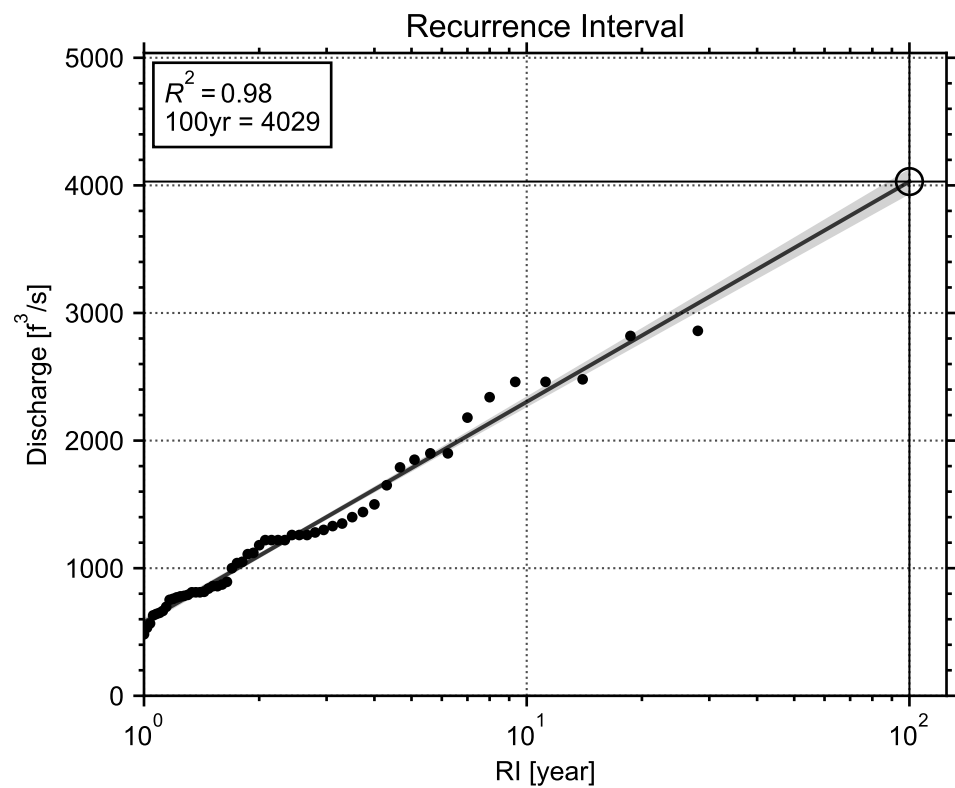
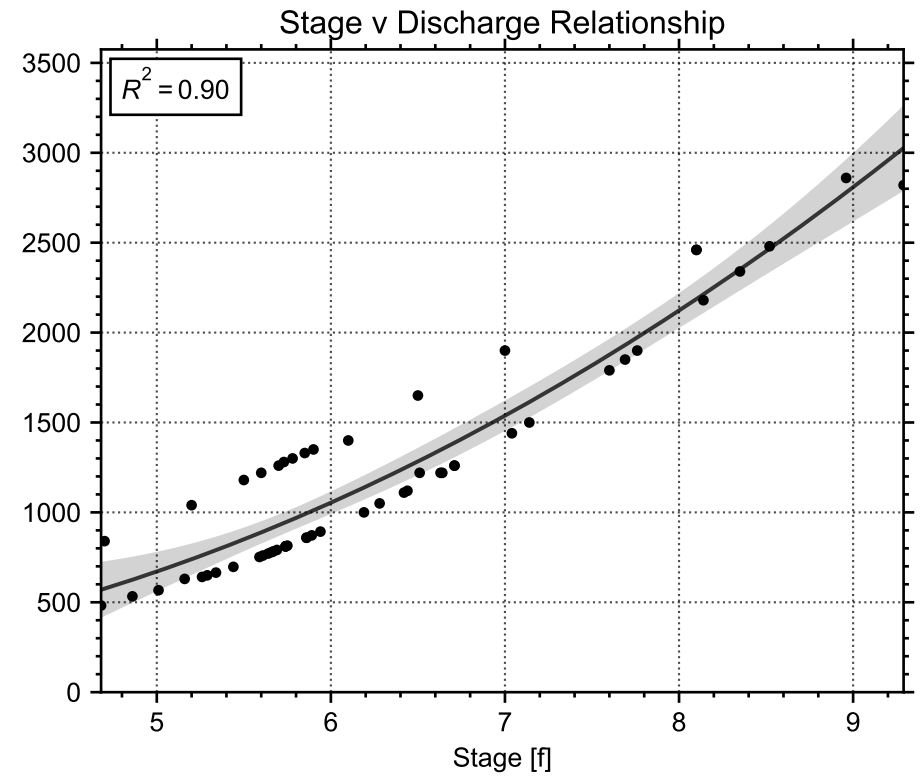
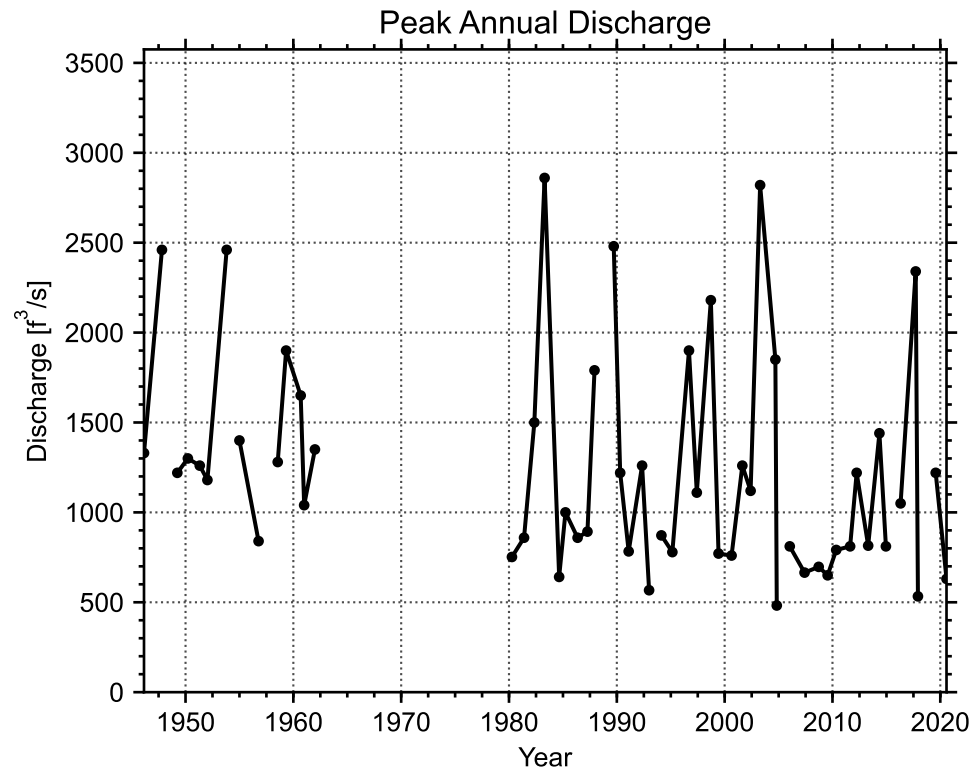
KailaCarroll: USGS 01205500 HOUSATONIC RIVER AT STEVENSON, CT



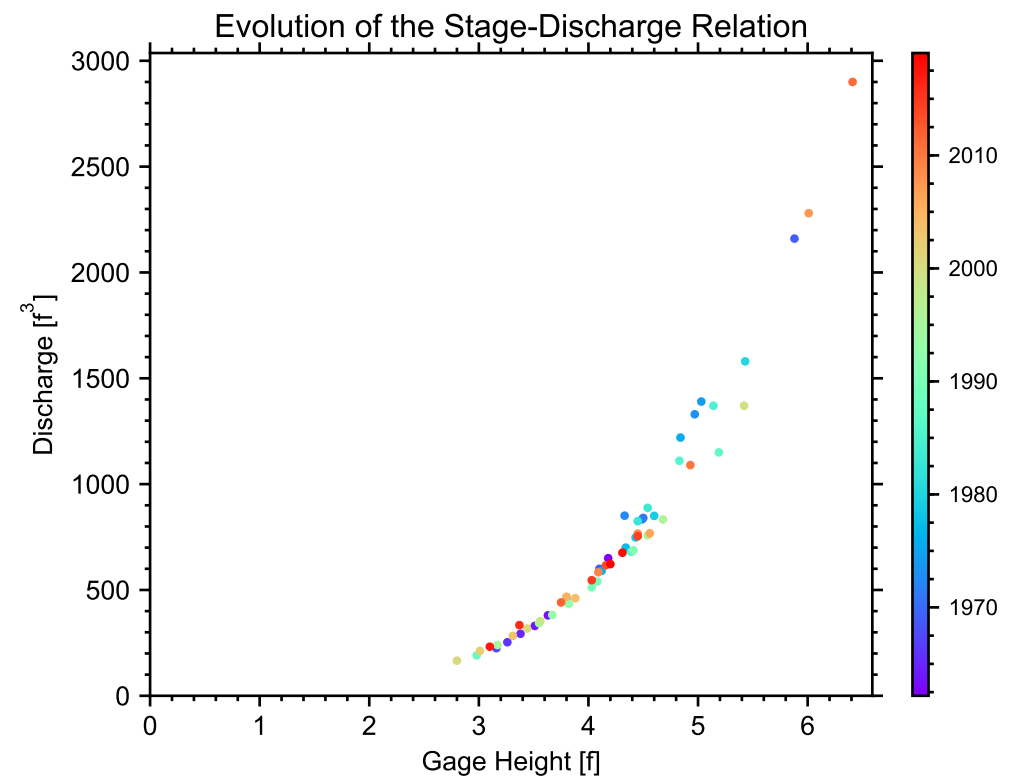
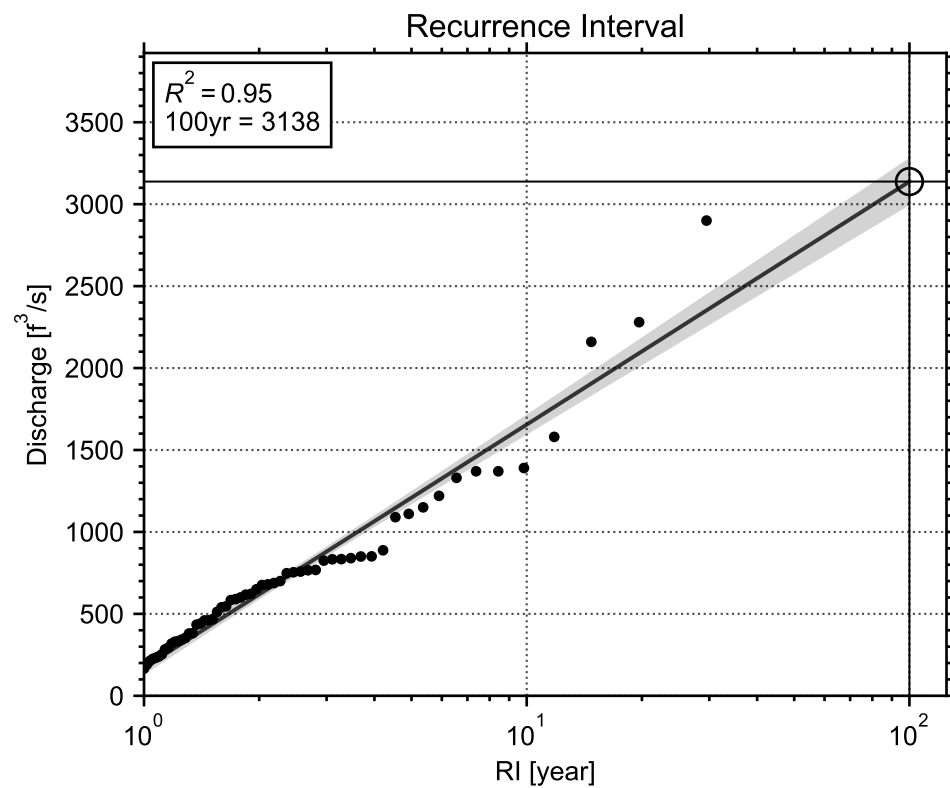
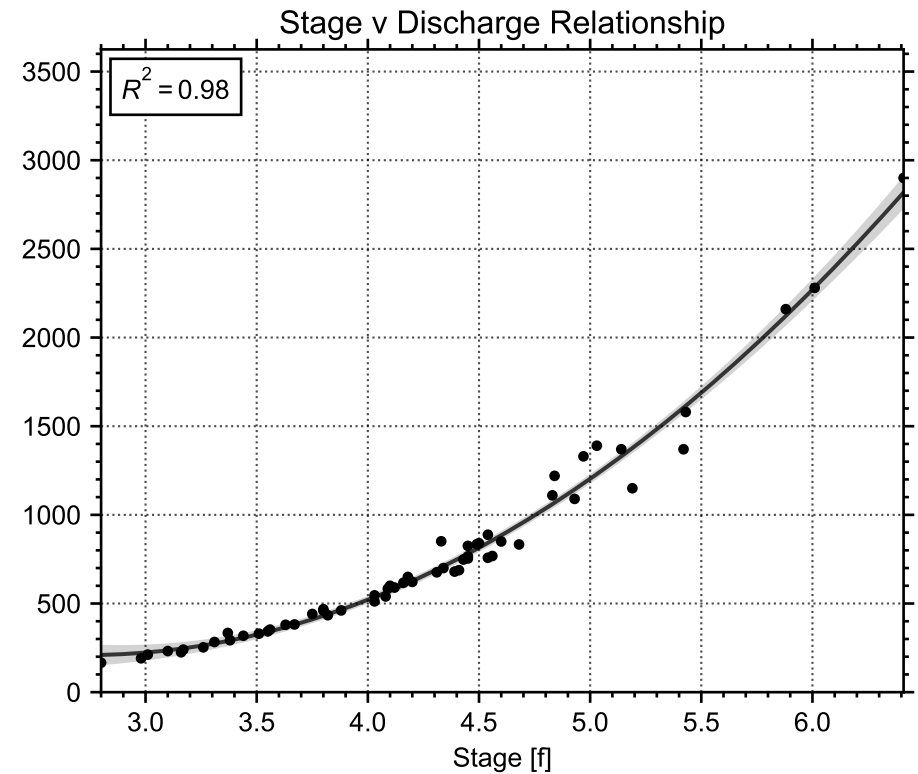
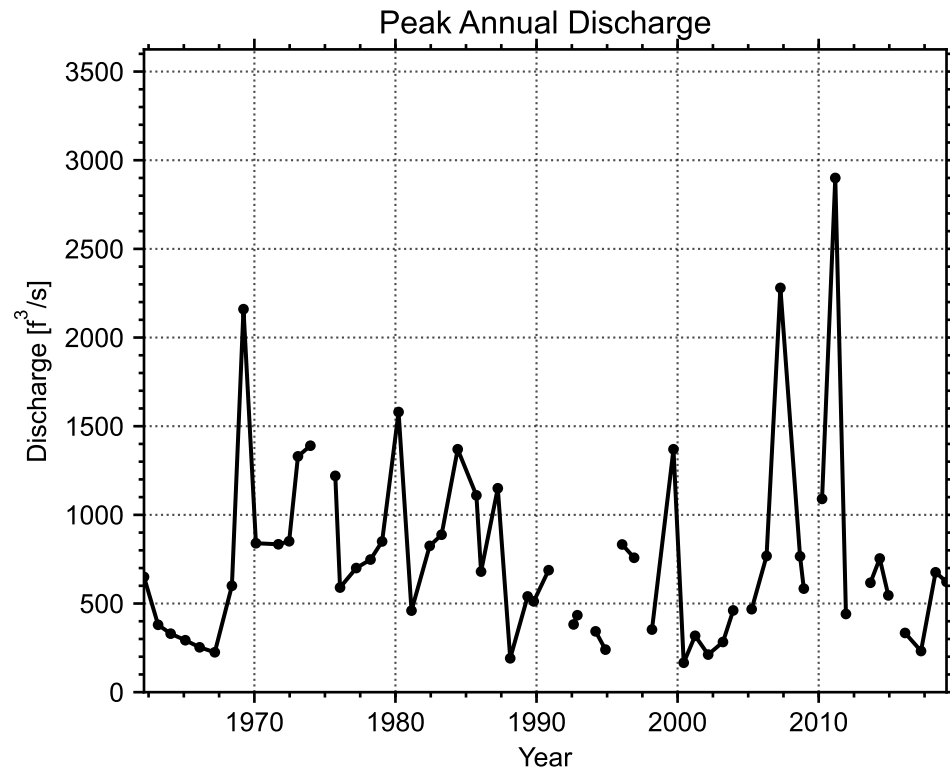
ShannonChaffers: USGS 04174500 HURON RIVER AT ANN ARBOR, MI



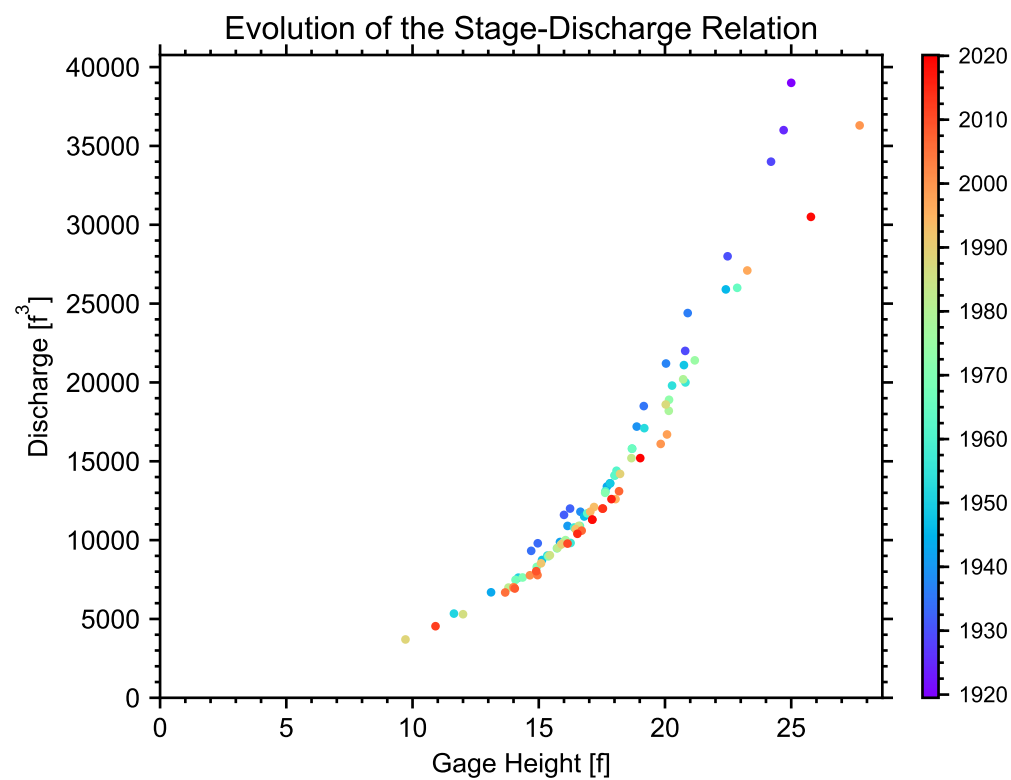
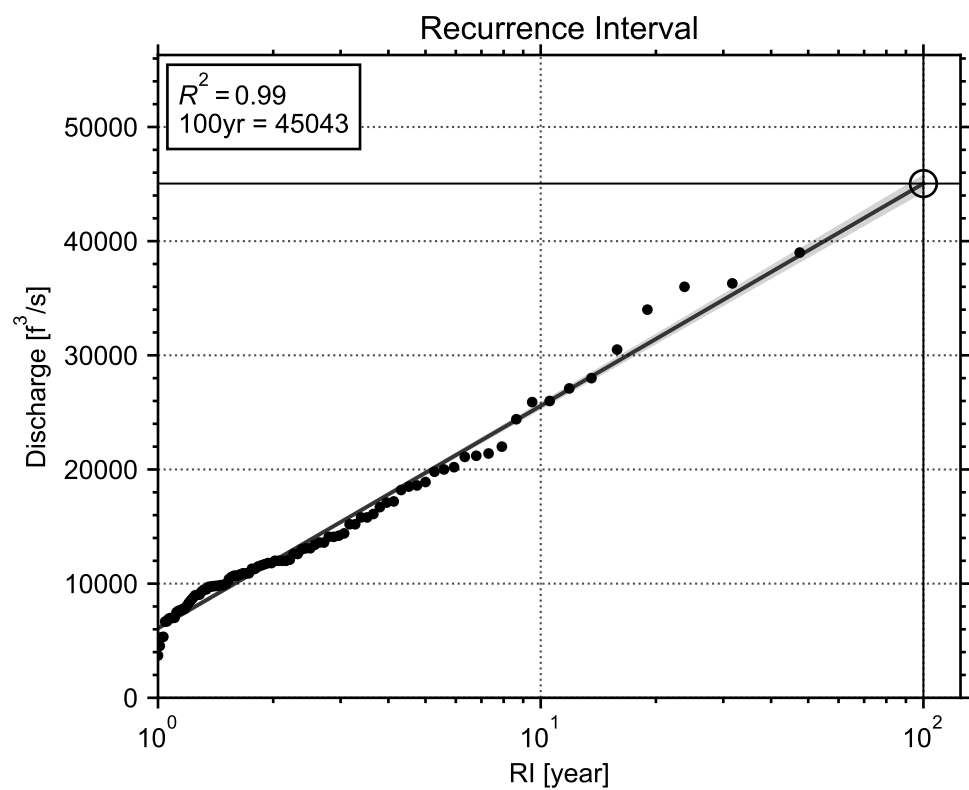
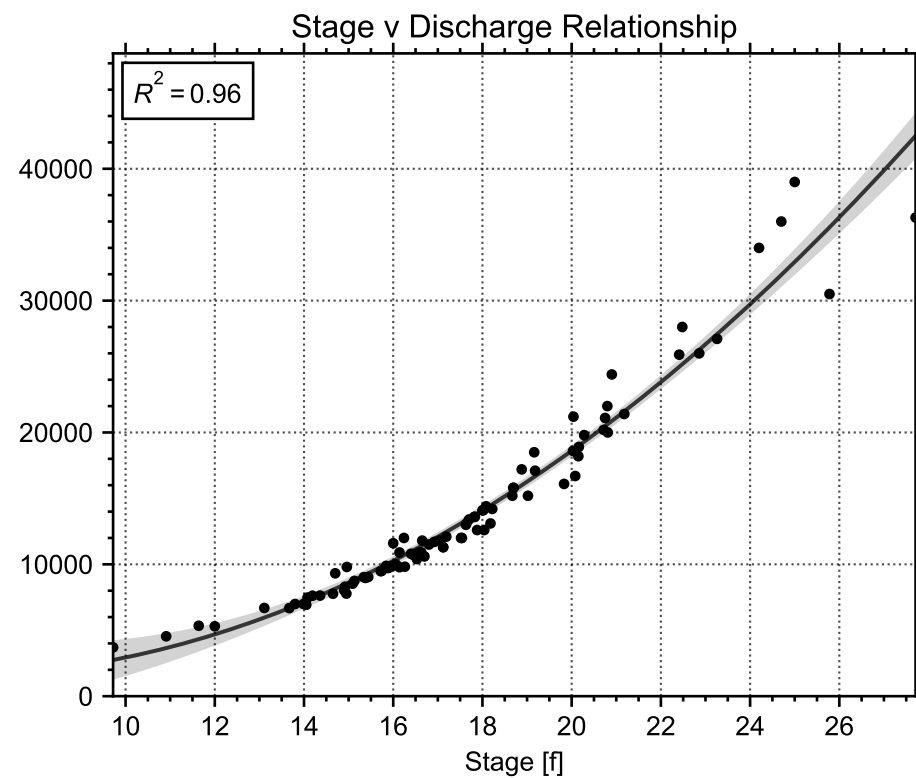
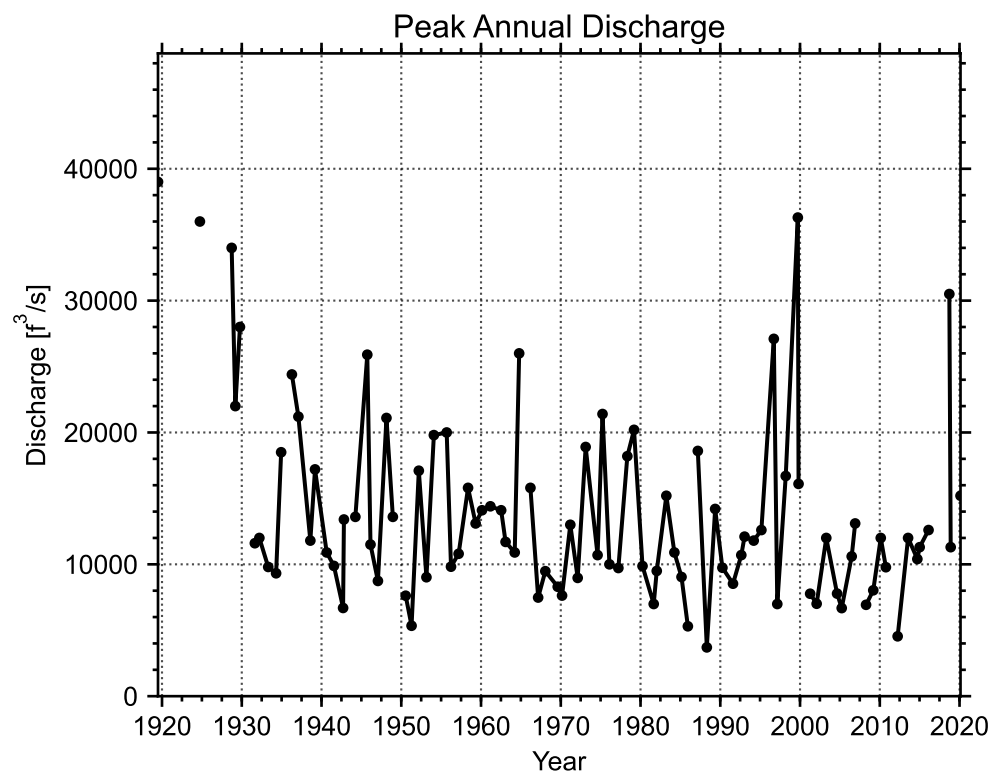
SophiaDuchateau: USGS 50075000 RIO ICACOS NR NAGUABO, PR



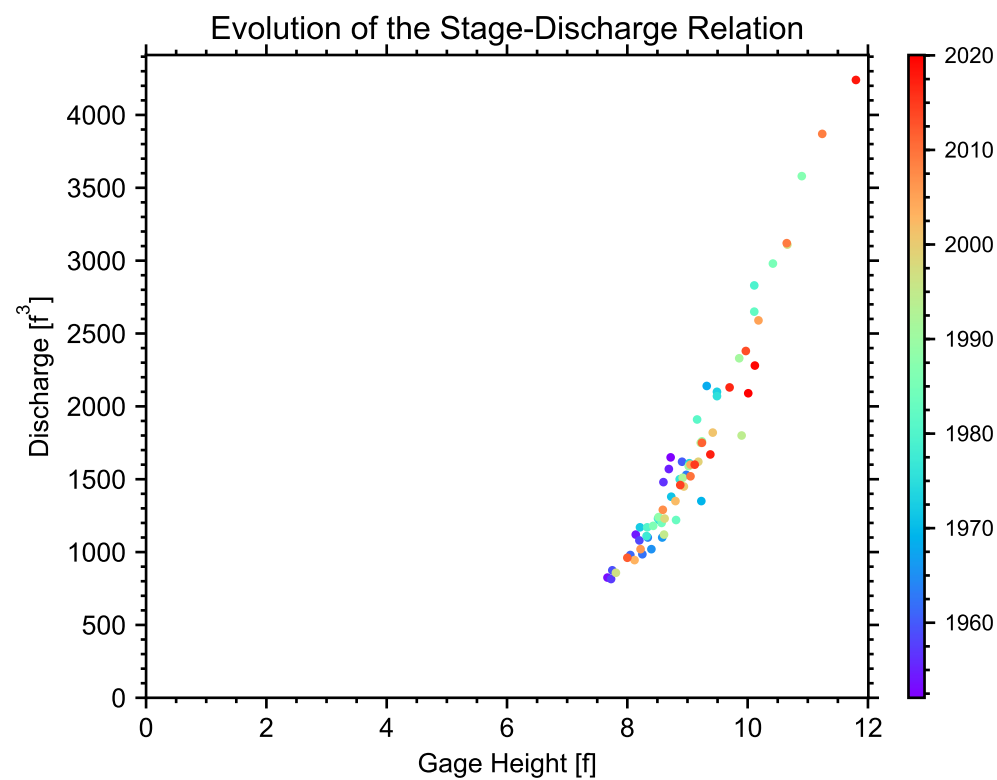
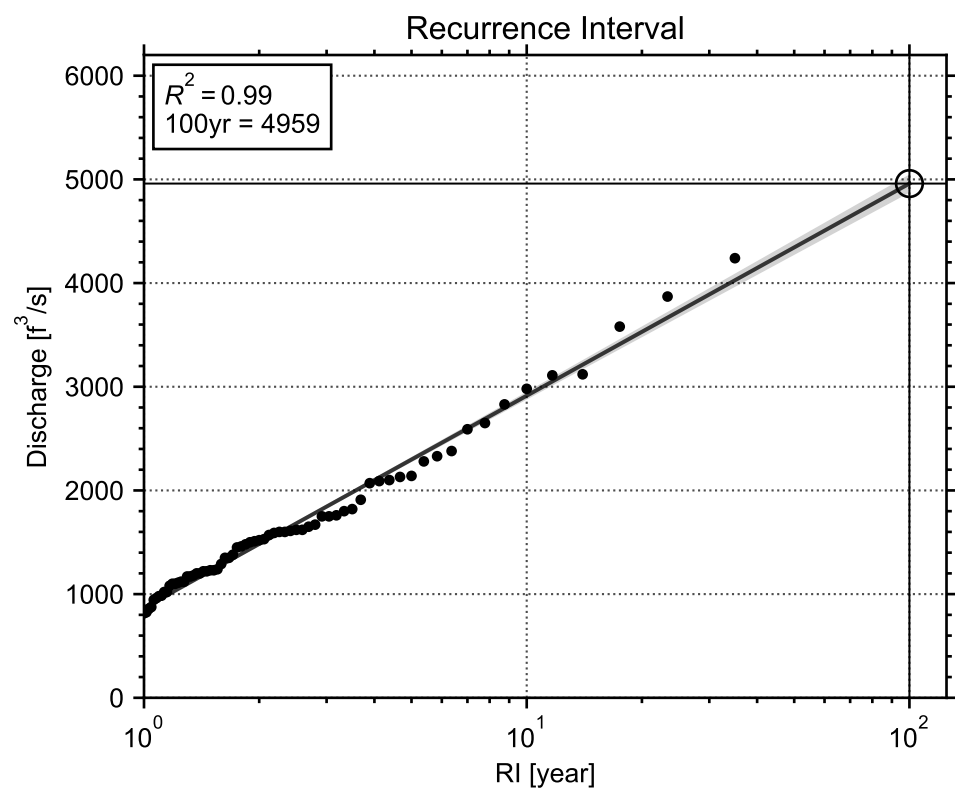
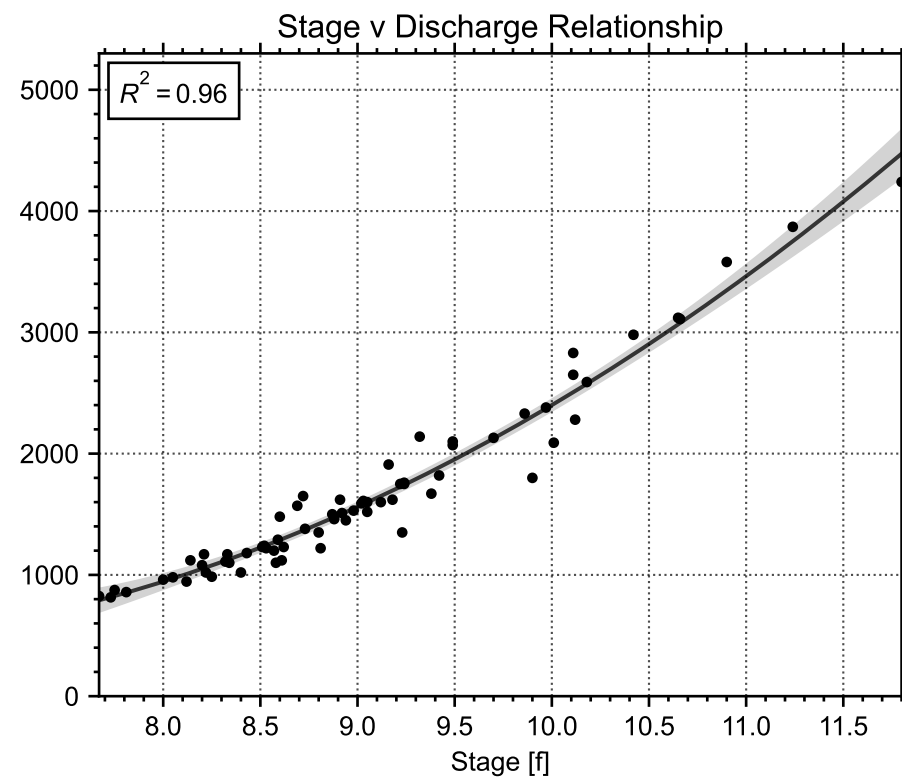
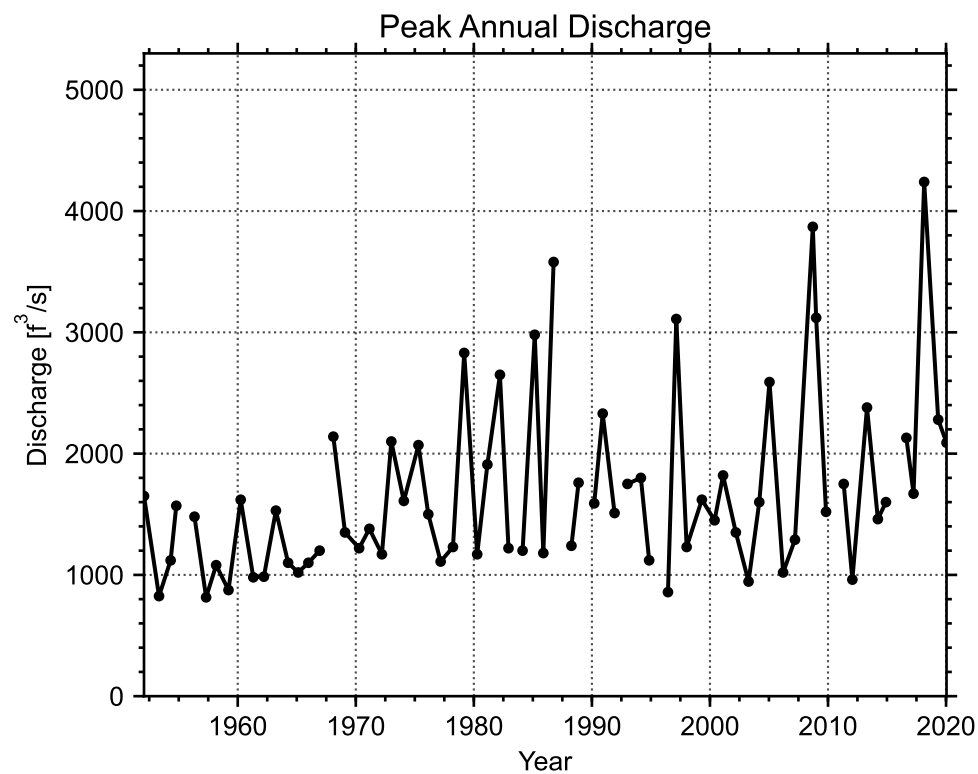
MichaelFolding: USGS 01208990 SAUGATUCK RIVER NEAR REDDING, CT



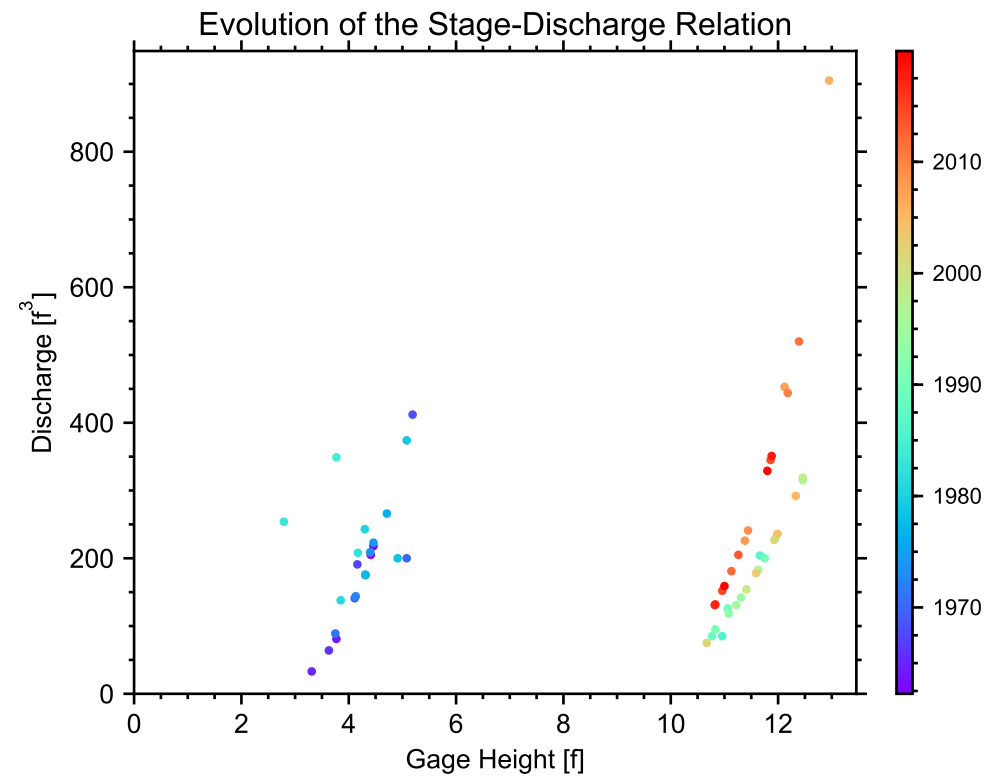
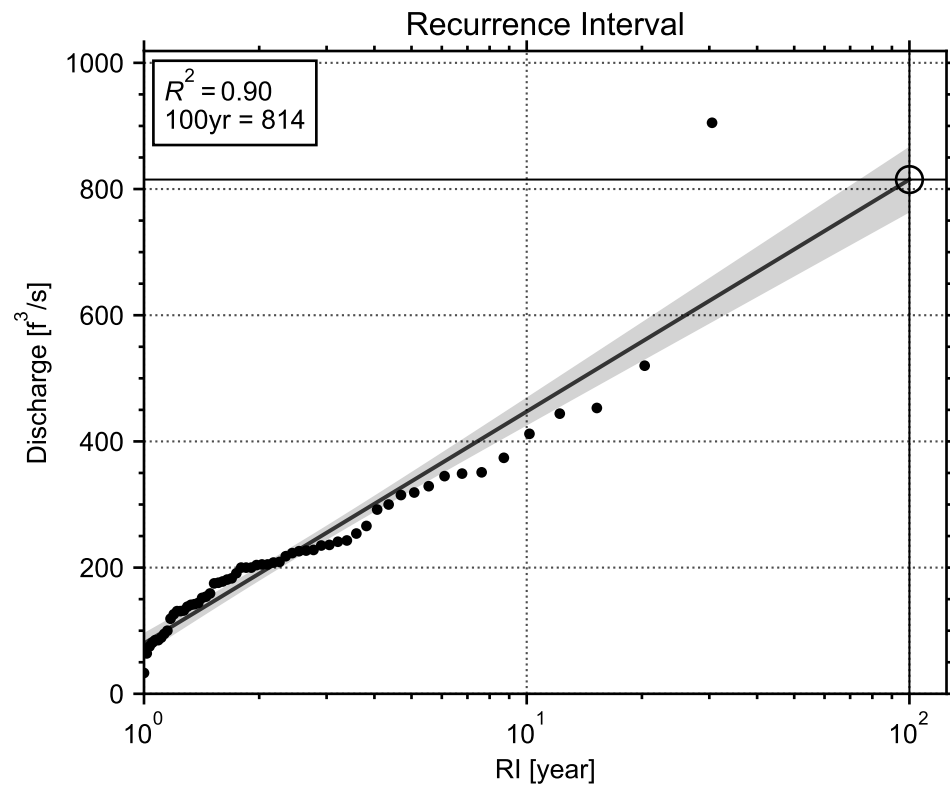
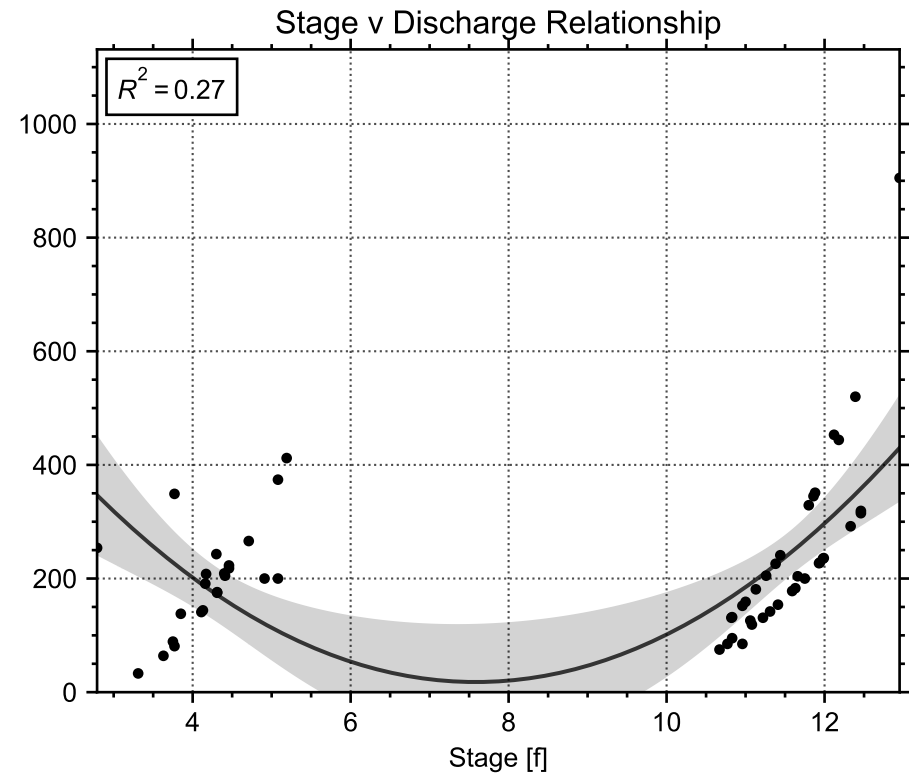
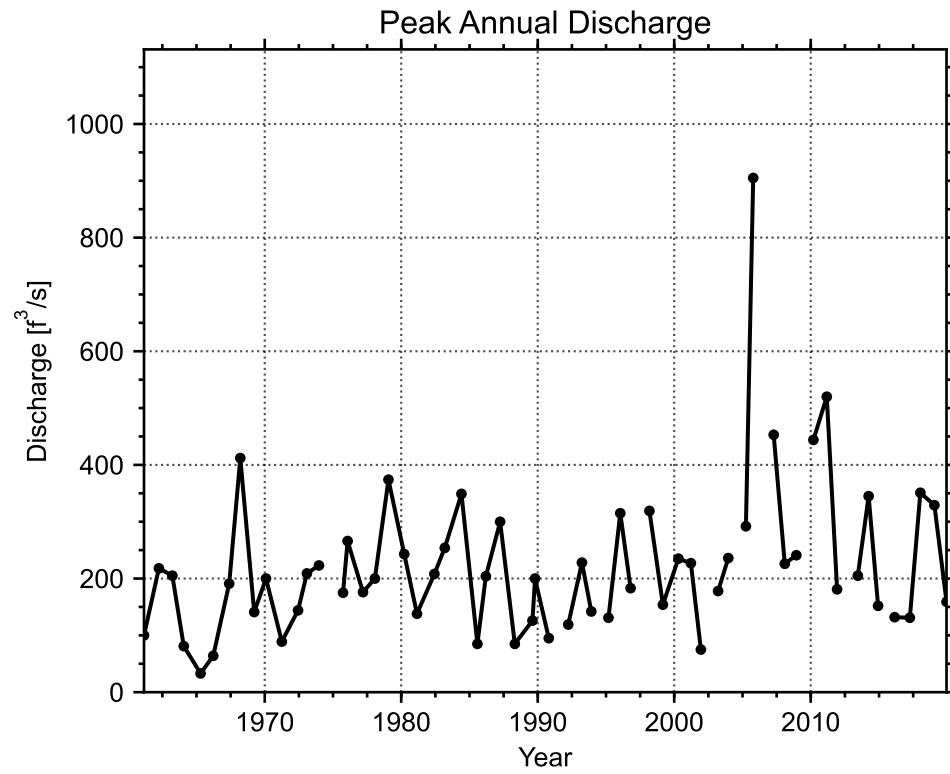
LaurenHuff: USGS 02089500 NEUSE RIVER AT KINSTON, NC



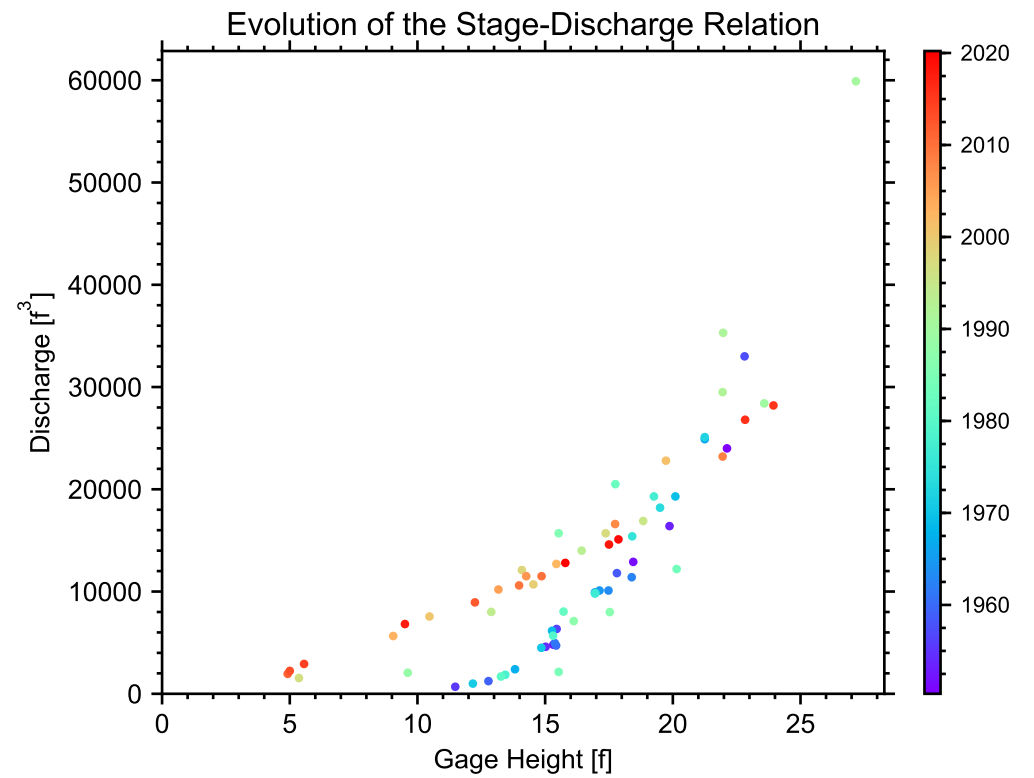
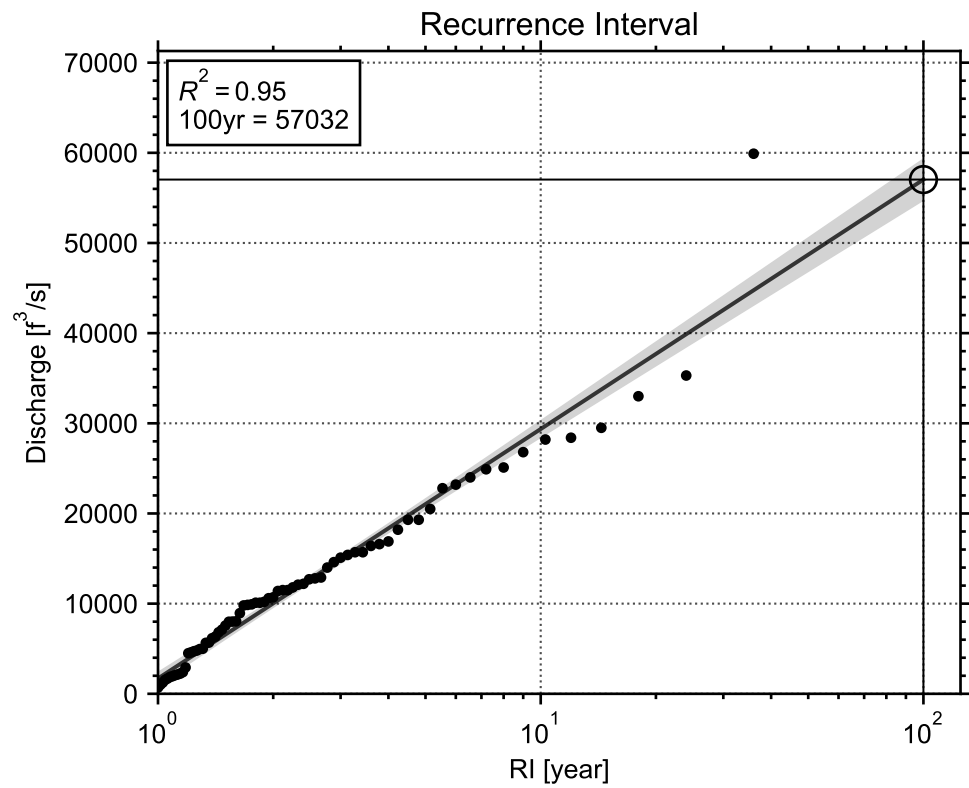
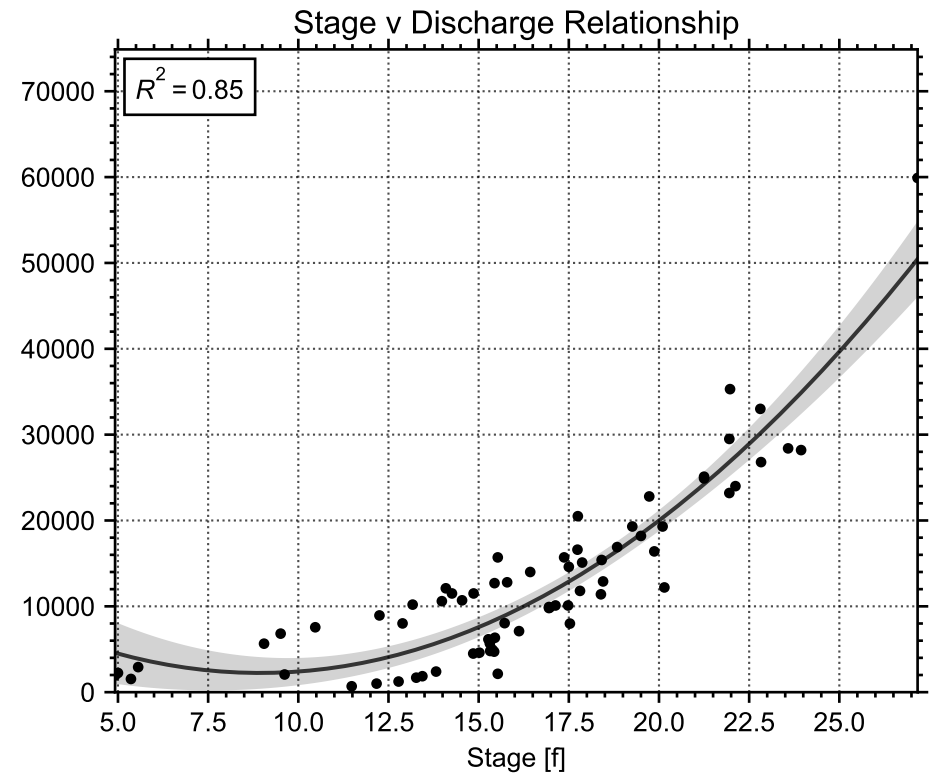
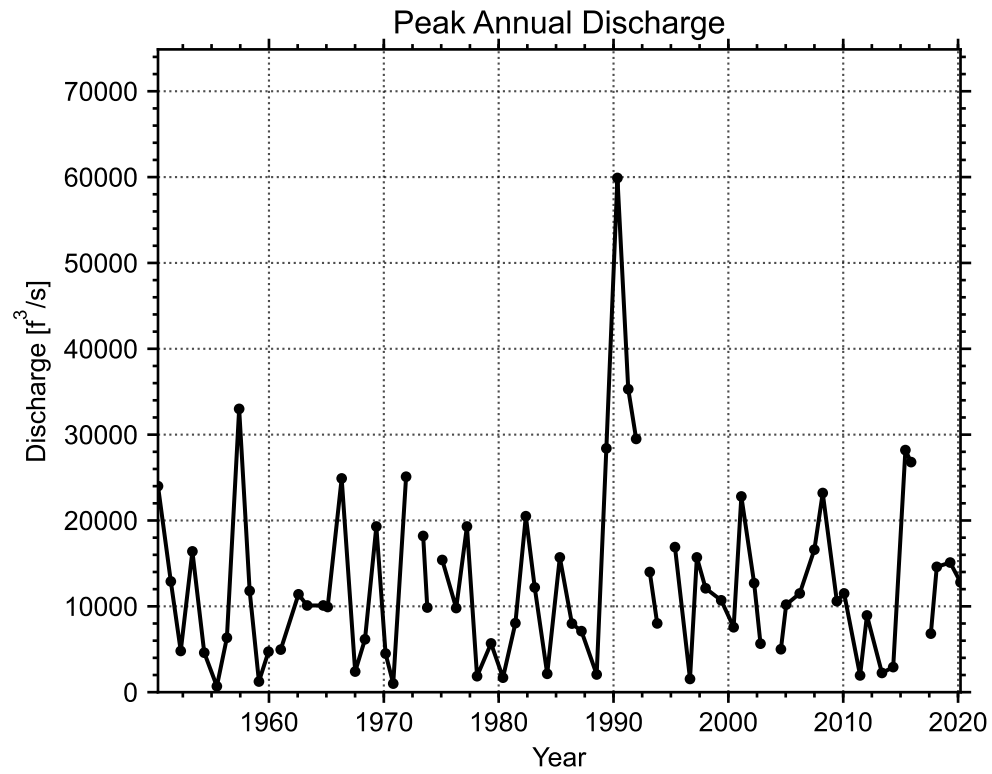
CarenJu: USGS 04102500 PAW PAW RIVER AT RIVERSIDE, MI



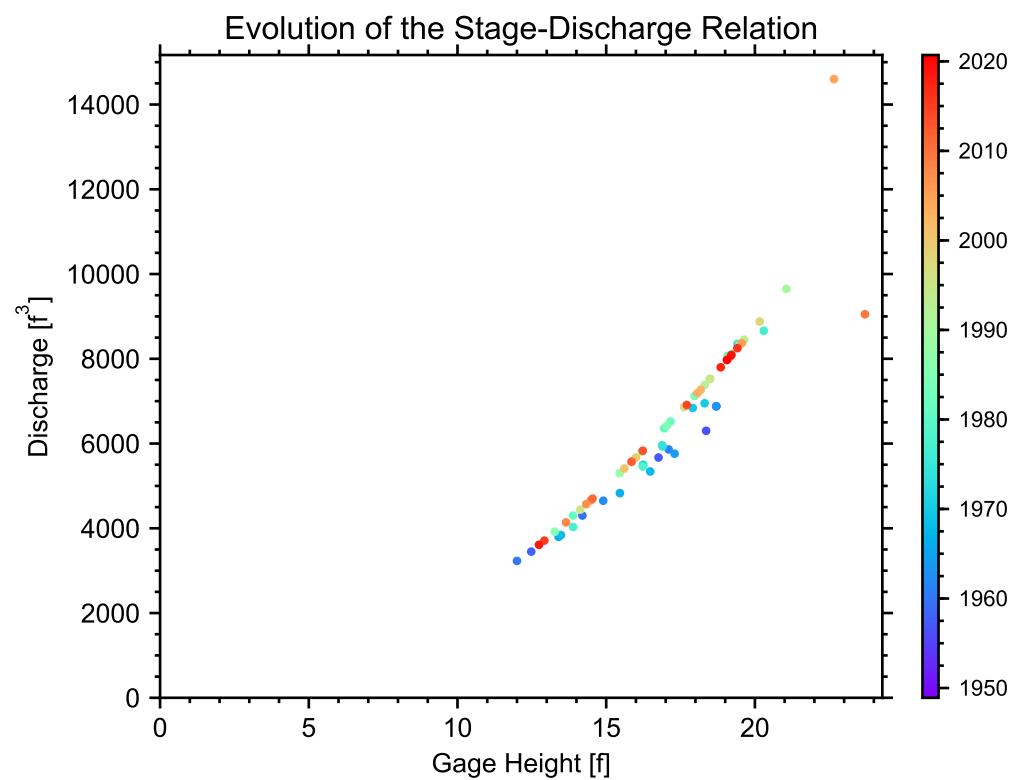
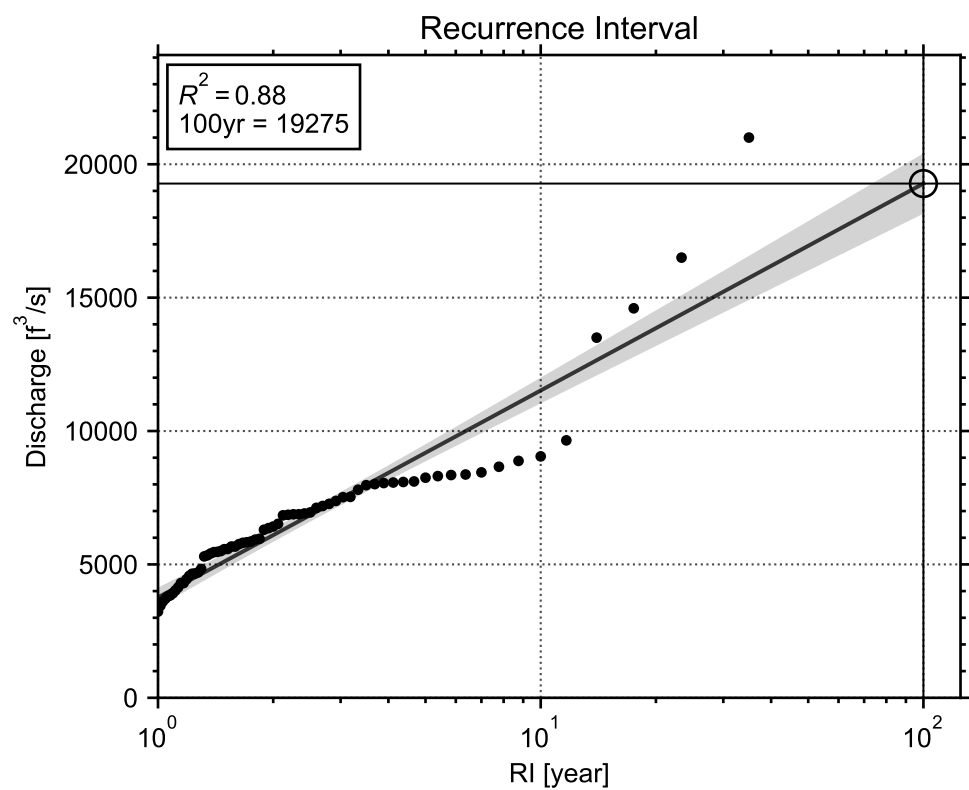
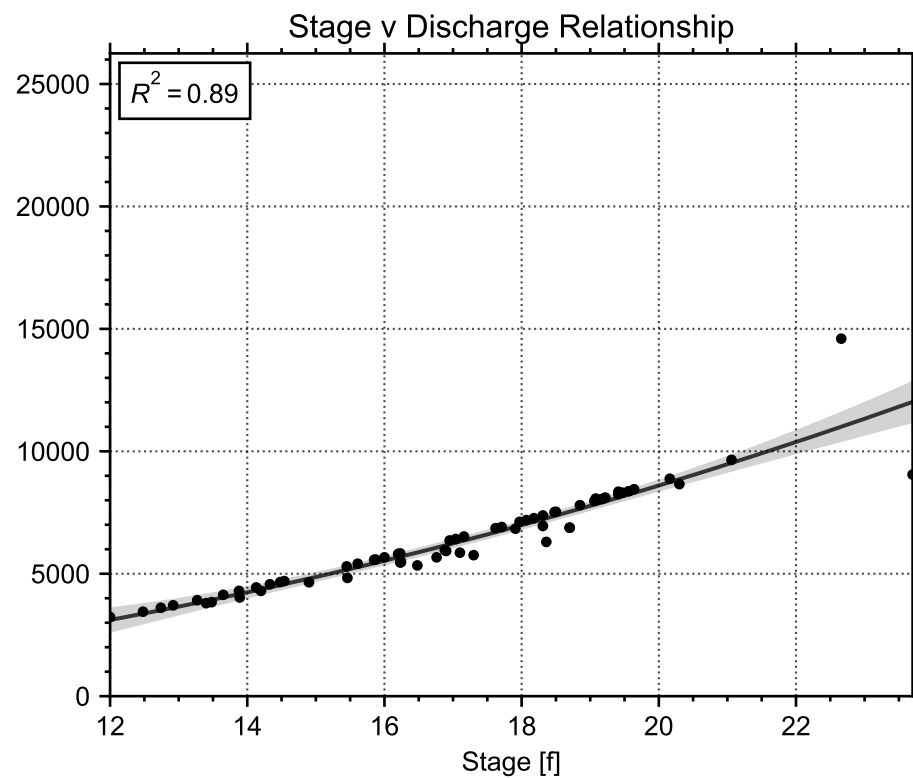
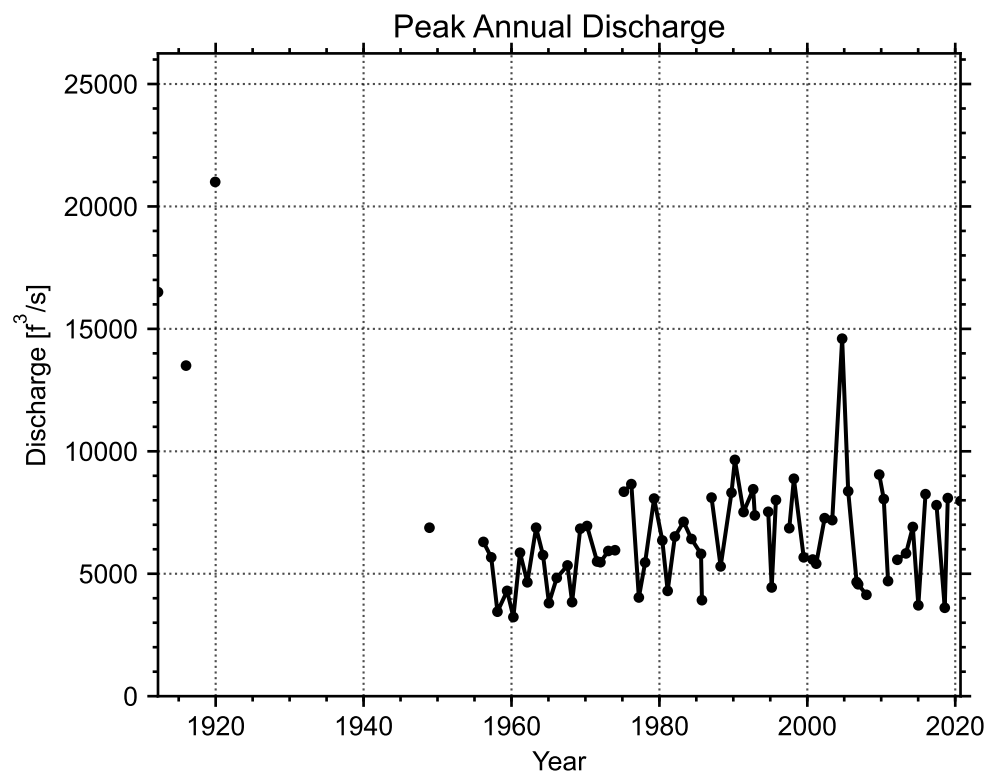
SarahKamanzi: USGS 01175670 SEVENMILE RIVER NEAR SPENCER, MA



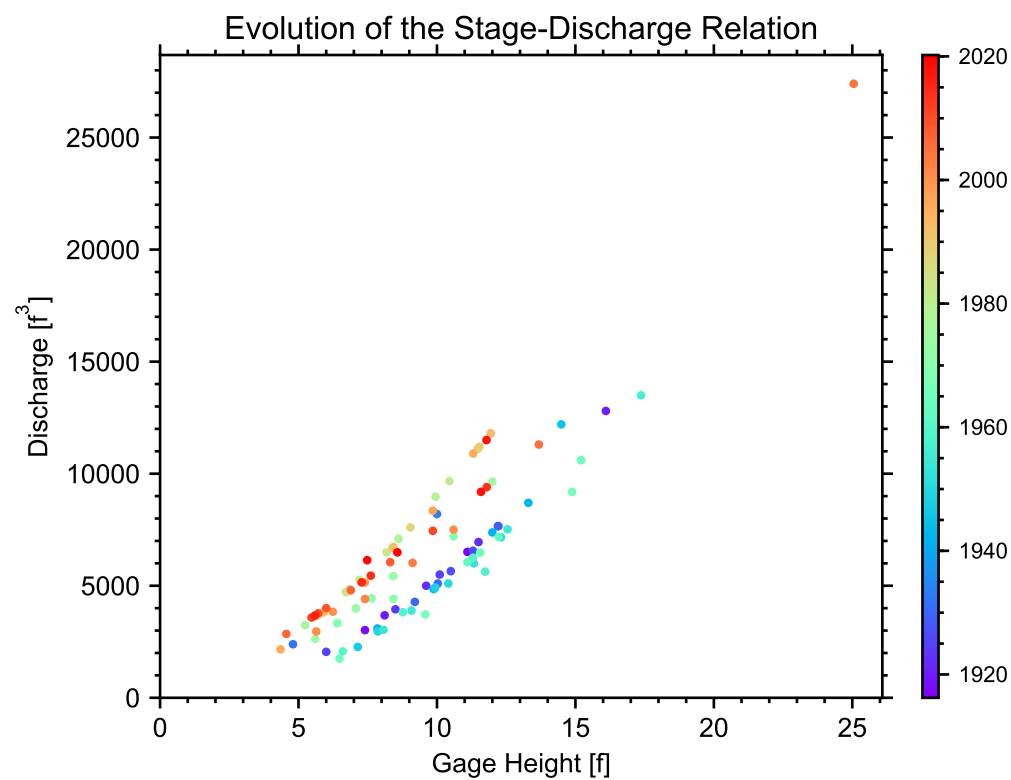
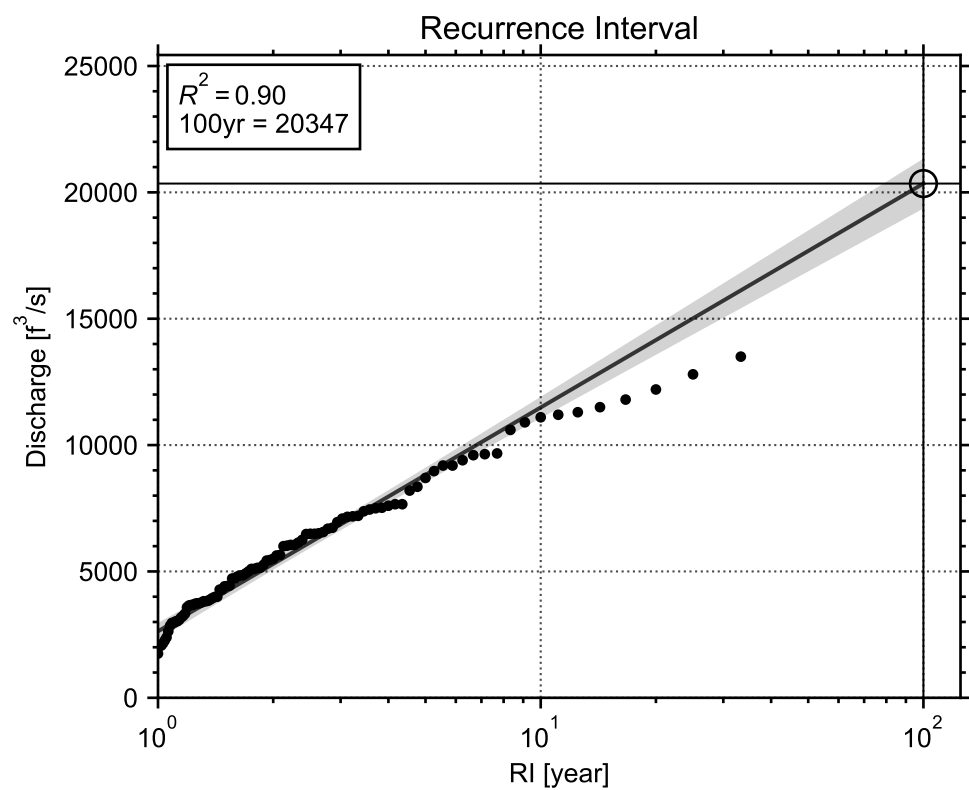
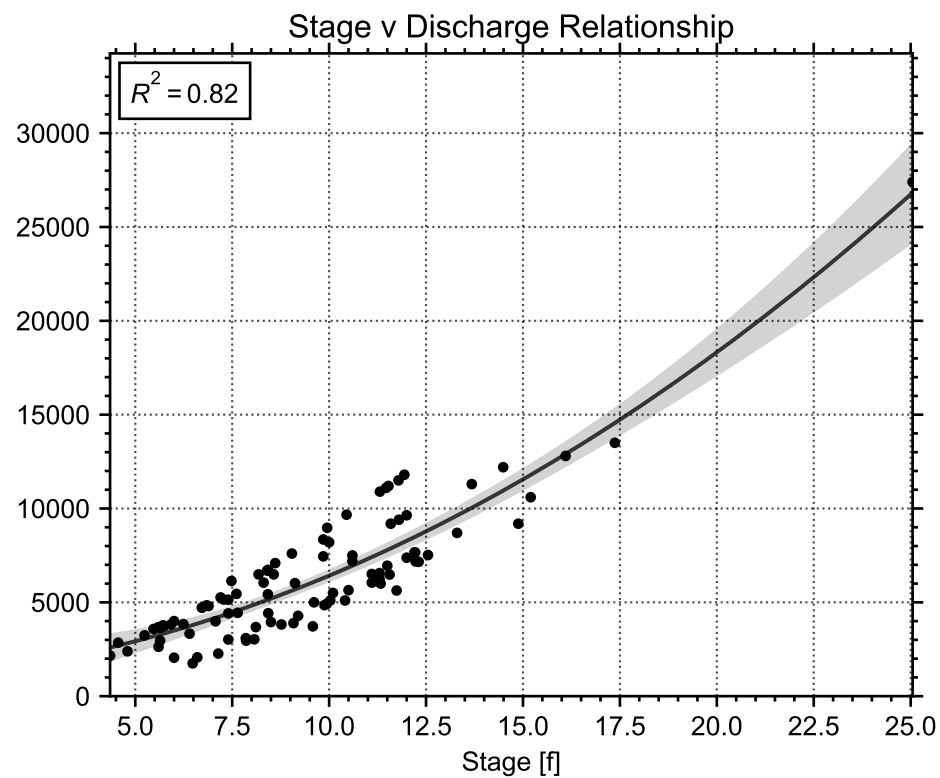
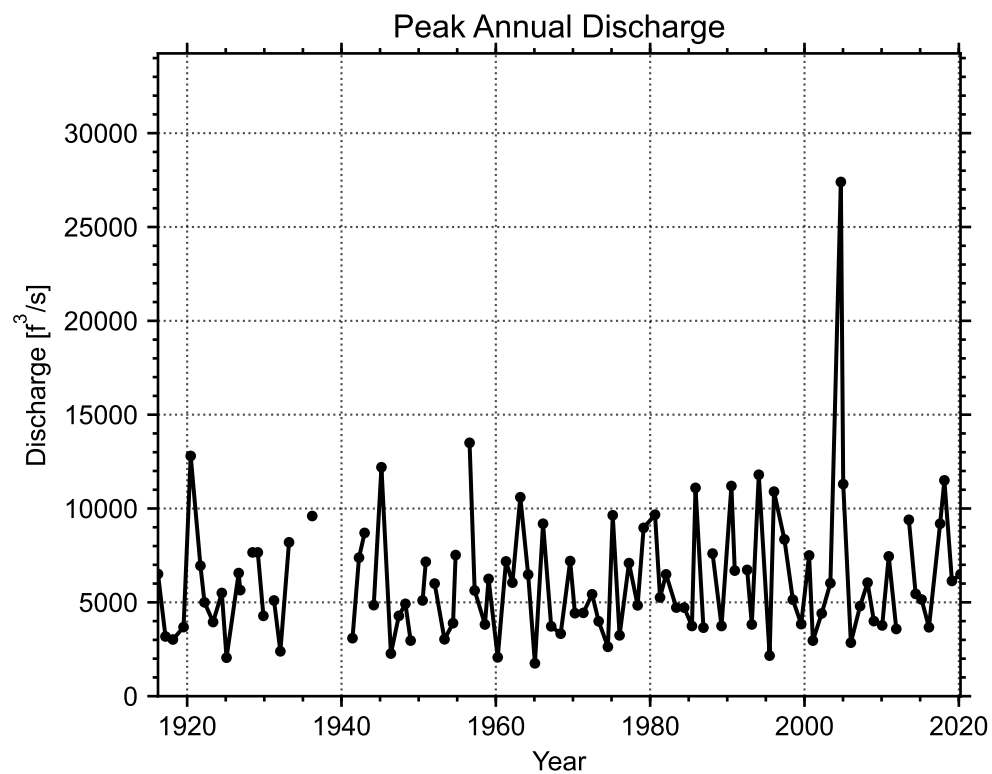
EliasMosby: USGS 08062000 E Fk Trinity Rv nr Crandall, TX



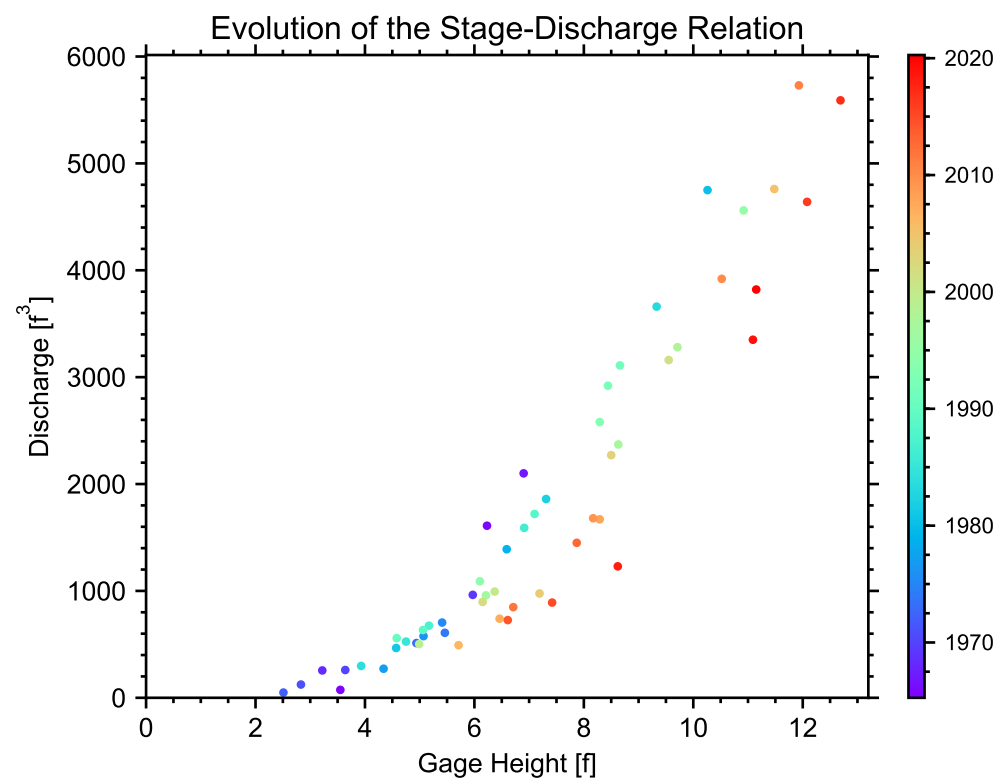
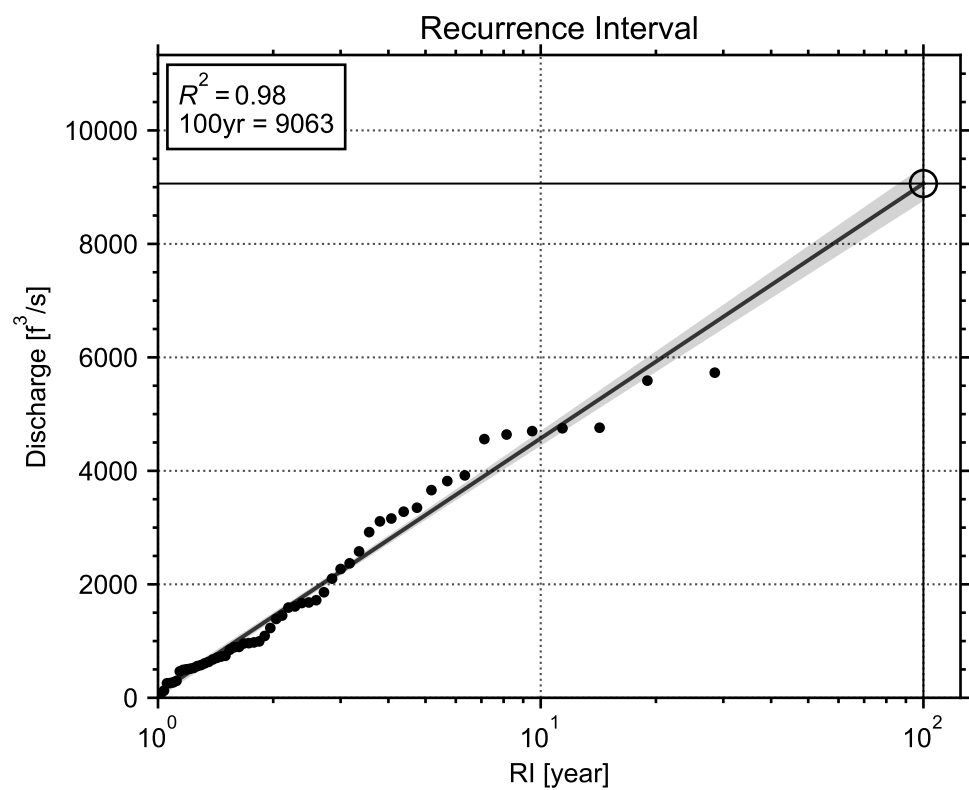
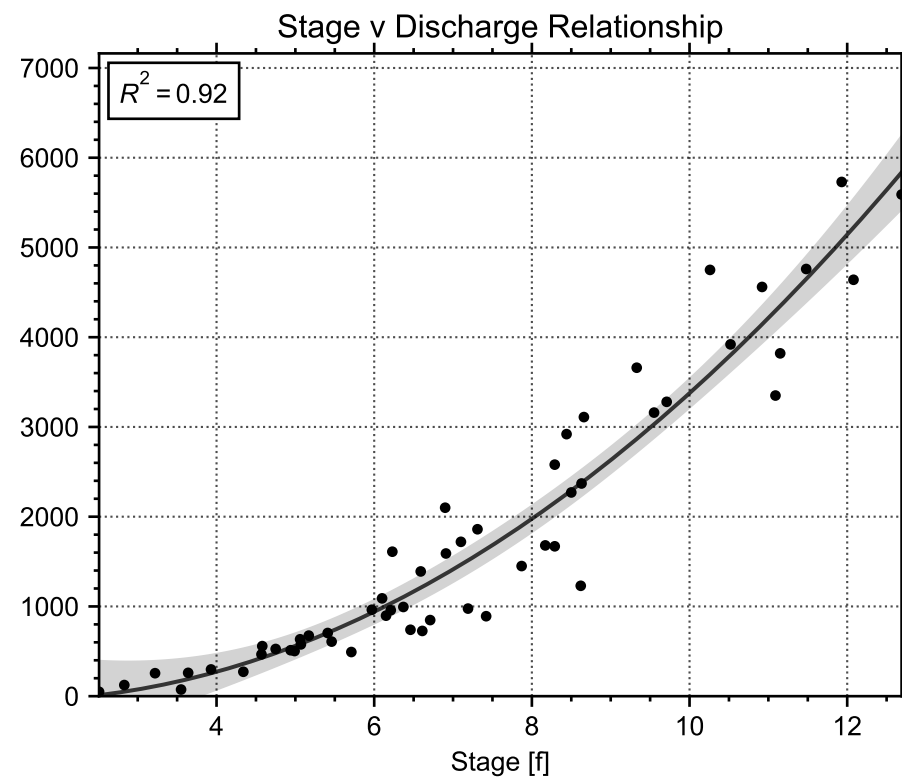
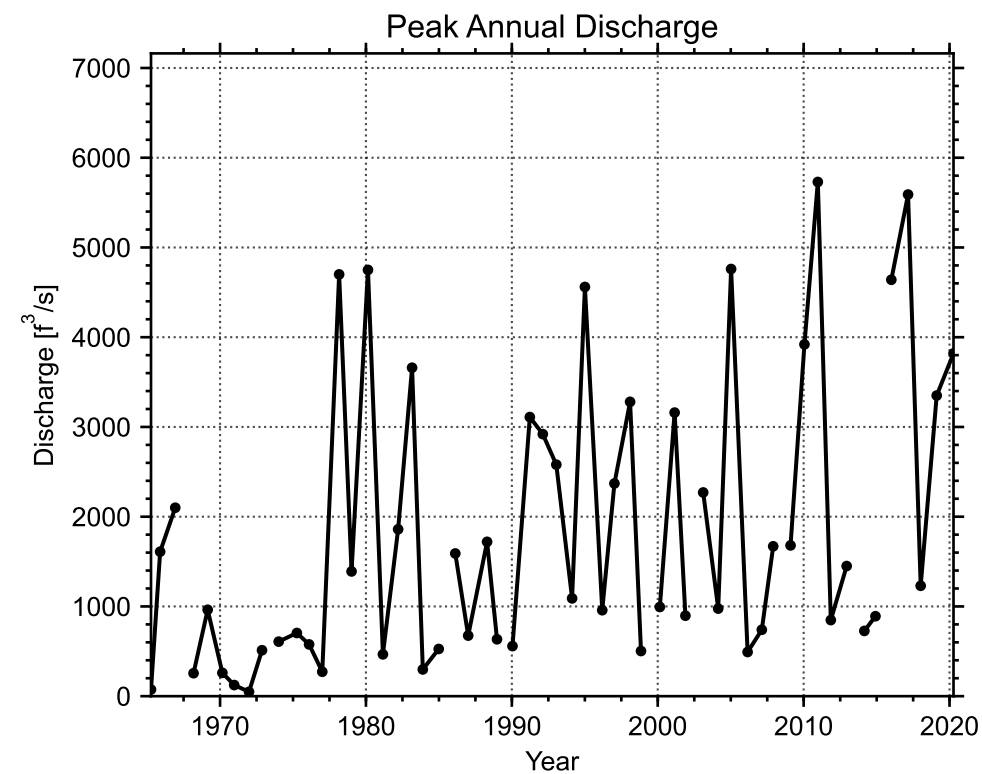
JayRolader: USGS 02336300 PEACHTREE CREEK AT ATLANTA, GA



IsabelSegel: USGS 03085500 Chartiers Creek at Carnegie, PA



YuxinShi: USGS 11023340 LOS PENASQUITOS C NR POWAY CA



IsraThange: USGS 04074950 WOLF RIVER AT LANGLADE, WI

