

poi_points	
osm_id	number
geometry	geometry
name	string
name_int	string
name_fr	string
name_en	string
name_de	string
name_es	string
name_ru	string
name_zh	string
website	string
street	string
houzenumber	string
place	string
city	string
postcode	string
country	string
ref	string
type	string

poi_polygons	
osm_id	number
geometry	geometry
name	string
name_int	string
name_fr	string
name_en	string
name_de	string
name_es	string
name_ru	string
name_zh	string
website	string
street	string
houzenumber	string
place	string
city	string
postcode	string
country	string
ref	string
type	string
area	number

#poi_label	
osm_id	number
geometry	geometry
name	string
name_int	string
name_fr	string
name_en	string
name_de	string
name_es	string
name_ru	string
name_zh	string
website	string
address	string
maki	string
ref	string
type	string
maki	string
localrank	string
scalerank	string

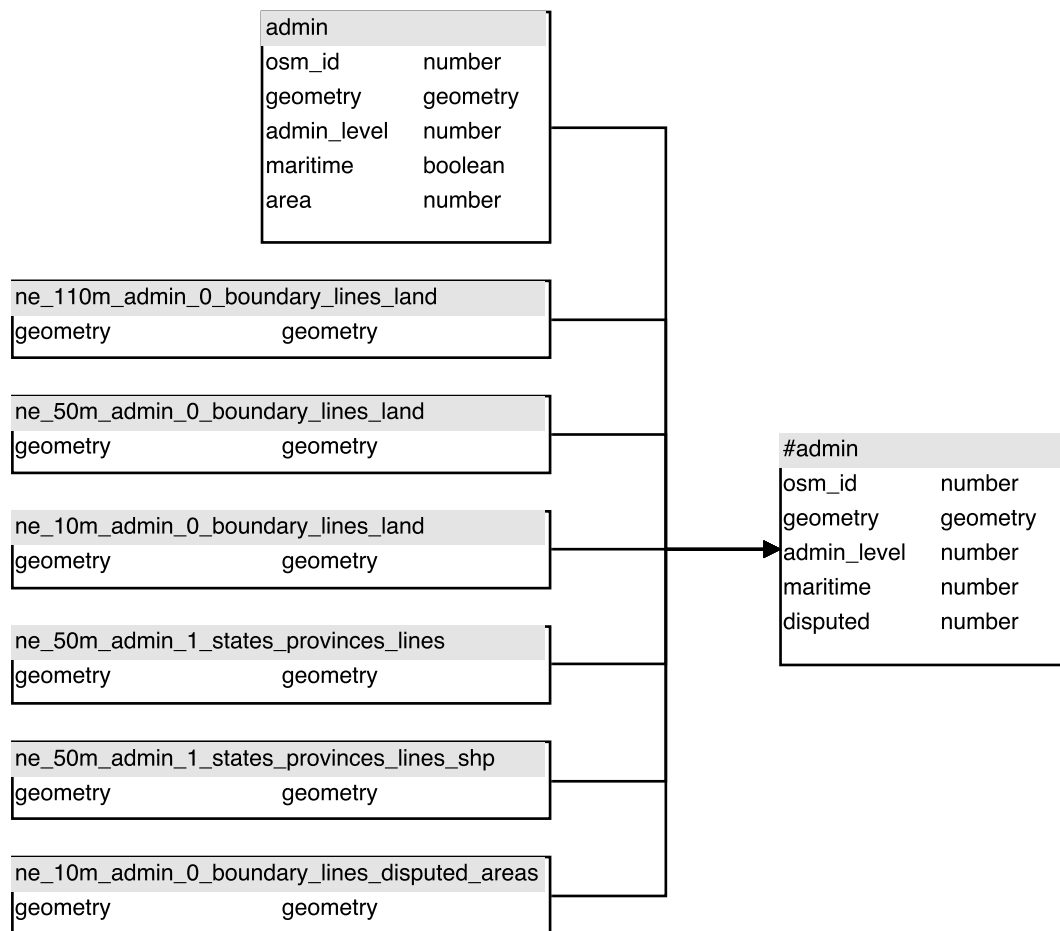
roads	
osm_id	number
geometry	geometry
name	string
name_int	string
name_fr	string
name_en	string
name_de	string
name_es	string
name_ru	string
name_zh	string
type	string
oneway	boolean
ref	string
layer	number
z_order	number
is_tunnel	boolean
is_bridge	boolean
service	string

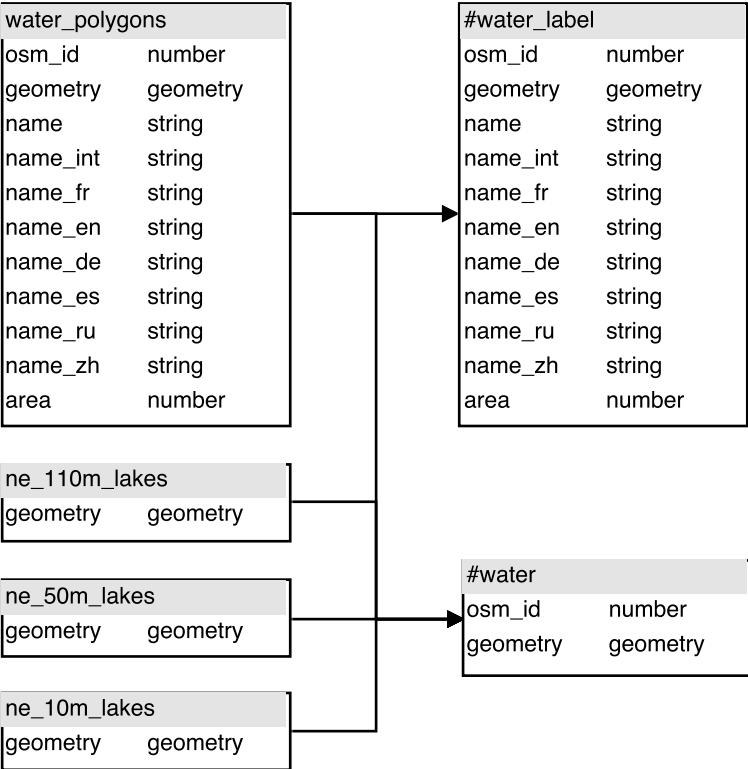
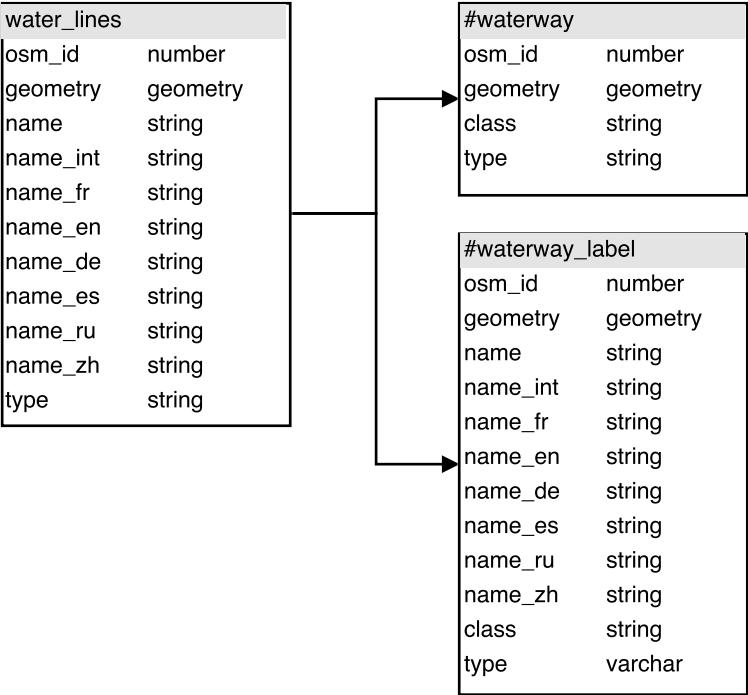
#tunnel	
osm_id	number
geometry	geometry
oneway	number
layer	number
class	string
type	string

#bridge	
osm_id	number
geometry	geometry
oneway	number
layer	number
class	string
type	string

#road	
osm_id	number
geometry	geometry
oneway	number
class	string
type	string

#road_label	
geometry	geometry
name	string
name_int	string
name_fr	string
name_en	string
name_de	string
name_es	string
name_ru	string
name_zh	string
class	string
len	number
ref	string
reflen	number
shield	string
localrank	number





places	
osm_id	number
geometry	geometry
name	string
name_int	string
name_fr	string
name_en	string
name_de	string
name_es	string
name_ru	string
name_zh	string
type	string
population	number
is_capital	boolean
admin_level	number
scalerank	number

#place_label	
osm_id	number
geometry	geometry
name	string
name_int	string
name_fr	string
name_en	string
name_de	string
name_es	string
name_ru	string
name_zh	string
capital	number
ldir	string
is_capital	boolean
type	string
scalerank	number
localrank	number

ne_10m_populated_places	
geometry	geometry
name	string
name_en	string
name_alt	string
scalerank	number

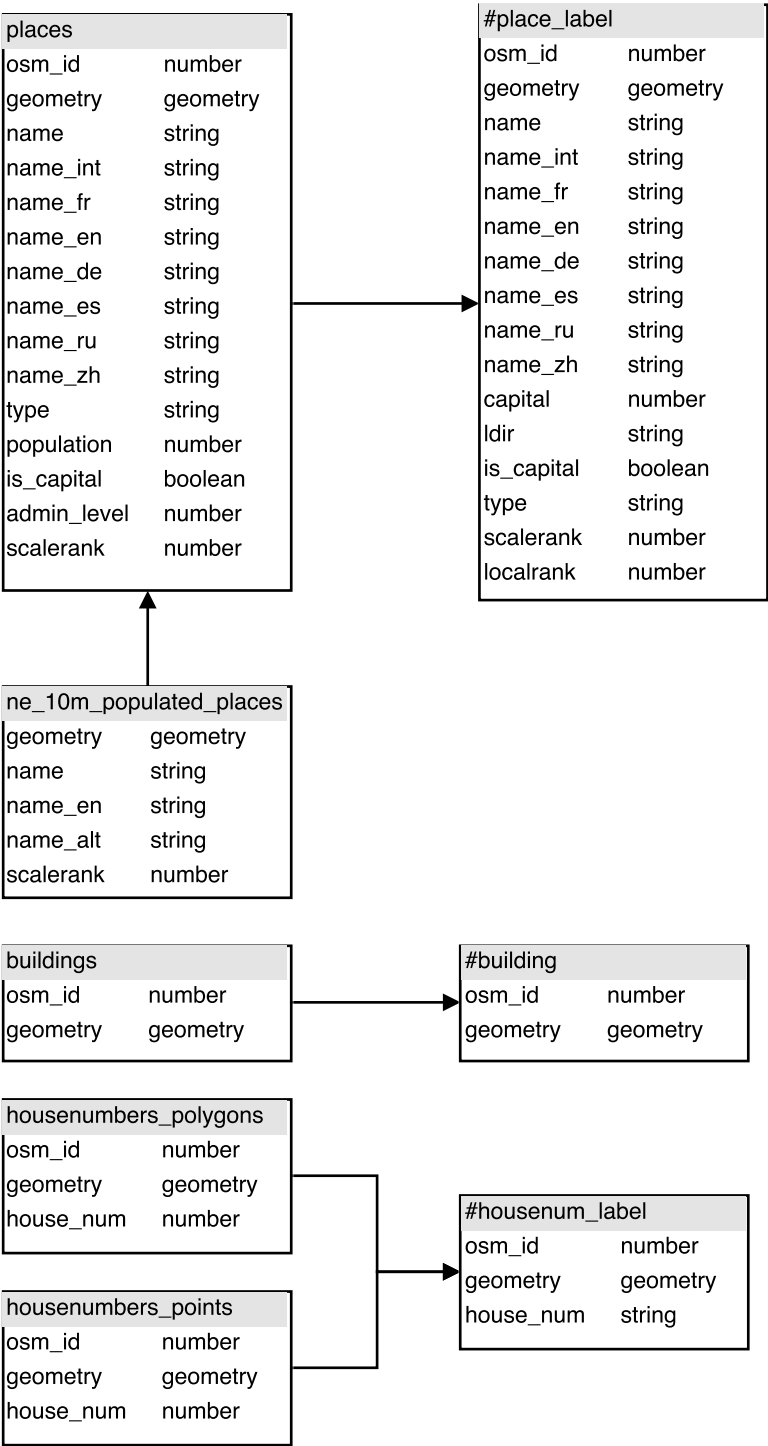
buildings	
osm_id	number
geometry	geometry

#building	
osm_id	number
geometry	geometry

housenumbers_polygons	
osm_id	number
geometry	geometry
house_num	number

housenumbers_points	
osm_id	number
geometry	geometry
house_num	number

#housenum_label	
osm_id	number
geometry	geometry
house_num	string



states	
osm_id	int
geometry	geometry
name	varchar
name_int	varchar
name_fr	varchar
name_en	varchar
name_de	varchar
name_es	varchar
name_ru	varchar
name_zh	varchar
scalerank	int

marine	
osm_id	int
geometry	geometry
name	varchar
name_int	varchar
name_fr	varchar
name_en	varchar
name_de	varchar
name_es	varchar
name_ru	varchar
name_zh	varchar
scalerank	int

countries	
osm_id	int
geometry	geometry
name	varchar
name_int	varchar
name_fr	varchar
name_en	varchar
name_de	varchar
name_es	varchar
name_ru	varchar
name_zh	varchar
scalerank	int