







Legend

-  Facilities
- Polygons**
- Cutoff**
-  7
-  5
-  3
-  Philly_Fire_Stations
-  City_Limits

5 - 7
3 - 5
0 - 3

Esri, NASA, NGA, USGS, FEMA, Sources: Esri, TomTom, Garmin, FAO, NOAA, USGS, (c) OpenStreetMap contributors, and the GIS User Community