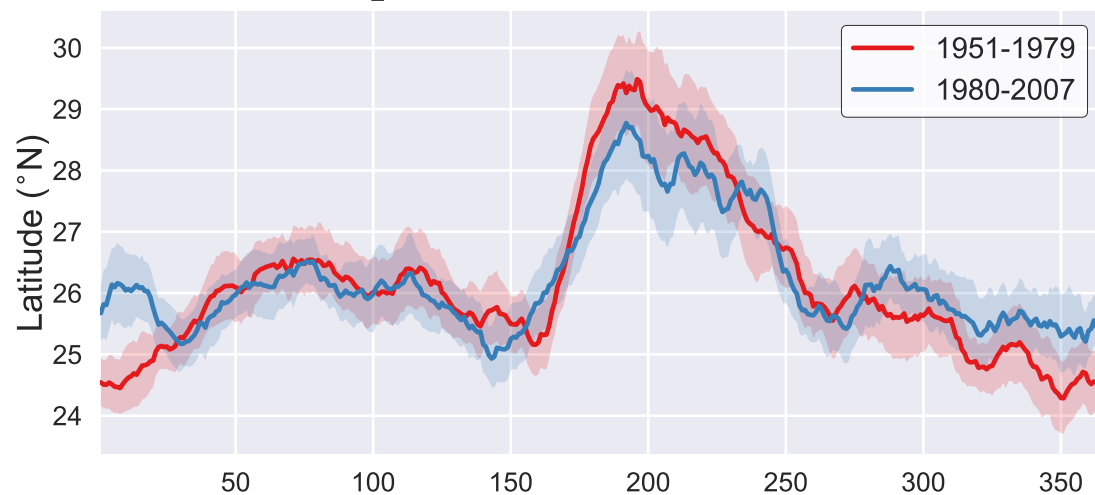
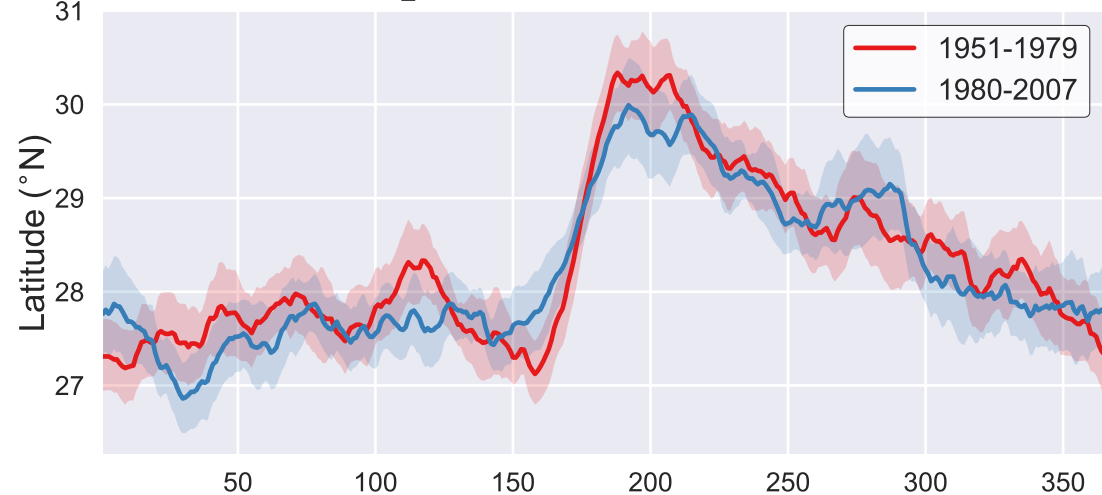


# Alternative Rainfall Metrics $M_1 - M_8$ , 1980-2007 versus 1951-1979

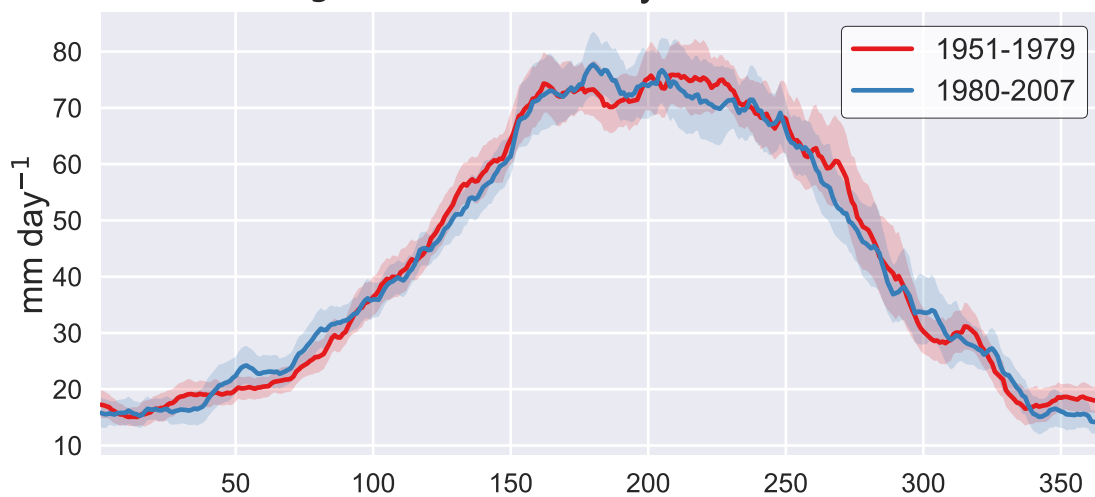
$M_1$  - Latitude of Max Rainfall



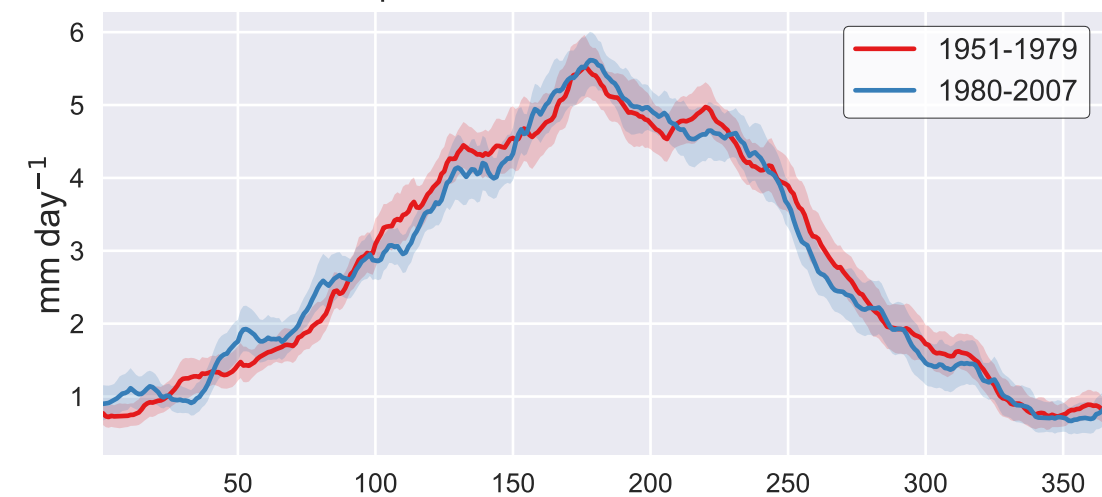
$M_2$  - Rainfall Centroid Lat



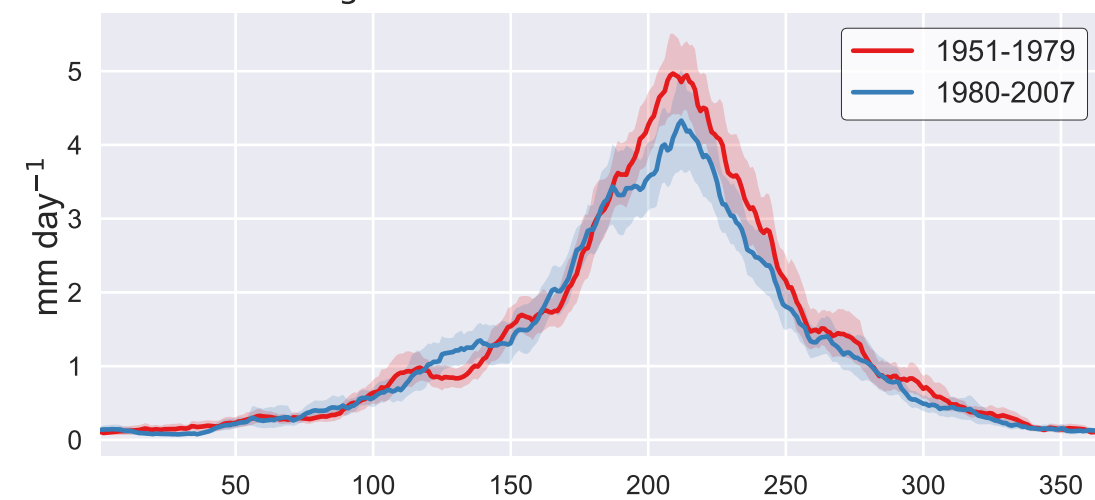
$M_3$  - Maximum Daily Accumulation



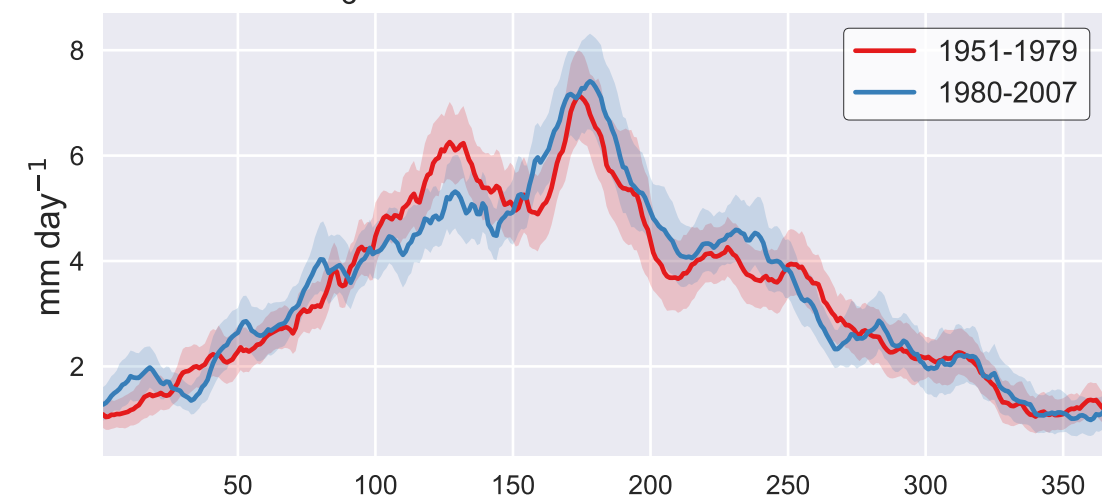
$M_4$  - Mean All-China Rainfall



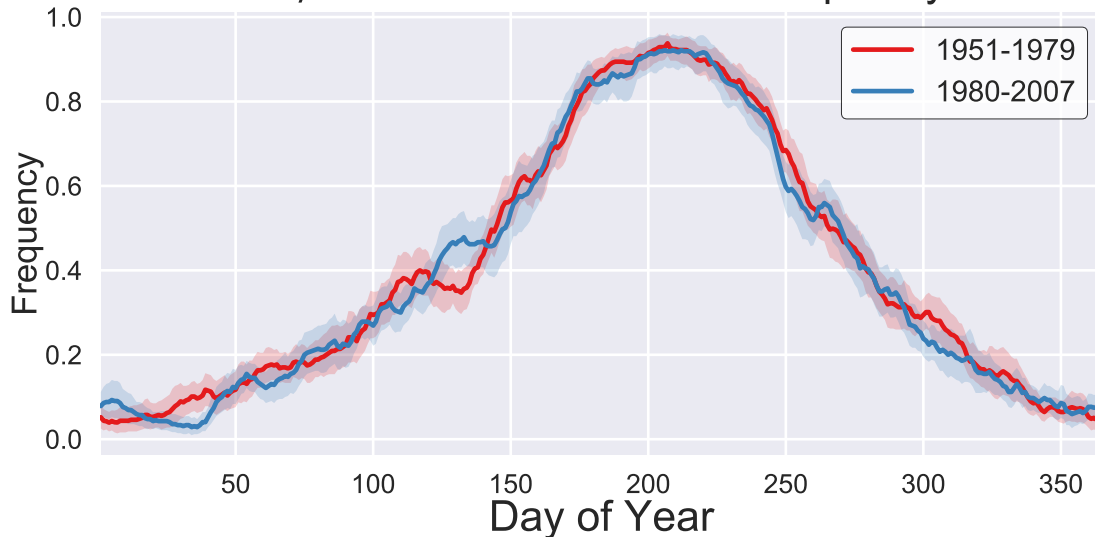
$M_5$  - Mean North China Rainfall



$M_6$  - Mean South China Rainfall



$M_7$  - North China Rainfall Frequency



$M_8$  - South China Rainfall Frequency

