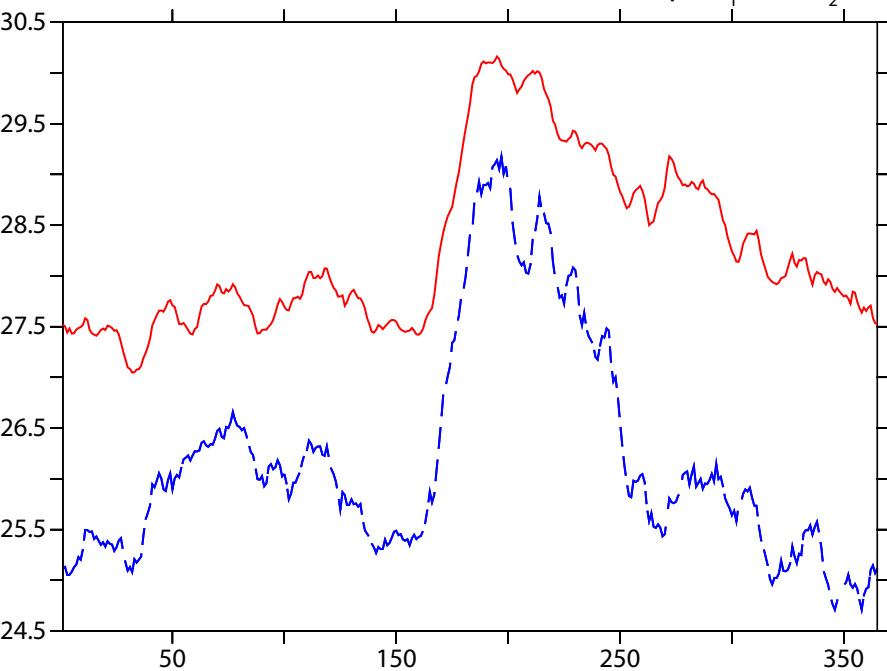
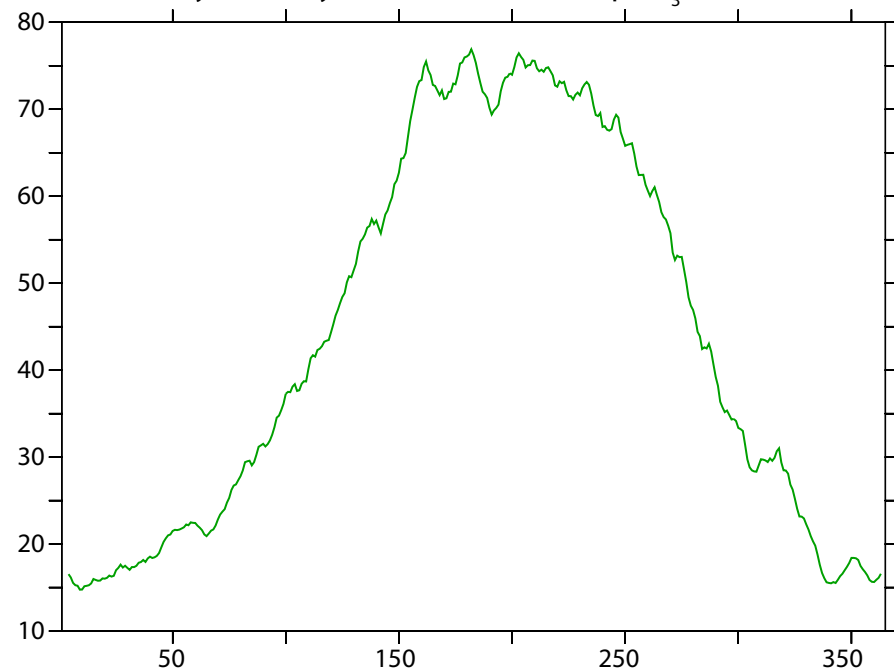


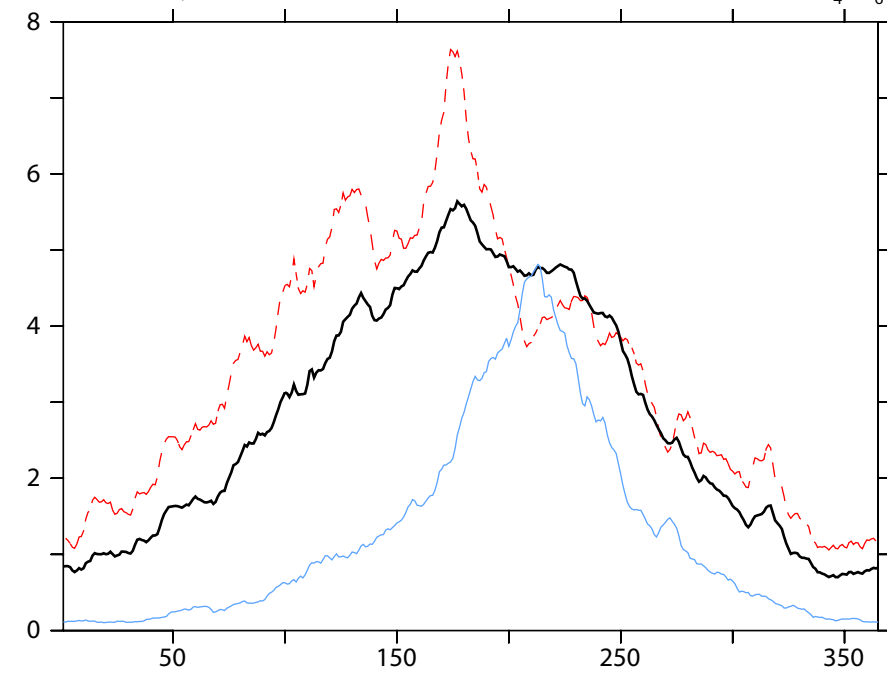
a) Latitude of Max and Centroid of China Precip (M_1 and M_2)



b) Intensity (mm day⁻¹) of Max China Precip (M_3)



c) Intensity of All-China, North China and South China Precip (M_4 - M_6)



d) Frequency (%) of North and South China Precip (M_7 and M_8)

