

This map gives detailed information about Chicago Transit Authority bus and elevated/subway (‘L’) train service and shows Pace suburban bus and Metra commuter train routes in the CTA service area. It is updated regularly and available at CTA rail stations, Metra downtown terminals, visitor centers, airports or by calling the RTA Travel Information Center.

Regional service overview

**CTA** runs buses (routes 1 to 206) and elevated/subway trains serving the city and 35 neighboring communities. Major routes run daily through late evening, generally every 10–20 minutes but service frequency can vary based on route and time of day—see individual timetables for details or plan a trip online or by phone in advance.

**PACE** runs buses throughout the suburbs (routes 208 and above and Pulse rapid routes). Many connect with CTA. Major routes generally run daily thru mid-evening, every 30–60 minutes.

*You can use a Ventra Card or contactless bankcard to pay fares as you ride or use valid passes on any CTA bus or train, and on Pace buses.*

**METRA** runs 11 suburban commuter train lines from several downtown Chicago terminals. Most routes run daily; check schedules or use trip planners to plan your trip. Fares are separate. Purchase tickets in the Ventra app. A Regional Connect Pass is available to Metra monthly ticketholders for use on CTA or Pace.

The **SOUTH SHORE LINE** runs commuter trains, daily, between downtown Chicago (Millennium and Van Buren stations) and South Bend Airport in Indiana. Fares are separate.

For information

**RTA Travel Information Center** for CTA, Pace and Metra: 312-836-7000. Call to request maps and schedules. Plan your trip online at [rtachicago.org](https://rtachicago.org).

**CTA Customer Service:** 1-888-YOUR-CTA (1-888-968-7282), weekdays 7am to 7pm. Deaf/hard-of-hearing: 711 (relay) or [transitchicago.com/feedback](https://transitchicago.com/feedback).






**Ventra Customer Service (fare system, cards and help):** 1-877-NOW-VENTRA (1-877-669-8368).

**Paratransit:** Administered by Pace. For further information, call 1-847-364-PACE; TTY: 1-888-847-0093

**Important websites:**  
**CTA:** [transitchicago.com](https://transitchicago.com)  
**Pace:** [pacebus.com](https://pacebus.com)  
**Metra:** [metrarail.com](https://metrarail.com)  
**South Shore Line:** [mysouthshoreline.com](https://mysouthshoreline.com)  
**Ventra:** [ventrachicago.com](https://ventrachicago.com)

Detailed fare information

Regular fares		These base fares apply when fare is paid using a Ventra Card’s transit value— or your own contactless payment method (i.e., contactless bankcard, Apple Pay, Google Pay).		
Type		Full	Reduced	Student
Bus Fare	New fare when paid on most CTA bus routes	\$2.25	\$1.10	75¢
‘L’ train fare	New fare when paid at most stations	\$2.50	\$1.25	75¢
‘L’ train fare at O’Hare	New fare when paid at O’Hare station, only	\$5.00	\$1.25	75¢
Transfers	Up to 2 additional rides on CTA within 2 hours of a new fare	Free	Free	Free

Passes		Add to Ventra Card. Allows for unlimited rides for one person for pass length from first use.		
Type		Full	Reduced	
1-Day Pass	 Also available as ticket at all vending machines	\$5		
3-Day Pass	 Also available as ticket at select vending machines	\$15		
7-Day Pass		\$20		
30-Day Pass		\$75	\$35	
<div><div></div><div>Passes are good for the full length of the pass period from activation. <b>For example, a 1-Day Pass is good for a full 24 hours</b> from the first time you use it to pay for a ride, a 3-Day is good for 72 hours from first use, etc. Passes can be purchased in advance and aren’t activated until used.</div></div> <div><div></div><div>Passes listed above are valid on CTA buses and trains. Certain passes are also valid on Pace non-subscription and/or non-premium services, including the 30-Day Pass; see <a href="https://transitchicago.com">transitchicago.com</a> for complete info on CTA passes and <a href="https://pacebus.com">pacebus.com</a> for fare info on Pace.</div></div> <div><div></div><div>Reduced Fare 30-Day Pass is available only to riders with RTA-issued Reduced Fare permits/cards.</div></div>				

Other fares


Type		Full	Reduced	Student
Cash bus fare	Applies if paying exact cash/coin directly on bus; no transfers	\$2.50	\$1.25	75¢
Regional Connect Pass	Unlimited rides on CTA & Pace with a Metra Monthly Ticket	\$30		
#128 Soldier Field Exp.	Round trip fare; pay with cash/coin or Ventra Card	\$5	\$2.50	

Ways to pay

Ventra Cards

Buy new plastic cards from vending machines, retailers, or add virtual card to phone via Ventra app. Ventra Cards offer access to the widest range of fare options including passes, regular fares and transfers. Can be shared by up to 7 people.

New plastic Ventra Cards cost \$5. Register within 90 days of purchase to have cost credited back as value.




Ventra Tickets

Buy new disposable tickets from vending machines. A good option for visitors and infrequent riders who don’t have a Ventra Card or contactless payment.

Single Ride Tickets cost \$3 at most locations (\$5 for O’Hare ticket) and include up to 3 rides within 2 hours of first use.


1-Day tickets (and 3-Day, at select locations) are also available and cost the same as passes.



Contactless cards & Pay apps

Pay-as-you-go directly at reader using a contactless bankcard or standard bankcard loaded into a Pay app.

Regular fares apply; can be shared by up to 7 people.



Service overview

Most CTA service runs every 10–20 minutes most of the day; frequencies vary based on time of day or route. See first/last train and bus info for spans of service and see individual timetables online or by calling the RTA Travel Information Center for specific information.

Note that Sunday schedules apply on the following holidays: New Year’s Day, Memorial Day, Independence Day, Labor Day, Thanksgiving and Christmas (and/or on their dates of observance).



Buses

Most routes run daily through late evening. All scheduled routes have timetables. When boarding, always check the destination sign; not all buses travel to the end of the line and some routes have branches.

Buses stop about every two blocks at posted signs which give basic service information. The Owl (🦉) symbol indicates all night service (typically runs every 30 min).

All CTA buses are accessible and have bike racks.

Trains (the ‘L’)

Each line has a color name. All services run daily (except Purple Line Express direct to Downtown Chicago), generally early morning through late evening. Free connections are available between all ‘L’ lines marked with . Accessible stations are marked on maps with ; all railcars are accessible.

At all stations, staff are on duty to help you. Customer Assistance/ Help Point call buttons are located near turnstiles and on platforms. Maps are posted in each railcar and station to help you plan your trip; timetables are also posted in stations.

Stations have signs at entrances to tell you what lines are available and to guide you to your train.



Trains are marked on the front and sides with their destination. Information is announced throughout your trip.

Howard 95th

Real-time arrival info

Bus and Train trackers

Get estimated arrivals with CTA Bus Tracker™ and CTA Train Tracker™

Transit trackers from CTA help take the waiting out of your trip. With estimated arrivals from CTA Bus Tracker and CTA Train Tracker, you can rest easier and spend less time waiting and more time going.

Information on both bus and train service is available on the web, in apps and by text, as well as on digital signs at many bus stops and in train stations.

Arrival information is integrated into many travel apps, including our own Ventra app.

Arrival info by text

Before you go, look up estimated arrivals using either CTA Bus Tracker or CTA Train Tracker on our website and take note of the text messaging instructions alongside arrival information on either website. They look like this:

Text CTABUS 550 to 41411 for estimated arrivals.

Text CTATRAIN THOR to 41411 for estimated arrivals.

You can also simply text CTABUS or CTATRAIN to 41411 for instructions on how to look up a stop manually.

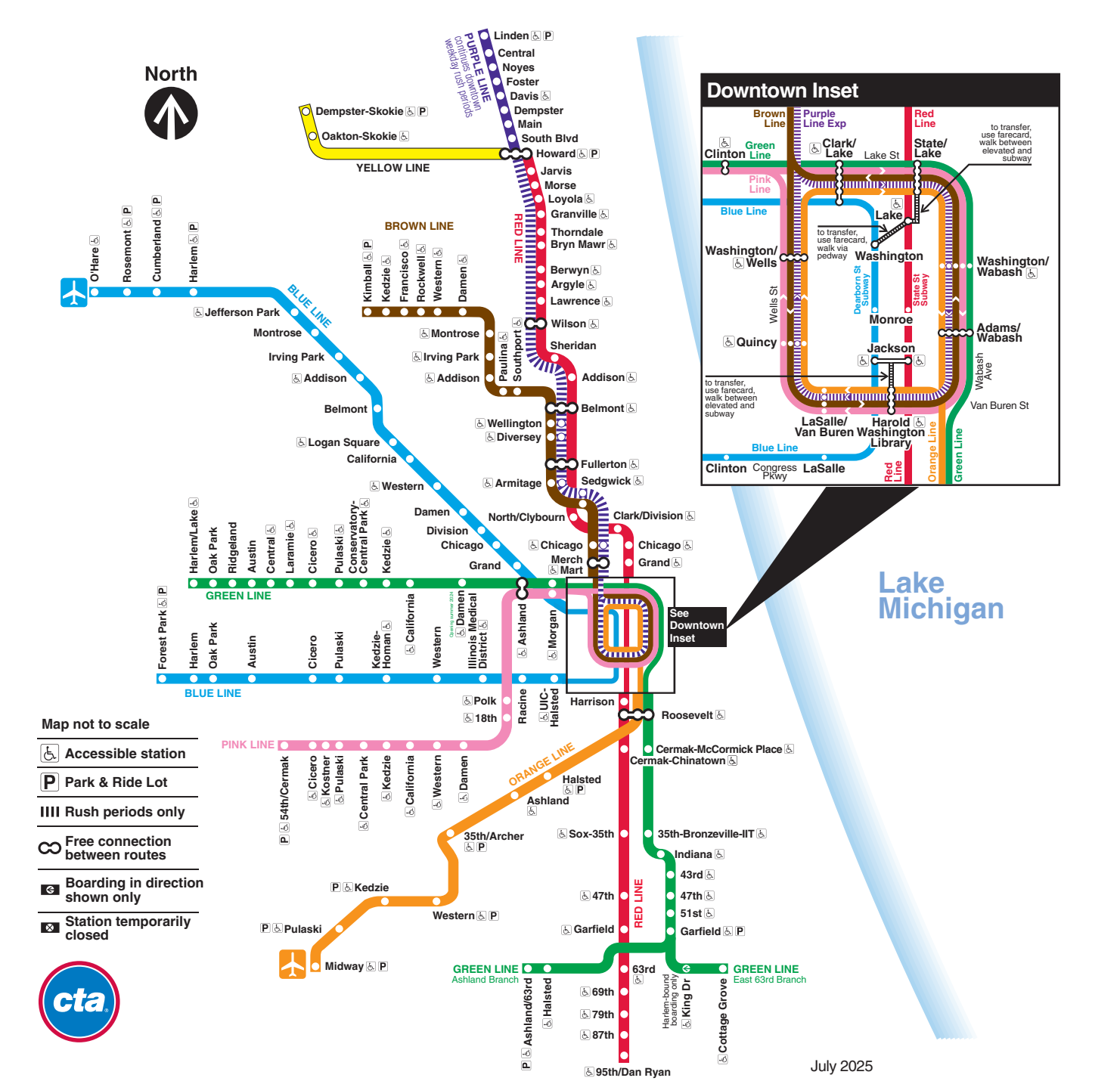
Specific instructions are posted at the bottom of each CTA bus stop sign and on all timetable posters located in each train station.

Visit [transitchicago.com/howto](https://transitchicago.com/howto) for more information. Message and data rates may apply; check with your mobile carrier first.

4 95th Red Line Due  
26 103rd/Stony Island 6 min  
60 Cicero/24th Pl 7 min

Next ‘L’ services  
1 Pink Line #627 to 54th/Cermak Due  
2 Green Line #611 to Harlem/Lake 5 min

‘L’ (rail) system map



More information

Park & ride at stations

Pay at pay station as directed. Visit [transitchicago.com/parkandride](https://transitchicago.com/parkandride) for complete parking information.

Rail Line	Station	Cost and Time Limit*	Spaces
BLUE	Rosemont	\$7 for 0-14 hours \$9 for 14-18 hours \$13 for 18-24 hours	648
BLUE	Cumberland	\$6 for 0- 12 hrs; graduated rates for weekdays; see <a href="https://transitchicago.com/parking">transitchicago.com/parking</a> for more details	1633
BLUE (O'Hare)	Harlem	\$7 for 12 hours	53
BLUE	Forest Park	\$5 to \$6 (varies by lot) for 12 hours	644
BROWN	Kimball	\$6 for 12 hours (weekdays) \$5 for 12 hours (weekends)	73
GREEN	Ashland/63rd	\$2 for 12 hours	235
GREEN	Garfield	\$2 for 12 hours	130
ORANGE	Midway	\$7 for 12 hours	299
ORANGE	Pulaski	\$6 for 12 hours (weekdays) \$5 for 12 hours (weekends)	390
ORANGE	Kedzie	\$2 for 12 hours	157
ORANGE	Western	\$5 for 12 hours	200
ORANGE	35th/Archer	\$6 for 12 hours (weekdays) \$5 for 12 hours (weekends)	69
ORANGE	Halsted	\$7 for 12 hours	31
PINK	54th/Cermak	\$2 for 12 hours	175
PURPLE	Linden	\$4 for 24 hours	328
RED/PURPLE/YELLOW	Howard	\$6 for 12 hours with ticket validation	592
YELLOW	Dempster-Skokie	\$2 for 24 hours in north lot \$3 for 24 hours in south lot	441

\*Rates subject to change

Bike & ride

Bicycles are permitted on CTA trains weekdays (except from 7am to 9am and 4pm to 6pm), and all day on Saturdays, Sundays and holidays. Bicycles may be prohibited on trains during periods of excessive crowding or on dates with anticipated crowding; see alerts or listen to staff instructions. Over 90 stations have indoor or sheltered bicycle parking. Bicycles can travel by bus on bus bicycle racks.

Bicycles are limited to two per train car or bus rack. Bike & Ride information is available at [transitchicago.com/bikeandride](https://transitchicago.com/bikeandride) and in brochure form.

Special fare programs

Reduced Fare programs

Children ages 7–11 pay a reduced fare.

Children under 7 ride free with a fare-paying customer.

Seniors 65+ and riders with disabilities, qualify with RTA Reduced Fare permit. For application information, call 1-312-913-3110 or visit [rtachicago.org](https://rtachicago.org).

Above qualifying riders can pay a reduced fare with permits or standard Ventra fare payment methods (notify station staff or driver before paying with full fare media).

Student Fare program

The Student Reduced Fare is for children 7–20 with valid CTA Student Riding Permit.

Valid on school days 5:30am–8:30pm, only. Obtain permit through school; otherwise fill out an application on the CTA website.

Free ride programs

The following groups are eligible to ride free on CTA buses and trains:

Qualifying seniors and riders with disabilities who are enrolled in the Illinois Dept. on Aging Benefit Access Program with valid RTA ride free permit. For application information, call 1-312-913-3110 or visit [rtachicago.org](https://rtachicago.org).

Active-duty military personnel in full uniform with US Armed Forces ID and active-duty military personnel or qualifying disabled veterans with CTA-issues Military Service Pass. Visit CTA website for more info.



# First bus / last bus times

All CTA and Pace buses are accessible & to people with disabilities. Use this chart to determine days, hours of service, where each route begins and ends, and first and last buses in each direction on each route. CTA's Bus Tracker website (tabustracker.com) is your source to check the location and estimated arrival times of your bus via computer or web-enabled mobile device. See Bus and Train Tracker panel below and left for more information.

## About bus route number labels

Bus route numbers are shown above in boxes that indicate the route's overall service type:

<div>20</div>	Local route, service runs at least morning thru evening on weekdays	<div>6</div>	Express route, service runs at least morning thru evening on weekdays
<div>48</div>	Local route, part-time service on days it runs	<div>148</div>	Express route, part-time service on days it runs
<div>N5</div>	Owl-only route, runs during overnight hours, only	<div>J14</div>	Jump route, with express service and local service with fewer stops
<div>X9</div>	X route, makes fewer stops for faster service		

## 'L' (rail) line references:

(Pink) = **Pink Line** (Blue) = **Blue Line** (Green) = **Brown Line**  
(Orange) = **Orange Line** (Purple) = **Purple Line** (Green) = **Green Line**  
(Red) = **Red Line** (Yellow) = **Yellow Line** (R-P-Y) = **Red, Purple, Yellow**

#	ROUTE & TERMINALS	WEEKDAYS	SATURDAY	SUN/HOL
<div>1</div>	<b>Bronzeville/Union Station</b> Indiana/35th north to Union Station	5:45a-9:00a & 2:25p-6:25p		
	Union Station south to Michigan/34th	6:15a-9:00a & 3:00p-7:00p		
<div>2</div>	<b>Hyde Park Express</b> 60th/Cottage Grove north to Navy Pier	6:00a-9:20a & 3:40p-6:05p		
	Navy Pier south to 60th/Cottage Grove	6:55a-9:20a & 3:30p-7:05p		
	<ul style="list-style-type: none"><li>No stops between Hyde Park area and Columbus/11th (Museum Campus).</li><li>AM rush: Clockwise loop in Hyde Park, enters DuSable Lake Shore Drive NB at 47th; exits SB at 57th.</li><li>PM rush: Counterclockwise loop in Hyde Park, enters DuSable Lake Shore Drive NB at 57th; exits SB at 47th.</li></ul>			
<div>3</div>	<b>King Drive</b> 95th & (Red Line) North to Fairbanks/Huron	4:20a-11:00p	5:50a-10:55p	5:50a-10:55p
	95th & (Red Line) South to 95th (Red Line)	5:40a-12:25a	5:30a-12:15a	7:05a-12:10a
	<ul style="list-style-type: none"><li>Earlier weekday southbound service from 25th/Michigan starts at 5:00am.</li><li>Earlier Saturday northbound service from 79th/King Dr starts at 4:25am.</li></ul>			
<div>4</div>	<b>Cottage Grove</b> <span>♣</span> 115th/Cottage Grove north to Columbus/S. Water	4:55a-11:40p	5:00a-11:25p	5:05a-11:20p
	Columbus/S. Water south to 115th/Cottage Grove	4:55a-11:45p	5:00a-10:15p	5:55a-10:10p
	95th/Cottage Grove north to Columbus/S. Water	All times	All times	All times
	Columbus/S. Water south to 95th/Cottage Grove			
	<ul style="list-style-type: none"><li>Select late evening, early morning, and all overnight (Owl) service operates between Columbus/South Water and 95th Dan Ryan Red Line.</li></ul>			
<div>X4</div>	<b>Cottage Grove Express</b> <span>♣</span> Limited stops along entire route. 95th & (Red Line) North to Columbus/Express	5:55a-9:05a & 1:30p-4:40p		
	Columbus/South Water South to 95th & (Red Line)	6:35a-9:40a & 2:45p-6:15p		
	<ul style="list-style-type: none"><li>Additional northbound service from 79th/Cottage Grove starts at 5:30am</li></ul>			
<div>N5</div>	<b>South Shore Night Bus</b> <span>♣</span> 95th/Dan Ryan & (Red) north to 69th/Dan Ryan & (Red)	11:50p-4:20a	11:50p-4:20a	11:50p-4:50a
	69th/Dan Ryan & (Red) south to 95th/Dan Ryan & (Red)	12:15a-4:45a	12:15a-4:45a	12:15a-5:15a
<div>6</div>	<b>Jackson Park Express</b> 79th/South Shore north to Rockwell/Columbus	4:00a-11:50p	4:45a-12:05a	4:55a-12:00m
	Wacker/Columbus south to 79th/South Shore	5:00a-1:00a	5:40a-1:00a	5:50a-1:00a
	<ul style="list-style-type: none"><li>No stops between 47th/Lake Park and Columbus/11th (Museum Campus).</li></ul>			
<div>7</div>	<b>Harrison</b> Harrison/Central east to Michigan/Ide B. Wells	6:10a-9:00p		
	Michigan/Ide B. Wells west to Harrison/Central	6:00a-9:45p		
<div>8</div>	<b>Halsted</b> Halsted/79th north to Broadway/Waveland	4:05a-12:30a	3:40a-12:30a	4:05a-12:30a
	Broadway/Waveland south to Halsted/79th	4:05a-12:40a	4:05a-12:45a	5:00a-12:30a
<div>8A</div>	<b>South Halsted</b> Halsted/119th north to 79th/Perry	6:00a-12:25a	6:00a-12:20a	6:00a-12:15a
	79th/Perry south to Halsted/119th	5:25a-11:40p	5:25a-11:40p	5:25a-11:40p
	Halsted/127th north to 79th/Perry	9:10a-2:20p & 9:15p-12:20a	6:00a-12:15a	6:00a-12:15a
	79th/Perry south to Halsted/127th	8:30a-1:35p & 8:35p-11:40p	5:25a-11:40p	5:25a-11:40p
	<ul style="list-style-type: none"><li>Pace bus #362 provides limited stop service at all times south of 95th Street.</li></ul>			
<div>9</div>	<b>Ashland</b> <span>♣</span> Ashland/95th north to Ravenswood Metra	2:50a-11:55p	3:15a-11:50p	3:25a-11:55p
	Ravenswood Metra south to Ashland/95th	4:10a-1:25a	4:10a-1:30a	4:10a-1:25a
	<ul style="list-style-type: none"><li>Overnight (Owl) buses operate between 95th/Dan Ryan &amp; (Red) station and North/Clerk.</li></ul>			
	Vincennes/104th north to Ravenswood Metra	6:05a-9:10a & 2:30p-7:00p		
	Ravenswood Metra south to Vincennes/104th	4:30a-7:05a & 12:15p-5:00p		
<div>X9</div>	<b>Ashland Express</b> <span>♣</span> Limited stops along entire route. Ashland/95th north to Irving Park/Sheridan	5:00a-9:00a & 2:25p-6:00p		
	Irving Park/Sheridan south to Ashland/95th	6:00a-9:00a & 3:00p-6:00p		
	<ul style="list-style-type: none"><li>Additional service northbound from 74th/Ashland AM starting at 4:00am and PM at 1:20p.</li><li>Additional service southbound to 74th/Ashland AM until 10:45am and in the Evening until 7:45p.</li></ul>			
<div>10</div>	<b>Museum of Science &amp; Industry</b> Michigan/Chestnut south to Museum	8:55a-3:55p	8:55a-3:55p	8:55a-3:55p
	Museum north to Michigan/Chicago	9:40a-6:10p	9:40a-4:40p	9:40a-4:40p
	<ul style="list-style-type: none"><li>Operates daily Memorial Day through Labor Day.</li><li>No stops between Columbus/11th (Museum Campus) and Museum of Science and Industry.</li></ul>			
<div>11</div>	<b>Lincoln</b> Western & (Brown) north to Howard/McCormick	6:00a-7:00p	7:10a-7:00p	7:05a-6:30p
	Howard/McCormick south to Western & (Brown)	6:25a-3:00p		7:00a-6:00p
<div>12</div>	<b>Roosevelt</b> Central/Harrison east to 16th/Indiana	4:10a-12:30a	4:10a-12:30a	4:35a-12:30a
	16th/Indiana west to Central/Harrison	4:05a-12:25a	4:15a-12:30a	4:15a-12:40a
<div>J14</div>	<b>Jeffery Jump</b> 103rd/Stony Island north to Washington/Jefferson	3:45a-10:20p	4:55a-9:00p	5:35a-9:00p
	Washington/Jefferson south to 103rd/Stony Island	5:15a-11:10p	6:55a-11:25p	7:35a-10:40p
	<ul style="list-style-type: none"><li>No stops between Jeffery/67th and Columbus/11th (Museum Campus).</li><li>Fewer stops between 103rd and 67th - see map on other side.</li></ul>			
<div>15</div>	<b>Jeffery Local</b> 103rd/Stony Island north to 47th/Dan Ryan & (Red)	4:00a-12:05a	4:30a-12:10a	4:40a-12:10a
	47th/Dan Ryan & (Red) south to 103rd/Stony Island	4:50a-1:00a	5:20a-1:00a	5:25a-1:00a
<div>18</div>	<b>16th/18th</b> 16th/Cicero east to Roosevelt & (Red, Green, Orange)	6:00a-9:35p	7:00a-9:40p	8:00a-9:40p
	Roosevelt & (Red, Green, Orange) west to 16th/Cicero	6:00a-10:30p	7:00a-10:30p	7:55a-10:30p
<div>19</div>	<b>United Center Express</b> For Bulls and Blackhawks games, and selected events at United Center. Call 312-836-7000 for information.			
	<ul style="list-style-type: none"><li>After events, buses operate every few minutes for up to one hour.</li><li>No stops between United Center and Halsted/Randolph</li></ul>			
<div>20</div>	<b>Madison</b> <span>♣</span> Between Austin & Michigan	All times	All times	All times
	Madison/Austin east to Randolph/Columbus	4:15a-9:30a & 1:50p-6:25p		
	Randolph/Columbus west to Madison/Austin	4:55a-9:30a & 2:45p-7:30p		
<div>21</div>	<b>Cermak</b> 54th/Cermak & (Pink) east to 25th/Michigan	4:10a-10:30p	4:10a-10:55p	5:50a-10:30p
	25th/Michigan west to 54th/Cermak & (Pink)	4:45a-11:20p	5:00a-11:20p	6:40a-11:20p
	North Riverside Mall east to 25th/Michigan	4:55a-10:20p	8:00a-10:40a	8:55a-9:35p
	25th/Michigan west to North Riverside Mall	4:55a-11:20p	4:45a-11:20p	8:00a-7:40p
	<ul style="list-style-type: none"><li>Later eastbound service from North Riverside Mall to Cermak/Pulaski weekdays until 12:10am and Saturdays until 12:15am.</li></ul>			
<div>22</div>	<b>Clark</b> <span>♣</span> Between Howard & (Red, Purple, Yellow) & Clark/Harrison	All times	All times	All times
<div>24</div>	<b>Wentworth</b> 79th/Vincennes north to Dearborn/Randolph	5:45a-7:40p		
	Clark/Lake south to 79th/Vincennes	6:40a-8:30p		
	87th/Racine north to Dearborn/Randolph	6:00a-9:20a & 1:40p-7:30p		
	Clark/Lake south to 87th/Racine	6:40a-8:30a & 12:30p-6:00p		
<div>26</div>	<b>South Shore Express</b> 103rd/Stony Island north to Chicago/Fairbanks	4:15a-1:35p		
	Chicago/Mies south to 103rd/Stony Island	1:15p-9:20p		
	<ul style="list-style-type: none"><li>No stops between 67th/Jeffery and Columbus/11th (Museum Campus).</li></ul>			
<div>28</div>	<b>Stony Island</b> 103rd/Stony Island north to 47th/Lake Park	4:00a-11:45p	4:45a-12:00m	5:05a-12:00m
	47th/Lake Park south to 103rd/Stony Island	4:30a-12:25a	5:10a-12:30a	5:30a-12:20a
	Olive-Harvey College north to 47th/Lake Park	5:45a-10:10p		
	47th/Lake Park south to Olive-Harvey College	5:20a-9:35p		
	Olive-Harvey College north to Union Station	5:45a-9:05a & 3:25p-4:55p		
	Union Station south to Olive-Harvey College	7:00a-9:40a & 3:55p-6:30p		
	<ul style="list-style-type: none"><li>No stops between 47th/Lake Park and Columbus/11th (Museum Campus).</li></ul>			
<div>29</div>	<b>State</b> 95th/Dan Ryan & (Red) north to Navy Pier	4:00a-11:30p	4:00a-11:30p	4:00a-11:30p
	Navy Pier south to 95th/Dan Ryan & (Red)	5:00a-12:30a	5:00a-12:30a	5:00a-12:35a
<div>30</div>	<b>South Chicago</b> <span>♣</span> Earlier Saturday Southbound service starts from 92nd Commercial at 5:00am Hegewisch Station north to 69/Dan Ryan & (Red)	4:30a-10:30p		
	69/Dan Ryan & (Red) south to Hegewisch Station	4:40a-10:30p	5:50a-10:30p	
	Hegewisch Station north to 79th/Chicago	4:30a-10:30p	4:40a-10:30p	6:00a-9:45p
	79th/Chicago south to Hegewisch Station	4:50a-10:40p	6:00a-10:40p	6:40a-10:30p
<div>31</div>	<b>31st</b> Ashland & (Orange) east to 33rd Place/King Drive	7:00a-7:20p		
	33rd Place/King Drive west to Ashland & (Orange)	6:30a-7:20p		
<div>34</div>	<b>South Michigan</b> <span>♣</span> Between 131st/Elis and 95th/Dan Ryan & (Red)	All times	All times	All times
	<ul style="list-style-type: none"><li>Also service to Carver Military Academy at 132nd/Doty.</li></ul>			

#	ROUTE & TERMINALS	WEEKDAYS	SATURDAY	SUN/HOL
35	<b>31st/35th</b>			
	36th/Kedzie east to 35th/Cottage Grove	3:25a-11:20p	3:35a-11:25p	3:55a-11:20p
	35th/Cottage Grove west to 36th/Kedzie	3:30a-11:50p	3:30a-11:55p	4:30a-11:50p
	Cicero/24th Pl east to 35th/Cottage Grove	4:40a-8:05p	4:40a-8:00p	5:10a-8:00p
	35th/Cottage Grove west to Cicero/24th Pl	3:30a-7:00p	3:30a-6:50p	4:30a-7:00p
	• Extended to Lakefront (31st) Weekends and holidays Spring (early April) through Labor Day and daily starting in early June through late August. 9:00am - 9:40pm			
36	<b>Broadway</b>			
	Clark/Devon south to LaSalle Metra LaSalle Metra north to Clark/Devon	4:00a-11:20p 4:55a-12:30a	4:20a-11:20p 4:55a-12:40a	4:20a-11:20p 5:00a-12:30a
37	<b>Sedgwick</b>			
	Fullerton & (Red, Brown, Purple Express) south to Clinton & (Blue) Clinton (Blue) north to Fullerton & (Red, Brown, Purple Express)	6:05a-6:55p 6:40a-7:30p		
39	<b>Pershing</b>			
	38th/St. Louis east to 40th/Lake Park 40th/Lake Park west to 38th/St. Louis	5:00a-10:00p 5:40a-10:40p	7:30a-5:15p 8:10a-6:00p	7:30a-5:15p 8:10a-6:00p
43	<b>43rd</b>			
	41st/Halsted east to Oakenwald/43rd	5:00a-8:10p	6:40a-6:50p	7:00a-6:50p
	Oakenwald/43rd west to 41st/Halsted	5:20a-8:00p	7:05a-7:15p	7:20a-7:15p
	47th/Dan Ryan & (Red) east to Oakenwald/43rd Oakenwald/43rd west to 47th/Dan Ryan & (Red)	5:05a-10:40p 5:20a-10:55p		
44	<b>Wallace/Racine</b>			
	Racine/87th north to Halsted & (Orange) Halsted & (Orange) south to Racine/87th	4:30a-9:40p 5:15a-10:25p	8:00a-6:00p 8:50a-6:45p	9:00a-6:00p 9:45a-6:45p
47	<b>47th</b>			
	Midway & (Orange) east to 47th/Lake Park 47th/Lake Park west to Midway & (Orange)	4:00a-12:35a 4:00a-12:40a	4:00a-12:35a 4:00a-12:40a	4:00a-12:35a 4:00a-12:40a
48	<b>South Damen</b>			
	87th/Damen north to Western & (Orange) Western & (Orange) south to 87th/Damen	6:35a-9:25a & 2:05p-6:05p 6:30a-9:30a & 2:35p-6:40p		
49	<b>Western</b>			
	Between Western/79th and Western/Berwyn (5300N)	All times	All times	All times
49B	<b>North Western</b>			
	Western/Howard south to Western & (Brown) Western & (Brown) north to Western/Howard	4:35a-12:35a 4:35a-12:20a	4:35a-12:40a 4:20a-12:20a	5:35a-12:35a 5:20a-12:20a
X49	<b>Western Express</b> Limited stops along entire route. Western/79th north to Western/Berwyn (5300N)	5:30a-9:00a & 2:30p-5:30p		
	Western/Berwyn south to Western/79th	6:00a-9:00a & 2:25p-5:30p		
50	<b>Damen</b>			
	35th/Archer & (Orange) north to Ashland/Clark Ashland/Clark south to 35th/Archer & (Orange)	5:35a-11:15p 4:30a-10:00p	6:10a-11:10p 5:00a-10:00p	6:05a-11:05p 5:00a-10:00p
51	<b>51st</b>			
	Kedzie & (Orange) east to 47th/Dan Ryan & (Red) 47th/Dan Ryan & (Red) west to Kedzie & (Orange)	6:00a-8:50p 5:35a-8:30p	6:00a-8:50p 5:35a-8:30p	8:00a-8:50p 7:35a-8:30p
52	<b>Kedzie</b>			
	Kedzie/63rd north to Kedzie/Chicago	4:30a-10:40p	5:00a-10:40p	6:00a-10:20p
	Kedzie/Chicago south to Kedzie/63rd	4:50a-11:00p	5:20a-10:40p	6:10a-10:40p
	• Earlier southbound service from Van Buren/Kedzie on weekdays begins at 3:55am. • Later northbound service to Van Buren/Kedzie until 11:45pm weekdays, 11:55pm Saturdays, Sundays and holidays.			
52A	<b>South Kedzie</b> Earlier northbound service from 79th starting at 03:35 weekdays and 7:00 Sundays. 115th/Springfield north to Kedzie & (Orange)	4:15a-10:10p	4:55a-9:55p	7:45a-8:50p
	Kedzie & (Orange) south to 115th/Springfield	3:55a-10:50p	4:30a-9:40p	7:30a-8:35p
53	<b>Pulaski</b>			
	Between Pulaski Orange & Irving Park Ford City Mall north to Pulaski/Peterson Pulaski/Peterson south to Ford City Mall	All times 3:55a-12:25a 3:55a-11:05p	All times 4:00a-12:15a 3:55a-11:00p	All times 4:00a-12:00m 3:55a-10:55p
53A	<b>South Pulaski</b>			
	Pulaski/81st north to Pulaski Orange	3:40a-12:05a	4:50a-10:35p	5:40a-10:35p
	Pulaski Orange south to Pulaski/81st	4:10a-12:25a	5:20a-11:20p	6:05a-10:25p
	Pulaski/111th north to Pulaski Orange	3:55a-11:50p	5:55a-10:25p	9:00a-10:20p
53A	<b>South Pulaski</b>			
	Pulaski Orange south to Pulaski/111th	4:10a-12:25a	5:20a-11:20p	8:10a-10:25p
	115th/Springfield north to Pulaski Orange	3:50a-11:50p		
	Pulaski Orange south to 115th/Springfield	4:10a-12:25a		
54	<b>Cicero</b>			
	Cicero/24th Place north to Cicero/Montrose Cicero/Montrose south to Cicero/24th Place	4:00a-12:50a 4:00a-12:45a	4:00a-12:40a 4:10a-12:40a	4:00a-12:30a 4:10a-12:35a
54A	<b>North Cicero/Skokie Blvd.</b>			
	Irving/Pulaski (Blue) north to Old Orchard Mall/Skokie Courthouse	6:00a-9:40a & 2:10p-5:45p		
	Old Orchard Mall/Skokie Courthouse south to Irving/Pulaski (Blue)	6:30a-9:35a & 2:00p-6:15p		
	• Southbound service operates from Skokie Courthouse to Dempster-Skokie & (Yellow) until 6:35pm.			
54B	<b>South Cicero</b>			
	Ford City Mall north to Cermak/Kenton Cermak/Kenton south to Ford City Mall	5:05a-11:40p 4:30a-11:05p	4:55a-11:25p 4:20a-10:50p	7:20a-8:00p 6:40a-7:10p
	• Extended service daily for Dart Container shift changes.			
55	<b>Garfield</b>			
	Midway & (Orange) east to Museum of Sci & Ind Museum of Sci & Ind west to Midway & (Orange)	5:00a-2:00a 4:10a-1:10a	5:00a-2:00a 4:10a-1:10a	5:00a-2:00a 4:10a-12:45a
	• Overnight (Owl) buses operate between Museum of Science & Industry and 55th/St. Louis.			
55A	<b>55th/Austin</b>			
	Austin/65th east to Midway & (Orange)	5:30a-8:45a & 3:40p-6:35p		
	Midway & (Orange) west to Austin/65th	5:10a-8:20a & 3:20p-6:10p		
55N	<b>55th/Narragansett</b>			
	Narragansett/63rd east to Midway & (Orange) Midway & (Orange) west to Narragansett/63rd	5:40a-8:25p 5:25a-8:05p	5:50a-7:20p 5:30a-7:00p	
56	<b>Milwaukee</b>			
	Jeff Park & (Blue) south to Washington/Wabash Madison/Wabash north to Jeff Park & (Blue)	4:20a-9:40p 5:10a-10:40p	4:20a-9:40p 5:05a-10:40p	4:20a-9:40p 5:05a-10:30p
57	<b>Laramie</b>			
	Grand/Latrobe south to Cicero/Harrison Cicero/Harrison (Blue) north to Grand/Latrobe	5:40a-9:00p 6:00a-8:20p	6:20a-6:00p 6:35a-6:20p	8:00a-6:00p 8:40a-6:15p
59	<b>59th/61st</b>			
	Midway & (Orange) east to 60th/Stony Island 60th/Stony Island west to Midway & (Orange)	6:05a-8:00p 5:40a-8:10p	7:50a-7:50p 7:45a-8:05p	
60	<b>Blue Island/26th</b>			
	Cicero/24th Pl east to Harbor Drive/Randolph	4:35a-11:00p	4:30a-11:00p	5:20a-11:00p
	Harbor Drive/Randolph west to Cicero/24th Pl	5:35a-11:50p	5:30a-11:50p	6:05a-11:55p
	Overnight (Owl) buses operate between Washington/State and 54th/Cermak & (Pink).			
62	<b>Archer</b>			
	Archer/Harlem north to State/Kinzie State/Kinzie south to Archer/Harlem	4:00a-2:00a 3:30a-1:15a	4:20a-2:00a 4:00a-1:15a	4:30a-2:00a 3:30a-1:15a
	• Overnight (Owl) buses operate between State/Washington and Midway Airport via State, Roosevelt, Halsted, Archer and Cicero.			
62H	<b>Archer/Harlem</b>			
	63rd/Archer east to Midway & (Orange) Midway & (Orange) west to 63rd/Archer	5:15a-8:20p 4:50a-8:00p	5:30a-6:30p 5:25a-6:25p	
63	<b>63rd</b>			
	Between Midway & (Orange) & 63rd/Stony Island	All times	All times	All times
	• Extended to Lakefront (63rd) Weekends and holidays Spring (early April) through Labor Day and daily starting in early June through late August. 9:00am - 9:30pm			
63W	<b>West 63rd</b>			
	63rd/Archer east to Midway & (Orange) Midway & (Orange) west to 63rd/Archer	4:20a-11:00p 4:20a-10:40p	5:05a-11:00p 4:40a-10:40p	7:00a-10:00p 6:40a-9:40p
	• Service on this route is coordinated with Pace Route #366.			
65	<b>Grand/Nordica</b>			
	Grand/Nordica east to Navy Pier Navy Pier west to Grand/Nordica	4:55a-10:00p 4:35a-11:00p	5:00a-10:00p 5:50a-11:00p	6:40a-9:00p 7:30a-10:55p
66	<b>Chicago</b>			
	Chicago/Austin east to Navy Pier Navy Pier west to Chicago/Austin	4:00a-12:00m 5:00a-12:55a	4:10a-11:55p 5:05a-12:55a	4:15a-12:00m 5:10a-12:50a
	• Overnight (Owl) buses operate between State/Washington and Chicago/Austin.			
67	<b>67th/69th/71st</b>			
	Ford City Mall east to 67th/South Shore 67th/South Shore west to Ford City Mall	4:45a-11:20p 5:15a-12:10a	5:00a-11:15p 5:10a-12:10a	6:40a-11:20p 5:45a-12:10a
	• Some eastbound trips serve LaGrada Hospital 6:00am-11:05pm. • Overnight (Owl) service between 69th/Dan Ryan & (Red) and 67th/Jeffery provided by #45 bus.			
68	<b>North Highway</b>			
	Park Ridge Metra south to Jefferson Park & (Blue) Jefferson Park & (Blue) north to Park Ridge Metra	4:50a-9:50p 4:35a-9:30p	4:45a-9:45p 4:30a-9:30p	6:45a-8:15p 6:45a-8:50p
70	<b>Division</b>			
	Division/Austin east to Walton/Dearborn Walton/Dearborn west to Division/Austin	4:40a-10:35p 5:20a-11:20p	5:00a-10:40p 5:40a-11:25p	5:00a-10:40p 5:40a-11:20p
71	<b>71st/South Shore</b>			
	112th/Torrence north to 69th & (Red)	4:45a-11:40p	4:40a-11:40a	5:20a-11:40p
	69th & (Red) south to 112th/Torrence	4:50a-11:50p	5:10a-11:45p	5:40a-11:45p
	73rd/Exchange north to 69th & (Red) 69th & (Red) south to 73rd/Exchange	4:30a-1:05a 4:10a-12:40a	5:05a-1:00a 5:10a-12:35a	5:40a-12:00m 5:40a-12:00m
72	<b>North</b>			
	North/Narragansett east to North/Clark North/Clark west to North/Narragansett	4:10a-12:50a 4:00a-12:45a	4:10a-12:45a 4:00a-12:30a	4:15a-12:40a 4:05a-12:25a
	North/Harlem east to North/Clark North/Clark west to North/Harlem	4:05a-12:45a 4:00a-12:45a	4:10a-11:10p 4:00a-10:10p	4:40a-12:40a 5:55a-12:25a
	• Extended to Lakefront (North Avenue) Weekends and holidays Spring (early April) through Labor Day and daily starting in early June through late August. • Earlier eastbound service from North/Cicero starts at 03:25am daily. • Later evening service from North to Pulaski until 01:30am.			
73	<b>Armitage</b>			
	Grand/Latrobe east to Clark/North Clark/North west to Grand/Latrobe	4:20a-9:40p 5:00a-10:20p	5:20a-6:40p 6:00a-7:30p	6:20a-6:40p 7:00a-7:25p
74	<b>Fullerton</b>			
	Grand/Nordica east to Fullerton/Halsted Fullerton/Halsted west to Grand/Nordica	4:00a-12:00m 4:20a-12:40a	4:00a-12:00m 4:45a-12:40a	5:25a-12:00m 6:50a-12:45a
74H/75th	<b>74th/75th</b>			
	74th/Damen east to 75th/South Shore 75th/South Shore west to 74th/Damen	5:00a-11:00p 5:45a-11:45p	5:00a-11:00p 5:45a-11:45p	5:00a-11:00p 5:40a-11:35p
76	<b>Diversey</b>			
	Diversey/Harlem east to Nature Museum Nature Museum west to Diversey/Harlem	4:50a-11:20p	6:00a-9:20p 5:40a-10:20p	8:00a-7:45p 8:50a-8:40p
	• Later eastbound service from Harlem to Logan Square (Blue) until 12:05am on weekdays, 11:10pm on Saturdays and until 9:35pm on Sundays and holidays.			
77	<b>Belmont</b>			
	Belmont/Harlem and Belmont/Halsted	All times	All times	All times
	Belmont/Cumberland east to Belmont/Halsted Belmont/Halsted west to Belmont/Cumberland	4:05a-2:15a 3:30a-1:35a	4:15a-1:45a 3:10a-12:55a	4:15a-1:45a 3:10a-12:50a
	Belmont/Cumberland east to Lake Shore/Diversey Lake Shore/Diversey west to Belmont/Cumberland	4:25a-11:50p 5:15a-12:45a	4:35a-12:55a 5:35a-12:55a	7:05a-11:50p 7:05a-12:50a



# Quick ride guide

To major attractions from the downtown (Loop) area daily.  
The **Chicago Visitor Center** is located Downtown at Macy's on State Street.  
Please visit [ChooseChicago.com](#) for visitor information.  
Department of Cultural Affairs and Special Events  
hotline: 312-744-3370.

- Adler Planetarium\*\***  
bus 146 south on State

**Chicago Children's Museum\***  
bus 29 north on State or bus 124 east on Washington

**Chicago History Museum\***  
buses 22, 36 north on Dearborn

**Chinatown**  
Red Line train (State Street Subway) south to Cermak-Chinatown or bus 62 south on State

**Field Museum\*\***  
bus 146 south on State

**Frank Lloyd Wright District, Oak Park**  
Green Line train west to Oak Park Ave.

**Garfield Park Conservatory**  
Green Line train west to Conservatory

**Guaranteed Rate Field (White Sox)**  
Red Line (State Street Subway) south to Sox-35th or Green Line (Loop Elevated) train south to 35th-Bronzeville-IT

**Huntington Bank Pavilion at Northerly Island**  
bus 146 south on State

**Lincoln Park Zoo/Conservatory\***  
bus 151 north on Dearborn (or on Michigan north of Washington)

**McCormick Place**  
bus 3 south to Michigan or Green Line to Cermak-McCormick Place

**Midway Airport**  
Orange Line train from Loop Elevated stations

**Museum of Science and Industry**  
bus 6 south on State; Also bus 10 daily Memorial Day through Labor Day
- Navy Pier\***  
bus 29 north on State or bus 124 east on Washington

**North Michigan Ave. shopping\***  
buses 2, 146, 147, 148 north on State; 151 north on Dearborn; or 3 north on Michigan

**Notebaert Nature Museum\***  
bus 151 north on Dearborn (or on Michigan north of Washington)

**Ogilvie Transportation Center (Metra)**  
any bus west on Madison

**O'Hare Airport**  
Blue Line train from Dearborn St. Subway

**Shedd Aquarium/Oceanarium\*\***  
bus 146 south on State

**Soldier Field (Bears)\*\***  
bus 146 south on State; or Red Line train (State St. Subway) south to Roosevelt

**Union Station**  
(Amtrak and Metra) any bus west on Adams

**United Center\***  
bus 20 west on Madison

**Water Tower Place\***  
buses 146, 147, 148, 151 north on State; 151 north on Dearborn; or 3 north on Michigan

**Willis Tower (formerly Sears Tower) Skydeck**  
any bus west on Adams

**Wintrust Arena**  
bus 3 or 4, south on Michigan or bus 1 from Union Station or Green Line to Cermak-McCormick Place

**Wrigley Field (Cubs)**  
Red Line train (State St. Subway) north to Addison

**360 Chicago (formerly John Hancock Observatory)\***  
buses 146, 147, 148 north on State; 151 north on Dearborn

\* Also direct service to this location from Ogilvie Transportation Center and/or Union Station at most times. Call 312-836-7000 for details.  
\*\* Direct service to this location from Ogilvie Transportation Center and Union Station, bus 130 daily, Memorial Day weekend through Labor Day, and bus 128 for Bears games.

# Points of interest

- Allstate Arena, C-1

Baha'i Temple, A-5

Balzekas Museum of Lithuanian Culture, I-4

Brickyard Shopping Center, E-3

Brookfield Zoo, G-2

Chicago History Museum, E-6

Chicago Ridge Mall, J-3

Chicago State Univ., K-7

Chinatown, G-6

Concordia University, F-3

Cook County Courts: Bridgeview, K-3; Chicago at 26th/Columbia, G-5; Maywood, F-2; Skokie, A-4

Copernicus Center, D-4

Credit Union 1 Arena, F-6

Daley College, J-4

Dawson Technical Institute, H-6

DePaul University, Lincoln Park, E-6

DeVry University, D-5

Dominican University, E-3

DuSable Museum, H-7, I-7

Edens Plaza, A-4

Fashion Outlets of Chicago, C-2

Ford City Mall, I-4

Frank Lloyd Wright Historic District, F-3

Garfield Park Conservatory, F-5

Golf Mill Shopping Center, A-2

Greektown, F-6

Harlem/Irving Plaza, D-3

Hines VA Hospital, G-2

Illinois Holocaust Museum & Information Center, A-4

Illinois Institute of Technology, G-6

Illinois Medical District, F-5

Institute for the Study of Ancient Cultures Museum, H-8

International Museum of Surgical Science, E-6

Jane Addams Hull-House Museum, see UIC, F-6

Kendall College, E-6

Kennedy-King College, I-6

Lincoln Park Zoo and Conservatory, E-6

Lincolnwood Town Center, B-5

Loyola Medical Center, G-2

Loyola University, Lake Shore, C-6
- Malcolm X College, F-5

McCormick Place, G-6

Midway Airport, I-4

Moraine Valley College, K-2

Morton College, H-4

Museum of Science & Industry, H-8, I-7

National-Louis University, A-5

National Museum of Mexican Art, G-6

National Veterans Art Museum, D-4

Northeastern Illinois University, C-5

North Park University, D-5

North Riverside Park Mall, G-3

Northwestern University, Evanston, A-6

Notebaert Nature Museum, E-6

Oakbrook Community College, A-1, B-4

O'Hare Airport, C-1

Olive-Harvey College, K-7

Orland Square Mall, L-2

Polish Museum of America, F-6

Prairie Avenue Historic District, G-7

Pullman Community Center, K-7

Pullman National Historic Park, K-7

Rate Field (White Sox), H-6

Ryan Field (Northwestern Univ. Wildcats football), A-5

St. Xavier University, K-5

Seat Geek Stadium, I-3

Smart Museum, H-8

South Shore Cultural Center, I-8

Stephens Convention Center, C-2

Triton College, E-2

Truman College, D-6

United Center (Bulls, Blackhawks), F-5

University of Chicago & Medical Center, H-8, I-7

UIC (University of Illinois at Chicago), F-6

Ukrainian National Museum, F-5

Westfield Old Orchard, A-4

Wintrust Arena (DePaul Univ. Blue Demons basketball, Chicago Sky), G-7

Wrigley Field (Cubs), D-6

Wright College, D-3

# Service changes

- RAIL**

**Green Line**

Austin Main Stationhouse Temporarily Closed

July 14 to approximately December 30 or completion

The Austin Green Line station's main stationhouse will be temporarily closed. Use temporary entrance one block east of the main stationhouse at Mason Street.

**Red Line and Purple Line Express**

New Bryn Mawr, Berwyn, Argyle and Lawrence Red Line Stations Open

Effective Sunday, July 20

New, reconstructed Red Line stations at Bryn Mawr, Berwyn, Argyle and Lawrence will open for service, featuring elevators and escalators, improving accessibility for persons with disabilities, limited mobility and others, and other customer convenient features.

**Note:** The temporary Bryn Mawr and Argyle stations located within one block of the new stations will close.

**Boarding Change at Wilson Red Line/Purple Line Express Station**

Effective Sunday, July 20

The Wilson station's inbound platform will reopen, and will resume operating as a two-platform transfer station due to the reopening of the two west tracks between Thorndale and Wilson stations.

**BUS**

Frequent Network 10 min or better, all day

Effective August 17

Four more routes were added to the Frequent Network to provide bus service improvements on weekends, evenings and midday to better serve riders. The latest routes include the **#53 Pulaski**, **#55 Garfield**, **#77 Belmont** and **#82 Kimball/Homan**. Buses on these routes will operate every 10 minutes or better along the entire route. Additional bus routes will be added to the Frequent Network throughout 2025.

Visit [transitchicago.com/frequent](#)

**#53A South Pulaski Route Change**

Effective August 17

#53A service will begin/end at the Pulaski Orange Line station and will no longer operate on Pulaski between the Orange Line and 31st Street.

**#53 Pulaski Route Change and Night Owl Service Extension**

Effective August 17

#53 service will be extended to Ford City, making all stops previously served by route #53A between 31st and 76th streets. Service will operate via 76th to Ford City. All #53 Night Owl Service trips between 12am and 4:30am will be extended south from Pulaski/Harrison to the Pulaski Orange Line station.

**#82 Kimball/Homan Route Extension**

Effective August 17

#82 service will now begin and end all trips at 31st/Pulaski instead of at Central Park/31st.

**#93 California/Dodge**

Effective August 17

#93 service will now begin operating on Sundays in addition to existing service on weekdays and Saturdays.





