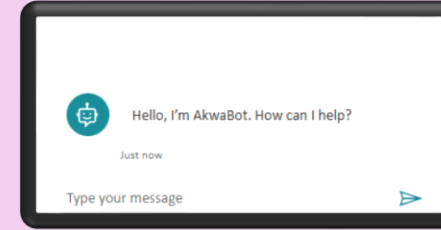
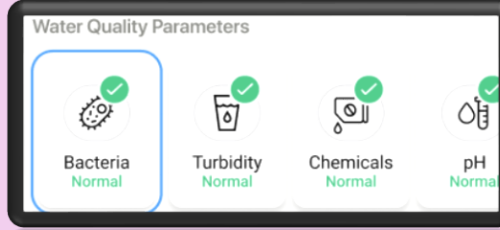
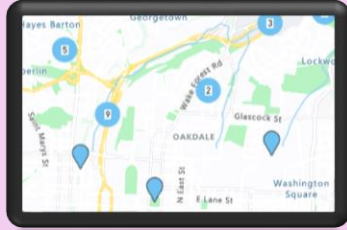


## Bing Maps Spatial Services

User requests Water  
reservoirs for selected /  
current location



Visualise trend of  
different  
parameters

DV virtual table:  
{Water quality parameters,  
flags, aggregated quality  
score, last verification}

Queries stored  
data for specified  
geo coordinates

Cog. Search + OpenAI

Predict future  
Water quality

Azure ML

Water quality  
data in ADLS