



Welcome to PADMA MULTIPURPOSE BRIDGE PROJECT

The Padma Bridge is a multipurpose road-rail bridge across the Padma River to be constructed in Bangladesh. When completed it will be the largest bridge in Bangladesh and the first fixed river crossing for road traffic. It will connect Louhajang, Munshiganj to Shariatpur and Madaripur, linking the south-west of the country, to northern and eastern regions.



General Information

Padma Multipurpose Bridge

Main Bridge Length: 6.15 km
Viaduct: 3.148 km (Road), 532 m
(Rail)
Approach Road: 12 km

Read more +



General Information

Padma Multipurpose Bridge

Main Bridge Length: 6.15 km
Viaduct: 3.148 km (Road), 532 m
(Rail)
Approach Road: 12 km

Read more +



General Information

Padma Multipurpose Bridge

Main Bridge Length: 6.15 km
Viaduct: 3.148 km (Road), 532 m
(Rail)
Approach Road: 12 km

Read more +

Recent Photos

Some latest project pictures



Opening Ceremony of Padma Bridge

Opening Ceremony of Padma
Bridge



Erection 05 Nos. Span on Pier 7A to 7F.jpg

Padma Bridge 1st Span 7A Erection
on P37 & P38, 2nd Span 7B
Erection on P38 and P39, 3rd Span
7C Erection on P39 and P40, 4th
Span 7E Erection on P40 and P41
and 5th Span 7F Erection on P41
and P42



Erection 05 Nos. Span on Pier 7A to 7F.jpg


Main Bridge 05 Nos. Span erection
on Pier P37 to P42


NEWS & EVENTS


[CLICK HERE TO VIEW ALL!](#)


Notice for 11 to 20 grade exam_pmbp

CONTACT US

 Address: Office of the Project Director Padma Multipurpose Bridge
Project 4th floor, Setu Bhaban, New Airport Road, Banani, Dhaka-
1212

 Telephone: +880 2 55040451

 Fax: +880 2 55040477

 Email: padmabridgeweb@gmail.com

IMPORTANT LINKS

- [Prime Minister's Office](#)
- [PMIS](#)
- [Bangladesh Bridge Authority](#)
- [Bridges Division](#)
- [Roads and Highways Department](#)
- [Cabinet Division](#)
- [Ministry of Public Administration](#)
- [National Web Portal](#)