

Erthquakes report

Type of event

Όλες

▼

Alert

Όλες

▼

Magnitude type

Όλες

▼

Month

Jan

Feb

Mar

Apr

May

Jun

Jul

Aug

Sep

Oct

>

Year

2018

2019

2020

2021

2022

2023

Number of events

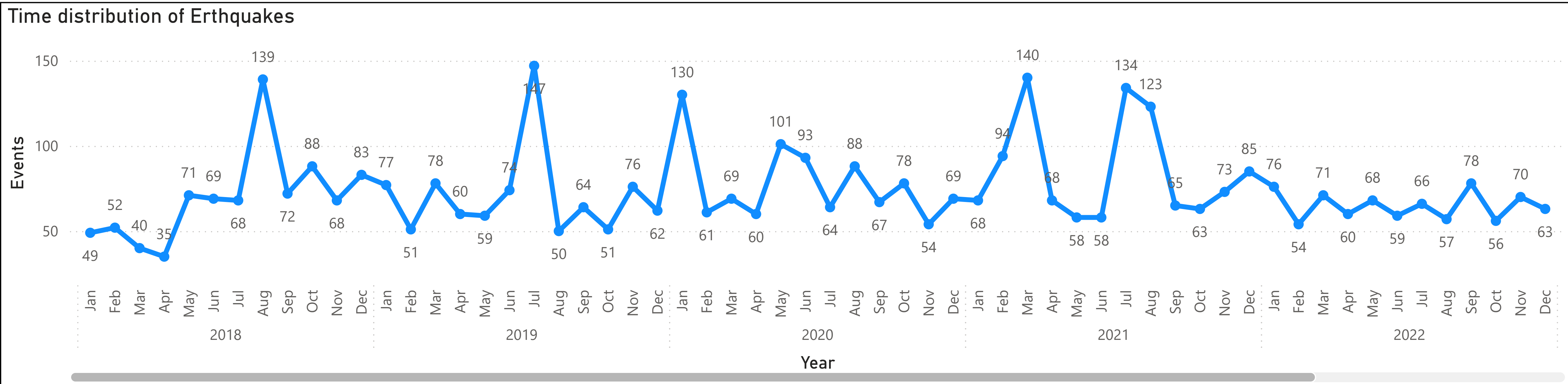
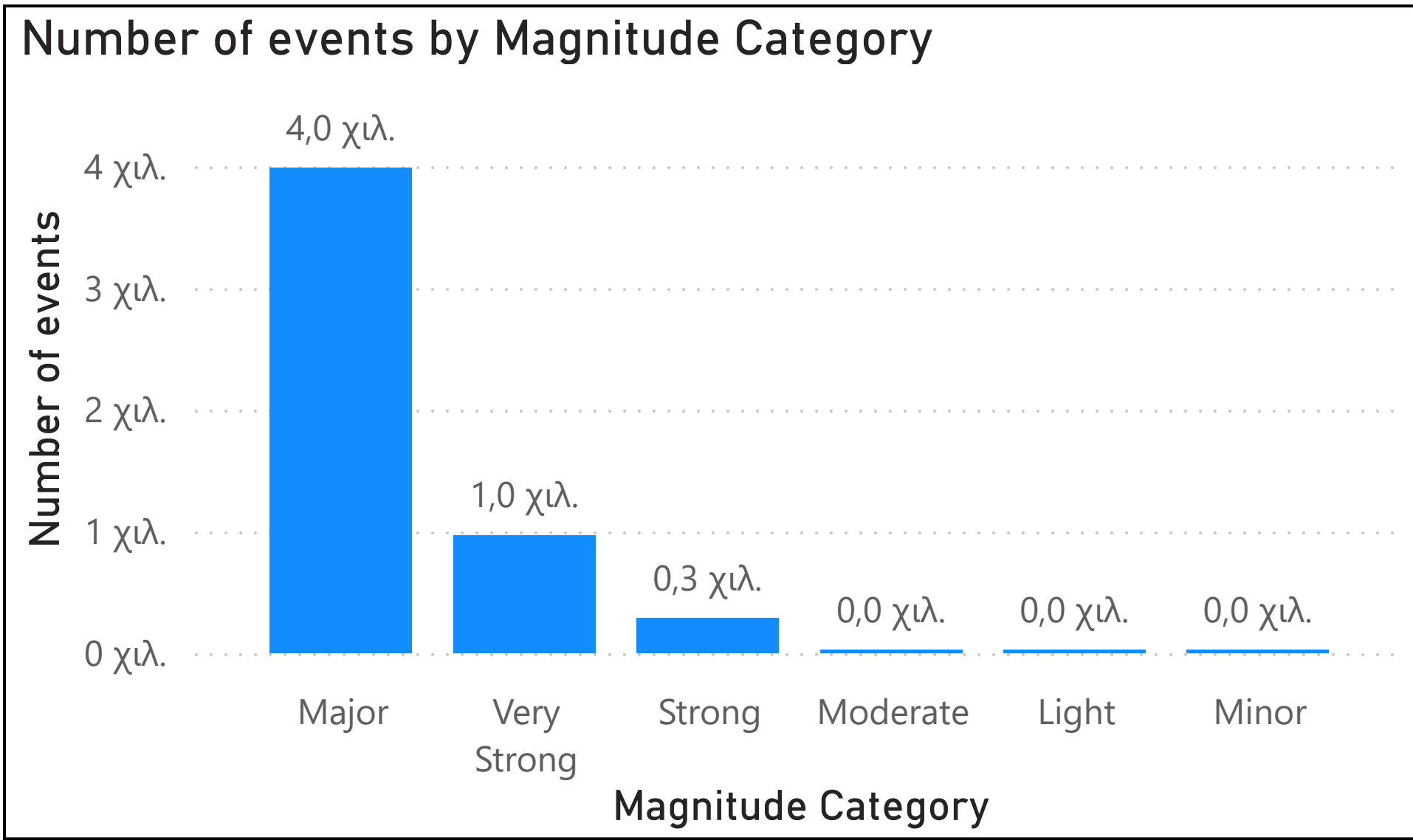
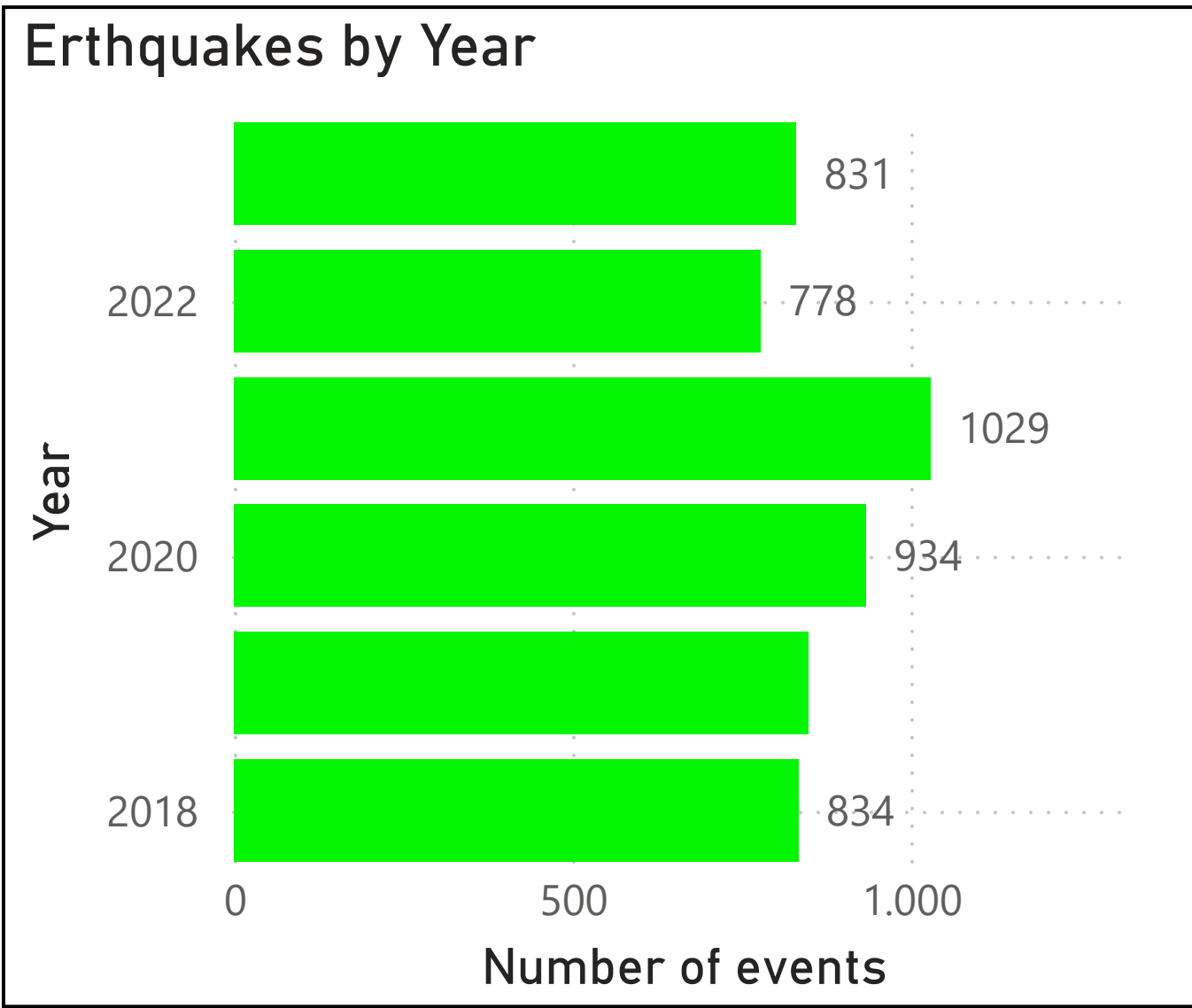
5255

Most frequent alert

green

Max magnitude

8,20



Erthquakes report

Type of event

Όλες

Alert

Όλες

Magnitude type

Όλες

Month

JanFebMarAprMayJunJul

Year

201820192020202120222023

Events by country

country

Alaska555

Indonesia335

CA291

Papua New Guinea219

Philippines188

Hawaii160

Tonga152

Japan149

Πλήθος type

0200400600

Events by city

city

Kaktovik99

Mina73

Volcano69

Chignik52

Hihifo47

Petrolia45

Tadine42

Kokopo41

Πλήθος type

050100

Number of erthquakes by alert type

green

5,07 χιλ.

mag	year	month	abbrev	mag	sig	rms	sources	types
0,20	2019	Feb		0,20	1	0,65	,ak,	,losspager,origin,phase-data
1,51	2018	Jul		1,51	35	0,16	,hv,us,	,losspager,origin,phase-data
2,45	2020	Jan		2,45	92	0,23	,us,pr,	,losspager,origin,phase-data
2,52	2020	Jan		2,52	98	0,16	,us,pr,	,losspager,origin,phase-data
2,63	2020	Jan		2,63	106	0,16	,us,pr,	,losspager,origin,phase-data
2,67	2018	May		2,67	110	0,08	,hv,us,	,losspager,origin,phase-data
2,87	2018	May		2,87	127	0,09	,hv,	,losspager,origin,phase-data
3,20	2019	Mar		3,20	158	0,44	,ak,us,	,losspager,origin,phase-data
3,20	2019	May		3,20	158	0,63	,ak,us,	,losspager,origin,phase-data
3,36	2018	Jun		3,36	174	0,07	,hv,us,	,losspager,origin,phase-data
3,39	2018	Jun		3,39	177	0,10	,hv,	,losspager,origin,phase-data
3,50	2019	Jan		3,50	188	0,75	,ak,us,aacse,	,losspager,origin,phase-data

Tsunami occurrence

0

1

4,65 χιλ.
(44,26%)

0,6 χιλ.
(5,74%)

4,65 χιλ.
(44,26%)

Erthquakes location and magnitude



alert

green

orange

red

yellow