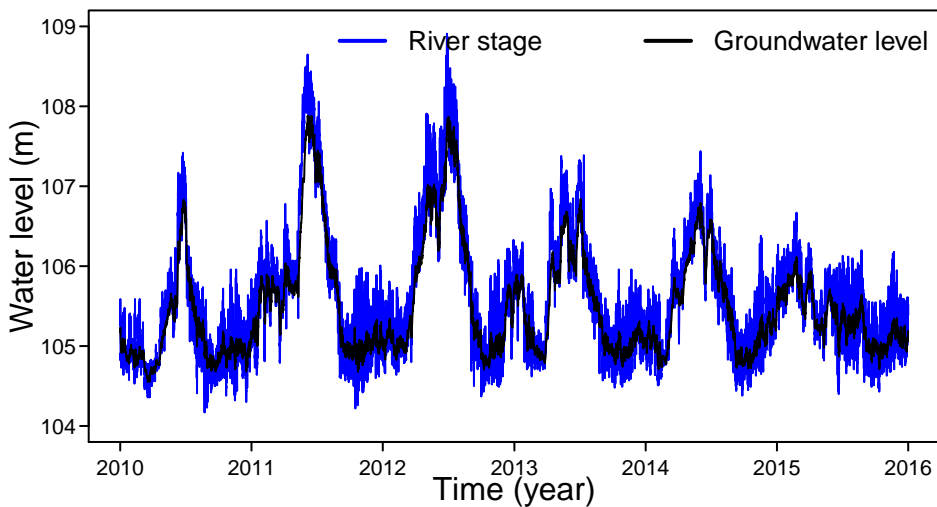
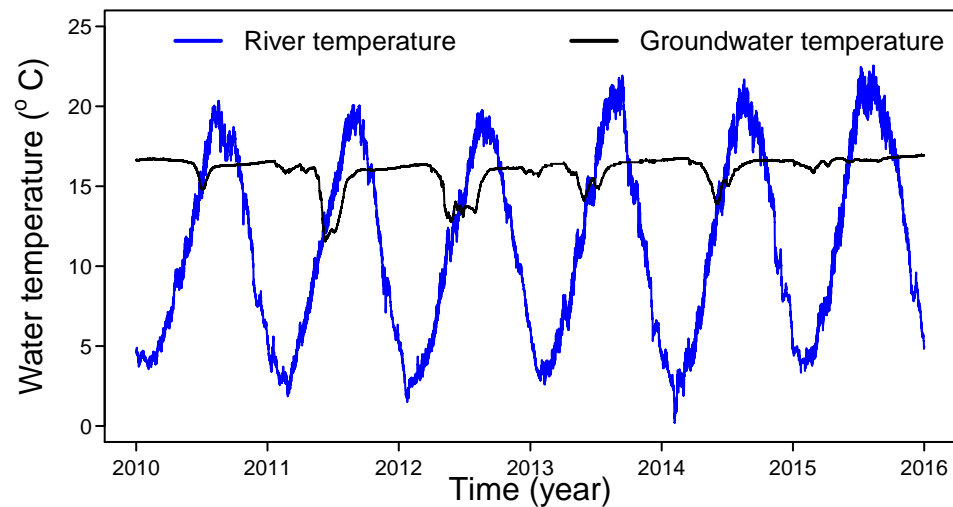


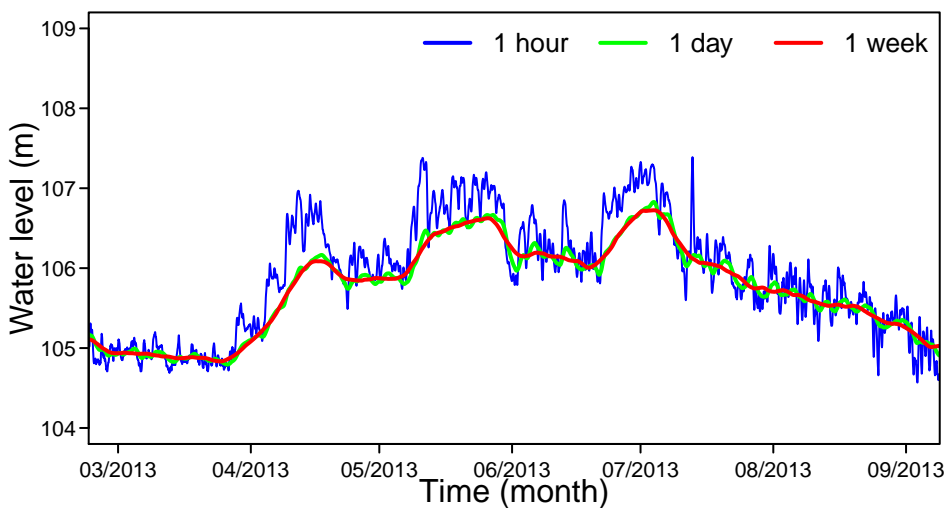
(a) Monitored river stage and groundwater level



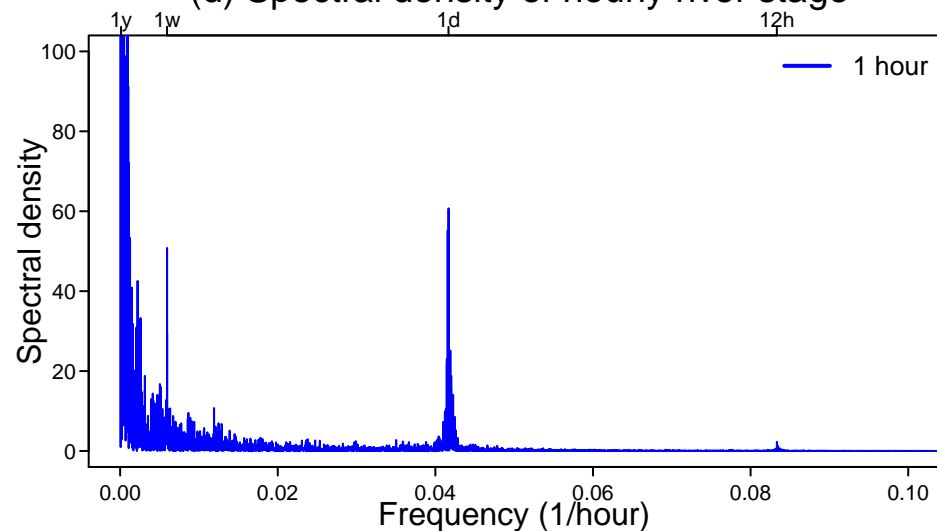
(b) Monitored river and groundwater temperature



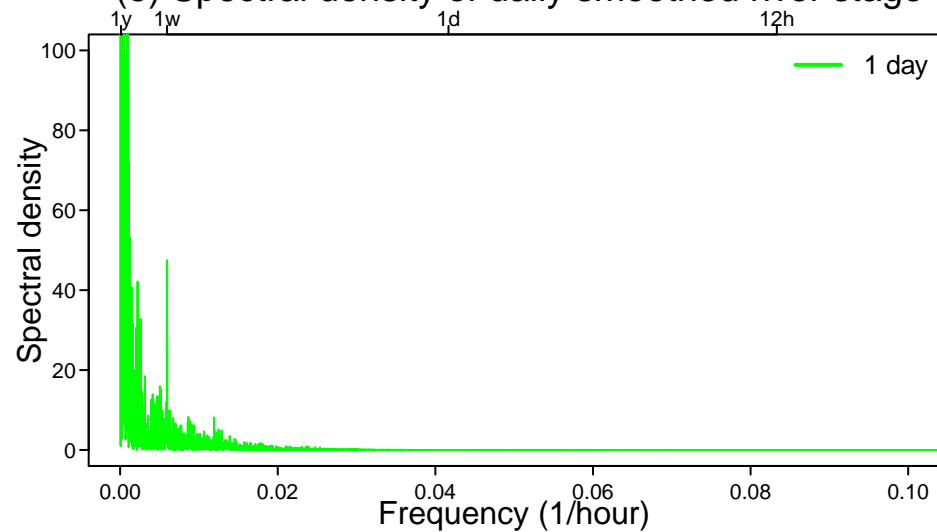
(c) Original/smoothed river stage



(d) Spectral density of hourly river stage



(e) Spectral density of daily smoothed river stage



(f) Spectral density of weekly smoothed river stage

