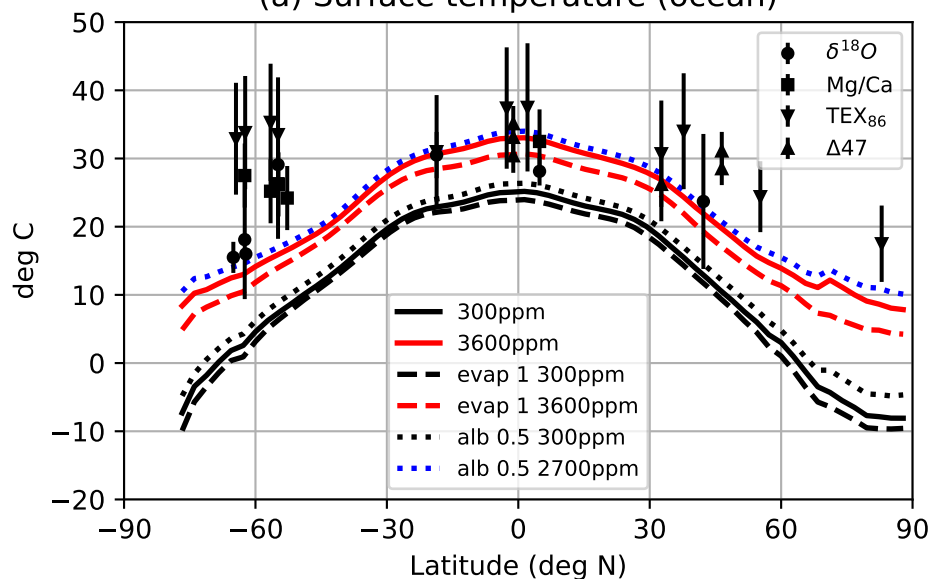
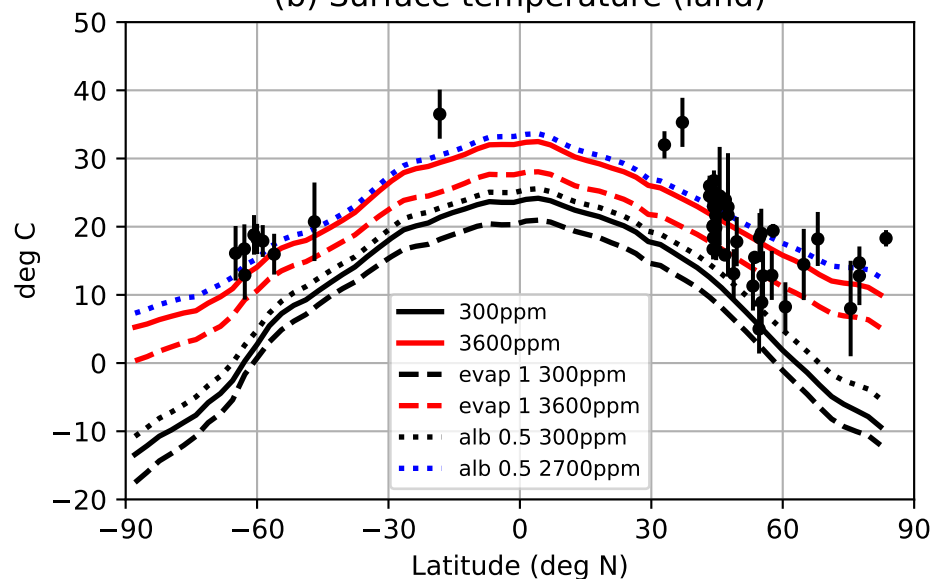


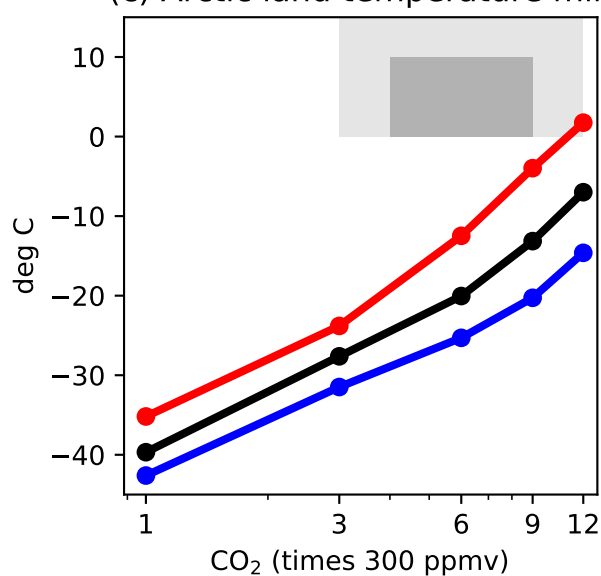
(a) Surface temperature (ocean)



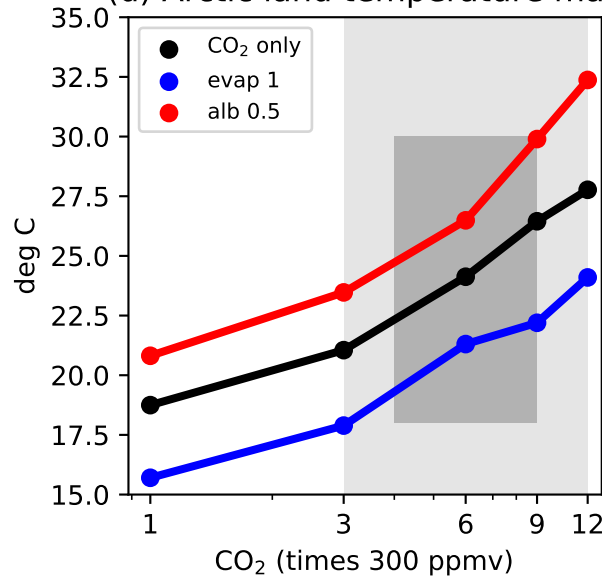
(b) Surface temperature (land)



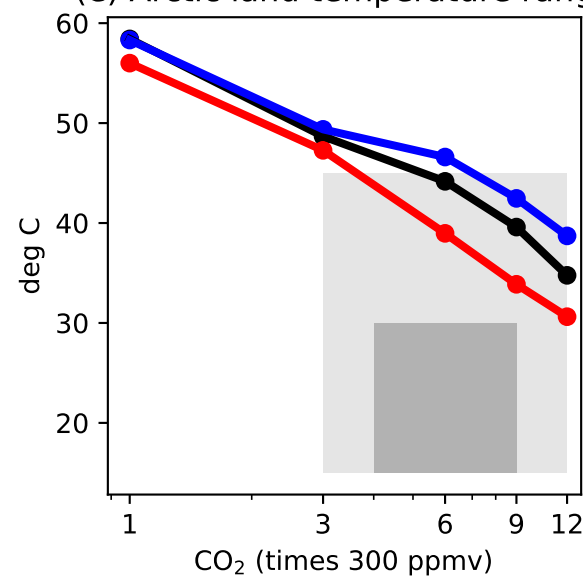
(c) Arctic land temperature min



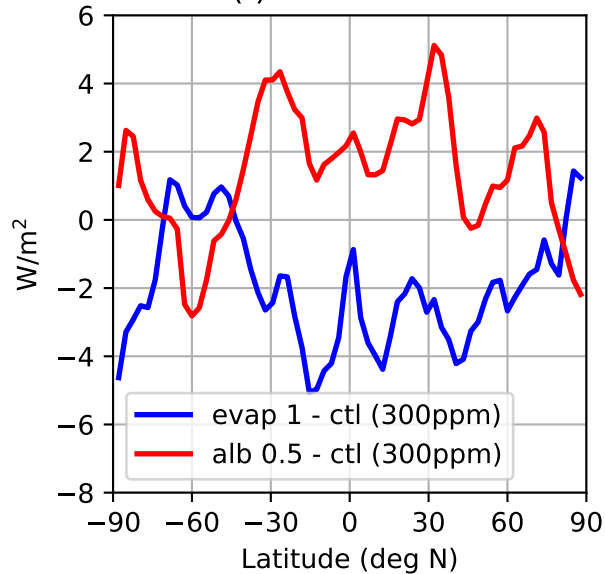
(d) Arctic land temperature max



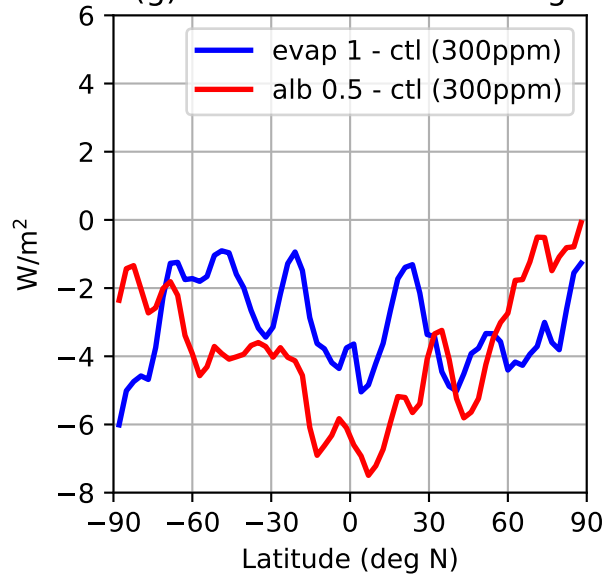
(e) Arctic land temperature range



(f) TOA net SW



(g) Cloud Radiative Forcing



(h) Vertical sum of humidity

