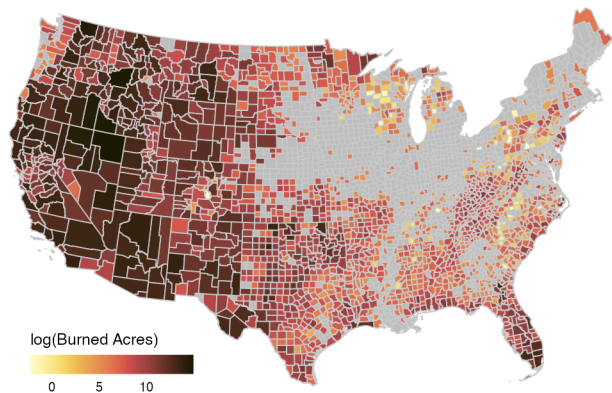
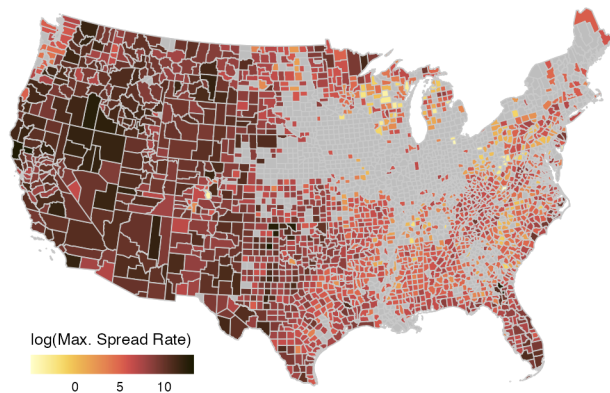


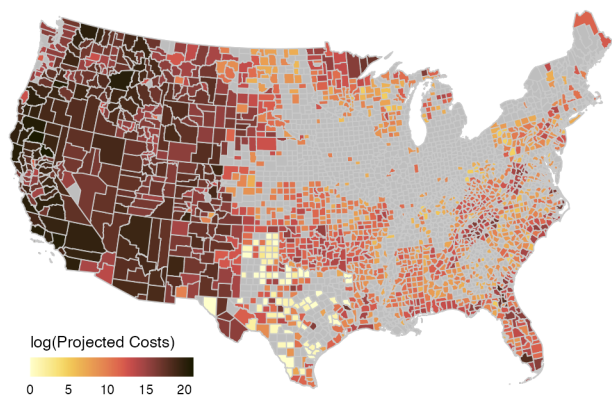
(a) Burned area (acres)



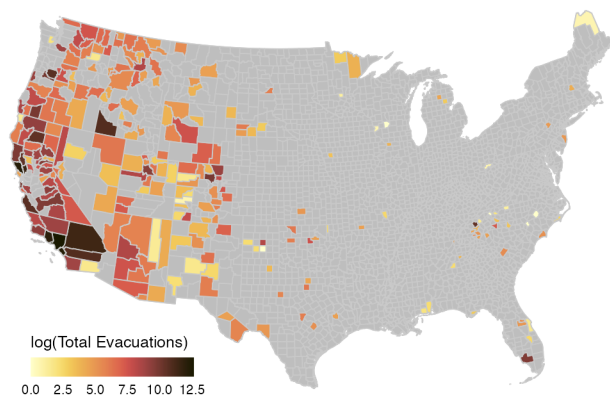
(b) Max spread rate (acres/day)



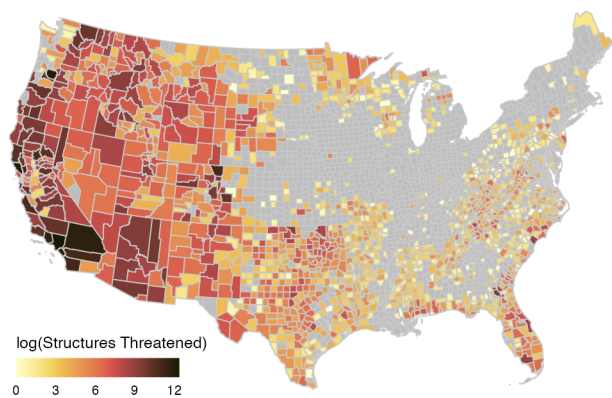
(c) Projected IM costs (\$)



(d) Total evacuations (2014-2020)



(e) Total structures threatened



(f) Total structures destroyed

