


Site Visit

General information

Date	2023-06-27
Time-in	14:46 (-7 GMT)
Field crew members	NHG002, NHG003, NHG005
Station code	Not listed
Enter station code	01FW001
Photo of site upon arrival	

Objectives

Is this a new site?	Yes
Is this a weather station?	No
Is this a telemetry visit?	
Are data being downloaded?	Yes



Site Visit

Are equipment being deployed?	Yes
Are equipment being retrieved?	Yes

Subforms

Data download

General information

Equipment code for logger	NHG0124
Did you successfully pull the data?	Yes
Enter the file name	01FW001_20230627
Upload the data file	Click to Download
Comments	Batter dead bringing back to lab for download, replaced logger

Data details

Record start date	2022-08-03
Record start time	15:00 (-7 GMT)
Record end date	2023-05-07
Record end time	16:30 (-7 GMT)
Are there any issues with the data?	Yes
Comments	actually goes till 23:30 but fastfield wont let me submit since its 16:30 when im doing this

Deployed equipment - # 1

Deployment information

Is this a logger?	Yes
Equipment code - logger	NHG0124
Equipment code - sensor	
Height/Depth	100.0cm
Logging interval	15minutes
Logging start date	2023-06-27
Logging start time	00:49 (-7 GMT)

Site Visit

Deployment photo	
Comments if needed	Battery dead bringing back to lab, do not know logging start date/time

Deployed equipment - # 2

Deployment information

Is this a logger?	Yes
Equipment code - logger	NHG0017
Equipment code - sensor	
Height/Depth	100.0cm
Logging interval	15minutes
Logging start date	2023-06-27
Logging start time	16:00 (-7 GMT)

Site Visit

Deployment photo



Comments if needed

NA


Retrieved equipment

Deployment information

Is this a logger?	Yes
Equipment code - logger	NHG0124
Equipment code - sensor	



Site Visit

Photo	
Reason for retrieval	Battery dead, bringing back to lab
Comments	need to add photo

New site

General information

Station type	Water Temperature
Station name	Kuzkwa
Station code	01FW001
Owner	Northern Hydrometeorology Group
Specify owner	

Location information

Elevation	761m
Latitude	54.7973N
Longitude	-124.6928W
Spatial reference	WGS 84

Site information

Site description	Logger is in line with Boulder in middle of creek, lots of brush
------------------	--

Site Visit

Multi Photo




jade and Dylan at site with Boulder in background

Site Visit



logger in water circled

Site Visit



Comments	NA
----------	----

Future Tasks

Are future tasks required?	Yes
List of future tasks	download data, fix pictures in inventory and retrieval forms and add serial number to inventory of NHG0124

Closing information

Comments, if needed	
Photos	
Time-out	15:00 (-7 GMT)