

CUSTOMS

To Richford
DONT go this way

89.1
kms.

This turnoff is after
the village. Ignore
Richford signs in
Freilighsburg.

237

Freilighsburg

237

73.6
kms.

Bedford bypass
Rue Victoria nord



202

Victoria
Bridge

68.3
kms.

First
right

Bedford

MATTRESS
STORE

64.7
kms.

Chemin
Duhamel
Riceburg

235



Shell station

62.0
kms.

Notre Dame
de Stanbridge

St-Alexandre

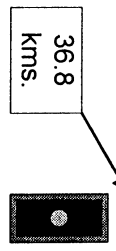
35

St-Jean

35

16.9
kms.

St-Jean
Exit



36.8
kms.

1st Traffic
light

Eastern Twps Autoroute #10

Champlain Bridge

BEDFORD ALTERNATE
If you miss Duhamel Riceburg
turnoff, go through Bedford
To # 202
east
From # 235
Mileage checkpoints
now unusable

IN FREILIGHTSBURG
To # 237 south
& Border
Restaurant
2 Clochers
From # 237

See Reverse
for U.S. route

NOTE:
Set trip odometer to
0 at foot of bridge
(opposite N.Y. Interstate 87
turnoff)
to follow km checkpoints on this
map.

Gilles Caron
January 1995
Updated Apr '01

JAY PEAK

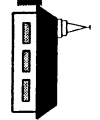
Alpine Haven

Big Sign



242

Belfry Restaurant



116.0 kms.

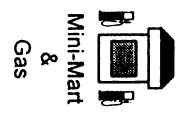
Montgomery Center

118

Montgomery Village

111.5 kms.

Turn right immediately after Black Lantern Inn



Mini-Mart & Gas


Turn left and right immediately in East Berkshire

118

East Berkshire

118

108



CUSTOMS



108

108 breaks off
DO NOT go this way

