

Copyright © 2022 by Betty Chambers and www.RVingwithBikes.com.

All Rights Reserved.

No part of this publication can be reproduced, distributed or transmitted in any form by any means, including photocopying, recording, or other electronic or mechanical means, without prior written permission of the publisher, except as permitted by U.S. copyright law. For permission requests, contact Betty Chambers at dcbc3705@gmail.com.

Disclaimer

The information in this guide has been assembled by my personal experience, recommendations from others, and extensive online research. As such, while efforts have been made to ensure accurate information, it is possible some errors may exist in the guide. No liability is assumed for any losses or damages due to the information provided.

In addition, this Directory of Campgrounds with RV Hook Ups and Easy Access to Paved Bike Trails is not all inclusive. This first edition is a starting point of centralizing this information. Updates will be made as they become available, and new editions will be published as needed.

Readers are encouraged to report any inaccuracies by emailing dcbc3705@gmail.com. Readers are also encouraged to submit additional locations for consideration to be included in future updates. Lastly, if you like this ebook and find it to be of good value, please consider writing a review on Amazon. I would sincerely appreciate it.

Dedication

This book is dedicated to all those who work in the camping and recreational trail services.

Your hard work and efforts bring so much joy to those of us who love to travel.

You have made our lives better.

Thank you.

Table Of Contents

Disclaimer	1
Dedication	3
Is This Book For You?	13
About the Campgrounds	14
About The Trails	16
About The Bikes	17
Part 1 - Campgrounds with Full Hook Ups	18
Alabama	18
Arkansas	22

Arizona	24
California	27

Colorado	38
Delaware	46
Florida	48
Georgia	62
Idaho	64
Illinois	67
Indiana	73
Iowa	77
Kansas	89
Kentucky	91
Louisiana	93
Maine	95

Massachusetts	96
Michigan	98
Minnesota	111
Mississippi	121
Missouri	122
Montana	130
Nebraska	131
Nevada	136
New Hampshire	137
New Jersey	139
New York	141
North Carolina	147

Ohio	148
Oklahoma	153
Oregon	158
Pennsylvania	163
South Carolina	167
South Dakota	169
Tennessee	176
Texas	178
Utah	182
Vermont	189
Virginia	191
Washington	196

West Virginia	202
Wisconsin	204
Part 2 - Campgrounds with Partial Hook Ups	206
Arizona - Partial Hook Ups	206
Arkansas - Partial Hook Ups	207
California - Partial Hook Ups	208
Colorado - Partial Hook Ups	210
Delaware - Partial Hook Ups	214
Florida - Partial Hook Ups	215
Georgia - Partial Hook Ups	223
Idaho - Partial Hook Ups	224
Illinois - Partial Hook Ups	225

Indiana - Partial Hook Ups	228
Iowa - Partial Hook Ups	232
Kansas - Partial Hook Ups	239
Kentucky - Partial Hook Ups	240
Louisiana - Partial Hook Ups	241
Maine - Partial Hook Ups	242
Massachusetts - Partial Hook Ups	243
Michigan - Partial Hook Ups	245
Minnesota - Partial Hook Ups	250
Mississippi - Partial Hook Ups	259
Missouri - Partial Hook Ups	260
Nebraska - Partial Hook Ups	263

New York - Partial Hook Ups	266
Ohio - Partial Hook Ups	267
Oregon - Partial Hook Ups	270
Pennsylvania - Partial Hook Ups	272
South Carolina - Partial Hookups	274
South Dakota - Partial Hook Ups	275
Tennessee - Partial Hook Ups	278
Texas - Partial Hook Ups	280
Utah - Partial Hook Ups	282
Vermont - Partial Hook Ups	284
Washington - Partial Hook Ups	285
West Virginia - Partial Hook Ups	287

Wisconsin - Partial Hook Ups	288
Part 3 - Campgrounds with No Hookups	292
Arizona - No Hookups	292
Florida - No Hookups	293
Tennessee - No Hookups	294
Utah - No Hookups	295
Part 4 - Campgrounds with Great Riding but No Trail	296
Indiana - No Trail	296
Tennessee - No Trail	297
Part 5 - Over 55 Campgrounds	298
Arizona - Over 55	298
Appendix 1 - Articles About Ebikes	300

Appendix 2 - Recommended Products	301
Be Part of the Next Edition!	302
Thank You	303
About the Author	304

Is This Book For You?

Welcome to the wonderful world of RVing with Bikes.

My husband, Dan, and I enjoy traveling in our 2529RG Winnebago Minnie travel trailer. We love seeing this great country of ours, and we like doing it with all the comforts of our own travel trailer. We enjoy the amenities and the atmosphere of campgrounds. But at our age, we don't want to rough it. We prefer campgrounds which offer full hook ups.

We also like bike riding. So, we usually bring our bikes along on our trips. In 2021, we bought ebikes, and that is when our love for combining RVing and bike riding really took off.

What we like best is to ride our bikes right from our travel trailer onto a paved trail. However, I couldn't find any single resource which could direct me to campgrounds which offered easy access to paved bike trails. By easy access, I mean that you can ride your bike from the campground to the paved (or hard surfaced) trail. You do not have to ride your bike on a busy road to get to the trail nor do you have to transport your bike to the trail using a bike rack. Simply get on your bike at the campground and ride to the paved or hard surfaced trail.

If you love RVing as much as we do, and I'm guessing you do, and you enjoy bike riding, you'll likely agree that it just doesn't get any better than combining these two activities. The idea of this book is to help you do just that.

About the Campgrounds



The main focus of this book will be on campgrounds, public or private, which offer full or partial hook ups with easy access to paved or hard-surfaced bike trails. The first section of the book lists campgrounds with full hook ups. The listing of campgrounds with partial hook ups with easy access to paved bike trails is located in Part 2.

Not included in the Directory are campgrounds which advertise a "ten year rule." Also, not included are military campgrounds; although, military service is very much appreciated. Campgrounds which advertise as First Come, First Served are noted as such. There is a limited listing of campgrounds which are restricted to those 55 and over. These listings can be found in the "Appendix - Exceptions to the Rules" section.

For each campground listed, I have included the state, the city, the type of campground and the campground's exact name which is linked to its web address. I encourage you to research the campgrounds you are interested in to be sure the campground meets your standards.

If Dan and I have camped at a specific location and I have written a blog post about it, I have included a link to my blog post about our activities there and in the surrounding area. Perhaps this will give you some tips or ideas about what you'd like to do while visiting the area.

About The Trails



Dan and I like to ride on trails which are paved or have a solid surface, such as crushed limestone. As such, these are the type of trails which will be the focus of this guide. I will include the name of the trail which is linked to its web address. Notes will indicate the general length of the trail, giving the reader a general idea if the riding is limited or may connect to a larger system of trails. Trails which are a minimum of about one mile will be included in the listings. I encourage you to check the trail's website for any current closures or restrictions.

This guide will not include mountain biking trails. Nor will this guide include trails or routes which are a dedicated lane on a road. However, if a campground has easy access to mountain biking trails, this may be mentioned as additional information in the notes provided about each location.

About The Bikes



While Dan and I like to ride ebikes, a guide to trails would, of course, be applicable to both traditional bikes as well as ebikes. I encourage you, though, to review any local restrictions with regards to ebikes. And, whether you ride a traditional bike or an ebike, always wear your helmet. If you're anything like Dan and I, you need your head and brain in tact.

Part 1 – Campgrounds with Full Hook Ups

Alabama



Dauphin Island, AL (A)

Campground: [Dauphin Island Campground](#).

Hookups: Full

CG Notes: City Park.

Trail: [Dauphin Island Bike Trail](#).

Trail Notes: This is a 3.5 mile paved trail (one way) which goes alongside the campground. The trail does extend beyond but is a wide bike lane on the road.

Eufaula, AL (C)

Campground: [Lake Eufaula Campground](#).

Hookups: Full

CG Notes: RV Park.

Trail: [Yololo Micco Hike and Bike Trail](#).

Trail Notes: This trail is approximately 6 miles.

Gulf Shores, AL (B)

Campground: [Doc's RV Park](#).

Hookups: Full

CG Notes: RV Park.

Trail: [Fort Morgan Road Trail](#).

Trail Notes: The campground is located 0.3 miles from the Fort Morgan Road Trail . This is an asphalt trail and is over 5 miles long. It is currently being extended another 5 miles. You can also ride east, cross Highway 59 at a stoplight with a cross walk and access the 28 miles of trails in Gulf State Park.

Gulf Shores, AL (B)

Campground: [Gulf State Park](#).

Hookups: Full

CG Notes: State Park. There are 496 full hook up campsites in the park. Even so, you'll want to get your reservation early, as this is a very popular park.

Trail: [Bike Trail System in the park](#).

Trail Notes: The 28 miles of bike trails in the park are paved.

Related Blog Post: [Gulf State Park – #1 Activity](#)

Gulf Shores, AL (B)

Campground: [Island Retreat RV Park](#).

Hookups: Full

CG Notes: RV Park.

Trail: [Fort Morgan Road Trail](#).

Trail Notes: The campground is adjacent to the Fort Morgan Road Trail which is an asphalt trail and is over 5 miles long. It is currently being extended another 5 miles. You can also ride east, cross Highway 59 at a stoplight with a cross walk and access the 28 miles of trails in Gulf State Park.

Orange Beach, AL (B)

Campground: [Sun Outdoors Orange Beach](#).

Hookups: Full

CG Notes: RV Park.

Trail: [Gulf State Park trail system](#).

Trail Notes: This campground has direct access to the 28 miles of bike trails in Gulf State Park. The trails are paved.

Contributor: Thanks to Tony from Huntsville, AL for emailing in this location!

Arkansas



Little Rock, AR (B)

Campground: [Downtown Riverside RV Park](#).

Hookups: Full

CG Notes: City Park.

Trail: [Arkansas River Trail](#).

Trail Notes: The campground is adjacent to the Arkansas River Trail. This is a 17 mile paved trail which connects to an 88 mile multi-use loop.

Morrilton, AR (A)

Campground: [Petit Jean State Park](#).

Hookups: Full

CG Notes: State Park.

Trail: [CCC Hike & Bike Trail](#).

Trail Notes: The CCC Hike & Bike Trail connects the campground to the park's lodge. This trail is paved and is 1.75 miles.

North Little Rock, AR (B)

Campground: [Burns Park Campground](#).

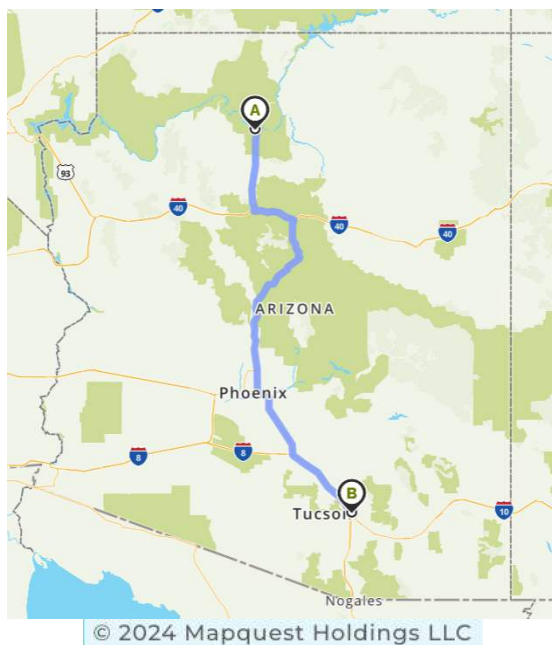
Hookups: Full

CG Notes: City Park. Call (218) 632-2753 to make a reservation. Note: This campground is temporarily closed. Please call for information. (3/3/2024)

Trail: [Arkansas River Trail](#).

Trail Notes: The campground is about 300 feet from a trail which connects to the Arkansas River Trail. This is a 17 mile paved trail which connects to an 88 mile multi-use loop.

Arizona



Grand Canyon, AZ (A)

Campground: [Trailer Village RV Park](#).

Hookups: Full

CG Notes: National Park. Grand Canyon National Park.

Trail: [Hermit Road Greenway Trail](#).

Trail: [Grand Canyon Greenway Trail](#).

Trail Notes: Hermit Road Greenway Trail and Hermit Road are on the South Rim. Hermit Road Greenway is 2.8 miles of paved path. The Grand Canyon Greenway Trail is 13 miles of paved trails.

Tucson, AZ (B)

Campground: [Crazy Horse RV Park](#).

Hookups: Full

CG Notes: RV Park.

Trail: [Chuck Huckelberry Loop](#).

Trail Notes: The campground is a 0.6 mile bike ride on quiet side roads to the Julian Wash Greenway which is part of the Chuck Huckelberry Loop. The Loop is approximately 137 miles of paved paths and shared bike lanes with more to be completed.

Tucson, AZ (B)

Campground: [Tuscon KOA Resort](#).

Hookups: Full

CG Notes: RV Park.

Trail: [Chuck Huckelberry Loop](#).

Trail Notes: The Chuck Huckelberry loop is approximately 137 miles of paved paths and shared bike lanes with more to be completed.

Tucson, AZ (B)

Campground: [Sentinel Peak RV Park](#).

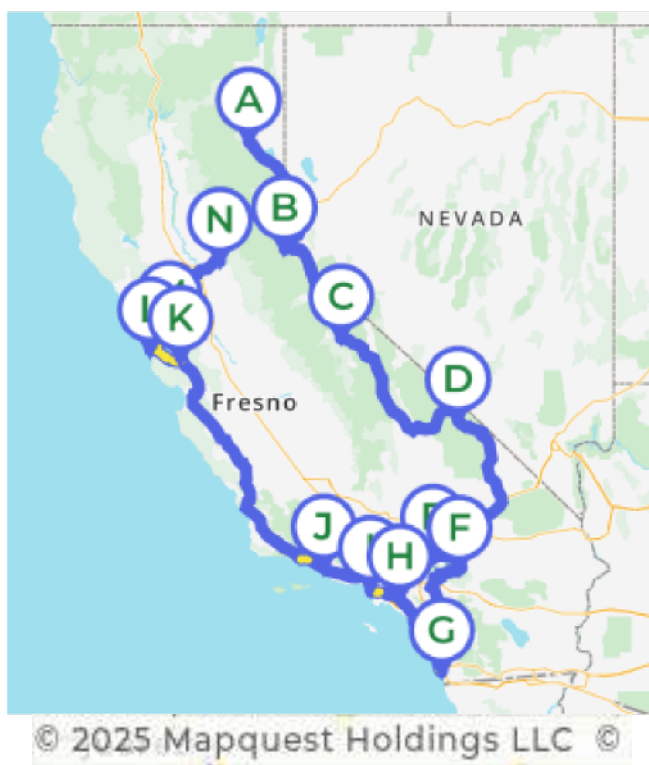
Hookups: Full

CG Notes: RV Park.

Trail: [Chuck Huckelberry Loop](#).

Trail Notes: The campground is 0.4 mile from the entrance to the Diamond Street Loop. This is a trail segment which considered to be part of the Chuck Huckelberry Loop.

California



Anaheim, CA (H)

Campground: [Canyon RV Park](#).

Hookups: Full

CG Notes: RV Park.

Trail: [Santa Ana River Trail](#).

Trail Notes: The campground is next to the Santa Ana River Trail. This is currently a 60 mile paved trail.

Big Bear City, CA (F)

Campground: [Serrano Campground](#).

Hookups: Full

CG Notes: San Bernardino National Forest.

Trail: [Alpine Pedal Path](#).

Trail Notes: The Alpine Pedal Path is a 5.2 mile asphalt trail. There are lots of bike trails in the area.

Castro Valley, CA (M)

Campground: [Anthony Chabot Regional Park Campground](#).

Hookups: Full

CG Notes: County Park.

Trail: [Paved trail around Lake Chabot](#).

Trail Notes: The paved trail around the lake is 3.52 miles. The park does contain mountain biking trails.

Death Valley, CA (D)

Campground: [Furnace Creek Campground](#).

Hookups: Full

CG Notes: Death Valley National Park.

Trail: [One mile campground trail](#).

Granite Bay, CA (N)

Campground: [Beals Point Campground](#)

Hookups: Full

CG Notes: Folsom Lake State Recreation Area.

Trail: [Paved and off-road biking trails](#).

Trail Notes: There are miles of both paved and off-road biking trails within the State Recreation Area.

Half Moon Bay, CA (L)

Campground: [Pelican Point RV Park](#). RV Park. (650) 726-9100

Note: Max Length is 40 foot.

Hookups: Full

CG Notes: RV Park. (650) 726-9100. Note: Max Length is 40 foot.

Trail: [Half Moon Bay Coastal Trail](#).

Trail Notes: The entrance to the Half Moon Bay Coastal Trail is right outside the campground.
This is an 11.5 mile paved trail.

Half Moon Bay, CA (L)

Campground: [Pillar Point RV Park](#).

Hookups: Full

CG Notes: RV Park. (650) 712-9277 Note: This campground does not take reservations. Must be self-contained. Some dog breeds are not allowed. Max length is 40 feet.

Trail: [Six mile paved biking trail](#).

Trail Notes: The 6 mile paved biking trail is right next to the park.

Hesperia, CA (E)

Campground: [Silverwood Lake State Recreation Area](#).

Hookups: Full

CG Notes: State Park.

Trail: [13 miles of paved trails](#).

Trail Notes: The state park has 13 miles of paved trails for hiking and biking.

Mammoth Lakes, CA (C)

Campground: [Mammoth Mountain RV Park](#).

Hookups: Full

CG Notes: RV Park.

Trail: [Mammoth Lakes Trail system](#).

Trail Notes: This campground has direct access to the Mammoth Lakes Trail system. This path is a 5.3 mile paved trail. There are other trails in the area. There are also a number of dry campgrounds along this trail, including Coldwater Campground, Lake Mary and Twin Lakes campground. These are in the Inyo National Forest.

Contributor: Thanks to Mary BB from SoCal for emailing in this location.

Newport Beach, CA (H)

Campground: [Newport Dunes Waterfront Resort & Marina](#).

Hookups: Full

CG Notes: RV Park.

Trail: [Back Bay Loop](#).

Trail Notes: The campground has access to the Back Bay Loop. This is a 10.5 mile trail which does connect to the 22 mile Mountain to the Sea Trail.

Contributor: Thank you to Barb from Cottonwood, Arizona for emailing in this location!

Playa Del Rey, CA (I)

Campground: [Dockweiler Beach RV Park](#).

Hookups: Full

CG Notes: County Park.

Trail: [Marvin Braude Bicycle Trail](#).

Trail Notes: The Marvin Braude Bicycle Trail is adjacent to the campground. This is a 22 mile paved trail.

San Diego, CA (G)

Campground: [Campland on the Bay](#).

Hookups: Full

CG Notes: RV Park.

Trail: [Mission Bay Bike Trail](#).

Trail Notes: The campground has direct access to the Mission Bay Bike Trail. This is a paved 12 mile loop.

San Diego, CA (G)

Campground: [Mission Bay RV Resort](#).

Hookups: Full

CG Notes: RV Park.

Trail: [Mission Bay Bike Trail](#).

Trail Notes: The campground has direct access to the Mission Bay Bike Trail. This is a paved 12 mile loop.

San Jose, CA (K)

Campground: [Coyote Valley RV Resort](#).

Hookups: Full

CG Notes: RV Park.

Trail: [Coyote Creek Trail](#).

Trail Notes: The Coyote Creek Trail can be accessed out the campground's front driveway or through the back gate. Out the back gate is a very short dirt path to the trail. Or, as per our contributor, you can go out the front drive, take a left on the street, and then another quick left down a side road. The Coyote Creek Trail is a mostly paved trail. As per our contributor, "You can go south on the trail 5 miles to the beginning trail head at the Anderson Lake County Park with lots of parking and a nice visitor center, If you head north its another 21 miles of great path. Lots of tree shade and beautiful parks - the flowering bushes!!!! The trail crosses the little river/creek a few times.

Contributor: Thank you to Barb from Cottonwood, Arizona for emailing in this location!

South Lake Tahoe, CA (B)

Campground: [Camp Richardson Resort & Marina](#).

Hookups: Full

CG Notes: RV Park.

Trail: [Pope Baldwin Bike Path](#).

Trail Notes: This campground is adjacent to the Pope Baldwin Bike Path. This is a paved bike path which is 3.4 miles one way.

Susanville, CA (A)

Campground: [Merrill Campground](#).

Hookups: Full

CG Notes: Lassen National Forest.

Trail Notes: Merrill Campground is located in the Eagle Lake Recreation Area of the Lassen National Forest. There are five campgrounds in the recreation area, and they are all connected with a 5.2 mile paved biking trail.

Ventura, CA (J)

Campground: [Foster Residence Campground](#).

Hookups: Full

CG Notes: Foster County Park.

Trail: [Ojai Valley Trail](#).

Trail Notes: Foster County Park is the trailhead for the Ojai Valley Trail. This is a 9 mile trail which connects to a network of trails.

Ventura, CA (J)

Campground: [Ventura Beach RV Resort](#).

Hookups: Full

CG Notes: RV Park.

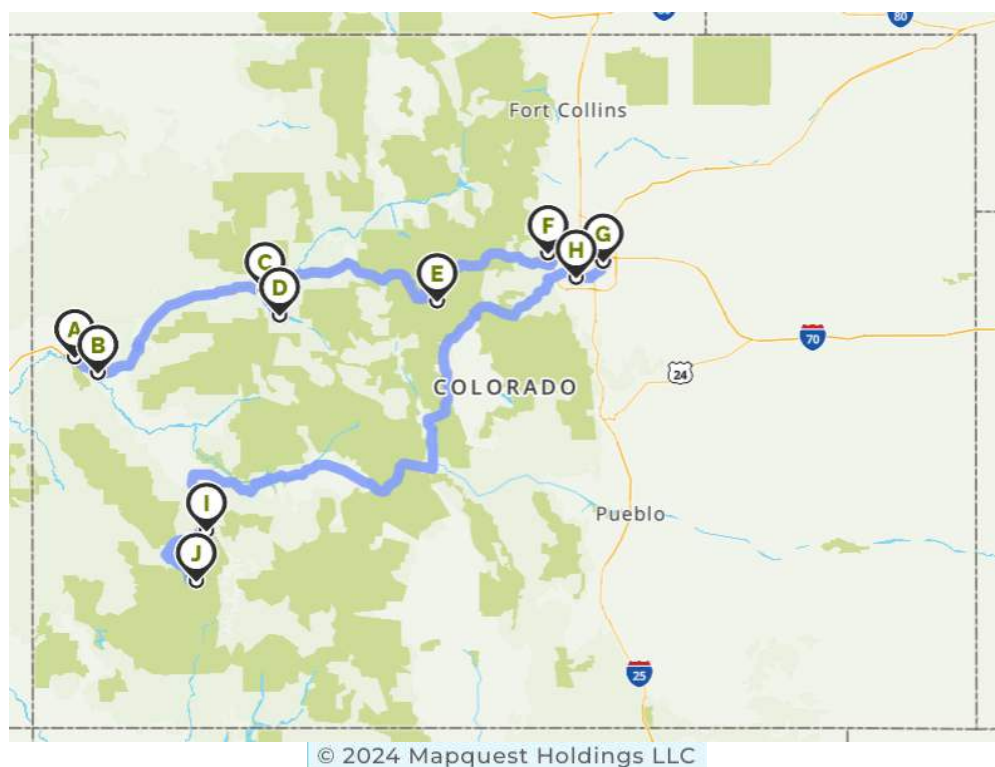
Trail: [Ventura River Trail](#)

Trail: [Ojai Valley Trail](#).

Trail Notes: As per our contributor: From the campground's front driveway you can access the Omer Rains Trail/Ventura River Trail and the Ojai Valley Trail. Left out of the driveway, you are on the Omer Rains beach path which ends at the Emma Woods Park, but really goes on forever because you can continue to ride up Hwy 1 on a decent bike path on both sides of the road. Right out of the RV Park, you can pick up the Ventura River Trail which is wonderful. Its about 5.5 miles, but it runs seamlessly into the Ojai Valley Trail which is another 9.3 miles.

Contributor: Thank you to Barb from Cottonwood, Arizona for emailing in this location!

Colorado



Aurora, CO (G)

Campground: [Cherry Creek State Park](#)

Hookups: Full

CG Notes: State Park.

Trail: [Cherry Creek Trail](#).

Trail Notes: Cherry Creek Trail. 4.75 mile paved and is part of a regional trail system.

Breckenridge, CO (E)

Campground: [Tiger Run Resort](#).

Hookups: Full

CG Notes: RV Park.

Trail: [Blue River Bikeway](#).

Trail Notes: The campground is close to the Blue River Bikeway. This is a 9.3 mile paved multi-use trail. There are two ways to get to the trail from the campground. First, you can exit the neighborhood and turn left, heading up Revett Dr. At the end of the road, turn right onto Tiger Rd, which will lead you to the intersection of Hwy 9 and Tiger Rd, where you'll find a traffic light and crosswalk. Alternatively, you can exit the neighborhood and turn right. Just past the dirt parking lot, you'll see a path that takes you through the field and under the bridge, providing direct access to the rec path.

Carbondale, CO (D)

Campground: [Gateway RV Park](#).

Hookups: Full

CG Notes: City Park.

Trail: [Rio Grande Trail](#).

Trail Notes: This campground is adjacent to the Rio Grande Trail. This is a 42 mile, hard-surfaced multi-use trail.

Fruita, CO (A)

Campground: [Fruita Section Campground](#).

Hookups: Full

CG Notes: James M. Robb Colorado River State Park.

Trail: [multiple paved trails](#).

Trail: [Colorado Riverfront Trail](#).

Trail Notes: There are multiple paved trails throughout the five sections of the state park. You can also access the Colorado Riverfront Trail by riding out the back of the park or cross Highway 340 and follow directions from the Monument RV Resort listed below.

Contributor: Thank you to Barb from Cottonwood, Arizona for emailing in this location!

Fruita, CO (A)

Campground: [Monument RV Resort](#).

Hookups: Full

CG Notes: RV Park.

Trail: [Colorado Riverfront Trail](#).

Trail Notes: The Colorado Riverfront Trail is accessible from the campground. From the RV park take a right up the nice sidewalks and ride 3/10 of a mile to the Fruita/Colorado Welcome Center. The more western section of the trail is right at the Welcome Center. You could ride west from the Welcome Center about 6 miles to Loma which is the western end of the trail or ride east about 15 miles to the eastern end of the trail. This trail is a paved asphalt and concrete trail which runs for 22 miles.

Contributor: Thank you to Barb from Cottonwood, Arizona for emailing in this location!

Glenwood Springs, CO (C)

Campground: [Glenwood Canyon Resort](#).

Hookups: Full

CG Notes: RV Park.

Trail: [Glenwood Canyon Recreational Trail](#).

Trail Notes: The Glenwood Canyon Recreational Trail runs right by the RV Park. This trail is paved and is 16.3 miles long.

Golden, CO (F)

Campground: [Clear Creek RV Park](#).

Hookups: Full

CG Notes: City Park.

Trail: [Clear Creek Trail](#).

Trail Notes: This campground is adjacent to the Clear Creek Trail which is a paved 2 mile loop. This trail does have connections to the 6th Avenue Trail and the Greater Clear Creek Trail.

Grand Junction, CO (B)

Campground: [Camp Eddy](#).

Hookups: Full

CG Notes: RV Park.

Trail: [Colorado Riverfront Trail](#).

Trail Notes: The campground is located right next to the Colorado Riverfront Trail. This is a paved asphalt and concrete trail which runs for 22 miles.

Littleton, CO (H)

Campground: [Chatfield State Park](#).

Hookups: Full

CG Notes: State Park.

Trail: [bike trails](#).

Trail Notes: The park has 26 miles of bike trails with 12 of them being paved.

Ophir, CO (J)

Campground: [Matterhorn. Grand Mesa, Uncompahgre and Gunnison National Forest.](#)

Hookups: Full

CG Notes: National Forest.

Trail: [Gallopig Goose Trail #499.](#)

Trail Notes: The Gallopig Goose Trail #499 can be accessed from the campground. This rails-to-trail route is not paved. Some parks of the trail may be on roads. It offers single track riding and is open to hikers, bikers, and equestrians. The Gallopig Goose trail does connect to a paved trail that goes to Telluride.

Ridgway, CO (I)

Campground: [Pa-Co-Chu-Puk Campground.](#)

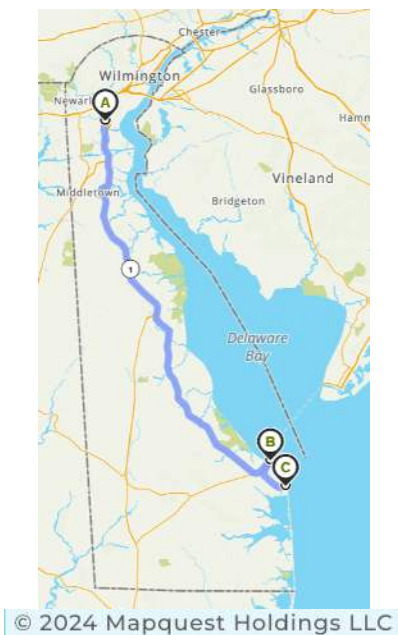
Hookups: Full

CG Notes: Ridgway State Park.

Trail: [trails within the park.](#)

Trail Notes: There are 3 miles of paved trails within the park. You can also ride into the town of Ridgway which is about 4 miles one way.

Delaware



Bear, DE (A)

Campground: [Lums Pond State Park](#).

Hookups: Full

CG Notes: State Park.

Trail: [Little Jersey-Lums Pond](#).

Trail: [Michael N. Castle Trail](#).

Trail Notes: There are trails within the park, including Little Jersey-Lums Pond (8.1 miles.) There is also easy access from the campground to the Michael N. Castle C & D Canal Trail. Michael N. Castle Trail is an 8.7 paved trail.

Lewes, DE (B)

Campground: [Tall Pines Campground Resort](#).

Hookups: Full

CG Notes: RV Park.

Trail: [Lewes-Georgetown trail](#).

Trail Notes: The campground is adjacent to the Lewes-Georgetown trail. It is a paved trail and is currently 12.7 miles.

Rehoboth Beach, DE (C)

Campground: [Delaware Seashore State Park](#).

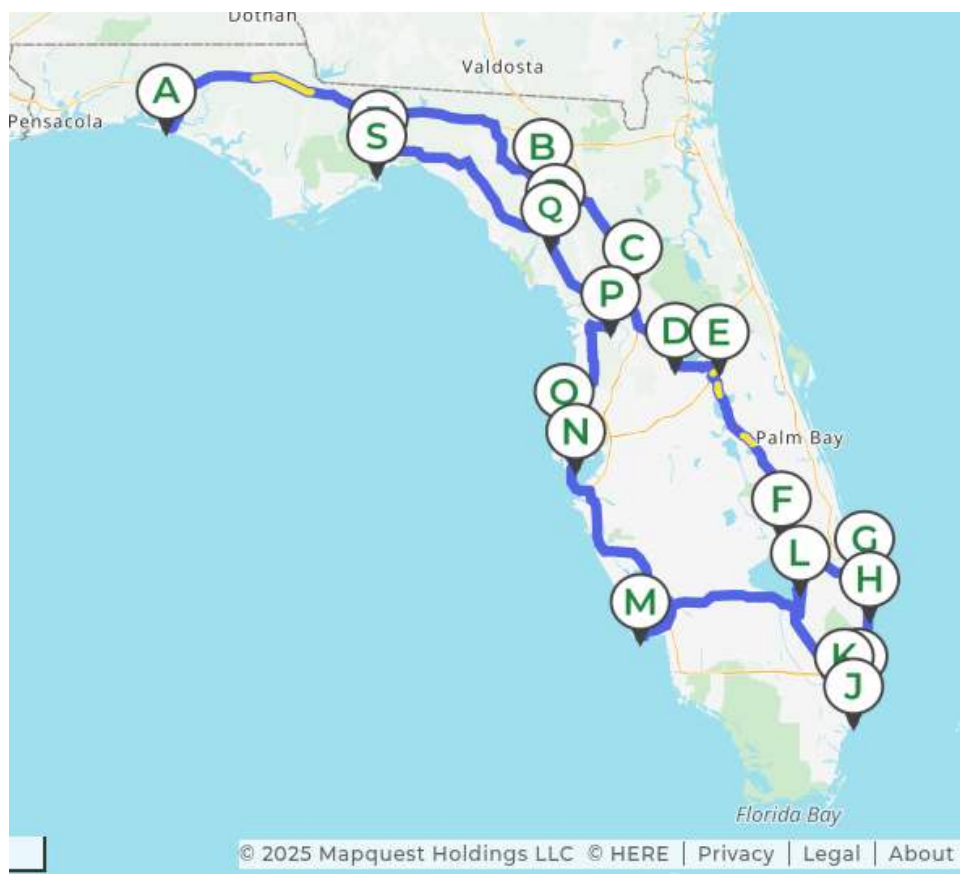
Hookups: Full

CG Notes: State Park.

Trail: [three bicycle trails](#).

Trail Notes: There are three bicycle trails within the park: Assawoman Canal Trail (1 mile), Fred Hudson Road Trail (1 miles), and Prickly Pear Trail (3.5 miles.)

Florida



Branford, FL (B)

Campground: [Rivers Crossing RV Resort](#).

Hookups: Full

CG Notes: RV Park.

Trail: [Suwannee River Greenway](#).

Trail Notes: This is a 29 mile paved asphalt trail which runs right by the campground.

Chiefland, FL (Q)

Campground: [Manatee Springs State Park](#).

Hookups: Full

CG Notes: State Park.

CG Notes: Magnolia Campground.

Trail: [Nature Coast Trail](#).

Trail Notes: The park provides a safe connection to the Nature Coast Trail. This is a rail trail and is 32 miles long. The "safe connection" is six miles long and is an unprotected bike lane on a busy road. There is additional bike riding in the state park; although, the trail is hard packed but does have some soft areas and tree roots.

Related Blog post: [Out of Florida](#)

Clermont, FL (D)

Campground: [Lake Louisa State Park](#).

Hookups: Full

CG Notes: State Park.

Trail: [paved roads to ride in the park](#)

Trail Notes: There are 7 miles of paved roads to ride in the park and 20 miles of unpaved, multi-use trails for visitors to bike on.

Crawfordville, FL (T)

Campground: [Wildwood RV Resort](#).

Hookups: Full

CG Notes: RV Park.

Trail: [Big Bend Scenic Byway Coastal Trail](#).

Trail: [Saint Marks Bike Trail](#).

Trail Notes: The campground has access to the Big Bend Scenic Byway Coastal Trail which connects to the Saint Marks Bike Trail. The Saint Marks Bike Trail is 16 miles. The Coastal Trail is a 24.8 mile paved trail.

Fort White, FL (B)

Campground: [Moonshine Acres RV Park](#).

Hookups: Full

CG Notes: RV Park.

Trail: [O'Leno State Park to Ichetucknee Springs State Park](#)

Trail Notes: This campground is located on the O'Leno State Park to Ichetucknee Springs State Park trail. This is a 12 mile paved trail.

Hollywood, FL (I)

Campground: [Topeekeegee Yugnee Park Campground](#).

Hookups: Full

CG Notes: County Park.

Trail: [paved walking and biking path](#).

Trail Notes: There is a 2 mile paved walking and biking path in the park.

Inverness, FL (P)

Campground: [The Cove Resort and Pub](#).

Hookups: Full

CG Notes: RV Park.

Trail: [Withlacoochee State Trail](#)

Trail Notes: The Withlacoochee State Trail is about 2 miles from the campground. There is a sidewalk the entire way with most of the way being protected from the roadway with a metal barrier. The Withlacoochee State Trail is a 47 mile paved trail.

Jupiter, FL (G)

Campground: [Jonathon Dickinson State Park](#).

Hookups: Full

CG Notes: State Park.

Trail: [both paved](#)

Trail Notes: This park offers both paved and off-road trails.

Related Blog Post: [Jupiter – Jonathon Dickinson State Park](#)

Lake Worth Beach, FL (H)

Campground: [John Prince Park](#).

Hookups: Full

CG Notes: County Park.

Trail Notes: There is a 7 mile trail around the lake.

Miami, FL (J)

Campground: [Larry & Penny Thompson Park Campground](#).

Hookups: Full

CG Notes: County Park.

Trail: [paved trails within the park](#).

Trail Notes: There are paved trails within the park. There is the 2.9 mile paved Park Loop Trail, and there is the 8.9 mile paved Black Creek Trail.

Ocala, FL (C)

Campground: [Whimcycle Trail Resort](#).

Hookups: Full

CG Notes: RV Park.

Trail: [paved trail](#).

Trail Notes: The resort has direct access to a 16 mile paved trail - Greenway State Park. The resort also has many single track mountain biking trails.

Okeechobee, FL (F)

Campground: [Taylor Creek RV Resort](#).

Hookups: Full

CG Notes: RV Park.

Trail: [Lake Okeechobee Scenic Trail](#).

Trail Notes: This is a 110 mile trail that is paved and gravel.

Orlando, FL (E)

Campground: [Bill Frederick Park at Turkey Lake](#).

Hookups: Full

CG Notes: City Park.

Trail: [2 mile paved bike trail](#)

Trail Notes: A 2 mile paved bike trail circles the park.

Pahokee, FL (L)

Campground: [Pahokee Campground & Marina](#).

Hookups: Full

CG Notes: City Park. Call (561) 924-7832 for reservations.

Trail: [Lake Okeechobee Scenic Trail](#).

Trail Notes: The campground is next to the Lake Okeechobee Scenic Trail. This is an overlay on the Florida Scenic Trail. The trail goes around Lake Okeechobee. It is 110 miles and is mostly paved. The remainder is gravel.

Palm Harbor, FL (0)

Campground: [Caladesi RV Park](#).

Hookups: Full

CG Notes: RV Park.

Trail: [Fred Marquis Pinellas Trail](#).

Trail Notes: The campground is located one block away from the Fred Marquis Pinellas Trail. The Pinellas Trail is a 75 mile multi-use paved trail which goes from St. Petersburg to Tarpon Springs.

Palm Harbor, FL (0)

Campground: [Sherwood Forest RV Park](#).

Hookups: Full

CG Notes: RV Park.

Trail: [Fred Marquis Pinellas Trail](#).

Trail Notes: The campground is located within 100 feet of the Fred Marquis Pinellas Trail. The Pinellas Trail is a 75 mile multi-use paved trail which goes from St. Petersburg to Tarpon Springs.

Panacea, FL (S)

Campground: [Bayside RV Resort & Marina](#).

Hookups: Full

CG Notes: RV Park.

Trail: [Capitol to the Sea Florida Bike Trail](#).

Trail Notes: The Capitol to the Sea Florida Bike Trail is located right across the street from the resort. This is a system of connected trails which is currently 61 miles, and future plans will extend it to 120 miles. The path goes all the way to Tallahassee, approximately 45 miles.

Panacea, FL (S)

Campground: [The Oaks RV Resort and Motel](#).

Hookups: Full

CG Notes: RV Park.

Trail: [Capitol to the Sea Florida Bike Trail](#).

Trail Notes: The RV park is located on the Capitol to the Sea Florida Bike Trail. This is a system of connected trails which is currently 61 miles, and future plans will extend it to 120 miles. From the RV park, the path goes all the way to Tallahassee, approximately 45 miles.

Pembroke Pines, FL (K)

Campground: [C.B. Smith Park Campground](#).

Hookups: Full

CG Notes: County Park.

Trail: [paved walking/jogging/biking trail](#).

Trail Notes: There is a paved walking/jogging/biking trail in the park which is approximately 2 miles.

St. Petersburg, FL (N)

Campground: [St. Petersburg-Madeira Beach KOA](#).

Hookups: Full

CG Notes: RV Park.

Trail: [Fred Marquis Pinellas Trail](#).

Trail Notes: The campground is located directly on the Fred Marquis Pinellas Trail. The Pinellas Trail is a 75 mile multi-use paved trail which goes from St. Petersburg to Tarpon Springs.

Sanibel, FL (M)

Campground: [Periwinkle Park and Campground](#).

Hookups: Full

CG Notes: RV Park.

Trail: [miles of bike trails](#).

Trail Notes: There are about 25 miles of bike trails on Sanibel Island.

Related Blog Post: [here](#)

Santa Rosa Beach, FL (A)

Campground: [Grayton Beach State Park](#)

Hookups: Full

CG Notes: State Park.

Trail: [4.5 mile biking trail](#).

Trail: [Timpoochee Trail](#).

Trail Notes: Grayton Beach State Park has a 4.5 mile biking trail through the forest. Right outside the park is the Timpoochee Trail which can be ridden to the Village of South Walton Beach. The Timpoochee Trail is a 38 mile paved trail.

Santa Rosa Beach, FL (A)

Campground: [Topsail Hill Preserve State Park](#)

Hookups: Full

CG Notes: State Park.

Trail: [Topsail Hill Preserve State Park Bike Trails](#).

Trail: [Timpoochee Trail](#).

Trail Notes: Topsail Hill Preserve State Park Bike Trails. This park has a paved trail which leads to the beach or to Campbell Lake. Outside the park, the Timpoochee Trail can be ridden to the town of Seaside. The Timpoochee Trail is a 38 mile paved trail.

Trenton, FL (R)

Campground: [Otter Springs Park & Campground](#).

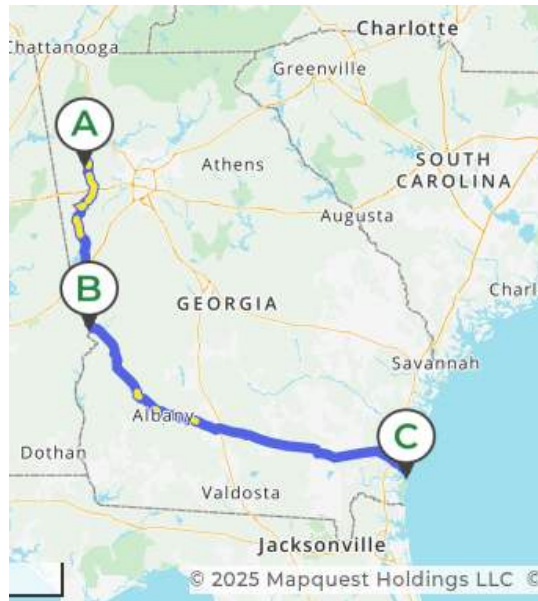
Hookups: Full

CG Notes: County Park.

Trail: [Nature Coast Trail](#).

Trail Notes: The campground's southern edge is close to the Nature Coast Trail. This is a 31.7 mile paved rail trail. Access to the trail is on country backroads.

Georgia



Columbus, GA (B)

Campground: [Camp David RV Resort](#).

Hookups: Full

CG Notes: RV Park.

Trail: [Chattahoochee RiverWalk Biking Trail](#).

Trail Notes: This is a 22 miles paved trail.

Jekyll Island, GA (C)

Campground: [Jekyll Island State Park](#).

Hookups: Full

CG Notes: State Park.

Trail: [22 miles of bike trails](#).

Trail Notes: There are 22 miles of bike trails on the island.

Rockmart, GA (A)

Campground: [The Beautiful Rock Campground](#).

Hookups: Full

CG Notes: RV Park.

Trail: [The Silver Comet Trail](#).

Idaho



Boise, ID (A)

Campground: [Boise Riverside RV Park](#).

Hookups: Full

CG Notes: RV Park.

Trail: [Boise River Greenbelt](#).

Trail Notes: The Boise River Greenbelt is a 25 mile paved path.

Cataldo, ID (C)

Campground: [CDA River RV](#).

Hookups: Full

CG Notes: RV Park.

Trail: [Trail of the Coeur d'Alenes](#).

Trail Notes: Trail of the Coeur d'Alenes is a 73 mile paved asphalt trail.

Kellogg, ID (D)

Campground: [Crystal Gold Mine & RV Park](#).

Hookups: Full

CG Notes: RV Park.

Trail: [Trail of the Coeur d'Alenes](#).

Trail Notes: The Trail of the Coeur d'Alenes is across the street from the campground. This is a 73 mile paved asphalt trail.

Plummer, ID (B)

Campground: [Hawley's Landing Campground](#).

Hookups: Full

CG Notes: Heyburn State Park.

Trail: [Trail of the Coeur d'Alenes](#).

Trail Notes: Trail of the Coeur d'Alenes. This is a 73 mile paved asphalt trail.

Wallace, ID (E)

Campground: [Wallace RV Park](#).

Hookups: Full

CG Notes: RV Park. Call 208 753 7121 for reservations.

Trail: [Trail of the Coeur d'Alenes](#).

Trail: [Route of the Hiawatha](#).

Trail Notes: The campground is 400 feet from the Trail of the Coeur d'Alenes. This is a 73 mile paved asphalt trail. The campground is also close, though not direct access, to the Route of the Hiawatha.

Contributor: Thanks to Jim Black from Pennsylvania for emailing in this location!

Illinois



Benton, IL (G)

Campground: [South Marcum](#).

Hookups: Full

CG Notes: Army Corps of Engineers.

Trail: [Rend Lake Bike Trail](#).

Trail Notes: The Rend Lake area, near Benton, Illinois, has a number of Army Corps of Engineers campgrounds with full hook ups that connect to the Rend Lake Bike Trail. The Rend Lake Bike Trail is over 20 miles long.

Related Blog Post: [Rend Lake Ramblings](#).

Benton, IL (G)

Campground: [South Sandusky](#).

Hookups: Full

CG Notes: Army Corps of Engineers.

Trail: [Rend Lake Bike Trail](#).

Trail Notes: The Rend Lake area, near Benton, Illinois, has a number of Army Corps of Engineers campgrounds with full hook ups that connect to the Rend Lake Bike Trail. The Rend Lake Bike Trail is over 20 miles long.

Related Blog Post: [Substitute Sandusky](#).

Benton, IL (G)

Campground: [North Sandusky](#).

Hookups: Full

CG Notes: Army Corps of Engineers.

Trail: [Rend Lake Bike Trail](#).

Trail Notes: The Rend Lake area, near Benton, Illinois, has a number of Army Corps of Engineers campgrounds with full hook ups that connect to the Rend Lake Bike Trail. The Rend Lake Bike Trail is over 20 miles long.

Carlyle, IL (F)

Campground: [Dam West Campground](#).

Hookups: Full

CG Notes: Army Corps of Engineers Campground.

Trail: [Carlyle Lake Bike Trail](#).

Trail Notes: The campground has access to the Carlyle Lake Bike Trail. This is a 10.3 mile paved trail. This trail goes to town, but there is additional riding across the dam. See the related blog post for additional information.

Related Blog Post: [Carlyle Lake Dam West](#).

Edwardsville, IL (E)

Campground: [I-55 RV Park & Campground](#).

Hookups: Full

CG Notes: RV Park. This is a newer RV Park. The park does not have a bathhouse yet. No tent camping.

Trail: The [MCT Nickel Plate Trail](#).

Trail Notes: The MCT Nickel Plate Trail is 0.7 mile down Blackburn Rd. This road is a country road, but bikers should be cautious as sometimes cars do speed on this road. There is also parking at the trail. The MCT Nickel Plate Trail is 28.5 miles and is a combination of asphalt and limestone. This trail does connect to other trails.

Geneseo, IL (B)

Campground: [Geneseo Campground](#).

Hookups: Full

CG Notes: RV Park.

Trail: [Hennepin State Canal Trail](#).

Trail Notes: This is a 104.5 mile trail.

Hartford, IL (D)

Campground: 5 Diamonds Campground.

Hookups: Full

CG Notes: RV Park. 429 Confluence Tower Dr. Hartford, IL 62048 Phone: (618) 257-8423

Trail: [Madison County Transit Confluence Trail](#). This paved or limestone trail is 20.5 miles.

Trail Notes: The Madison County Transit Confluence Trail is paved or limestone and is 20.5 miles.

Karnak, IL (H)

Campground: [Main Brothers Campground](#).

Hookups: Full

CG Notes: City Park.

Trail: [Tunnel Hill State Trail](#).

Trail Notes: The campground is adjacent to the Tunnel Hill State Trail. This is a 45 mile crushed gravel trail.

Savanna, IL (A)

Campground: [Seven Eagles RV Resort & Campground](#).

Hookups: Full

CG Notes: RV Park.

Trail: [Mississippi River Trail](#).

Trail Notes: The Mississippi River Trail is over 60 miles of paved trail.

Sheffield, IL (C)

Campground: [Hickory Grove Campground](#).

Hookups: Full

CG Notes: RV Park.

Trail: [Hennepin Canal Trail](#).

Trail Notes: The campground is adjacent to the Hennepin Canal Trail. This is an 80 mile asphalt and crushed stone trail.

Indiana



© 2024 Mapquest Holdings LLC

Delphi, IN (C)

Campground: [Wabash & Erie Canal Park Campground](#).

Hookups: Full

CG Notes: County Park.

Trail: [Historic Trail](#)

Trail Notes: The campground is located right on the Delphi Historic Trail System. There are 8 miles of rural trails and 2 miles of street side trails. The rural trails are dirt and can be a bit rough at times, similar to mountain biking, though they are generally flat. At times, I had to walk my bike. In one instance, it was because the trail was very rough, and in another the trail was very steep, and I didn't feel comfortable riding down.

Evansville, IN (A)

Campground: [Burdette Park Campground](#).

Hookups: Full

CG Notes: County Park.

Trail: [USI Burdette Park Trail](#).

Trail Notes: The USI Burdette Park Trail is a 3 mile paved trail which goes from Burdette Park to the University of Southern Indiana.

LaFayette, IN (B)

Campground: [Prophetstown State Park](#)

Hookups: Full

CG Notes: State Park.

Trail: [3.5 mile bike trail in the state park.](#)

Trail Notes: There is a 3.5 mile bike trail in the state park. Even though the website lists the bike trail as 3.5 miles long, we rode 10 miles on the bike trail with minimal "repeating."

Related Blog Post: [Prophetstown State Park.](#)

North Vernon, IN (E)

Campground: [Muscatatuck Park Campground.](#)

Hookups: Full

CG Notes: County Park.

Trail: [Muscatatuck Trail](#)

Trail Notes: The Muscatatuck Trail is a one mile paved trail which goes into downtown North Vernon. At the intersection of 50 and 7, there is signage to take you to Tripton Park which has another 2.5 miles of paved trail. There are also many mountain bike trails at Muscatatuck Park.

Shipshewana, IN (D)

Campground: [Shipshewana RV Park & Service Center](#).

Hookups: Full

CG Notes: RV Park.

Trail: [Pumpkinvine Nature Trail](#).

Trail Notes: The campground is a one mile ride to the Pumpkinvine Nature Trail. The ride goes through a flea market and is on streets with sidewalks. The Pumpkinvine Nature Trail is a 16 mile hard surfaced trail.

Iowa



Ackley, IA (F)

Campground: [Prairie Bridges Park Campground](#).

Hookups: Full

CG Notes: City Park. You may want to consider messaging the park through their Facebook page.

Trail: [three miles of paved trails](#).

Trail Notes: There are three miles of paved trails within the city park.

Allison, IA (E)

Campground: [Wilder Park](#).

Hookups: Full

CG Notes: City Park.

Trail: [Rolling Prairie Bike Trail](#).

Trail Notes: There is a hard surfaced bike trail in the park which is connected to the Rolling Prairie Bike Trail. Rolling Prairie Bike Trail is a 21 mile paved trail.

Altoona, IA (L)

Campground: [Griff's Valley View RV Park](#).

Hookups: Full

CG Notes: RV Park.

Trail: [Chichaqua Valley Trail](#).

Trail Notes: The campground is right next to the Chichaqua Valley Trail. This is a 26 mile paved trail.

Amana, IA (K)

Campground: [Amana RV Park & Event Center](#).

Hookups: Full

CG Notes: RV Park and Event Center.

Trail: [Colony Way](#).

Trail Notes: Colony Way is a 3.1 mile mostly paved trail connecting the villages of Amana and Middle Amana.

Related Blog Post: [The Amana Colonies](#).

Anita, IA (P)

Campground: [Lake Anita State Park](#).

Hookups: Full

CG Notes: State Park.

Trail: [trail around the lake](#).

Trail Notes: There is a paved 4 3/8 mile trail around the lake in the park.

Atlantic, IA (Q)

Campground: [Schildberg Recreation Area Campground](#).

Hookups: Full

CG Notes: City Park.

Trail: [hard surfaced trail within the park](#).

Trail Notes: There is a paved 4 3/8 mile trail around the lake in the park.

Carroll, IA (O)

Campground: [Swan Lake State Park](#).

Hookups: Full

CG Notes: State Park.

CG Notes: This park is entirely first-come, first-serve basis. The Carroll Country Conservation Office phone number is (712) 792-4614. The email address is office@carrollcountryiowa.org.

Trail: [Sauk Rail Trail](#).

Trail Notes: The Sauk Rail Trail is a 33 mile hard-surfaced multi-use trail. The trail's other end is in Lake View, Iowa near Black Hawk State Park.

Cedar Falls, IA (H)

Campground: [Big Woods Lake Campground](#).

Hookups: Full

CG Notes: County Park.

Trail: [Big Woods Loop](#).

Trail Notes: There is a 1.7 mile trail around Big Woods Lake. This trail is part of the Big Woods Loop which is 9.1 miles.

Cedar Falls, IA (H)

Campground: [Black Hawk Park Campground](#).

Hookups: Full

CG Notes: County Park.

Trail: [Lone Tree Road Trail](#).

Trail Notes: The Lone Tree Road Trail passes through this campground. This trail is part of a larger 8.3 mile loop and connects with the Big Woods Trail and the Cedar Valley Lakes Trail.

Charles City, IA (D)

Campground: [R Campground](#).

Hookups: Full

CG Notes: RV Park.

Trail: [Charley Western Recreational Trail](#).

Trail Notes: The campground is located directly on the Charley Western Recreational Trail. This is a paved asphalt trail of approximately 5 miles.

Council Bluffs, IA (R)

Campground: [Lake Manawa State Park](#)

Hookups: Full

CG Notes: State Park.

Trail: [Wabash Trace Trail](#).

Trail Notes: The Wabash Trace Trail is a 63 mile rail-to-trail which can be accessed at back of campground.

Eldora, IA (G)

Campground: [Pine Lake State Park](#)

Hookups: Full

CG Notes: State Park.

Trail: [paved trail within the park.](#)

Trail Notes: There is a 2.6 mile paved trail within the park.

Fort Dodge, IA (N)

Campground: [Kennedy County Park.](#)

Hookups: Full

CG Notes: County Park. There are 10 Full Hook Up sites. The remaining 65 sites are first come, first served.

Trail: [paved trail in the park.](#)

Trail Notes: The paved trail in the park, around Badger Lake, connects the park to the City of Fort Dodge which offers 25 miles of paved, interconnected bike trails.

Independence, IA (I)

Campground: [Briggs Woods Park](#).

Hookups: Full

CG Notes: County Park.

Trail: [paved trail in the park](#).

Trail Notes: The 5.7 paved trail in the park goes into Webster City.

Marion, IA (J)

Campground: [Wanatee Park](#).

Hookups: Full

CG Notes: County Park.

Trail: [Cedar Valley Nature Trail](#).

Trail Notes: Cedar Valley Nature Trail. This is a 68 miles of Rail-to-Trail. 52 miles are crushed limestone, the rest is 16 miles of paved asphalt.

Mason City, IA (C)

Campground: [MacNider Campground](#).

Hookups: Full

CG Notes: City Park. This campground does not take reservations. First Come, First Served. (641) 421-3600.

Trail: [the park](#).

Trail Notes: There are a couple miles of paved trails within the park.

Okoboji, IA (B)

Campground: [Emerson Bay State Recreation Area](#).

Hookups: Full

CG Notes: State Park.

Trail: [Iowa Great Lakes Recreational Trail](#).

Trail Notes: The campground is located about 0.1 mile from the Iowa Great Lakes Recreational Trail. This is a 14 mile hard surfaced trail which connects to other, shorter trails.

Polk City, IA (M)

Campground: [Cherry Glen](#).

Hookups: Full

CG Notes: Army Corps of Engineers.

Trail: [Neal Smith Trail](#).

Trail Notes: The campground is connected to the Neal Smith Trail which is a 26 mile paved asphalt trail.

Polk City, IA (M)

Campground: [Prairie Flower Campground](#).

Hookups: Full

CG Notes: Army Corps of Engineers.

Trail: [Neal Smith Trail](#).

Trail Notes: There is bike riding within the campground and access to the Neal Smith Trail. This is a 26 mile paved asphalt.

Rock Valley, IA (A)

Campground: [Rivers Bend Campground](#).

Hookups: Full

CG Notes: County Park.

Trail: [trail](#).

Trail Notes: The trail runs through the campground and connects to other trails in the area. One trail is about 2.9 miles; another is 0.9 miles long.

Sioux Center, IA (S)

Campground: [Sandy Hollow Campground & Recreation Area](#).

Hookups: Full

CG Notes: County Park.

Trail: [mile paved path](#).

Trail Notes: There is a 3 mile paved path into Sioux Center from the campground.

Spirit Lake, IA (B)

Campground: [Marble Beach State Recreation Area](#).

Hookups: Full

CG Notes: State Park.

Trail: [Iowa Great Lakes Trail](#).

Trail Notes: The Iowa Great Lakes Trail runs through the campground. This is a 14 mile hard surfaced trail which connects to other trails.

Kansas



El Dorado, KS (C)

Campground: [Walnut River Area](#).

Hookups: Full

CG Notes: El Dorado Lake and State Park.

Trail: [El Dorado Linear Trail](#).

Trail Notes: The El Dorado Linear Trail is a paved 2.5 mile multi-use trail which connects the city to the state park. The state park does have some mountain biking trails.

Melvern, KS (B)

Campground: [Outlet Campground](#).

Hookups: Full

CG Notes: Army Corps of Engineers.

Trail: [trails within the campground](#).

Trail Notes: There are trails within the campground to ride.

Topeka, KS (A)

Campground: [Lake Shawnee Campground](#).

Hookups: Full

CG Notes: County Park.

Trail: [Lake Shawnee Trail](#).

Trail Notes: Lake Shawnee Trail is a 6.8 mile paved trail around the lake.

Kentucky



Grand Rivers, KY (A)

Campground: [Tween the Lake RV Park & Campground](#).

Hookups: Full

CG Notes: RV Park. (270) 252-6520. 831 Vulcan Rd. Grand Rivers, KY 42045

Trail: [Livingston County Trail System](#).

Trail Notes: This campground is adjacent to the Livingston County Trail System. This trail system has 15 miles of dirt single track, 6.5 miles of gravel and 2.2 miles of asphalt trails on public land use. For the latest information about trail system, check out their group page on Facebook.

Lucas, KY (B)

Campground: [Barren River Lake State Park Resort](#).

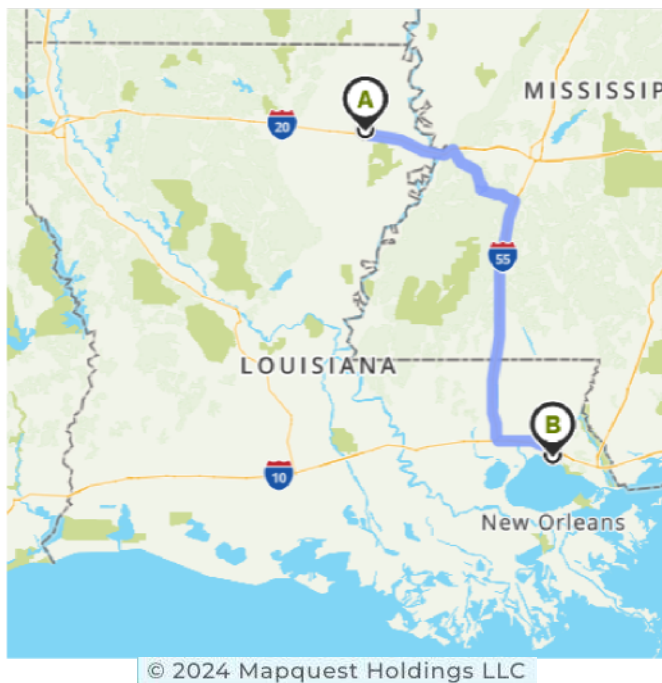
Hookups: Full

CG Notes: State Park.

Trail: [2.5 mile paved loop](#).

Trail Notes: There is a 2.5 mile paved loop within the park.

Louisiana



Delhi, LA (A)

Campground: [Poverty Point Reservoir State Park](#).

Hookups: Full

CG Notes: State Park.

Trail Notes: There is a bike path on the side of the road which goes around the lake. It is six miles one way, but it is not a loop. So, there and back is 12 miles.

Mandeville, LA (B)

Campground: [Fontainebleau State Park](#).

Hookups: Full

CG Notes: State Park.

Trail: [Tammany Trace Trail](#).

Maine



Saco, ME

Campground: [Silver Springs Campground & Cottages](#).

Hookups: Full

CG Notes: RV Park.

Trail: [Eastern Trail](#).

Trail Notes: The campground has direct access to the Eastern Trail. The Eastern Trail currently has 22 miles of off road trails; however, it is a work in progress. From the campground going south, you can ride 2.4 miles to the Thornton Academy in Saco before the trail shares a road. From the campground going north, you can ride 8.8 mile to Black Point Road in Scarborough before the trail shares a road.

Massachusetts



Brewster, MA (B)

Campground: [Sweetwater Forest Camping Resort](#).

Hookups: Full

CG Notes: RV Park.

Trail: [Cape Cod Rail Trail](#).

Trail Notes: The Cape Cod Rail Trail is 25 miles of paved trail.

Eastham, MA (A)

Campground: [Atlantic Oaks Campground](#).

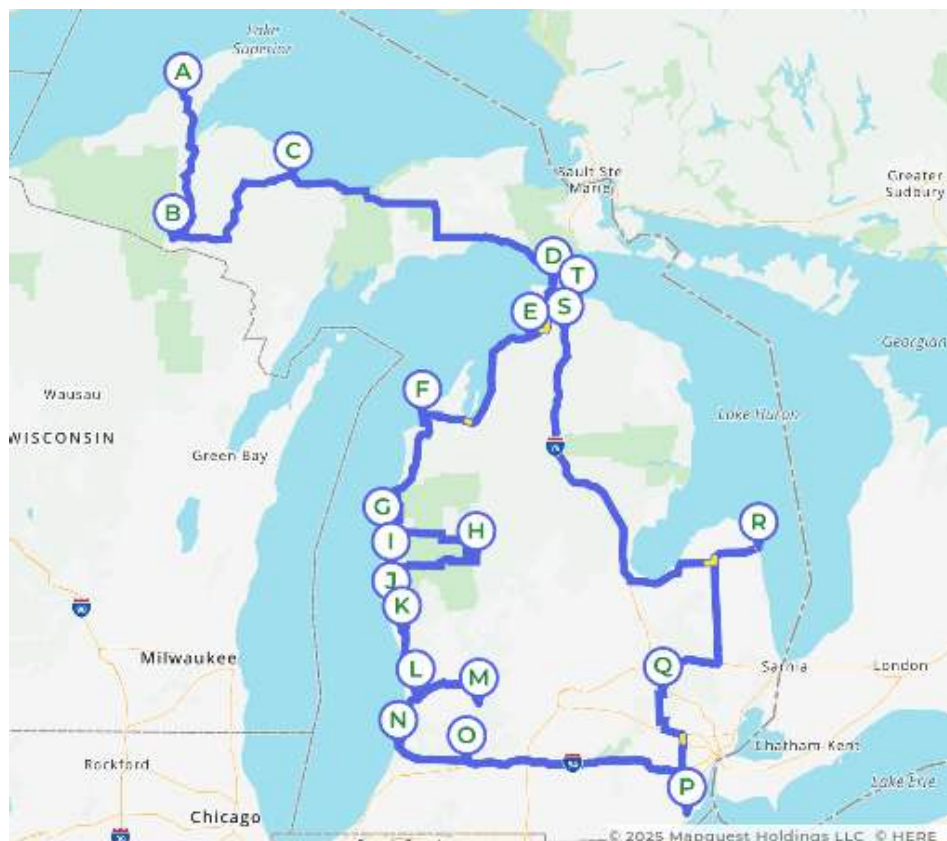
Hookups: Full

CG Notes: RV Park.

Trail: [Cape Cod Rail Trail](#).

Trail Notes: The Cape Cod Rail Trail is 25 miles of paved trail.

Michigan



Cheboygan, MI (T)

Campground: [Aloha State Park](#).

Hookups: Full

CG Notes: State Park.

Trail: [North Eastern State Trail](#).

Trail Notes: The 70 mile North Eastern State Trail borders the park. The North Eastern State Trail intersects with the North Central and North Western state trails.

Empire, MI (F)

Campground: [Indigo Bluffs RV Park & Resort](#).

Hookups: Full

CG Notes: RV Park.

Trail: [Sleeping Bear Dunes Heritage Trail](#).

Trail Notes: The Sleeping Bear Dunes Heritage Trail is a 27 mile hard surfaced trail. Note: To get to the trail from the campground, it is a 3 mile hilly ride. Go west out of the parking lot and follow M-72 which has a paved bike shoulder to Frederickson Road. This is an old farm road; paved but no traffic. This will dead-end into M22. Go left for maybe 100 yards then a slight right at the intersection of 109. The trail is across the street.

Harbor Beach, MI (R)

Campground: [North Park Campground](#).

Hookups: Full

CG Notes: City Park.

Trail: [Harbor View Trail](#).

Trail Notes: The Harbor View Trail is a non-motorized trail which connects the campground to downtown, the beach and other parks. The trail is currently 2 miles long, but there are plans to expand the trail.

Hart, MI (I)

Campground: [John Gurney Park](#).

Hookups: Full

CG Notes: City Park.

Trail: [Hart-Montague Trail](#).

Trail Notes: This campground has direct access to the Hart-Montague Trail which runs for 22 miles.

Related Blog Post: [Pentwater Pastimes](#).

Holland, MI (L)

Campground: [Beach Campground](#).

Hookups: Full

CG Notes: Holland State Park.

Trail: [Lakeshore Trail](#).

Trail Notes: The Lakeshore Trail is a 20 mile paved trail which connects Holland State Park with Grand Haven State Park. Holland has numerous bike paths. One day, we rode 20 miles out and back in one direction. Another day, we rode 15 miles out and back in another direction. However, much of the trail we rode ran parallel to a main road, so most of the time there was traffic noise.

Holland, MI (L)

Campground: [Oak Grove Resort & Campground](#).

Hookups: Full

CG Notes: RV Park.

Trail: [Lakeshore Trail](#).

Trail Notes: Lakeshore Trail. This is a 20 mile paved trail which connects Holland State Park with Grand Haven State Park. Holland has numerous bike paths. One day, we rode 20 miles out and back in one direction. Another day, we rode 15 miles out and back in another direction. However, much of the trail we rode ran parallel to a main road, so most of the time there was traffic noise.

Holly, MI (Q)

Campground: [Groveland Oaks County Park](#).

Hookups: Full

CG Notes: County Park.

Trail: [Thread Creek Trail](#).

Trail Notes: The Thread Creek Trail is a mile long. It is accessed by the day parking lot and traveling on unpaved roads. There are also paved paths throughout the park.

Houghton, MI (A)

Campground: [City of Houghton RV Park](#).

Hookups: Full

CG Notes: City Park.

Trail: [4 mile paved trail](#).

Trail Notes: This park has a 4 mile paved trail. Beyond the paved trail is a gravel trail which is a former railroad grade and goes for many more miles.

Indian River, MI (S)

Campground: [Indian River RV Resort](#).

Hookups: Full

CG Notes: RV Park.

Trail: [North Central State Trail](#).

Trail Notes: The campground is located near the North Central State Trail. This is a 75 mile which is primarily crushed limestone, but also has some paved sections.

Iron River, MI (B)

Campground: [Klint Safford Memorial RV Park](#).

Hookups: Full

CG Notes: City Park.

Trail: [Apple Blossom Trail](#).

Trail Notes: The Apple Blossom Trail runs through the park. This is a 6.9 mile paved trail.

Kalamazoo, MI (0)

Campground: [Markin Glen County Park](#).

Hookups: Full

CG Notes: County Park.

Trail: [Kalamazoo Valley River Trail](#).

Trail Notes: There is a paved trail around the lake in the park which is about one mile. The park also has easy access to the Kalamazoo Valley River Trail. This is a paved asphalt trail which is currently 24 miles. There is a connection to the Kalamazoo Valley River Trail from Markin Glen. The connection is about 500 yards of gravel. Also, the Kalamzoo Vally River Trail connects to the Kal Haven Trail.

Ludington, MI (G)

Campground: [Cartier Park](#).

Hookups: Full

CG Notes: City Park.

Trail Notes: There is a one mile paved scenic trail within the city park; however, the campground is located 4 miles from Ludington State Park. There is a bike lane on North Lakeshore Drive which goes to the state park.

Mackinaw City, MI (D)

Campground: [Mackinaw Mill Creek Camping](#).

Hookups: Full

CG Notes: RV Park.

Trail: [North Central State Trail](#).

Trail Notes: The campground is located near the North Central State Trail. This is a 75 mile rail trail. The surface is crushed limestone. The contributor has sent in information on how to access the trail from the campground: The campground is approximately 3.3 miles from the main shopping district in the city. A gravel and paved bike path runs to the main shopping district in the city, where you can connect with the ferry to Mackinac Island. At the shopping district one can head south on the North Central State Trail (75 miles) which ends in Gaylord, with various trail heads along the way. To access the trail from the campground: There is a trick to this trail connection coming from the campground because the trail runs along the opposite side of US 23 from the campground, but is not clearly visible because of the trees that line the road. The opening in the tree line is a short distance from the entrance. The secret is that as you approach the campground exit, turn right onto the dirt/gravel path heading towards town. Do not cross US 23. This trail largely parallels US 23 for 1/2 to 3/4 mile. Watch for the opportunity to turn left to cross over 23 where the gravel trail proceeds through an opening in the tree line. About 30 yards after crossing US 23, turn right onto the main part of the trail and proceed to town.

Contributor: Thanks to Marianne from Maryland for emailing in this location and all the info.

Marquette, MI (C)

Campground: [Marquette Tourist Park Campground](#).

Hookups: Full

CG Notes: City Park.

Trail: [Marquette City Multi Use Trail](#).

Trail Notes: The campground is adjacent to the 12 mile paved Marquette City Multi Use Trail.

Middleville, MI (M)

Campground: [Indian Valley Campground & Canoe Livery](#).

Hookups: Full

CG Notes: RV Park.

Trail: [Paul Henry -Thornapple Trail](#).

Trail Notes: The Paul Henry -Thornapple Trail can be reached by traveling down 1.3 miles on 108 street. This is a 2 lane country road with no shoulder. Riders should exercise caution. The Paul Henry - Thornapple Trail is a 42 miles multi use trail.

Monroe, MI (P)

Campground: [Sterling State Park](#).

Hookups: Full

CG Notes: State Park.

Trail: [trails within the state park](#).

Trail Notes: There are over 7 miles of paved trails within the state park.

Montague, MI (J)

Campground: [Trailway Campground](#).

Hookups: Full

CG Notes: City Park.

Trail: [Hart-Montague Trail](#).

Trail Notes: The Hart-Montague Trail is a 22 mile paved bicycle trail.

Muskegon, MI (K)

Campground: [Duck Creek RV Resort](#).

Hookups: Full

CG Notes: RV Park.

Trail: [Fred Meijer Berry Junction Trail](#).

Trail Notes: The Fred Meijer Berry Junction Trail is an 11.5 mile paved trail which goes from Muskegon to Hart. The campground has a short connector trail to the Fred Meijer Berry Junction Trail.

Paris, MI (H)

Campground: [Paris Park Campground](#).

Hookups: Full

CG Notes: County Park.

Trail: [White Pine Trail](#).

Trail Notes: The campground is adjacent to the White Pine Trail. This is a 92 mile linear state park which is mostly asphalt except for a 22 mile section which is hard packed gravel.

Petoskey, MI (E)

Campground: [Magnus Park Campground](#).

Hookups: Full

CG Notes: County Park.

Trail: [Grand Traverse Wheelway](#).

Trail Notes: The Grand Traverse Wheelway is a 26 mile paved bike path.

Petoskey, MI (E)

Campground: [Sun Outdoors Petoskey Bay Harbor](#).

Hookups: Full

CG Notes: RV Park.

Trail: [Grand Traverse Wheelway](#),

Trail Notes: The Grand Traverse Wheelway, a 26 mile paved bike path, is across the street from the resort. You have to cross Highway 31 which can be a busy road. However, you can see far in each direction, and the resort reports guests have no trouble crossing.

South Haven, MI (N)

Campground: [Kal-Haven Outpost](#).

Hookups: Full

CG Notes: RV Park.

Trail: [Kal-Haven Trail](#).

Trail Notes: The Kal-Haven Trail is a 33 mile limestone/slag surface. The trail rests on an abandoned railroad bed.

South Haven, MI (N)

Campground: [Kal-Haven RV Park & Campground](#).

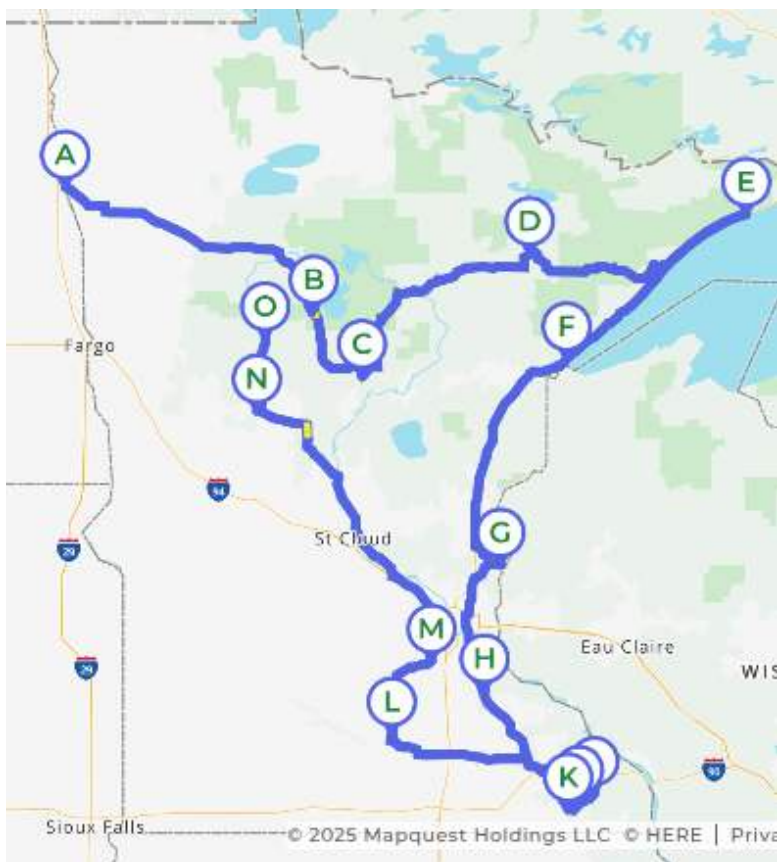
Hookups: Full

CG Notes: RV Park.

Trail: [Kal-Haven Trail](#).

Trail Notes: The Kal-Haven Trail is a 33 mile limestone/slag surface. The trail rests on an abandoned railroad bed.

Minnesota



Cannon Falls, MN (H)

Campground: [Lake Byllesby Regional Park](#).

Hookups: Full

CG Notes: County Park.

Trail: [Cannon Valley Bikeway](#).

Trail Notes: There is a paved trail in the park which leads to the Cannon Valley Bikeway. The Cannon Valley Bikeway is a paved 19.7 mile trail.

Crosslake, MN (C)

Campground: [Crosslake Recreation Area](#).

Hookups: Full

CG Notes: Army Corps of Engineers.

Trail Notes: The recreation area is just a short walk or bike ride to town with shopping and a paved bike trail.

Duluth, MN (F)

Campground: [Indian Point Campground](#).

Hookups: Full

CG Notes: City Park. Call (218) 628-4977 for reservations.

Trail: [Willard Munger State Trail](#).

Trail Notes: The campground is located at the Willard Munger State Trail trailhead. The Willard Munger (Hinckley-Duluth) trail is a 70 mile paved asphalt trail.

East Grand Forks, MN (A)

Campground: [Red River State Recreation Area](#).

Hookups: Full

CG Notes: State Park.

Trail: [paved bike path](#).

Trail Notes: The 7 mile paved bike path runs through the campground.

Gilbert, MN (D)

Campground: [Sherwood Forest Campground](#).

Hookups: Full

CG Notes: RV Park.

Trail: [Mesabi Trail](#).

Trail Notes: This campground has direct access to the Mesabi Trail. The Mesabi Trail is a 150 mile paved trail.

Gilbert, MN (D)

Campground: [West Forty RV Park & Campground](#).

Hookups: Full

CG Notes: RV Park.

Trail: [Mesabi Trail](#).

Trail Notes: There is a short unpaved connector trail from the campground entrance to the Mesabi Trail. The Mesabi Trail is a 150 mile paved trail.

Grand Marais, MN (E)

Campground: [Grand Marais Campground and Marina](#).

Hookups: Full

CG Notes: City Park.

Trail: [Gitchi-Gami](#).

Trail Notes: This campground has bike trail connections to the Gitchi-Gami state trail. When completed, this will be an 86 mile paved trail. There are currently several sections completed, totaling 33 miles.

Lanesboro, MN (J)

Campground: [Eagle Cliff Campground and Lodging](#).

Hookups: Full

CG Notes: RV Park.

Trail: [Root River Trail](#).

Trail Notes: The Root River Trail and the Harmony-Preston Valley State Bike Trail system combine to provide over 60 miles of paved trails.

Madison Lake, MN (L)

Campground: [Sakatah Trail Campground](#).

Hookups: Full

CG Notes: RV Park.

Trail: [Sakatah Singing Hills State Trail](#).

Trail Notes: The Sakatah Singing Hills State Trail is a 39 mile paved trail on an abandoned rail road grade.

Park Rapids, MN (0)

Campground: Heartland Trailside RV Camping.

Hookups: Full

CG Notes: RV Park. 218-252-0044.

Trail: [Heartland State Trail](#).

Trail Notes: The Heartland State Trail is a 49 mile multi-use trail on an abandoned railroad grade.

Peterson, MN (1)

Campground: [Peterson RV Campground](#). City Park.

Hookups: Full

CG Notes: City Park.

Trail: [Root River Trail](#).

Trail Notes: The Root River Trail and the Harmony-Preston Valley State Bike Trail system combine to provide over 60 miles of paved trails.

Preston, MN (K)

Campground: [Old Barn Resort](#).

Hookups: Full

CG Notes: RV Park.

Trail: [Root River Trail](#).

Trail Notes: The Root River Trail and the Harmony-Preston Valley State Bike Trail system combine to provide over 60 miles of paved trails.

Prior Lake, MN (M)

Campground: [Dakotah Meadows Campground](#).

Hookups: Full

CG Notes: This is part of Mystic Lake Casino.

Trail: [Spring Lake Regional Park](#).

Trail: [Big Woods Regional Trail](#).

Trail Notes: This campground is 0.6 miles from Spring Lake Regional Park where there are 3 miles of paved trails. These trails connect to the Big Woods Regional Trail which is another 12.4 miles of paved trails.

Shafer, MN (G)

Campground: [Wildwood RV Park & Campground](#).

Hookups: Full

CG Notes: RV Park. The campground describes itself as located in Taylor Falls. It is partway between Taylor Falls and Shafer.

Trail: [Swedish Immigrant Regional Trail](#).

Trail Notes: The Swedish Immigrant Regional Trail goes right through the campground. This is a 20 mile, hard-surfaced, multi-use trail.

Wadena, MN (N)

Campground: [Sunnybrook Park & Campground](#).

Hookups: Full

CG Notes: City Park. Call (218) 631-7707 to make reservations.

Trail: [Leaf River Bike Trail](#).

Trail Notes: In the park, is the Leaf River Bike Trail. This is a 3 1/2 mile paved bike trail.

Walker, MN (B)

Campground: [Trails RV Park](#).

Hookups: Full

CG Notes: RV Park.

Trail: [Heartland State Trail](#).

Trail: [Paul Bunyon State Trail](#).

Trail Notes: The campground is located directly on the Heartland State Trail. The Heartland Trail connects with the Paul Bunyon State Trail, and you can ride on that all the way to Bemidji.

Walker, MN (B)

Campground: [Walt's Hidden Acres RV Park](#).

Hookups: Full

CG Notes: RV Park.

Trail: The [Heartland State Trail](#).

Trail: [Paul Bunyon State Trail](#).

Trail Notes: The campground is located near the Heartland State Trail. This is a 49 mile multi use trail. The Heartland Trail connects with the Paul Bunyon State Trail which is 115 miles long. To get to the trail, you can leave from the campground onto our county road for about a block or so and take a right onto another a road for about 1/8 of a mile to connect to the trail. Neither road is very busy. Or you can take our county road for about a mile and connect right onto the trail.

Mississippi



Waveland, MS

Campground: [Buccaneer State Park](#).

Hookups: Full

CG Notes: State Park.

Trail Notes: There is a bike trail which runs from the Washington Street Pier in Bay St. Louis, through Buccaneer State park, and ends near the Waveland Pier.

[Click Here for the Table of Contents](#)

Missouri



Branson, MO (J)

Campground: [Table Rock State Park](#).

Hookups: Full

CG Notes: State Park.

Trail: [Lakeshore Trail](#).

Trail Notes: The Lakeshore Trail starts at the park's marina, travels along the shore of Table Rock Lake, and ends at the Dewey Short Visitor Center. It is a paved, mostly flat trail.

Related Blog Post: [Branson Bound and Budgeted](#).

Cape Girardeau, MO (F)

Campground: [Cape Camping & RV Park](#).

Hookups: Full

CG Notes: RV Park.

Trail: [Cape LaCroix Trail](#).

Trail Notes: The Cape LaCroix Trail is right behind the campground. This is a ten mile paved trail.

Defiance, MO (E)

Campground: [Beyond the Trail RV Park](#).

Hookups: Full

CG Notes: RV Park.

Trail: [The Katy Trail](#).

Trail Notes: The Katy Trail. This is a 240 mile, crushed limestone surface trail, across Missouri.

Greenville, MO (H)

Campground: [Greenville Recreation Area](#).

Hookups: Full

CG Notes: Army Corps of Engineers.

Trail: [bike trail](#).

Trail Notes: There is a two mile bike trail into Greenville. The path also goes along the edge of the campground and the river.

Related Blog Post: [Greenville Trail to Town](#).

Lesterville, MO (I)

Campground: [Johnson's Shut-Ins State Park](#)

Hookups: Full

CG Notes: State Park.

Trail: [Black River Trail System](#).

Trail Notes: The Black River Trail System is a 3.15 mile paved trail in the park.

Related Blog Post: [6 Things to do at Johnson Shut-Ins](#).

New Franklin, MO (B)

Campground: [The Katy Roundhouse](#).

Hookups: Full

CG Notes: RV Park.

Trail: [The Katy Trail](#).

Trail Notes: The Katy Trail is a 240 mile, crushed limestone surface trail across Missouri.

St. Charles, MO (D)

Campground: [Sundermeier RV Park](#).

Hookups: Full

CG Notes: RV Park.

Trail: [The Katy Trail](#).

Trail: [Boshcert Greenway](#).

Trail: [Creve Coeur Lake Park](#).

Trail Notes: The Katy Trail is a Missouri State Park which is right behind the campground. The Katy Trail runs across the state of Missouri. There is lots of bike riding in the area. The Boshcert Greenway can also be accessed via Olive Street from the Katy Trail. There is also a connecting trail from the Katy Trail to Creve Coeur Lake Park.

St. Peters, MO (C)

Campground: [370 Lakeside Park](#).

Hookups: Full

CG Notes: City Park. Located in St. Charles County, not far from Main Street St. Charles and the Katy Trail.

Trail: [bike trail](#).

Trail Notes: The bike trail goes around the lake at the campground for about four miles, and it also goes into St. Peters.

Related Blog Post: [A Tale of Two Bike Trails](#)

Smithville, MO (A)

Campground: [Smith's Fork Campground](#).

Hookups: Full

CG Notes: County Park.

Trail Notes: There is a paved trail within the park. There is also a natural/gravel surface trail which connects to the Clay County Parks Trail. This is about 3 miles.

Springfield, MO (K)

Campground: [Cooks RV Motor Park](#).

Hookups: Full

CG Notes: RV Park.

Trail: [Fulbright Spring Greenway Trail](#).

Trail Notes: Through the back of the campground, you can enter a neighborhood, ride on a sidewalk all the way to Bike Trail #1 which eventually connects to the Fulbright Spring Greenway Trail. Check Google Maps or ask in the campground office for directions. This is approximately a 6 mile ride, one way. The bike trail is currently being expanded and will run very close to the campground. Access to the trail from the campground is currently being investigated.

Wappapello, MO (G)

Campground: [Peoples Creek](#).

Hookups: Full

CG Notes: Army Corps of Engineers.

Trail Notes: There is a 3.2 mile paved trail which runs from Peoples Creek boat ramp to Redman Creek Campground East. This trail contains some very steep hills near the Redman Creek side. In fact, one hill I could not get up on my ebike of 750 watts even though the battery was nearly fully charged.

Wappapello, MO (G)

Campground: [Redman Creek Recreation Area](#).

Hookups: Full

CG Notes: Army Corps of Engineers.

Trail Notes: There is a 3.2 mile paved trail which runs from Peoples Creek boat ramp to Redman Creek Campground East. This trail contains some very steep hills near the Redman Creek side. In fact, one hill I could not get up on my ebike of 750 watts even though the battery was nearly fully charged.

Windsor, MO (L)

Campground: [Farrington City Park](#).

Hookups: Full

CG Notes: City Park. This campground is located near where the Katy Trail and the Rock Island Spur meet.

Trail: [Katy Trail State Park](#).

Trail: [Rock Island Spur](#).

Trail Notes: The Katy Trail is a 240 mile, crushed limestone surface trail, across Missouri. The Rock Island Spur is 47.5 miles.

Montana



Great Falls, MT

Campground: [Great Falls RV Park](#).

Hookups: Full

CG Notes: RV Park.

Trail: [River's Edge Trail](#).

Trail Notes: The River's Edge Trail starts right outside the campground. There are miles of paved trail.

Nebraska



Ashland, NE (E)

Campground: [Little Creek Campground](#).

Hookups: Full

CG Notes: James M. Robb Colorado River State Park.

Trail: [within the park](#).

Trail Notes: There are 3 miles of paved trails within the park.

Atkinson, NE (B)

Campground: [Oregon Trail RV Park](#).

Hookups: Full

CG Notes: RV Park.

Trail: [The Cowboy Trail](#).

Trail Notes: The Cowboy Trail. 187 miles Rail-to-Trail crushed limestone.

Beatrice, NE (F)

Campground: [Chautauqua Park Campground](#).

Hookups: Full

CG Notes: City Park.

Trail: [ten miles of trails](#)

Trail Notes: The City of Beatrice maintains over ten miles of trails suitable for bike riding. In addition, there are numerous trails outside the city limits.

Kearney, NE (G)

Campground: [Kearney RV Park & Campground](#).

Hookups: Full

CG Notes: RV Park.

Trail: [Pioneer's Path Trail](#).

Trail Notes: Pioneer's Path Trail can be accessed from the campground. It is 0.8 miles straight down E. 1st Street which does have a sidewalk. Pioneer's Path Trail is a 3.8 paved pathway which connects to the Kearney 13 mile bike trail system.

Contributor: Thanks to my friend and fellow blogger, Julia T. for emailing in this location!

Contributor's Blog: [Twosnatravel.com](#).

Omaha, NE (D)

Campground: [East Cunningham Campground](#). Lake Cunningham.

Hookups: Full

CG Notes: City Park.

Trail: [paved trail around Lake Cunningham](#).

Trail Notes: There is a 6.2 mile paved trail around Lake Cunningham. You can ride to the trail from the campground.

Scottsbluff, NE (H)

Campground: [Riverside Campground](#).

Hookups: Full

CG Notes: City Park.

Trail: [paved trail](#).

Trail Notes: The campground is adjacent to the Monument Valley Pathway. This is a 7.1 paved trail.

South Sioux City, NE (C)

Campground: [Scenic Park Campground](#).

Hookups: Full

CG Notes: City Park. Reservations are not made online. To make a reservation, call 402-494-7531.

Trail: [South Sioux City](#).

Trail Notes: The paved trail in Scenic Park is about 3/4 of a mile; however, the trail connects to a 13 mile loop which goes around South Sioux City.

Valentine, NE (A)

Campground: [Wacky West Travel Park](#).

Hookups: Full

CG Notes: RV Park. 702 E C St. Valentine, NE 69201. Call (402) 376-1771 for reservations.

Trail: [The Cowboy Trail](#).

Trail Notes: The Cowboy Trail. This is a 187 mile Rail-to-Trail crushed limestone.

Nevada



Boulder City, NV

Campground: [Lake Mead RV Village at Boulder Beach](#).

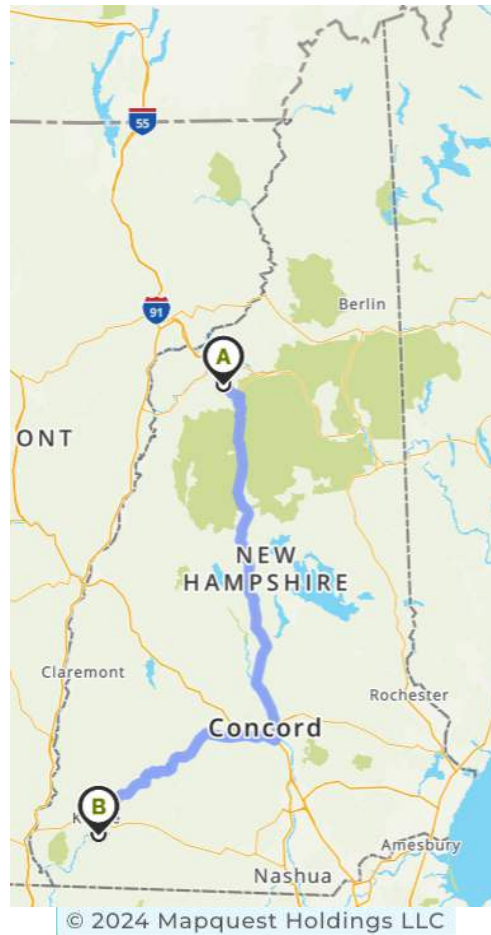
Hookups: Full

CG Notes: Lake Mead National Recreation Area.

Trail: [River Mountains Loop Trail](#).

Trail Notes: The River Mountains Loop Trail is approximately 34 miles long. The trail is both paved and concrete and is 12 feet wide.

New Hampshire



Franconia, NH (A)

Campground: [Cannon Mountain RV Park](#).

Hookups: Full

CG Notes: Franconia Notch State Park. There are a limited number of RV sites available.

Trail: [Franconia Notch Bike Path](#).

Trail Notes: The RV campground is located about 150 yards from the Franconia Notch Bike Path. This is a 8.7 mile paved bike path.

Swanzey, NH (B)

Campground: [Ashuelot River Campground](#).

Hookups: Full

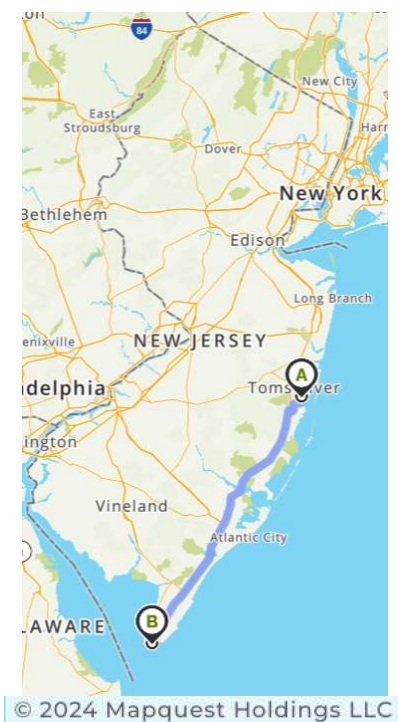
CG Notes: RV Park.

Trail: [Ashuelot Rail Trail](#).

Trail Notes: The campground has direct access to the Ashuelot Rail Trail. This is a 21 mile rail trail. The surface is varied - asphalt, ballast, cinder, crushed stone, and dirt. It is a six mile ride into the town of Keene.

Contributor: Thanks to Jim Black from Pennsylvania for emailing in this location!

New Jersey



Bayville, NJ (A)

Campground: [Cedar Creek Campground](#).

Hookups: Full

CG Notes: RV Park.

Trail: [Barnegat Branch Rail Trail](#).

Trail Notes: The campground has direct access to The Historic Barnegat Branch Rail Trail. This is a 15.6 mile rail trail. The rail bed is made of stone dust.

Contributor: Thanks to Jim Black from Pennsylvania for emailing in this location!

Cape May, NJ (B)

Campground: [Beachcomber Camping Resort](#).

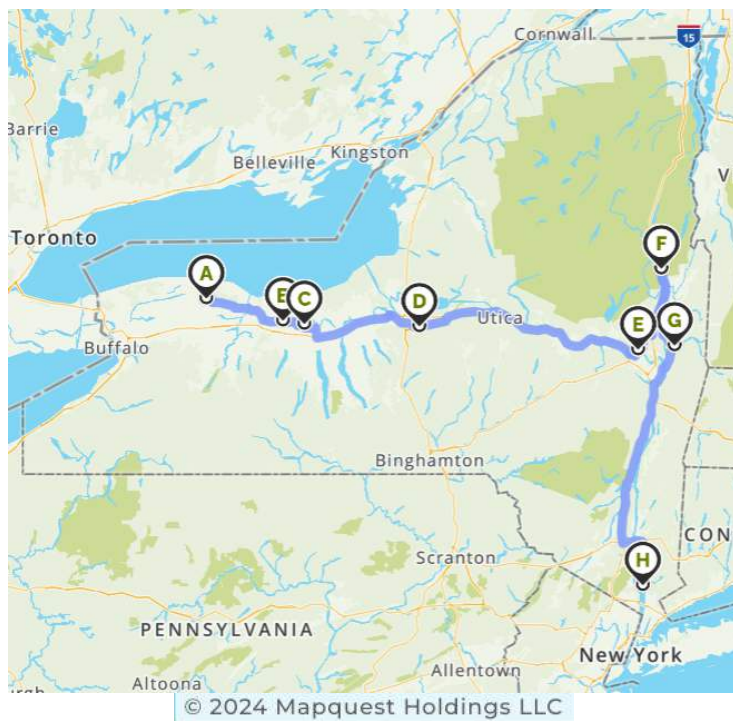
Hookups: Full

CG Notes: RV Park.

Trail: [Cold Spring Bike Path](#).

Trail Notes: The Cold Spring Bike Path is right across the street from the campground. The Cold Spring Bike Path is a paved 2.7 mile trail which connects with the paved Middle Township Bike Path which is 8.9 miles. These trails will take you from Historic Cold Spring Village to Cape May County Park and Zoo.

New York



Croton-on-Hudson, NY (H)

Campground: [Croton Point Park Campground](#).

Hookups: Full

CG Notes: County Park.

Trail: [the park](#).

Trail Notes: There is a 2.5 mile paved trail which begins right outside the park and goes to Senasqua Park.

Holley, NY (A)

Campground: [Red Rocks Ponds RV Resort](#).

Hookups: Full

CG Notes: RV Park.

Trail: [Empire State Trail](#).

Trail Notes: The Empire State Trail is a 750 mile trail.

Fayetteville, NY (D)

Campground: [Green Lakes State Park](#)

Hookups: Full

CG Notes: State Park.

Trail: [Empire State Trail](#).

Trail Notes: The Empire State Trail is a 750 mile trail.

Glenville, NY (E)

Campground: [Arrowhead Marina & RV Park](#).

Hookups: Full

CG Notes: RV Park.

Trail: [Mohawk Hudson Bikeway](#).

Trail Notes: The campground is a 0.7 mile ride to the Mohawk Hudson Bikeway. This is a 37.2 mile paved trail.

Lake George, NY (F)

Campground: [King Phillip's Campground](#).

Hookups: Full

CG Notes: RV Park.

Trail: [Warren County Bikeway](#).

Trail Notes: Right outside the campground is the Warren County Bikeway. This is a 9.4 mile paved trail

Lake George, NY (F)

Campground: [Lake George RV Park](#).

Hookups: Full

CG Notes: RV Park.

Trail: [Warren County Trail System](#).

Trail Notes: There are 3 miles of trails within the RV Park. These trails connect with the Warren County Trail System which is a 9.4 mile multi-use trail.

Lake George, NY (F)

Campground: [Whippoorwill Motel and Campground](#).

Hookups: Full

CG Notes: RV Park.

Trail: [Warren County Trail System](#).

Trail Notes: The campground has access to the Warren County Trail System which is a 9.4 mile multi-use trail.

Macedon, NY (B)

Campground: [Red's Twilight on the Erie RV Resort](#).

Hookups: Full

CG Notes: RV Park.

Trail: [Empire State Trail](#).

Trail Notes: The Empire State Trail is a 750 mile trail trail.

Newark, NY (C)

Campground: [Whispering Winds Campground](#).

Hookups: Full

CG Notes: RV Park.

Trail: [Empire State Trail](#).

Trail Notes: The Empire State Trail is a 750 mile trail trail.

Schaghticoke, NY (G)

Campground: [Adventure Bound Camping Resort at Deer Run](#).

Hookups: Full

CG Notes: RV Park.

Trail: [Empire State Trail](#).

Trail Notes: The Empire State Trail is a 750 mile trail trail.

North Carolina



Asheville, NC

Campground: [Wilson's Riverfront RV Park](#).

Hookups: Full

CG Notes: RV Park.

Trail: [French Broad River Greenway](#).

Trail Notes: The French Broad River Greenway runs right through the campground. This paved trail is part of a regional trail system.

Ohio



Brookville, OH (C)

Campground: [Dayton KOA Holiday](#).

Hookups: Full

CG Notes: RV Park.

Trail: [Wolf Creek Trail](#).

Trail Notes: The campground is 2.7 miles from the Wolf Creek Trail. This is an 18.5 mile paved, multi-use trail. As per the contributor, from campground turn left on Wellbaum Road, then right on East Westbrook Road, finally, a slight right onto Wolf Creek Trail. The 2.7 miles are on roads, so please use caution.

Contributor: Thanks to Vicki M. from Bradenton, Florida for emailing in this location!

Butler, OH (E)

Campground: [River Trail Crossing RV Park](#).

Hookups: Full

CG Notes: RV Park.

Trail: [Richland B & O Bike Trail](#).

Trail Notes: The Richland B & O Bike Trail is a paved 18.4 mile trail which is directly across the street from the campground.

Cincinnati, OH (A)

Campground: [Winton Woods Campground](#).

Hookups: Full

CG Notes: County Park.

Trail: [paved trail within the park](#).

Trail Notes: There is a 2.6 Mile paved trail within the park.

Geneva, OH (G)

Campground: [Geneva State Park](#).

Hookups: Full

CG Notes: State Park.

Trail: [paved trail in the park](#).

Trail Notes: There is a 2 mile paved trail in the park.

Lakeview, OH (D)

Campground: [Indian Lake State Park](#).

Hookups: Full

CG Notes: State Park.

Trail: [3.5 paved multi-use trail](#).

Trail Notes: There is a 3.5 paved multi-use trail in the park, located on the West Bank.

Mineral City, OH (F)

Campground: [Atwood Lake Park Campground](#).

Hookups: Full

CG Notes: Muskingum Watershed Conservancy District.

Trail: [Atwood Lakes Trails](#).

Trail Notes: There are between 3 and 4 miles of improved surface trail in the park that are good for bike riding. The trails are a combination of paved and crushed stone trails. Cemetery Bay and Eagle Trail are both crushed stone. Woodland trail and part of Beach Trail are paved. The three trails are connected and you would be able to ride a bike from the SR 542 trailhead on Cemetery Bay to the other end of Woodland Trail for a 3 mile ride one way.

Xenia, OH (B)

Campground: [Caesar Ford Park](#).

Hookups: Full

CG Notes: County Park.

Trail: [Xenia-Jamestown Connector](#).

Trail: [Little Miami Scenic Trail](#).

Trail: [Creekside Trail](#).

Trail: [Ohio-to-Erie Trail](#).

Trail Notes: The Xenia-Jamestown Connector goes through the park. The Xenia-Jamestown Connector is an 18 mile paved trail which connects to three other trails: Little Miami Scenic Trail, Creekside Trail, and Ohio-to-Erie Trail.

Oklahoma



Braggs, OK (E)

Campground: [Greenleaf State park.](#)

Hookups: Full

CG Notes: State Park.

Trail Notes: There is a 1.5 mile paved trail starting near the park office.

Edmond, OK (A)

Campground: [Central State Park Campground](#).

Hookups: Full

CG Notes: State Park. Arcadia Lake.

Trail: [3 mile multi-use paved trail](#).

Trail Notes: There is a 3 mile multi-use paved trail within the park.

Hulbert, OK (D)

Campground: [Sequoyah State Park](#).

Hookups: Full

CG Notes: State Park. Choctaw and Seminole Campgrounds have FHU.

Trail Notes: The Sequoyah Paved Trail is a 3.4 mile paved trail which begins at the nature center.

Sand Springs, OK (B)

Campground: [Brush Creek Park Campground](#).

Hookups: Full

CG Notes: Army Corps of Engineers.

Trail Notes: There is a 1 mile asphalt paved trail adjacent to the campground.

Sand Springs, OK (B)

Campground: [Keystone State Park](#).

Hookups: Full

CG Notes: State Park.

Trail Notes: The Keystone Lake Loop is a 2 mile, mostly paved, loop around the lake. The part that is not paved is crushed stone.

Tulsa, OK (C)

Campground: [Cherry Hill Mobile Home & RV Park](#).

Hookups: Full

CG Notes: RV Park.

Trail: [River Parks West Bank Trail](#).

Trail Notes: The campground is adjacent to the River Parks West Bank Trail. This is a 8 mile hard surface trail with connections to a regional trail system.

Tulsa, OK (C)

Campground: [Honcho RV Park](#).

Hookups: Full

CG Notes: RV Park.

Trail: [The New block, the Riverside and the Katy Trail](#).

Trail Notes: The campground is adjacent to several trails which lead into downtown Tulsa: The New block, the Riverside and the Katy Trail.

Tulsa, OK (C)

Campground: [West Bend RV Outpost](#).

Hookups: Full

CG Notes: RV Park.

Trail Notes: The campground is located on a bike trail which connects to a regional trail system.

Vian, OK (F)

Campground: [TenKiller State Park](#).

Hookups: Full

CG Notes: State Park.

Trail Notes: The state park has a multi-use paved trail which is 1.5 miles in length.

Oregon



Buxton, OR (C)

Campground: [L.L. Stub Stewart State Park](#)

Hookups: Full

CG Notes: State Park.

Trail: [Banks-Vernonia State Trail](#).

Trail Notes: The Banks-Vernonia State Trail is a paved 21 mile trail.

Central Point, OR (G)

Campground: [Southern Oregon RV Park](#).

Hookups: Full

CG Notes: County Park.

Trail: [Bear Creek Greenway Trail](#).

Trail Notes: The Bear Creek Greenway Trail is at the front entrance of the RV park. This is a 20 mile paved, multi-use trail.

Thank you to Barb from Cottonwood, Arizona for emailing in this location!

Diamond Lake, OR (F)

Campground: [Diamond Lake RV Park](#).

Hookups: Full

CG Notes: RV Park.

Trail: [paved trail around the lake](#).

Trail Notes: There is a 12 mile paved trail around the lake.

Hammond, OR (A)

Campground: [Astoria-Warrenton-Seaside KOA](#).

Hookups: Full

CG Notes: RV Park.

Trail: [Fort Stevens State Park](#).

Trail Notes: This campground is directly across from Fort Stevens State Park where there is a bike trail system.

Hammond, OR (A)

Campground: [Fort Stevens State Park](#).

Hookups: Full

CG Notes: State Park.

Trail Notes: There is a bike trail system within the park.

Newberg, OR (E)

Campground: [Champoeg State Park](#).

Hookups: Full

CG Notes: State Park.

Trail: [trail from the park to the town of Butteville](#).

Trail Notes: There is a 3.7 paved trail from the park to the town of Butteville.

Portland, OR (D)

Campground: [Columbia River RV Park](#).

Hookups: Full

CG Notes: RV Park.

Trail: [Marine Drive Trail](#).

Trail Notes: This is an 18 mile multi-use path that runs along the top of a dike. As per our contributor: "Leave the Park and turn right on Marine Drive. Ride the bicycle shoulder 0.8 miles and you can get on the Marine Drive Trail (18 miles). You pass the Portland airport and can see all the action (they also fly a pattern over the RV park which we love. Not so close as to be bothersome though.) The three sections (see Traillink Map) are not connected but we easily rode on Marine Drive to connect the sections. Not crazy about road riding but we are both 79 and did it with no trouble. The first section of the Marine Drive Trail connects directly to the I-205 Multi-use Path (18.5miles) which heads south. I liked this. It is more urban/past industrial stuff/beautiful older houses/lots of stuff to look at. If you leave the RV Park and turn left on Marine Drive, you can ride the sidewalk about a block and then take the right fork on the road towards the river. Ride along lots of floating houses and boats-this is another section of the Marine Drive Trail and continues on (see Traillink map)."

Contributor: Thank you to Barb from Cottonwood, Arizona for emailing in this location!

Vernonia, OR (B)

Campground: [Anderson Park](#).

Hookups: Full

CG Notes: City Park.

Trail: [Banks-Vernonia State Trail](#).

Trail Notes: The Banks-Vernonia State Trail is a paved 21 mile trail.

Pennsylvania



Connellsville, PA (C)

Campground: [The Blue Canoe RV Resort](#).

Hookups: Full

CG Notes: RV Park.

Trail: The [Great Allegheny Passage](#).

Trail Notes: The Great Allegheny Passage runs adjacent to the campground. This is a 150 mile trail which is crushed limestone. There are a few short sections which are paved.

Erie, PA (A)

Campground: [Sara's Campground](#).

Hookups: Full

CG Notes: RV Park.

Trail: [Presque Isle Bike Trail](#).

Trail Notes: The campground is adjacent to the Presque Isle Bike Trail. This is a 13.5 mile paved trail in Presque Isle State Park.

Jonestown, PA (F)

Campground: [Jonestown/Hershey NE KOA Journey](#).

Hookups: Full

CG Notes: RV Park.

Trail: [Swatara Rail Trail](#).

Trail Notes: The campground is located right at the Swatara Rail Trail. This is a 10 mile multi-surface trail; some parts are gravel. The trail does intersect the Bear Hole Trail.

Patton, PA (D)

Campground: [Prince Gallitzin State Park](#).

Hookups: Full

CG Notes: State Park.

Trail: [2.3 mile multi-use trail](#).

Trail Notes: There is a 2.3 mile multi-use trail around the perimeter of the campground. There are also mountain biking trails in the park.

Sandy Lake, PA (B)

Campground: [Goddard Park Vacationland Campground](#).

Hookups: Full

CG Notes: RV Park.

Trail: [Maurice K. Goddard State Park](#).

Trail Notes: There is a 12 mile paved trail around the lake at Maurice K. Goddard State Park which is located nearby. It is a 0.5 mile ride to the trailhead.

York, PA (E)

Campground: [Indian Rock Campground](#).

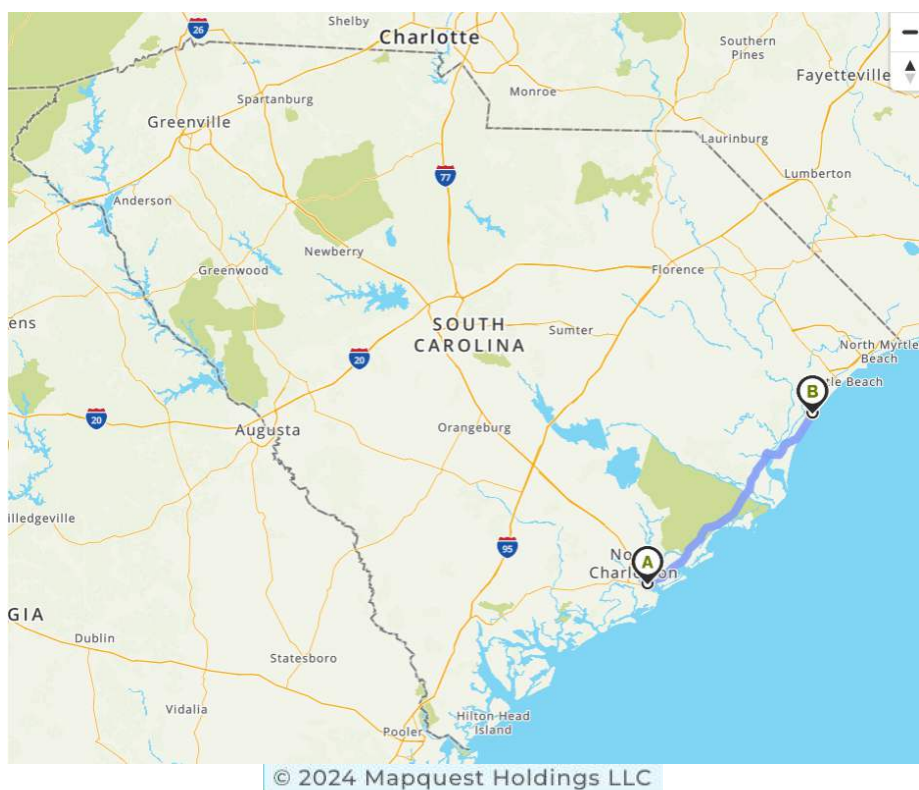
Hookups: Full

CG Notes: RV Park.

Trail: [York Heritage Trail](#).

Trail Notes: The campground is adjacent to the York Heritage Trail. This is a 27 mile rail trail.

South Carolina



Charleston, SC (A)

Campground: [James Island County Park and Campground](#).

Hookups: Full

CG Notes: County Park.

Trail Notes: There are 4 miles of paved trails within the park. These trails do not connect with other trails; although, there are trails in the city of Charleston (West Ashley Greenway.)

Murrells Inlet, SC (B)

Campground: [Huntington Beach State Park](#).

Hookups: Full

CG Notes: State Park.

Trail: [Waccamaw Neck Bikeway](#).

South Dakota



© 2024 Mapquest Holdings LLC

Custer, SD (B)

Campground: [Buffalo Ridge Camp Resort](#).

Hookups: Full

CG Notes: RV Park.

Trail: [George S. Mickelson Trail](#).

Trail Notes: The George S. Mickelson Trail is a crushed limestone and gravel trail which is 109 miles.

Custer, SD (B)

Campground: [Echo Valley Park](#).

Hookups: Full

CG Notes: RV Park.

Trail: [George S. Mickelson Trail](#).

Trail Notes: The campground is located 0.3 miles from the George S. Mickelson Trail. This is a crushed limestone and gravel trail which is 109 miles.

Custer, SD (B)

Campground: [Fort Welikit Family Campground](#).

Hookups: Full

CG Notes: RV Park.

Trail: [George S. Mickelson Trail](#).

Trail Notes: The campground is located 0.75 miles down a country road from the George S. Mickelson Trail. This is a crushed limestone and gravel trail which is 109 miles.

Custer, SD (B)

Campground: Heritage Village Campground.

Hookups: Full

CG Notes: Heritage Village Campground. RV Park. 24827 Village Ave. Custer, SD 57730 Phone: (605) 673-5005

Trail: [George S. Mickelson Trail](#).

Trail Notes: This campground is located on the George S. Mickelson Trail. This is a crushed limestone and gravel trail which is 109 Miles.

Deadwood, SD (E)

Campground: [Whistler Gulch Campground and RV Park](#).

Hookups: Full

CG Notes: RV Park.

Trail: [George S. Mickelson Trail](#).

Trail Notes: The George S. Mickelson Trail is right across the street from the campground.

Edgemont, SD (A)

Campground: [Edgemont Campground](#).

Hookups: Full

CG Notes: RV Park. 918 2nd Ave. Edgemont, SD 57735 (605) 891-9728

Trail: [George S. Mickelson Trail](#).

Trail Notes: The George S. Mickelson Trail is a crushed limestone and gravel trail. 109 miles.

Hill City, SD (C)

Campground: [Black Hills Trailside Park Resort](#).

Hookups: Full

CG Notes: RV Park.

Trail: [George S. Mickelson Trail](#).

Trail Notes: The George S. Mickelson Trail is a crushed limestone and gravel trail. 109 miles.

Hill City, SD (C)

Campground: [High Country Guest Ranch](#).

Hookups: Full

CG Notes: Vacation Ranch with Campground.

Trail: [George S. Mickelson Trail](#).

Trail Notes: The campground is directly on the George S. Mickelson Trail. This is a crushed limestone and gravel trail which is 109 miles long.

Hill City, SD (C)

Campground: [Larsson's Crooked Creek RV Resort](#).

Hookups: Full

CG Notes: RV Park.

Trail: [George S. Mickelson Trail](#).

Trail Notes: The George S. Mickelson Trail passes through the resort. This is a crushed limestone and gravel trail which goes on for 109 miles.

Hill City, SD (C)

Campground: [Rafter J Bar Ranch](#).

Hookups: Full

CG Notes: RV Park. For info and reservations, call (605) 574-2527.

Trail: [George S. Mickelson Trail](#).

Trail Notes: This campground is adjacent to the George S. Mickelson Trail. This is a crushed limestone and gravel trail which goes on for 109 miles.

Lead, SD (D)

Campground: [Whitetail Creek Resort](#).

Hookups: Full

CG Notes: RV Park.

Trail: [George S. Mickelson Trail](#).

Trail Notes: The George S. Mickelson Trail is a crushed limestone and gravel trail. 109 miles.

Sioux Falls, SD (G)

Campground: [Tower Campground](#).

Hookups: Full

CG Notes: RV Park.

Trail: [Sioux Falls Recreation Trail](#).

Trail Notes: Sioux Falls Recreation Trail is paved and runs through downtown and Falls Park. 26 miles. It is located just a few blocks from the campground. The campground office has a map of how to get there.

Spearfish, SD (F)

Campground: [Spearfish City Campground](#).

Hookups: Full

CG Notes: RV Park.

Trail: [Spearfish Recreation Path](#).

Trail Notes: The Spearfish Recreation Path is a 7.5 mile path which links the campground to city parks.

Tennessee



Townsend, TN

Campground: [Little River Campground](#).

Hookups: Full

CG Notes: RV Park.

Trail: [Townsend Historical Trail](#).

Trail Notes: The campground is right next to the Townsend Historical Trail. This is a paved 10 mile trail which runs along both sides of the Little River.

Townsend, TN

Campground: [Mountaineer Campground](#).

Hookups: Full

CG Notes: RV Park.

Trail: [Townsend Historical Trail](#).

Trail Notes: The campground is right next to the Townsend Historical Trail. This is a paved 10 mile trail which runs along both sides of the Little River and the main road. To get to the trail on the other side, there are two tunnels which cross under the main road. To get to the tunnel closest to the campground, turn right out of the campground. The tunnel is up just a bit, right past the IGA which sits down from the trail. The other tunnel is at the far end of the trail.

Townsend, TN

Campground: [Townsend-Great Smokies KOA](#).

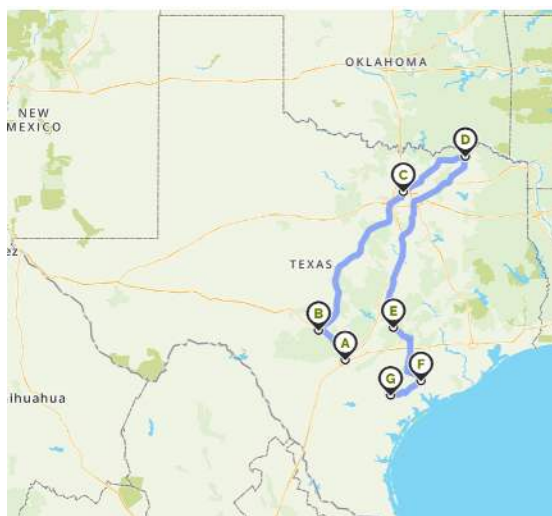
Hookups: Full

CG Notes: RV Park.

Trail: [Townsend Historical Trail](#).

Trail Notes: The campground is right next to the Townsend Historical Trail. This is a paved 10 mile trail which runs along both sides of the Little River.

Texas



© 2024 Mapquest Holdings LLC

Bastrop, TX (E)

Campground: [Bastrop State Park](#).

Hookups: Full

CG Notes: State Park.

Trail: [Tree Army Trails](#).

Trail Notes: The "Tree Army Trails" are 4.5 miles of paved trails. They loop around in the north part of the park. There is additional bike riding; however, it is on park roads. There is a scenic park back road which is 12 miles and hilly; it takes you to Buescher State Park.

Contributor: Thanks to my friend and fellow blogger, Julia T. for emailing in this location!

Contributor's Blog: [Twosnatravel.com](#).

Edna, TX (F)

Campground: [Brackenridge Park & Campground](#).

Hookups: Full

CG Notes: County Park.

Trail: [Hike and Bike Trail](#).

Trail Notes: The Hike and Bike Trail is 5 miles and is within the park. This is a white crushed gravel, multi-use trail.

Goliad, TX (G)

Campground: [Goliad State Park](#).

Hookups: Full

CG Notes: State Park.

Trail: [Angel of Goliad Hike and Bike Trail](#).

Trail Notes: The Angel of Goliad Hike and Bike Trail is 2.5 miles.

Grapevine, TX (C)

Campground: [The Vineyards Campground and Cabins](#).

Hookups: Full

CG Notes: City Park.

Trail: [Big Bear Creek Trail](#).

Trail Notes: One can ride out of the campground on wide sidewalks to Oak Grove Park. At the park is Big Bear Creek Trail. This trail is a paved 3.5 mile trail; however, it connects to other trails. A loop ride from the campground and back on these trails is about 14 miles.

Related Blog Post: [Raisins or Wine](#).

Kerrville, TX (B)

Campground: [Kerrville-Schreiner Park Campground](#).

Hookups: Full

CG Notes: City Park.

Trail: [Kerrville River Trail](#).

Trail Notes: The Kerrville River Trail begins at the park. This is a 6 mile paved trail.

Paris, TX (D)

Campground: [Love Civic Center](#).

Hookups: Full

CG Notes: RV Park.

Trail: [North East Texas Trail](#).

Trail Notes: The campground is adjacent to the North East Texas Trail. (NETT) This trail is a 132 mile rail trail. The section from Paris to Blossom, Texas is paved and is about 8.6 miles.

San Antonio, TX (A)

Campground: [Traveler's World](#).

Hookups: Full

CG Notes: RV Park.

Trail: [Acequia Park Trail](#).

Trail Notes: The campground is located along the Acequia Park Trail. From the campground, you can ride the trail 5 miles into the downtown area along the San Antonio River. Or you can ride 5 miles in the other direction to several of the Missions. The Acequia Park Trail connects to other trails in the area.

Related Blog Post: [Mission Accomplished](#).

Utah



Bryce Canyon, UT (F)

Campground: [Ruby's Inn RV Park & Campground](#).

Hookups: Full

CG Notes: RV Park.

Trail: [Bryce Canyon paved multi use trail](#).

Trail: [mile paved path which connects Red Canyon with Inspiration point](#).

Trail Notes: Right outside the RV park is the Bryce Canyon paved multi use trail. This is a 5 mile paved trail. Also, there is an 18 mile paved path which connects Red Canyon with Inspiration point.

Contributor: Thank you to David Kutz of Kingston, Washington, for emailing in this location!

Springdale, UT (E)

Campground: [Zion Canyon Campground & RV Resort](#).

Hookups: Full

CG Notes: RV Park.

Trail: [Pa'rus Trail](#).

Trail Notes: You can ride from the campground to Zion National Park. In the park is the Pa'rus Trail which is a 3.5 mile round trip paved trail. You are also allowed to ride on the park roads.

Moab, UT (G)

Campground: [Sun Outdoors Arches Gateway](#).

Hookups: Full

CG Notes: RV Park.

Trail: [Moab Canyon Pathway](#).

Trail Notes: This campground is across the street from Lions Park Bicycle Trailhead of the Moab Canyon Pathway. Take a left out of the RV park and ride the sidewalk about one half block. From there, it goes to an underpass and directly to the trail. From that point, you could head up the river for about 3 miles to the trails end, or you can head north for about 9 miles, past Arches and through the Moab scenery all the way up to Seven Mile RV and about 2-3 miles past that.

Contributor: Thank you to Barb from Cottonwood, Arizona for emailing in this location!

Moab, UT (G)

Campground: [Sun Outdoors North Moab](#).

Hookups: Full

CG Notes: RV Park.

Trail Notes: There is an 8.5 mile paved trail right outside the campground.

North Salt Lake, UT (B)

Campground: [Sun Outdoors Salt Lake City](#).

Hookups: Full

CG Notes: RV Park.

Trail: [Jordan River Parkway Trail](#).

Trail Notes: The campground is adjacent to the Jordan River Parkway Trail. This is a 45 mile paved trail.

Provo, UT (C)

Campground: [Lakeside RV Campground](#).

Hookups: Full

CG Notes: RV Park.

Trail: [Provo River Parkway Trail](#).

Trail Notes: The campground has access to the Provo River Parkway Trail. This is a paved, multi-use 15 mile trail.

Contributor: Thank you to Barb from Cottonwood, Arizona for emailing in this location!

Salt Lake City, UT (B)

Campground: [Salt Lake City KOA](#).

Hookups: Full

CG Notes: RV Park.

Trail: [Jordan River Parkway Trail](#).

Trail: [Parley's Trail](#).

Trail: [Legacy Parkway Trail](#).

Trail Notes: Take a right out of the side street at the KOA. Follow the street to the small Cottonwood Park. Turn in at the park and follow the sidewalk to the first little right turn. You will see a small one way bridge-go over and you can go either north or south on the Jordan River Parkway Trail. This is a 45 mile trail. The South 12 miles is amazing(of course it goes many more miles) -directly on the water. Lots to look at..Parley's Trail is a direct shoot off from this trail. The North is about 5-6 miles to the end but it flows seamlessly into the Legacy Parkway Trail.

Contributor: Thank you to Barb from Cottonwood, Arizona for emailing in this location!

South Weber, UT (A)

Campground: [Riverside RV Resort](#).

Hookups: Full

CG Notes: RV Park.

Trail: [Weber River Parkway Trail](#).

Trail: [Ogden River Parkway](#).

Trail Notes: The campground has access to the Weber River Parkway Trail which leads to the Ogden River Parkway. As per our contributor: Go out the RV entrance and 0.4 miles up Cottonwood St (no traffic) and you are the entrance to the Weber River Trail (12 miles). This trail also connects to the Ogden river Trail. The first two miles are dirt (good dirt) smoother than some parts of the paved trail! Fabulous trail - hugs the river the whole way

Contributor: Thank you to Barb from Cottonwood, Arizona for emailing in this location!

Washington, UT (D)

Campground: [Settler's Point Luxury RV Resort](#).

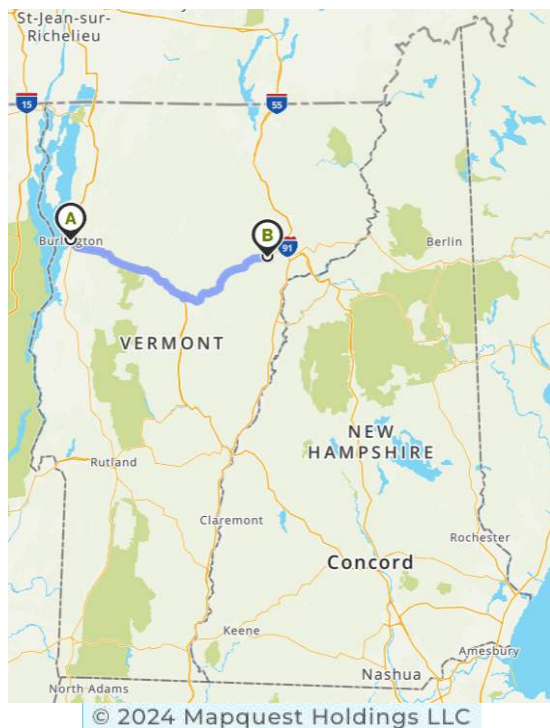
Hookups: Full

CG Notes: RV Park.

Trail: [location on Google Maps](#).

Trail Notes: There are miles of paved trails accessible right from the campground. Check out the location on Google Maps.

Vermont



Burlington, VT (A)

Campground: [North Beach Campground](#).

Hookups: Full

CG Notes: City Park.

Trail: [Burlington Greenway](#).

Trail: [Island Line Trail](#).

Trail Notes: The Burlington Greenway is 8 miles of paved path. It is part of the Island Line Trail which is a 14 mile trail along Lake Champlain.

Danville, VT (B)

Campground: [Sugar Ridge RV Village & Campground](#). RV Park.

Hookups: Full

CG Notes: RV Park.

Trail: [Lamoille Valley Rail Trail](#).

Trail Notes: A short trail from the campground leads to the Lamoille Valley Rail Trail. This is a packed gravel surface trail of 93 miles.

Virginia



© 2024 Mapquest Holdings LLC

Cape Charles, VA (F)

Campground: [Cape Charles-Chesapeake Bay KOA Resort](#).

Hookups: Full

CG Notes: RV Park.

Trail: [Southern Tip Hike and Bike Trail](#).

Trail Notes: There are miles of paved biking trails which can be accessed by riding on a road for 0.2 miles, including the Southern Tip Hike and Bike Trail which is a paved 5 mile trail.

Cape Charles, VA (F)

Campground: [Kiptopeke State Park](#).

Hookups: Full

CG Notes: State Park.

Trail: [biking trail](#).

Trail Notes: The main park road has a designated area for biking. Right outside the park, there is a 5 mile biking trail. You can ride to this paved bike trail from the campground. There are other natural surface bike trails within the park.

Damascus, VA (A)

Campground: [Damascus Creekside RV Park](#).

Hookups: Full

CG Notes: RV Park.

Trail: [Virginia Creeper Trail](#).

Trail Notes: The Virginia Creeper Trail is two blocks from the campground's entrance. This is a 34 mile rail to recreation trail.

Contributor: Thanks to Tony C. from Detroit, Michigan for emailing in this location!

Damascus, VA (A)

Campground: [Laurel Creek RV Park](#).

Hookups: Full

CG Notes: RV Park.

Trail: [Virginia Creeper Trail](#).

Trail Notes: The Virginia Creeper Trail. To get to the trail from the campground, ride down to Orchard Hill Road and go about 1,000 feet. Orchard Hill Road is a gravel residential road.

Contributor: Thanks to Tony C. from Detroit, Michigan for emailing in this location!

Fries, VA (D)

Campground: [Fries New River Trail RV Park](#).

Hookups: Full

CG Notes: RV Park.

Trail: [New River Trail State Park](#).

Trail Notes: The campground has easy access to New River Trail State Park. This is a 57 mile linear park on an abandoned railroad.

Marion, VA (C)

Campground: [Camp Burson](#). [Hungry Mother State Park](#).

Hookups: Full

CG Notes: State Park.

Trail: [Hungry Mother State Park](#).

Trail Notes: There are a number of biking trails within Hungry Mother State Park.

Whitetop, VA (B)

Campground: [Creeper Trail Campground](#).

Hookups: Full

CG Notes: RV Park.

Trail: [The Virginia Creeper Trail](#).

Trail Notes: The Virginia Creeper Trail. This is a 34 mile rail to recreational trail.

Contributor: Thank you to Tony W. from Detroit, Michigan for emailing in this location!

Williamsburg, VA (E)

Campground: [Chickahominy Riverfront Park Campground](#).

Hookups: Full

CG Notes: County Park.

Trail: [Virginia Capitol Bike Trail](#)

Trail Notes: The Virginia Capitol Bike Trail is a 51.7 Mile multi-use, fully paved trail.

Washington



Easton, WA (E)

Campground: [Lake Easton State Park](#).

Hookups: Full

CG Notes: State Park.

Trail: [Palouse to Cascades State Park Trail](#).

Trail Notes: There is a 6 mile trail in the park which connects to the Palouse to Cascades State Park Trail. The Palouse to Cascades State Park Trail is a 250 mile trail with varying surfaces. The state is working to improve the surface of the trail.

Issaquah, WA (D)

Campground: [Issaquah Village RV Park](#).

Hookups: Full

CG Notes: RV Park.

Trail: [East Lake Sammamish Trail](#).

Trail Notes: The East Lake Sammamish Trail runs in front of the park. The East Lake Sammamish Trail is an 11 mile trail but is part of a 44 mile regional trail corridor.

Liberty Lake, WA (I)

Campground: [Liberty Lake RV Campground](#).

Hookups: Full

CG Notes: RV Park.

Trail: [Centennial Trail](#).

Trail Notes: The campground is located on E. Appleway Avenue about 1.1 mile from the Liberty Lake State Trail Line. This is a 1.8 mile paved trail. E. Appleway is a four lane road; however, there is sidewalk the whole way. The Liberty Lake State Trail line then takes you to Centennial Trail. This is a 30 mile paved trail.

Port Angeles, WA (A)

Campground: [RV@Olympic](#).

Hookups: Full

CG Notes: RV Park.

Trail: [Olympic Discovery Trail](#).

Trail Notes: The campground is 0.7 mile from the Olympic Discovery Trail. This is a 135 mile trail. Much of the trail is paved. The campground is located on a dead end street (Old Deer Park road). When you exit the park, turn right and stop at Deer Park Rd. Turn left on Deer Park road to Deer Park Loop and turn left on Deer Park Loop. Deer Park Loop road takes you underneath the busy 101, and as you exit the underpass, Cedar Park road is on your left where the bike path is located.

Contributor: Thanks to Mark B. from Columbus, Ohio for emailing in this location!

Port Townsend, WA (C)

Campground: [Fort Worden Historical State Park](#).

Hookups: Full

CG Notes: State Park. Beach Campground.

Trail: [biking trails within the park](#).

Trail Notes: There are 8.3 miles of biking trails within the park. The trails are a combination of paved and dirt.

Richland, WA (G)

Campground: [Wright's Desert Gold Motel & RV Park](#).

Hookups: Full

CG Notes: RV Park.

Trail: [Columbia Park Trail](#).

Trail Notes: From the campground, ride about 1/2-2miles along Columbia Park Trail (a two lane road - not too busy). The road has a wide well marked bike path on each shoulder of the road, plus some sidewalk. The bike path merges into the Richland Riverfront Trail (7 miles) which joins the Sacagawea Heritage Trail (23 miles). This is along the Columbia River.

Contributor: Thank you to Barb from Cottonwood, Arizona for emailing in this location!

Sequim, WA (B)

Campground: [Sequim Bay State Park](#).

Hookups: Full

CG Notes: State Park.

Trail: [Olympic Discovery Trail](#).

Trail Notes: The state park has access to the Olympic Discovery Trail. The Olympic Discovery Trail is a 135 mile trail and is mostly paved.

Spokane, WA (H)

Campground: [Bowl & Pitcher Campground](#).

Hookups: Full

CG Notes: State Park. Riverside State Park. The number of full hook up sites is limited, but there are sites with partial hook ups.

Trail: [Centennial Trail](#).

Trail Notes: The campground connects to the Centennial Trail. The Centennial Trail is a 37 mile paved trail.

Spokane, WA (H)

Campground: [Spokane KOA Journey](#)

Hookups: Full

CG Notes: RV Park.

Trail: [Centennial Trail](#).

Trail Notes: The campground is located very close to the Centennial Trail. The Centennial Trail is a 37 mile paved trail.

Wenatchee, WA (F)

Campground: [Lincoln Rock State Park](#).

Hookups: Full

CG Notes: State Park.

Trail: [Rocky Reach Trail](#).

Trail: [Apple Capitol Recreation Loop Trail](#).

Trail Notes: From the campground, you can ride the Rocky Reach Trail to the Apple Capitol Recreation Loop Trail. The Rocky Reach Trail is a 5 mile paved trail which connects to the Apple Capitol Recreation Loop Trail. The Apple Capitol Recreation Loop Trail is a 10 mile paved trail.

Wenatchee, WA (F)

Campground: [Wenatchee Confluence State Park](#).

Hookups: Full

CG Notes: State Park.

Trail: [Apple Capitol Recreation Trail](#).

Trail Notes: The park is connected to the Apple Capitol Recreation Trail which is a 10 mile paved trail. The Apple Capitol Recreation Trail connects to the Rocky Reach Trail which is another 5 miles. There is also a 2.2 mile connecting trail which goes into the town of Wenatchee.

West Virginia



Marlinton, WV (B)

Campground: [Marlinton Creek and Trail](#).

Hookups: Full

CG Notes: RV Park. Phone: (304) 646-1832.

Trail: [Greenbrier River Trail](#).

Trail Notes: The campground borders the Greenbrier River Trail. This is a 78 mile rail trail.

Parsons, WV (A)

Campground: [Five River Campground](#).

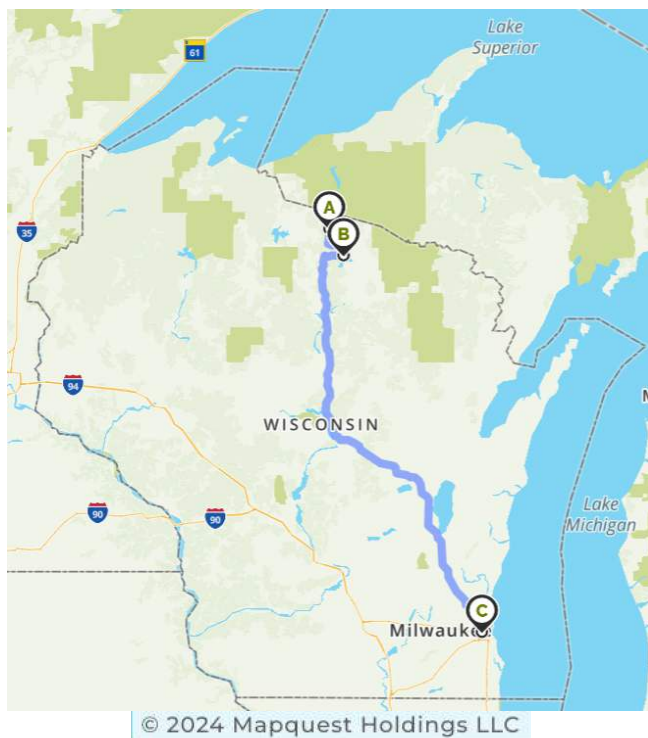
Hookups: Full

CG Notes: RV Park.

Trail: [Allegheny Highlands Trail](#).

Trail Notes: A short ride from the campground (0.7 mile) through town leads to the Allegheny Highlands Trail. This is a 26 mile trail.

Wisconsin



Boulder Junction, WI (A)

Campground: [Camp Holiday Campground](#).

Hookups: Full

CG Notes: RV Park.

Trail: [Heart of Vilas County Paved Bike System](#).

Trail Notes: The Heart of Vilas County Paved Bike System is 52 miles of paved trails. The trail is being extended and will pass right by Camp Holiday Campground.

St. Germain, WI (B)

Campground: [Lynn Anns Campground](#).

Hookups: Full

CG Notes: RV Park.

Trail: [Heart of Vilas County Paved Bike System](#).

Trail Notes: The Heart of Vilas County Paved Bike System is 52 miles of paved trails. The trail is about 3/4 mile from the campground's entrance. The road from the campground to access the trail does not have a lot of traffic.

West Allis, WI (C)

Campground: [Wisconsin State Fair RV Park](#).

Hookups: Full

CG Notes: State Fairgrounds.

Trail: [Hank Aaron State Trail](#).

Trail Notes: Hank Aaron State Trail is a 14 mile paved urban trail which runs from the shores of Lake Michigan to the Milwaukee/Waukesha county line. To reach the trail, from the campground, turn right onto W. Adler Street and then right again onto 76th Street.

Part 2 – Campgrounds with Partial Hook Ups

Arizona – Partial Hook Ups

Arizona – Tucson

Campground: [Catalina State Park](#).

Hookups: Partial

CG Notes: State Park.

Trail: [Tucson Loop](#).

Trail Notes: There is connector trail from the state park to the Tucson Loop which is a paved asphalt trail system of about 50 miles.

Contributor: Thanks to Patrick S from Arizona for emailing in this location!

Arkansas – Partial Hook Ups

Arkansas – Little Rock

Campground: [Maumelle Park Campground](#).

Hookups: Partial

CG Notes: Army Corps of Engineers.

Trail: [Arkansas River Trail](#).

Trail Notes: The campground is very close to the Arkansas River Trail which is an 88 mile multi-use trail.

California – Partial Hook Ups

California – Coronado

Campground: [Silver Strand State Beach](#).

Hookups: Partial

CG Notes: State Park.

Trail: [Bayshore Trail](#).

Trail Notes: A paved portion of the Bayshore Trail goes through the state park. This is a 24 mile trail; however, only 13 miles of it is a car free bicycle path. However, this paved path goes through the park. You can ride about 5 miles north to Coronado and about 5 miles south to Imperial Beach. on paved trails.

California – Half Moon Bay

Campground: [Half Moon Bay State Beach](#).

Hookups: Partial

CG Notes: State Park. Francis Beach Campground.

Trail: [Half Moon Coastside Trail](#).

Trail Notes: The campground is adjacent to the Half Moon Coastside Trail. This is a three mile trail which does connect to other trails. For more info, view on Google Maps.

California – Perris

Campground: [Lake Perris Recreation Area](#).

Hookups: Partial

CG Notes: State Park.

Trail: [paved trail around the lake](#).

Trail Notes: There is a 9 mile paved trail around the lake.

Colorado – Partial Hook Ups

Colorado – Carbondale

Campground: [Carbondale-Crystal River KOA](#).

Hookups: Partial

CG Notes: RV Park. This campground does offer (for a fee) a honeywagon service.

Trail: [Crystal Valley Trail](#).

Trail: [Rio Grande Trail](#).

Trail Notes: The campground has direct access to the Crystal Valley Trail - which is a 6.5 mile paved trail. At the northernmost end, the Crystal Valley Trail connects to the Rio Grande Trail. The Rio Grande Trail is a 42 mile trail with surfaces of asphalt, concrete and compact gravel.

Colorado – Dillon

Campground: [Lowry Campground](#).

Hookups: Partial

CG Notes: National Forest. White River National Forest.

Trail: [campground provides access](#).

Trail Notes: The campground provides access to more than 7 miles of paved trail which is part of the 50 mile Summit Country trail system.

Colorado – Frisco

Campground: [Heaton Bay Campground](#).

Hookups: Partial

CG Notes: National Forest. White River National Forest.

Trail: [Summit County Trail System](#).

Trail Notes: This campground is adjacent to the Summit County Trail System. This is a 50 mile trail system with 7 miles of paved trails.

Colorado – Lakewood

Campground: [Bear Creek Lake Park](#).

Hookups: Partial

CG Notes: City Park.

Trail: [paved trails in the park](#).

Trail Notes: There are paved trails in the park which connect to two regional paved trail systems. One is the Bear Creek Trail, and the other is the C-470 Trail.

Colorado – Loveland

Campground: [Boyd Lake State Park](#).

Hookups: Partial

CG Notes: State Park.

Trail: [paved trail within the state park](#).

Trail Notes: There is a paved trail within the state park which joins with Loveland's Recreation Trail System at the north and south ends of the park.

Colorado – Pueblo

Campground: [Arkansas Point Campground](#).

Hookups: Partial

CG Notes: State Park. Lake Pueblo State Park.

Trail Notes: There is an 8 mile paved path around the lake.

Colorado – Pueblo

Campground: [Northern Plains Campground](#).

Hookups: Partial

CG Notes: State Park. Lake Pueblo State Park.

Trail Notes: There is an 8 mile paved path around the lake.

Delaware – Partial Hook Ups

Delaware – Lewes

Campground: [Cape Henlopen State Park](#).

Hookups: Partial

CG Notes: State Park.

Trail Notes: There is a 3.2 multi use accessible trail within the state park.

Florida – Partial Hook Ups

Florida – Brooksville

Campground: [Cypress Glen Campground](#).

Hookups: Partial

CG Notes: State Forest. Withlacoochee State Forest.

Trail: [Withlacoochee State Trail](#).

Trail Notes: The Withlacoochee State Trail is a 47 mile paved trail. This trail is directly across the street from the entrance station to the campground.

Florida – Brooksville

Campground: [Silver Lake Campground](#).

Hookups: Partial

CG Notes: State Forest. Withlacoochee State Forest.

Trail: [Withlacoochee State Trail](#).

Trail Notes: The Withlacoochee State Trail is a 47 mile paved trail.

Florida – DeBary

Campground: [Lake Monroe Park](#).

Hookups: Partial

CG Notes: County Park. Call (386) 736-5953 for reservations.

Trail: [Spring to Spring Trail](#).

Trail Notes: The park has easy access to the Spring to Spring Trail. This is a 26 mile paved asphalt trail.

Florida – Gainesville

Campground: [Kate's Fish Camp](#).

Hookups: Partial

CG Notes: Campground.

Trail: [Gainesville-Hawthorne State Trail](#).

Trail Notes: The campground has direct access to the Gainesville-Hawthorne State Trail. This is a 16 mile paved trail.

Florida – High Springs

Campground: [O'Leno State Park](#).

Hookups: Partial

CG Notes: State Park.

Trail: [state park](#).

Trail: Notes There is a 15 mile paved trail which connects this state park to Ichetucknee Springs State Park.

Florida – Jacksonville

Campground: [Little Talbot Island State Park](#).

Hookups: Partial

CG Notes: State Park.

Trail: [Timicuan Trail](#).

Trail Notes: In addition to the 2.5 miles of paved trail in the park, there is also also to the Timicuan Trail which is part of a larger trail system.

Florida – Keystone Heights

Campground: [Mike Roess Gold Head Branch State Park](#).

Hookups: Partial

CG Notes: State Park.

Trail: [paved path](#).

Trail: [Palatka-to-Lake Butler State Trail](#).

Trail Notes: At the entrance to the state park on State Road 21, there is a 6 mile paved path which connects to the Palatka-to-Lake Butler State Trail.

Florida – Melbourne Beach

Campground: [Sebastian Inlet State Park](#).

Hookups: Partial

CG Notes: State Park.

Trail: [multi-use paved path](#).

Trail Notes: A multi-use paved path runs through the state park. This is a 40 mile path which is parallel to Highway A1A. There are also three mountain bike trails within the park.

Florida – Micanopy

Campground: [Paynes Prairie Preserve State Park](#).

Hookups: Partial

CG Notes: State Park.

Trail: [trails in the park](#).

Trail: [Gainesville-Hawthorne State Trail](#).

Trail Notes: There are over 30 miles of trails in the park, including the 16 mile paved Gainesville-Hawthorne State Trail.

Florida – Ocala

Campground: [Santos Trailhead & Campground](#).

Hookups: Partial

CG Notes: State Park.

Trail: [Florida Trail](#).

Trail Notes: This Florida State Park is a trailhead for the 16 mile paved asphalt Florida Trail. It also has mountain biking trails.

Florida – Orange City

Campground: [Blue Spring State Park](#).

Hookups: Partial

CG Notes: State Park.

Trail: [Spring to Spring Trail](#).

Trail Notes: The campground is located adjacent to the Spring to Spring Trail. This is 26 mile paved asphalt trail.

Florida – Osprey

Campground: [Oscar Scherer State Park](#).

Hookups: Partial

CG Notes: State Park.

Trail: [Legacy Trail](#).

Trail Notes: The Legacy Trail runs through the state park. This is a 30 mile paved trail.

Florida – Pensacola Beach

Campground: [Fort Pickens Campground](#).

Hookups: Partial

CG Notes: National Seashore. Gulf Islands National Seashore.

Trail Notes: In the National Seashore, there is a designated bike lane which is approximately four miles.

Florida – Saint Petersburg

Campground: [Fort De Soto Park Campground](#).

Hookups: Partial

CG Notes: County Park.

Trail: [paved 7 mile multi-use trail](#).

Trail Notes: There is a paved 7 mile multi-use trail in the park.

Florida – Sebring

Campground: [Highlands Hammock State Park](#).

Hookups: Partial

CG Notes: State Park.

Trail: [paved trail](#).

Trail Notes: There is a 3 mile paved trail through the park.

Georgia – Partial Hook Ups

Georgia – Hartwell

Campground: [Watsadler](#).

Hookups: Partial

CG Notes: Army Corps of Engineers.

Trail Notes: From the campground gate, take a left and ride down the campground access road. At the main road, there is a grass, bike-able path on the left. This will take you across a portion of the dam to the Hartwell COE Headquarters. The paved path begins behind the headquarters and goes all the way to the power generation plant on the main dam. The total ride is about 3.5 miles round trip.

Contributor: Thanks to Reagan T. for posting this information on Facebook.

Idaho – Partial Hook Ups

Idaho – Harrison

Campground: [City of Harrison RV Park and Campground](#).

Hookups: Partial

CG Notes: City Park.

Trail: [Trail of the Coeur d'Alenes](#).

Trail Notes: The Trail of the Coeur d'Alenes is a 73 mile paved trail.

Idaho – Twin Falls

Campground: [Rock Creek RV Park](#).

Hookups: Partial

CG Notes: County Park.

Trail: [Canyon Rim Trail](#).

Trail Notes: From this RV park, you can ride through neighborhoods to get to the Canyon Rim Trail. There are additional paved bike trails in the area.

Illinois – Partial Hook Ups

Illinois – Bourbonnais

Campground: [Kankakee River State Park](#).

Hookups: Partial

CG Notes: State Park.

Trail: [Kankakee River Trail](#).

Trail Notes: The Kankakee River Trail runs through the state park. The trail goes 10.5 miles along the river.

Illinois – Carlyle

Campground: [Dam East - McNair Campground](#).

Hookups: Partial

CG Notes: Army Corps of Engineers.

Trail: [Carlyle Lake Bike Trail](#).

Trail Notes: The campground has access to the Carlyle Lake Bike Trail. This is a 10.3 mile paved path. This trail goes to town, but there is additional riding across the dam. See the related blog post for more information.

Related Blog Post: [Carlyle Lake - Dam West](#)

Illinois – Grafton

Campground: [Pere Marquette State Park](#).

Hookups: Partial

CG Notes: State Park.

Trail: [Sam Vadalabene Bike Trail](#).

Trail Notes: The Sam Vadalabene Bike Trail runs from the state park to Grafton to the City of Alton. The bike trail is approximately 20 miles; however, the trail does have some segments where it is a dedicated bike lane between Grafton and Alton.

Illinois – Hampton

Campground: [Fishermans Corner](#).

Hookups: Partial

CG Notes: Army Corps of Engineers.

Trail: [Great River Trail](#).

Trail Notes: Great River Trail. This is a 60 mile trail - mostly paved and separated. Does have segments of bike lanes on the street and a short stretch of road shoulder along Interstate 84.

Illinois – Palatine

Campground: [Camp Reinberg](#).

Hookups: Partial

CG Notes: County Park. There are 5 RV sites with electrical hook ups.

Trail: [Deer Grove Trails](#).

Trail Notes: The campground is connected to the Deer Grove Trails system. There are about 4 miles of paved trails - a 2.8 mile loop and a 1 mile spur. There are also 10 miles of unpaved trails.

Illinois – Thomson

Campground: [Thomson Causeway Recreation Area](#).

Hookups: Partial

CG Notes: Army Corps of Engineers.

Trail: [Mississippi River Trail](#).

Trail Notes: The central section of the Mississippi River Trail passes beside the campground. It is 60 miles, mostly paved.

Indiana – Partial Hook Ups

Indiana – Chesterton

Campground: [Indiana Dunes State Park](#).

Hookups: Partial

CG Notes: State Park

Trail: [Dunes Kankakee Trail](#).

Trail: [Calumet Trail](#).

Trail Notes: There are several trails within the state park which allow for miles of bike riding. These include the Dunes Kankakee Trail (asphalt) which connects to the Calumet Trail. The Calumet Trail is 9.1 miles and has a paved and crushed stone surface.

Contributor: Thanks to Ken and Martha Wiseman for this suggestion!

Contributor's Blog: rvnavigator.com.

Indiana – Eckerty

Campground: [Patoka Lake Campground](#).

Hookups: Partial

CG Notes: State Park.

Trail: [Patoka Bike Trail](#).

Trail Notes: The paved 6 mile Patoka Bike Trail starts at the campground.

Indiana – Fort Wayne

Campground: [Johnny Appleseed Campground](#).

Hookups: Partial

CG Notes: City Park.

Trail: [Rivergreenway Trail](#).

Trail Notes: The Rivergreenway Trail can be accessed from the campground. This is a 25 mile paved trail.

Indiana – Kendallville

Campground: [Bixler Lake Park & Campground](#).

Hookups: Partial

CG Notes: City Park. Call (261) 242-6898 during the camping season to make reservations.

Trail: [Fishingline Trail](#).

Trail Notes: There is a 3.1 mile trail in the park around the lake. You can also ride to the Fishingline Trail.

Indiana – North Liberty

Campground: [Potato Creek State Park](#).

Hookups: Partial

CG Notes: State Park.

Trail: [state park](#).

Trail Notes: There is a 3.2 mile paved bicycle trail within the state park. There is also a 7.4 mile mountain bike trail.

Indiana – Terra Haute

Campground: [Hawthorn Park Campground](#).

Hookups: Partial

CG Notes: County Park.

Trail: [The Heritage Road National Trail](#).

Trail Notes: There are bike paths within the park; the Heritage Road National Trail is on the park's south boundary. The Heritage Road National Trail is a 6.5 mile paved trail.

Iowa – Partial Hook Ups

Iowa – Adel

Campground: [Island Park Campground](#).

Hookups: Partial

CG Notes: City Park. Call (515) 993-4525 for reservations.

Trail: [The Raccoon River Valley Trail](#).

Trail Notes: You can ride from the campground to the Raccoon River Valley Trail. Directions: Cross the old bridge into the park. Cross the grass to Rapids Street. Turn right, ride to 6th Street. Turn left, ride 6th Street 4 blocks to the bike trail. The Raccoon River Valley Trail is a 72 mile loop with 89 miles of paved trail.

Iowa – Clarksville

Campground: [Heery Woods State Park Campground](#).

Hookups: Partial

CG Notes: State Park. Call for availability: (319) 278-4237.

Trail: [Rolling Prairie Trail](#).

Trail Notes: The campground is near the Rolling Prairie Trail. This is a 28.2 mile paved trail.

Iowa – Dawson

Campground: [Sportsman Park](#).

Hookups: Partial

CG Notes: County Park.

Trail: [The Raccoon River Valley Trail](#).

Trail Notes: The campground provides access to The Raccoon River Valley Trail which is a 72 mile loop with 89 miles of paved trail.

Iowa – Decorah

Campground: [Pulpit Rock Campground](#).

Hookups: Partial

CG Notes: City Park.

Trail: [Trout Run Trail](#).

Trail Notes: The campground has easy access to the Trout Run Trail. This is a paved 11 mile trail.

Iowa – Iowa City

Campground: [West Overlook](#).

Hookups: Partial

CG Notes: Army Corps of Engineers. Campground on Coralville Lake.

Trail: [network of trails](#).

Trail Notes: The campground is located near the network of Iowa City bike trails. A one mile ride on West Overlook Road will lead to the bike trail which runs along Dubuque Street. West Overlook Road is not a busy road; though, caution should be used. This trail leads into a network of trails in Iowa City.

Iowa – Johnston

Campground: [Bob Stetler Campground](#).

Hookups: Partial

CG Notes: Army Corps of Engineers.

Trail: [Neal Smith](#).

Trail Notes: The Neal Smith trail is 0.7 mile down Camp Road from the campground. The Neal Smith trail is a 26 mile paved trail.

Iowa – Lake View

Campground: [Black Hawk State Park](#).

Hookups: Partial

CG Notes: State Park.

Trail: [Sauk Rail Trail](#).

Trail Notes: The Sauk Rail Trail is a 33 mile hard-surfaced multi-use trail which starts near the park. It ends at Swan Lake State Park in Carroll, Iowa.

Iowa – Palo

Campground: [Morgan Creek County Park](#).

Hookups: Partial

CG Notes: County Park. 7287 Worcester Road. 35 campsites with electricity and water. First-come, first-served only. Open 4/15 - 10/15. A campground expansion is planned. Conservation office: (319) 892-6450.

Trail: [Morgan Creek County Park Loop Trail](#).

Trail Notes: The Morgan Creek County Park Loop Trail is 3.1 miles. However, there are multiple trails in the area and an extension of the trail is planned.

Iowa – Pella

Campground: [Howell Station Campground](#).

Hookups: Partial

CG Notes: Army Corps of Engineers.

Trail: [Volksweg Trail](#).

Trail Notes: The Volksweg Trail runs right through the campground. This is a 17 mile asphalt trail.

Iowa – Pella

Campground: [Wallashuck Campground](#).

Hookups: Partial

CG Notes: Army Corps of Engineers.

Trail: [Volksweg Trail](#).

Trail Notes: There is easy access to the Volksweg Trail from the campground. This is a 17 mile asphalt trail.

Iowa – Waterloo

Campground: [George Wyth State Park](#).

Hookups: Partial

CG Notes: State Park.

Trail: [paved trails in the park](#).

Trail Notes: There are more than 3 miles of paved trails in the park. There are also 10 miles of soft trails in the park. The park trail system is also linked to a 100 mile trail system between Waterloo and Cedar Falls.

Iowa – Woodward

Campground: Whistlin Donkey.

Hookups: Partial

CG Notes: RV Park. 111 N. Main St. Reservations by text: (515) 795-6786. You may also try calling the Whistlin Donkey Sports Bar & Grill at (515) 438-2629 for more information.

Trail: [High Trestle Trail](#).

Trail Notes: The campground has access to the High Trestle Trail. This is a 25 mile rail trail.

Kansas – Partial Hook Ups

Kansas – Marysville

Campground: [Marysville City Park](#).

Hookups: Partial

CG Notes: City Park. 6 sites with basic RV or tent needs. Free.

Trail: [Blue River Rail Trail](#).

Trail Notes: The Blue River Rail begins in downtown Marysville at the bronze Pony Express Statue. The first three blocks are unfinished, followed by three blocks along 7th street. At that point, the trail continues as a crushed limestone trail. It continues for about 13 miles to the Nebraska state line. There it continues as the Chief Standing Bear Trail to Beatrice and eventually it continues as the Homestead Trail in Lincoln.

Kentucky – Partial Hook Ups

Kentucky – Lexington

Campground: [Kentucky Horse Park Campground](#).

Hookups: Partial

CG Notes: Horse Park.

Trail: [Legacy Trail](#).

Trail Notes: The Legacy Trail is a paved 12 mile trail with opportunities for additional miles through the Kentucky Horse Park.

Related Blog Post: [Lexington's Legacy](#).

Louisiana – Partial Hook Ups

Louisiana – Baton Rouge

Campground: [Farr Park Equestrian Center and RV Campground](#).

Hookups: Partial

CG Notes: City Park. Reservations are not taken. Call: (225) 769-7805.

Trail: [Mississippi River Levee Trail](#).

Trail Notes: The campground has access to the Mississippi River Levee Trail. This is a 13 mile trail.

Maine – Partial Hook Ups

Maine – Winter Harbor

Campground: [Schoodic Woods Campground](#).

Hookups: Partial

CG Notes: National Park. Acadia National Park.

Trail: [Frazer Creek Bike Path](#).

Trail: [Wonsqueak Bike Path](#).

Trail Notes: There is a network of bike trails in the area including the Frazer Creek Bike Path and the Wonsqueak Bike Path.

Massachusetts – Partial Hook Ups

Massachusetts – Bourne

Campground: [Bourne Scenic Park](#).

Hookups: Partial

CG Notes: City Park.

Trail: [Cape Cod Canal](#).

Trail Notes: The Cape Cod Canal trail is 7.5 miles and is paved.

Massachusetts – Sagamore

Campground: [Scusset Beach State Reservation](#).

Hookups: Partial

CG Notes: State Park.

Trail: [Cape Cod Canal Pathway](#).

Trail Notes: The park has access to the Cape Cod Canal Pathway. This is a 7.5 mile (one way) paved trail.

Massachusetts – Salem

Campground: [Winter Island Park](#).

Hookups: Partial

CG Notes: City Park.

Trail Notes: There is a bike line on the road from the campground which leads to a paved trail in Salem. NOTE: The bike lane IS ON THE ROAD; however, it is a double lane bike lane. The distance from the campground to the paved bike trail is about 1.1 mile. The town of Salem has additional paved bike trails.

Contributor: Thanks to Jim B. from Pennsylvania for emailing in this location!

Michigan – Partial Hook Ups

Michigan – Alpena

Campground: [Alpena County Fairgrounds](#).

Hookups: Partial

CG Notes: County Park.

Trail: [Alpena Bi-Path Trail](#).

Trail Notes: The campground is located near the Alpena Bi-Path Trail. This is a 18.5 mile paved trail.

Michigan – Bay City

Campground: [Bay City State Park](#).

Hookups: Partial

CG Notes: State Park.

Trail: [Frank N. Andersen Nature Trail](#).

Trail Notes: The Frank N. Andersen Nature Trail can be accessed from the campground. This trail connects to the Bay City Trailway System. The Bay City Trailway System is 21 miles of paved trails.

Michigan – Frankfort

Campground: [Bestie River Campsite](#).

Hookups: Partial

CG Notes: RV Park.

Trail: [Bestie Valley Trailway](#).

Trail Notes: The Bestie Valley Trailway runs right through the campground. This is a 22 mile trail. Almost 6 miles of the trail is paved asphalt. Other parts are gravel, and other areas are an aggregate.

Contributor: Thanks to Vickie M. from Bradenton, Florida for emailing in this location!

Michigan – Grand Haven

Campground: [Grand Haven State Park](#).

Hookups: Partial

CG Notes: State Park.

Trail: [Lakeshore Trail](#).

Trail Notes: The Lakeshore Trail is a 20 mile trail which connects Grand Haven State Park with Holland State Park.

Michigan – Ludington

Campground: [Ludington State Park](#).

Hookups: Partial

CG Notes: State Park.

Trail: [state park](#).

Trail Notes: There are 4 miles of paved trails in the state park. In addition, there are more trails in the state park suitable for fat tire bikes. Also, the road into the park, M-116, is designated as a bicycle friendly road. The shoulder is very wide. M-116 could be ridden all the way into Ludington, about 7 miles one way.

Michigan – Petoskey

Campground: [Petoskey State Park](#).

Hookups: Partial

CG Notes: State Park.

Trail: [Little Traverse Wheelway](#)

Trail Notes: The Little Traverse Wheelway is a 26 mile paved trail and passes right by the state park's entrance.

Michigan – Reed City

Campground: [Rambadt City Park](#).

Hookups: Partial

CG Notes: City Park. Call (231) 832-2245 for reservations.

Trail: [Pere Marquette Trail](#).

Trail: [White Pine Trail State Park](#).

Trail Notes: This city park is a 0.4 mile bike ride on a quiet street to the Pere Marquette Trail. The Pere Marquette Trail intersects the White Pine trail in less than a half of a mile. The Pere Marquette Trail is a 30 mile paved trail. The White Pine Trail State Park is a 92 mile linear trail, most of which is asphalt.

Michigan – Rogers City

Campground: [Hoeft State Park](#).

Hookups: Partial

CG Notes: State Park.

Trail: [Huron Sunrise Trail](#).

Trail Notes: Near the park's entrance is a connecting trail to the Huron Sunrise Trail. This is an 11 mile paved trail which runs along Lake Huron shoreline.

Michigan – South Haven

Campground: [Van Buren State Park](#).

Hookups: Partial

CG Notes: State Park.

Trail: [Van Buren State Park Spur Trail](#).

Trail Notes: The campground has direct access to the Van Buren State Park Spur Trail which is a 5.5 mile paved trail which goes to South Haven. Riders can access the Van Buren State Park Trail which is an additional 12 miles of gravel surface. The Kal-Have State Park Trail connects in South Haven and provides an additional 33.5 miles of trail. Kal-Haven State Park Trail is an abandoned railway bed and is made of crushed limestone/slay.

Michigan – Traverse City

Campground: [Traverse City State Park](#).

Hookups: Partial

CG Notes: State Park.

Trail: [TART](#).

Trail: [Leelanau Trail](#).

Trail Notes: The 10.5 mile paved TART trail runs alongside the park. The Leelanau Trail provides an additional 17 miles of paved trails to ride.

Minnesota – Partial Hook Ups

Minnesota – Akeley

Campground: [Akeley City Campground](#).

Hookups: Partial

CG Notes: City Park.

Trail: [Heartland Trail](#).

Trail Notes: The campground has direct access to the Heartland Trail. This is a 49 mile multi-use trail. Much of the trail is paved.

Minnesota – Albert Lea

Campground: [Myre-Big Island State Park](#).

Hookups: Partial

CG Notes: State Park. White Fox Campground. Big Island Campground.

Trail: [Blazing Star State Trail](#).

Trail Notes: The Blazing Star State Trail runs through the state park. This is a 6 mile paved trail which connects to Albert Lea's city trail system.

Minnesota – Bemidji

Campground: [Lake Bemidji State Park](#).

Hookups: Partial

CG Notes: State Park.

Trail: [paved trail within the park](#).

Trail: [Paul Bunyan State Trail](#).

Trail Notes: The paved trail within the park connects to the Paul Bunyan State Trail which is 115 miles long.

Minnesota – Brainerd

Campground: [Crow Wing State Park](#).

Hookups: Partial

CG Notes: State Park.

Trail: [park's trail](#).

Trail: [Paul Bunyan State Trail](#).

Trail Notes: The park's trail is part of the southern section of the Paul Bunyan State Trail which is 115 miles long.

Minnesota – Carolton

Campground: [Jay Cooke State Park](#).

Hookups: Partial

CG Notes: State Park.

Trail: [Willard Munger State Trail](#).

Trail Notes: The campground has easy access to the Willard Munger State Trail. This is a 70 mile paved trail.

Minnesota – Centerville

Campground: [Rice Creek Chain of Lakes Campground](#).

Hookups: Partial

CG Notes: County Park.

Trail: [Central Anoka County Regional Trail](#).

Trail Notes: The campground has easy access to the Central Anoka County Regional Trail. This is a work in progress, but at this time the trail is paved for 16 miles. There are regional trails in the area.

Minnesota – Duluth

Campground: [Spirit Lake Marina & RV](#).

Hookups: Partial

CG Notes: RV Park. (218) 638-3578

Trail: [Duluth Lakewalk](#).

Trail Notes: The campground has access to the Duluth Lakewalk. This is an 8 mile paved trail.

Minnesota – East Gull Lake

Campground: [Gull Lake Recreation Area](#).

Hookups: Partial

CG Notes: Army Corps of Engineers.

Trail: [East Gull Lake Trail](#).

Trail Notes: The campground is adjacent to the East Gull Lake Trail. This trail is an 8.5 mile paved trail.

Minnesota – Hinckley

Campground: [St. Croix State Park](#).

Hookups: Partial

CG Notes: State Park.

Trail: [paved trail](#).

Trail Notes: There is a 5.5 mile paved trail which goes from the campground to the beach on Lake Clayton.

Contributor: Thanks to John W. for emailing in this campground/trail location!

Minnesota – Lanesboro

Campground: [Sylvan City Park](#).

Hookups: Partial

CG Notes: City Park.

Trail: [Root River Trail](#). This is a 42 mile paved trail on an abandoned railroad bed.

Trail Notes: The Root River Trail is a 42 mile paved trail on an abandoned railroad bed.

Minnesota – Luverne

Campground: [Blue Mounds State Park](#)

Hookups: Partial

CG Notes: State Park.

Trail: [paved trail within the park](#).

Trail Notes: There is about 6 miles of paved trail within the park which has connections to another paved trail which is 3 miles and goes into Luverne. The total riding is about 15 miles.

Minnesota – Park Rapids

Campground: [Bear Paw Campground](#).

Hookups: Partial

CG Notes: State Park. Itasca State Park.

Trail: [six mile paved trail](#).

Trail Notes: There is a six mile paved trail within the park which connects Douglas Lodge to the Mississippi River headwaters. Cyclists can also ride an additional ten miles on the Wilderness Loop Drive; however, it is shared with automobiles.

Minnesota – Soudan

Campground: [Lake Vermilion-Sudan Underground Mine State Park](#).

Hookups: Partial

CG Notes: State Park.

Trail: [Mesabi Trail](#).

Trail Notes: The Mesabi Trail runs through the state park. This is a 150 mile paved trail.

Minnesota – Starbuck

Campground: [Lower Campground](#).

Hookups: Partial

CG Notes: State Park. Glacial Lakes State Park.

Trail: [Glacial Ridge Bike Trail](#).

Trail Notes: Take the campground road to the park's entrance. There you can get on the Glacial Ridge Bike Trail. This is a 5 mile paved trail which goes to the town of Starbuck.

Contributor: Thanks to John W. for emailing in this campground/trail location!

Minnesota – Two Harbors

Campground: [Split Rock Lighthouse State Park](#).

Hookups: Partial

CG Notes: State Park.

Trail: [Gitchi-Gami State Trail](#).

Trail Notes: The Gitchi-Gami State Trail goes through the state park. When completed, this will be an 86 mile paved trail. There are currently several sections completed, totaling 33 miles.

Related Blog Post: [here](#).

Contributor's Blog: [Marie's Meanderings](#).

Minnesota – Waterville

Campground: [Sakatah Lake State Park](#).

Hookups: Partial

CG Notes: State Park.

Trail: [Sakatah Singing Hills State Park Trail](#).

Trail Notes: The campground has access to the Sakatah Singing Hills State Park Trail. This is a 39 mile paved trail.

Minnesota – Winona

Campground: [Prairie Island City Campground](#).

Hookups: Partial

CG Notes: City Park.

Trail: [Winona](#).

Trail Notes: There are about seven miles of paved trails in Winona which can be accessed from the campground.

Mississippi – Partial Hook Ups

Mississippi – Prentiss

Campground: [Lake Jeff Davis](#).

Hookups: Partial

CG Notes: Conservation. Mississippi Land Conservation Assistance Network. Call for information: 601 792 8225.

Trail: [Longleaf Trace Trail](#). This is a 44 mile paved linear trail.

Trail Notes: The Longleaf Trace Trail is a 44 mile paved linear trail.

Missouri – Partial Hook Ups

Missouri – Lawson

Campground: [Watkins Mill State Park](#).

Hookups: Partial

CG Notes: State Park.

Trail: [paved bicycle trail](#).

Trail Notes: There is a 3.9 paved bicycle trail around the lake in the state park.

Missouri – Park Hills

Campground: [St. Joe State Park](#).

Hookups: Partial

CG Notes: State Park.

Trail: [paved trail](#).

Trail Notes: There is a 12.5 mile paved trail in the state park.

Missouri – Sedalia

Campground: [Lazy Liz Horse & RV Campground](#).

Hookups: Partial

CG Notes: RV Park. Phone: (816) 935-2357

Trail: [Katy Trail](#).

Trail Notes: The campground is located 0.7 mile from the Katy Trail. The 0.7 mile is on the Sacajawea Road which is a small country road. The Katy Trail is a 240 mile, crushed limestone surface trail, across Missouri.

Missouri – Smithville

Campground: [Camp Branch or Crow's Creek at Lake Smithville](#).

Hookups: Partial

CG Notes: County Park.

Trail: [are 37 miles of 10 foot wide paved asphalt trail](#).

Trail Notes: There are 37 miles of 10 foot wide paved asphalt trail with the park system.

Missouri – Weston

Campground: [Weston Bend State Park](#).

Hookups: Partial

CG Notes: State Park.

Trail: [bicycle trail within the park](#).

Trail Notes: There is a paved 2.8 mile bicycle trail within the park. Also available is the Weston Bluffs Trail which is a 3.1 mile trail which goes into the town of Weston. Weston Bluffs trail is a combination of asphalt and fined crushed gravel surfaces.

Nebraska – Partial Hook Ups

Nebraska – Grand Island

Campground: [George H Clayton Campground](#).

Hookups: Partial

CG Notes: County Park. This campground has 19 RV sites which are on a first-come, first-served basis. The camping season is April 12 to October 13. The gates are open at 7:30 a.m. until 8:00 p.m.

Trail: [Riverway Trail](#).

Trail: [St. Joe](#).

Trail: [South Locust Street Trail](#).

Trail Notes: The campground is on the 4.5 mile Riverway Trail. This trail does connect to the St. Joe Trail and the South Locust Street Trail.

Nebraska – Kearney

Campground: [Fort Kearny Campground](#)

Hookups: Partial

CG Notes: State Recreation Area. Fort Kearny State Recreation Area. East and West Campgrounds.

Trail: [Fort Kearny Hike-Bike Trail](#).

Trail Notes: The Fort Kearny Hike-Bike Trail begins at the campground. This is a paved trail. It goes for 1.8 miles to Bassway Strip Wildlife Management Area and then for another 13.2 miles to Cottonmill Park in Kearney.

Contributor: Thanks to my friend and fellow blogger, Julia T. for emailing in this location!

Contributor's Blog: [Twosnatravel.com](#).

Nebraska – Norfolk

Campground: [Ta-Ha-Zouka Park](#).

Hookups: Partial

CG Notes: City Park.

Trail: [The Cowboy Trail](#).

Trail Notes: The Cowboy Trail is a 187 mile Rail-to-Trail of crushed limestone.

Nebraska – Papillion

Campground: [Walnut Creek Campground](#).

Hookups: Partial

CG Notes: County Park. Call for reservations: (402) 679-9889.

Trail: [trail around the lake](#).

Trail Notes: There is a paved 3.1 mile trail around the lake. In addition, there are connecting trails to other city trails.

New York – Partial Hook Ups

New York – Salamanca

Campground: [Cain Hollow Campground](#).

Hookups: Partial

CG Notes: State Park. Allegany State Park.

Trail: [Quaker multi-use trail](#).

Trail Notes: The Quaker multi-use trail is 7.8 miles and runs from Quaker Beach to Stony Cabin Trail. The Quaker multi-use trail can be accessed from the campground.

New York – Salamanca

Campground: [Red House Campground](#).

Hookups: Partial

CG Notes: State Park. Allegany State Park Rte 1.

Trail: [multi-use trail](#).

Trail Notes: There is a 5.5 mile paved multi-use trail which can be accessed from the A section of the campground.

Ohio – Partial Hook Ups

Ohio – Bellevue

Campground: [Gotta Getaway RV Park](#).

Hookups: Partial

CG Notes: RV Park. This park does offer a weekly pump out service.

Trail: [North Coast Inland Trail](#).

Trail Notes: The campground is located one-half mile from the North Coast Inland Trail. This is a 28 mile multi-use trail with crushed limestone and asphalt surfaces. To get to the trail from the campground, cross US 20, go several yards to Sand Hill Road. Take Sand Hill Road to the trail entrance. US 20 is a divided road with good visibility.

Contributor: Thanks to Julia from Alabama for sending in this location!

Contributor's Blog: [RetirementRVDream.com](#).

Ohio – Oregon

Campground: [Maumee Bay State Park Campground](#).

Hookups: Partial

CG Notes: State Park.

Trail: [bike path in the park](#).

Trail Notes: There is a 5 mile paved bike path in the park which connects to the City of Oregon Bike Trail.

Ohio – Springfield

Campground: [Buck Creek State Park](#).

Hookups: Partial

CG Notes: State Park.

Trail: [Buck Creek Trail](#).

Trail Notes: The state park connects to the Buck Creek Trail. This is a paved 6 mile trail which does connect to other trails.

Ohio – Stow

Campground: [Silver Springs Campground](#).

Hookups: Partial

CG Notes: City Park.

Trail: [Metro Parks' Bike & Hike Trail](#).

Trail Notes: The campground is adjacent to the Metro Parks' Bike & Hike Trail. This is a 34 mile rail trail.

Ohio – Xenia

Campground: [Greene County Expo Center Campground](#).

Hookups: Partial

CG Notes: County Park.

Trail: [Little Miami Scenic Trail](#).

Trail: [Creekside Trail](#).

Trail Notes: The campground has access to the Little Miami Scenic Trail and the Creekside Trail. The Little Miami Scenic Trail is a paved 78 mile trail. The Creekside Trail is a 15 mile paved trail.

Oregon – Partial Hook Ups

Oregon – Cascade Locks

Campground: [Viento State Park](#). Mt. Hood National Forest.

Hookups: Partial

CG Notes: National Forest. Mt. Hood National Forest.

Trail: [Historic Columbia River Highway State Trail](#).

Trail Notes: The campground has access to a 5.6 mile paved section of the Historic Columbia River Highway State Trail.

Oregon – Nehalem

Campground: [Nehalem Bay State Park](#).

Hookups: Partial

CG Notes: State Park.

Trail: [paved trail](#).

Trail Notes: There is a 1.8 mile paved trail which goes through the forest and provides a view of the bay.

Oregon – Trail

Campground: [Joseph Stewart County Park](#).

Hookups: Partial

County Park.

Trail: [bike trails within the park](#).

Trail Notes: There are about 6 miles of bike trails within the park.

Pennsylvania – Partial Hook Ups

Pennsylvania – Cedar Run

Campground: [Pettecote Junction](#).

Hookups: Partial

CG Notes: RV Park.

Trail: [Pine Creek Rail Trail](#).

Trail Notes: The Pine Creek Rail Trail has a hard packed gravel surface and is 62 miles long.

Pennsylvania – Confluence

Campground: [Outflow Campground](#).

Hookups: Partial

CG Notes: Army Corps of Engineers.

Trail: [Great Allegheny Passage](#).

Trail Notes: The Great Allegheny Passage is a 150 mile trail.

Pennsylvania – Dunbar

Campground: [Ohiopyle State Park](#).

Hookups: Partial

CG Notes: State Park.

Trail: [Great Allegheny Passage](#).

Trail Notes: The Great Allegheny Passage is a 150 mile trail with 27 miles in Ohiopyle State Park.

Pennsylvania – Erie

Campground: [Lampe Marina Campground](#).

Hookups: Partial

CG Notes: City Park.

Trail: [Bayfront Bikeway](#).

Trail Notes: The campground has a bike path to bay front attractions and to Presque Isle State Park. It is about 6.7 miles to the state park. Once at the state park, the trail continues for about another six miles. The campground is also near the Bayfront Bikeway.

South Carolina – Partial Hookups

South Carolina – Edisto Island

Campground: [Edisto Beach State Park](#).

Hookups: Partial

CG Notes: State Park.

Trail: [state park](#).

Trail Notes: There is a 6.2 mile paved trail which runs right by the campground. Additionally, there are several smaller trails within the state park.

South Dakota – Partial Hook Ups

South Dakota – Custer

Campground: [Game Lodge Campground](#).

Hookups: Partial

CG Notes: State Park. Custer State Park.

Trail: [Creekside Trail](#).

Trail Notes: The Creekside Trail runs from the Grace Coolidge campground to the park's main Visitor Center which is across the street from Game Lodge campground. The trail is about 2 miles (one way) and is paved.

South Dakota – Custer

Campground: [Grace Coolidge Campground](#).

Hookups: Partial

CG Notes: State Park. Custer State Park.

Trail: [Creekside Trail](#).

Trail Notes: The Creekside Trail runs from the Grace Coolidge campground to the park's main Visitor Center which is across the street from Game Lodge campground. The trail is about 2 miles (one way) and is paved.

South Dakota – Yankton

Campground: [Chief White Crane Recreation Area](#).

Hookups: Partial

CG Notes: State Park. South Dakota State Park.

Trail Notes: There is a 7.9 mile paved trail which runs through Lewis & Clark State Recreation Area, Pierson Ranch Recreation Area and ends at Chief White Crane Recreation Area. On the west side of Pierson Ranch Recreation Area, there is a 4.5 paved trail which takes you into Yankton.

South Dakota – Yankton

Campground: [Cottonwood Recreation Area](#).

Hookups: Partial

CG Notes: Army Corps of Engineers. This campground is located near Crofton, NE.

Trail: [paved trail](#).

Trail Notes: There is a paved trail which runs from Yankton to the Gavins Point Area. There is also a multi-use trail in the Gavins Point area.

South Dakota – Yankton

Campground: [Lewis & Clark Recreation Area](#).

Hookups: Partial

CG Notes: State Park. South Dakota State Park.

Trail Notes: There is a 7.9 mile paved trail which runs through Lewis & Clark State Recreation Area, Pierson Ranch Recreation Area and ends at Chief White Crane Recreation Area. On the west side of Pierson Ranch Recreation Area, there is a 4.5 paved trail which takes you into Yankton.

South Dakota – Yankton

Campground: [Pierson Ranch Recreation Area](#).

Hookups: Partial

CG Notes: State Park. South Dakota State Park.

Trail Notes: There is a 7.9 mile paved trail which runs through Lewis & Clark State Recreation Area, Pierson Ranch Recreation Area and ends at Chief White Crane Recreation Area. On the west side of Pierson Ranch Recreation Area, there is a 4.5 paved trail which takes you into Yankton.

Tennessee – Partial Hook Ups

Tennessee – Ashland City

Campground: [Lock A Recreation Area Campground](#).

Hookups: Partial

CG Notes: Army Corps of Engineers. Cheatham Lake.

Trail: [Cumberland River Bicentennial Trail](#).

Trail Notes: The Cumberland River Bicentennial Trail ends at Lock A's day use area. This is a 6.7 mile paved and compacted gravel trail. The first section of the trail starting from the Lock A area is rocky and may be difficult for road bikes.

Tennessee – Lawrenceburg

Campground: [David Crockett State Park](#).

Hookups: Partial

CG Notes: State Park.

Trail: [paved trail](#).

Trail Notes: There is a 3 mile paved trail within the park.

Tennessee – Tellico Plains

Campground: [Indian Boundary Campground](#).

Hookups: Partial

CG Notes: National Forest. Cherokee National Forest. Trailers and RVs are limited to 26 feet. Call the campground for more information: (423) 253-8400.

Trail: [a 3.2 mile dirt trail](#).

Trail Notes: There is a 3.2 mile dirt trail which loops around the lake. This is a very popular campground and is in a beautiful area.

Tennessee – Winchester

Campground: [Tims Ford State Park](#).

Hookups: Partial

CG Notes: State Park.

Trail: [seven miles of paved biking trails](#).

Trail Notes: There are seven miles of paved biking trails which connect all the major areas of the park. There are also mountain biking trails in the park.

Texas – Partial Hook Ups

Texas – Georgetown

Campground: [Cedar Breaks Park](#).

Hookups: Partial

CG Notes: Army Corps of Engineers.

Trail: [Several paved trails in Georgetown](#).

Trail Notes: This trail contains a very steep hill. See the related Blog Post for more info. From the campground, ride the road over the dam to the trail.

Related Blog Post: [Cedar Breaks Park – Georgetown, Texas](#)

Texas – Mineral Wells

Campground: [Lake Mineral Wells State Park](#).

Hookups: Partial

CG Notes: State Park.

Trail: [The Trailway](#).

Trail Notes: The Trailway is a 20 mile reclaimed railroad bed which runs through the park.

Texas – Needville

Campground: [Brazos Bend State Park](#).

Hookups: Partial

CG Notes: State Park.

Trail: [Trails within the Park](#).

Trail Notes: There are miles of trails within the park. The trails are mostly flat, and the surface is dirt and gravel.

Contributor: Thanks to my friend and fellow blogger, Julia T. for emailing in this location.

Contributor's Blog: [Twosnatravel.com](#).

Texas – Valley View

Campground: [Johnson Branch](#).

Hookups: Partial

CG Notes: Ray Roberts Lake State Park.

Trail: [Cross Timbers Trail](#).

Trail Notes: The Cross Timbers Trail is a 3.9 mile paved path.

Utah – Partial Hook Ups

Utah – Moab

Campground: [Seven Mile RV Park](#).

Hookups: Partial

CG Notes: RV Park. Dry and Electric only. Staying 2 or more days grants access to water and dump stations.

Trail: [Moab Canyon Pathway](#).

Trail Notes: The Moab Canyon Pathway is located at the entrance to the RV park. This is a 13 mile paved trail. Barb from Cottonwood, Arizona reports that from the RV Park entrance, you can do the 12.7 mile ride south to Moab. Then the trail turns and goes up the river. At the intersection where the trail heads up the river you can hop on the sidewalks and be directly in the town of Moab.

Contributor: Thanks to Barb from Cottonwood, Arizona for emailing in this location!

Utah – Provo

Campground: [Utah Lake Campground](#).

Hookups: Partial

CG Notes: State Park. Utah Lake State Park.

Trail: [Provo River Parkway Trail](#).

Trail Notes: The campground is 0.25 mile from the Provo River Parkway Trail. This is a paved, multi-use 15 mile trail.

Contributor: Thanks to Barb from Cottonwood, Arizona for emailing in this location!

Vermont – Partial Hook Ups

Vermont – Newport

Campground: [Prouty Beach Campground](#).

Hookups: Partial

CG Notes: City Park.

Trail: [The Newport Recreation Path](#).

Trail Notes: The Newport Recreation Path runs right through the campground. This is a 7 mile rail trail which is crushed stone and paved. The trail runs connects with the Beebe Spur which goes into Canada, so passports would be needed.

Washington – Partial Hook Ups

Washington – Chehalis

Campground: [Rainbow Falls State Park](#).

Hookups: Partial

CG Notes: State Park.

Trail: [Willapa Hill State Park](#).

Trail Notes: The Willapa Hill State Park runs through Rainbow Falls State Park. This is a 56 mile trail with its surface being some asphalt and some compacted gravel.

Washington – Cle Elum

Campground: [Eagle Valley Campground](#).

Hookups: Partial

CG Notes: RV Park.

Trail: [Palouse to Cascades State Trail](#).

Trail Notes: The campground is about one mile from the Palouse to Cascades State Trail. To reach the trail, ride on from the campground road to Watson Cutoff Road to the trail. The Palouse to Cascades State Trail is a 250 mile trail with varying surfaces. The state is working to improve the surface of the trail.

Washington – Nine Mile Falls

Campground: [Riverside State Park](#).

Hookups: Partial

CG Notes: State Park. Nine Mile Recreation Area.

Trail: [Spokane River Centennial Trail](#).

Trail Notes: The Spokane River Centennial Trail goes through the park. This is a 40 mile paved trail

Washington – Port Townsend

Campground: [Fort Worden Historical State Park](#).

Hookups: Partial

CG Notes: State Park. Upper Forest Campground.

Trail Notes: There are 8.3 miles of biking trails within the park. The trails are a combination of paved and dirt.

West Virginia – Partial Hook Ups

West Virginia – Cairo

Campground: [North Bend State Park](#).

Hookups: Partial

CG Notes: State Park. River Run Campground.

Trail: [North Bend Rail Trail](#).

Trail Notes: The North Bend Rail Trail is a 72 mile crushed limestone trail.

Contributor: Thanks to Tony C. from Detroit, Michigan for emailing in this location!

West Virginia – Marlinton

Campground: [Riverside Campground](#).

Hookups: Partial

CG Notes: State Park. Watoga State Park.

Trail: [Greenbrier River Trail](#).

Trail Notes: The Greenbrier River Trail can be accessed from the campground by riding on the road to the campground for about one and a half miles to Seebert. The Greenbrier River Trail is a 78 mile rail trail.

Wisconsin – Partial Hook Ups

Wisconsin – Blue Mounds

Campground: [Blue Mound State Park](#).

Hookups: Partial

CG Notes: State Park.

Trail: [Military Ridge State Trail](#).

Trail Notes: The campground is adjacent to the Military Ridge State Trail. This is a 40 mile trail, mostly of crushed stone but with a small section of asphalt.

Wisconsin – Cornell

Campground: [Brunet Island State Park](#).

Hookups: Partial

CG Notes: State Park. North Campground is dry camping. South Campground has partial hookups.

Trail: [one mile hike/bike connector trail](#).

Trail: [Old Abe State Trail](#).

Trail Notes: There is a one mile hike/bike connector trail from the state park's entrance to the Old Abe State Trail which is a 20 mile paved trail.

Wisconsin – Fish Creek

Campground: [Peninsula State Park](#).

Hookups: Partial

CG Notes: State Park. There are 5 campgrounds in the park offering dry camping and sites with electrical hook ups.

Trail: [Sunset Trail](#).

Trail Notes: The Sunset Trail is 9.6 miles of fine gravel. The park also offers 12 miles of off road biking.

Wisconsin – Madison

Campground: [William G. Lunney Lake Farm County Park](#).

Hookups: Partial

CG Notes: County Park. This park is part of Capital Springs Recreation Area. Electrical Hook ups.

Trail: [Capital City State Trail](#).

Trail: [Lower Yahara River Trail](#).

Trail Notes: This campground has two paved trails going through the park. Capital City State Trail is a 20 mile paved trail. The Lower Yahara River Trail is a 2.5 off road connection between Madison and McFarland.

Wisconsin – Trempealeau

Campground: [Perrot State Park](#).

Hookups: Partial

CG Notes: State Park.

Trail: [Great River State Trail](#).

Trail Notes: The park's campground has direct access to the Great River State Trail. This is a 24 mile trail with a surface of crushed limestone.

Wisconsin – Two Rivers

Campground: [Point Beach State Forest Campground](#).

Hookups: Partial

CG Notes: State Forest.

Trail: The [Rawley Point Bicycle Trail](#).

Trail: [Mariners Trail](#).

Trail Notes: The Rawley Point Bicycle Trail starts at the lodge parking lot and goes for 5 miles. The trail is a hard packed limestone base. The trail then connects to Mariners Trail - a 7 mile paved trail.

Wisconsin – Wilton

Campground: [Tunnel Trail Campground](#).

Hookups: Partial

CG Notes: RV Park.

Trail: [Elroy-Sparta Bicycle Trail](#).

Trail Notes: The Elroy-Sparta Bicycle Trail is a 32 mile trail. The surface is crushed limestone.

Part 3 – Campgrounds with No Hookups

Arizona – No Hookups

Arizona – Grand Canyon

Campground: [Mather Campground](#).

Hookups: None

CG Notes: National Park. Grand Canyon National Park.

Trail: [Grand Canyon Greenway Trail](#).

Trail: [Hermit Road Greenway Trail](#).

Trail Notes: The Grand Canyon Greenway Trail is 13 miles of paved trail. It also connects to the Hermit Road Greenway which is 2.8 miles of paved trail.

Florida – No Hookups

Florida – Ochopee

Campground: [Bear Island](#).

Hookups: None

CG Notes: National Preserve. Big Cypress National Preserve.

Trail Notes: There are 21 miles of trails (which are hard packed dirt and gravel) that can be accessed from the Bear Island campground. These are old oil well roads, and cars are not allowed. These trails can also be accessed for day use. See the Related Blog Post.

Related Blog Post: [Biking in Big Cypress and Beyond](#).

Tennessee – No Hookups

Tennessee – Townsend

Campground: [Cades Cove](#).

Hookups: None

CG Notes: National Park. Great Smoky Mountain National Park.

Trail: [Cades Cove](#).

Trail Notes: Many folks know the 11 mile Cades Cove loop in the Great Smoky Mountains National Park is closed to vehicular traffic on Wednesdays, thus allowing folks to bike this scenic trail. The Cades Cove campground is located near the entrance to the 11 mile loop. Just be aware, the closure to vehicular traffic is only May through September with the specific dates set each year. For more info, check out the [Cades Cove Great Smoky Mountains National Park website](#).

Utah – No Hookups

Utah – Moab

Campground: [Goose Island Campground](#).

Hookups: None

CG Notes: BLM. Goose Island Campground is located right on the Goose Island Trail which connects to the Moab Canyon Pathway. There are two group sites which can be reserved. In addition, there are 20 campsites which are on a first-come, first-served basis. For more info, check out the Campground BLM site or call (435) 259-2100.

Trail: [Moab Canyon Pathway](#).

Trail Notes: The Goose Island Trail connects to the Moab Canyon Pathway. The Moab Canyon Pathway is a 13 mile paved trail.

Contributor: Thanks to Barb from Cottonwood, Arizona for emailing in this location!

Part 4 – Campgrounds with Great Riding but No Trail

Indiana – No Trail

Indiana – Lincoln City

Campground: [Lincoln State Park](#).

Hookups: Partial

CG Notes: State Park.

Trail Notes: The state park is located across the street from the [Lincoln Boyhood National Memorial](#). Both the state park and the National Memorial have lots of activities and things to do. We rode our bikes ten miles in the state park, and we rode our bikes to the National Memorial which is across the street.

Related Blog Post: [blog post](#).

Tennessee – No Trail

Tennessee – Gatlinburg

Campground: [Greenbrier Campground](#).

Hookups: Full

CG Notes: RV Park.

Trail Notes: The campground is located very near the Greenbrier entrance of Great Smoky Mountains National Park. One can ride the back roads from the campground to the Greenbrier entrance and then on the park road for a total ride of about eleven miles.

Related Blog Post: [here](#).

Part 5 – Over 55 Campgrounds

Arizona – Over 55

Arizona – Tucson

Campground: [Rincon Country West RV Resort](#).

Hookups: Full

CG Notes: 55+. This is a 55+ RV resort which offers full hook ups for short term or seasonal stays. The resort also offers organized bike rides.

Trail: [Tucson Loop](#).

Trail Notes: The campground is adjacent to the Tucson Loop. The Tucson Loop is a 131 mile trail with an asphalt surface.

Contributor: Thanks to Ken and Martha Wiseman for this suggestion!

Contributor's Blog: [rvnavigator.com](#).

Arizona – Tucson

Campground: [South Forty RV Ranch](#).

Hookups: Full

CG Notes: 55+. This is a 55+ RV resort which offers full hook ups for short term or seasonal stays.

Trail: [Tucson Loop](#).

Trail Notes: Take a right out of the RV Park. Ride in bike lane on Road about 1/2 block. Turn right and cut the corner in the big empty retail parking lot. Hit the nice wide sidewalk on Thornydale Road. Ride North about 6 blocks on the sidewalk to W. Starburst Drive. There is a small LOOP Parking lot there. (Total of 1 mile from the RV Park) From that you can go North (Right) on the Canada De Oro Trail or Left to the Santa Cruz River Trail and/or the Rillito Trail. These trails are part of the Tucson Loop.

Contributor: Thanks to Barb from Cottonwood, Arizona for emailing in this location!

Appendix 1 – Articles About Ebikes

The following articles are blog posts in my blog, ChambersontheRoad.com. These posts are related to our ebike experience. Please note I am not an expert – far from it; these posts simply capture the why and how of what we have done.

[Where Exercise Meets Fun](#) - I hesitated to purchase ebikes as I was concerned about the amount of exercise I would be getting riding an ebike versus riding a traditional bike. This post describes the where, when and how we decided to purchase ebikes. The post also includes how we transported our ebikes in our 23 foot travel trailer.

[Ebike Experience](#) - This post was written after we had our ebikes for awhile but before we forgot what it was to be an ebike newbie.

[Map My Ride](#) - Do you like to keep track of things? This is a short post which discusses the app I use to keep track of my ebike rides.

[Rack N Our Brains](#) - This post discusses the bike rack we bought for our Ford Expedition, including the various types we found when shopping.

This blog post from RVingwithBikes.com discusses our purchase of a new travel trailer that had a built in hitch on the back bumper which we could use to haul our e-bikes. However, not just any bike rack can be used. [Click here](#) for more information.

Appendix 2 – Recommended Products

This page will link to a page on my [ChambersontheRoad](#) blog. All of the links for recommended products on my blog are affiliate links which means I will receive a small commission – at no cost to you. These are products that my husband and I use and have found to be very helpful.

The products include things like a bike tent, a tire inflator portable air compressor, a heavy duty U bike lock and our Sena bike helmets. I've also listed things like a suction cup to easily pick up pickleballs and a plastic pitcher which fits perfectly in our RV refrigerator. I've even included the supplies I use in my watercolor painting hobby and a waterproof lap counter for swimming laps. The products are organized by category, and I welcome any comments and suggestions.

I am linking to the page in my blog as I am continually updating the list of products.

[Recommended Products](#)

Thank you.

Be Part of the Next Edition!

This edition is a starting point for centralizing this information. Updates will be made as they become available, and new editions will be published as needed.

Readers are encouraged to suggest additional campgrounds with easy access to paved or hard surfaced trails to be included in future editions by emailing

dcbc3705@gmail.com.

Readers who suggest additional campgrounds with easy access to paved trails for inclusion will be acknowledged in subsequent editions.

Thank You



For comments and/or suggestions, please email Betty Chambers at
dcbc3705@gmail.com.

Thank you for reading.

May you have miles of smiles in your RV and on your bike!

[Click Here for the Table of Contents](#)

About the Author



Betty and her husband, Dan, enjoy traveling in their Winnebago Minnie 2529RG and riding their ebikes. Betty is the author of the blog,

ChambersontheRoad.com

where she chronicles their RV travels as well as other aspects of daily life in retirement.

Betty and Dan enjoy volunteering for the National Park Service. They have volunteered in the Visitor Centers at Big Cypress National Preserve and Lyndon B. Johnson National Historical Park. They have also served as camp hosts at Look Rock Campground in Great Smoky Mountains National Park.

Betty and Dan also enjoy walking, reading, playing Scrabble and other board games and spending time with her and Dan's grown children. They live in St. Charles, Missouri.

"RVing with Bikes" is Betty's first published ebook.