







Clean Water 2020
Columbia's Clear Vision For Clean Water



MML: 09/23/2020
C:\CW2020_Master\Production_Maps\Report_Figures\SIRR

Recent Historical SSOs at Major Pump Stations - by Category

-  Other
-  Structural

-  Metro WWTP
-  Major Pump Stations
-  Major Force Mains
-  Major Gravity Sewer Lines

Sewer Basins









-  Broad River
-  Crane Creek
-  Gills Creek
-  Mill Creek
-  Rocky Branch
-  Saluda River
-  Smith Branch
-  West Columbia



Figure 4-1:
Updated Recent Historical SSOs
at Major Pump Stations

SIRR Report