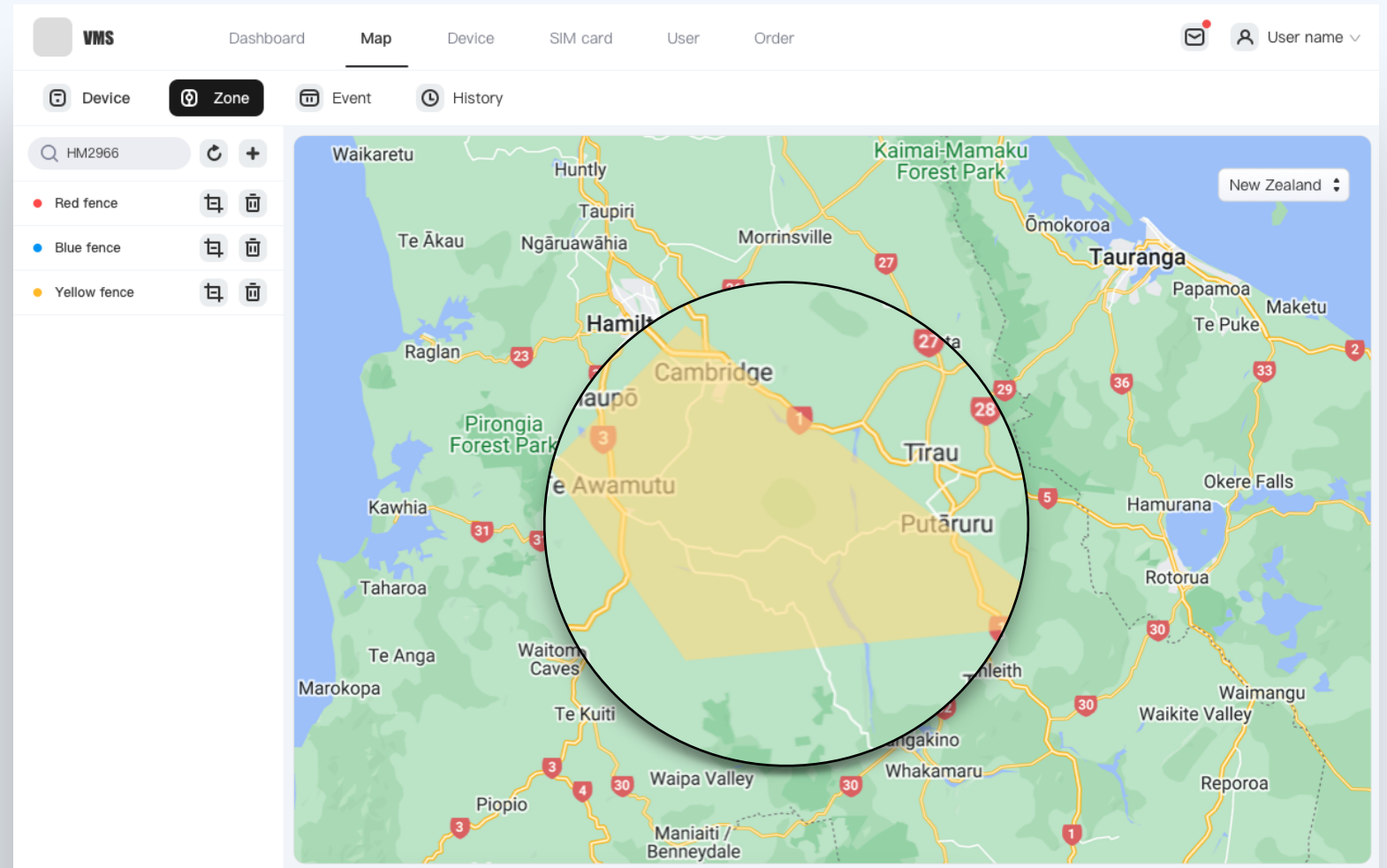




SOLUTIONS & WORKFLOWS

GPS positioning equipment installed in the vehicle, equipment manager can add a polygonal electronic fence according to the farm operation area.

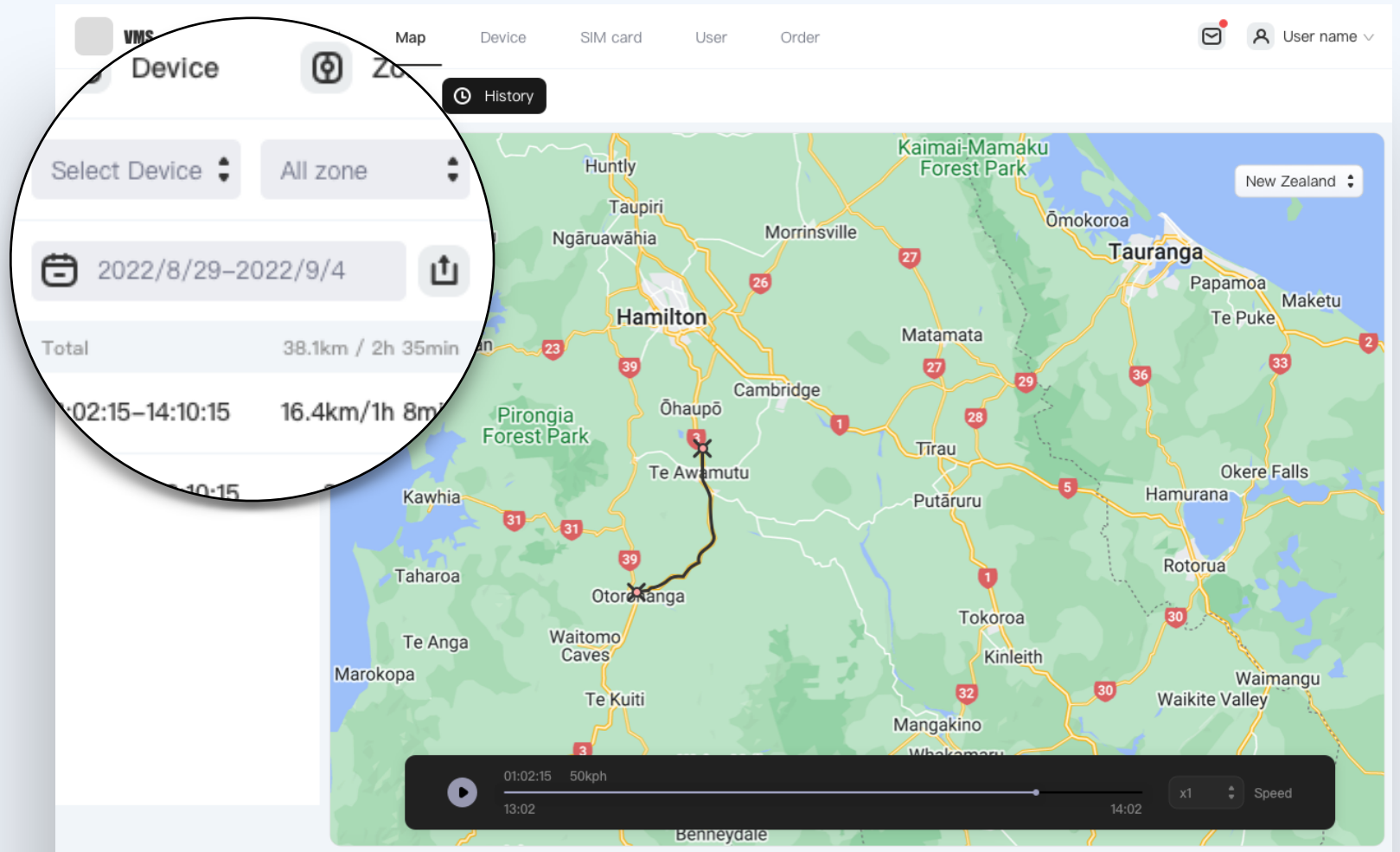
The movement of the vehicle in the fence is automatically recorded.





SOLUTIONS & WORKFLOWS

Users can freely select dates, fences, and export travel data.





SOLUTIONS & WORKFLOWS

The exported data report will automatically calculate the mileage.

Vehicle logbook

Odometer reading (at start of period):1101

Period:8/1/22 to 8/5/22

Number PlateHM43278

Date	Journey		Odometer reading			Reason for trip	Driver's signature
	From	To	Start	Finish	Dist.(km)		
8/1/22	12:05	12:56	1101	1107	6		
8/1/22	13:53	14:28	1107	1112	5		
8/5/22	12:09	12:56	1115	1120	5		

Business distance:16

Odometer reading (at end of period):1120

Calculate business and private vehicle expenses

Enter your vehicle expense total:US\$100.00

Business expense portion you can claimUS\$84

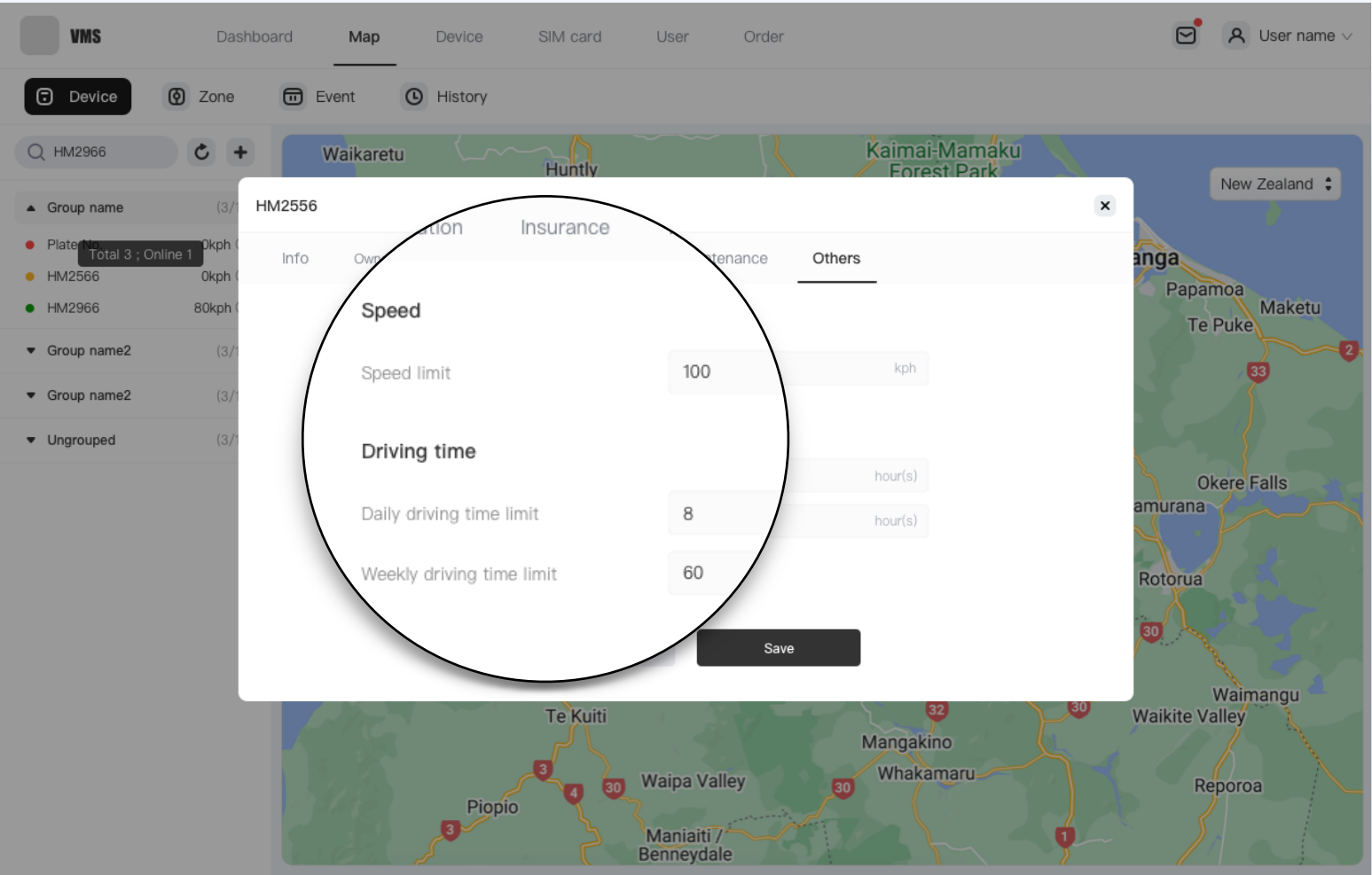
Total distance travelled:19

Business use percentage is:84.21%



SOLUTIONS & WORKFLOWS

Users can set daily driving hours and weekly driving hours limits in the system. When the set value is exceeded, the system will automatically send Email, SMS and other notifications





SOLUTIONS & WORKFLOWS

Users can set daily driving hours and weekly driving hours limits in the system. When the set value is exceeded, the system will automatically send Email, SMS and other notifications

VMS

Dashboard

Map

Device

SIM card

User

Order

Device

Zone

Event

History

search

2022/3/4-2022/3/5

03:02:15

HM2566

Overspeed

101 kph

00:01:23

HM2966

Zone in

red fence

2022.3.4

HM2566

Zone out

blue fence

2022.3.4

HM2566

Drowsy driving

red fence

Waikaretu

Huntly

Ngārua

Morrinsville

Te Ākau

Raglan

Pirongia Forest Park

Kawhia

Taharoa

Te Angra

Marokopa

Otorohanga

Waitomo Caves

Te Kuiti

Piopia

Maniaiti / Benneydale

Waipa Valley

Whakamaru

Mangakino

Kinleith

Tokoroa

Waikite Valley

Waimangu

Reporoa

Rotorua

Hamurana

Okere Falls

Tauranga

Papamoa

Maketu

Te Puke

Omokoroa

Kaimai-Mamaku Forest Park

New Zealand

Event

Drowsy driving (8 hours)

Driving time

More than 8 hours

Address

467 East Coast Road, Murrays Bay, Auckland 0630, New Zealand

Direction

north

Time

2022.3.4 03:02:15

Mileage

10088 km

Status

Moving 1h 33min 24s

Details



SOLUTIONS & WORKFLOWS

The user can freely select the device and export the data of the day or week's trip, and the total time and total mileage will be displayed on the page.

